

FEDERAL REAL PROPERTY COUNCIL

INTERIM FY 2005 GUIDANCE FOR REAL PROPERTY INVENTORY REPORTING

AS OF JULY 15, 2005

Table of Contents

BAC	CKGROUND: EXECUTIVE ORDER #13327	2
FRE	PC Inventory Data Elements & Descriptions	3
2.1	Real Property Type	
2.1	Real Property Use	
2.2	Legal Interest	
2.3	Status	
2.4		
2.4.	Historical Status	
2.6	Reporting Agency	
2.7	Using Organization	
2.8	Size	
2.8.		
2.8.2		
2.8.		
2.8.4		6
2.8.		
2.9	Utilization (Performance Measure 1)	
2.10	Value	
2.11	Condition Index (Performance Measure 2)	
2.12	Mission Dependency (Performance Measure 3)	8
2.13	Annual Operating Costs (Performance Measure 4)	
2.14	Main Location	
2.14		
2.14		
2.14		
2.15	Real Property Unique Identifier	
2.16	City	10
2.17	State	
2.18	Country	
2.19	County	
2.20	Congressional District	10
2.21	ZIP Code	
2.22	Installation/ Sub-installation Identifier	
2.22		
2.22	2.2 Sub-installation ID	10
2.22	2.3 Installation Name (Optional)	10
2.23	Restrictions	11
REP	PORTING & DATA SUBMISSION GUIDANCE	12
Data S	Submission Process	12
Data D	Dictionary	12
Chang	es from Previous (FY2004) Reporting	12
3.1	Relationship Between Real Property Assets and Installation	
3.2	Reporting at the Constructed Asset Level	
3.3	Reporting at the Summarized Assets Level	15
3.4	XML Submission for Federal Real Property Profile - Internet Application (FRPP-IA)	16
3.4.	1 XML Template for Asset Level Reporting	17
3.4.2		19
FRE	QUENTLY ASKED QUESTIONS - FAQS	20
RES	STRICTIONS - CATEGORIES & CODES	25
REA	AL PROPERTY PREDOMINANT USE CATEGORIES & CODES	26
PPEND	ICES	20
	Acronyms	
A.		
B.	Quick Guide – Exceptions to Mandatory Data Elements	
C.	Quick Guide – Predominant Use Categories & Codes	
D. E.	Quick Guide – Data Dictionary	
⊏.	Agency Bureau Codes	

1 BACKGROUND: EXECUTIVE ORDER #13327

Executive Order 13327, "Federal Real Property Asset Management" was created to promote efficient and economical use of the Federal Government's real property assets. Agencies can find Executive Order 13327 at the following URL: http://www.whitehouse.gov/news/releases/2004/02/20040204-1.html

As part of the Executive Order, the interagency Federal Real Property Council (FRPC) was formed and is responsible for developing guidance, serving as a clearing house for best practices, and facilitating the efforts of the Senior Real Property Officers (SRPO). The FRPC has established four Committees: Asset Management Planning; Performance Measures; Real Property Inventory; and Systems.

This document is the second set of guidance issued by the FRPC pursuant to Executive Order 13327 that addresses the real property inventory data elements.

Role of GSA's Office of Governmentwide Policy, Office of Real Property Management

- The role of GSA's Office of Governmentwide Policy, Office of Real Property Management is to provide support to the four FRPC Committees in developing asset management baseline data, performance measures reporting, real property inventory database standards, as well as promoting other tools for effective asset management.
- The GSA Office of Real Property, in consultations with the FRPC, is also responsible for establishing and maintaining a single, comprehensive, and descriptive database of all Federal Government real property. GSA Office of Real Property shall collect from each executive branch agency data pertaining to all real property holdings of the Federal Government.

Real Property Reporting

Section 2 of Executive Order (EO) 13327 defines Federal real property as including real property owned, leased, or otherwise managed by the Federal Government, both within and outside the United States, and improvements on Federal lands.

The general guiding principles are:

- All agencies are expected to report real property at the constructed asset level.
- For Federal Government owned real property (real property to which the United States holds title), the Federal agency that exercises real property accountability should report the property.
- For Federal Government leased real property, the Federal agency that has signed the lease is responsible for reporting the property.
- For real property otherwise managed, the Federal agency that entered into the agreement with the State Government or Foreign Government should report the property.

Property Reporting Exclusions¹

- Assets disposed of for public benefit and now held in private ownership;
- Land easements or rights of way held by the Federal Government²;
- Public domain land or land reserved or dedicated for National Forest, National Park, or National Wildlife Refuge purposes (except for improvements on those lands)
- Land held in trust or restricted fee status for individual Indians or Indian tribes³;
- Land and interests in land that are withheld from the scope of the Executive Order by agency heads for reasons of national security, foreign policy, or public safety.

¹ These exclusions are specified in Section 2. Definitions and Scope of Executive Order #13327.

² This refers to property where the Federal Government occupies the property via easement, the property is not reported as it is excluded in the EO

³ Other trust land (i.e., non-Indian trust land) is included in inventory.

2 FRPC INVENTORY DATA ELEMENTS & DESCRIPTIONS

The FRPC has identified and defined 23 mandatory data elements that will be captured and reported by all executive agencies, as listed in **Table 1** below. These data elements support the goals of the Executive Order #13327, as well as the first tier requirements of the Performance Measures Committee. The FRPC decided that for FY 2005 data submission the existing Federal Real Property Profile system (FRPP-IA) would be modified to accept these 23 data elements.

Unless otherwise noted^{4,5} all 23 data elements are:

- To be reported at the constructed asset level (i.e., constructed asset level for buildings and structures and the parcel level for land). If constructed asset level reporting cannot be accomplished, waiver from OMB must be obtained.⁶
- 2. Applicable for all *Property Types* (land, building, structures)
- 3. Applicable for all *Legal Interests* (owned, leased, otherwise managed)

Table 1: FRPC's 23 Data Elements - Hyperlink Table (CTRL + click to follow link)

1 Real Property Type 2 Real Property Use 3 Legal Interest 4+ Status 5 Historical Status 6 Reporting Agency 7 Using Organization 8+ Size 9 (PM) Utilization
3 Legal Interest 4+ Status 5 Historical Status 6 Reporting Agency 7 Using Organization 8+ Size
4+ Status 5 Historical Status 6 Reporting Agency 7 Using Organization 8+ Size
5 Historical Status 6 Reporting Agency 7 Using Organization 8+ Size
6 Reporting Agency 7 Using Organization 8+ Size
7 Using Organization 8+ Size
8+ Size
O (DM)
9 (PM) Utilization
10 Value
11 (PM) Condition Index
12 (PM) Mission Dependency
13 (PM) Annual Operating Costs

Data Element #	Data Element Name
14+	Main Location
15	Real Property Unique Identifier
16	City
17	State
18	Country
19	County
20	Congressional District
21	ZIP Code
22+	Installation/Sub-installation Identifier
23	Restrictions

^{&#}x27;+' indicates composite field;

PM = Performance Measure

⁴ There are 5 exceptions to mandatory reporting of all 23 data elements:

¹⁾ Otherwise Managed property is excluded for *Historical Status*

²⁾ Historical Status is reported on all buildings, structures and land assets, except those land assets that have been evaluated and for which disclosure of historic status is restricted based upon EO 13007 and Section 304 of the National Historic Preservation Act.

³⁾ Land is excluded for Value

⁴⁾ Land is excluded for Condition Index

⁵⁾ Utilization is required for only 5 Building Use Categories (but to all Legal Interests)

⁵ A summary table of **Exceptions To Mandatory Reporting** of all 23 data elements can be found in the Appendix

⁶ OMB will provide process and standard form for waiver submission. A waiver can be requested if there is a compelling reason why the data will not be available and the agency can provide a reasonable timeframe for when the data will be available for reporting.

2.1 REAL PROPERTY TYPE

See section Reporting at the Summarized Assets
Level for additional Record Type and instructions for data submission. Note that a waiver from OMB is required for Summarized Asset Reporting.

Real Property Type indicates the asset as one of the following categories of real property (valid codes are in parenthesis):

- Land (20)
- Building (35)
- Structure (40)

Real Property Type was formerly referred to as Record Type in the FRPP-IA.

2.2 REAL PROPERTY USE

See section Real Property
Predominant Use
Categories

Real Property Use indicates asset's predominant use in one of the following categories:

- Land Predominant Use (24 categories)
- Buildings Predominant Use (15 categories)
- Structure Predominant Use (21 categories)

Predominant Use means the use to which the greatest portion of real property asset (land, building, or structure) is currently put. For example, buildings used primarily for office purposes are classified as office even though certain portions of them may be used for storage or research. A real property asset must have one and only one predominant use code. Real Property Predominant Use Categories along with descriptions and associated two-digit codes can be found in the Appendix.

2.3 **LEGAL INTEREST**

Note regarding GSA

Leases: Unchanged from previous years' reporting, agencies do not report GSA leases as part of their real property inventory. GSA is the responsible agency for reporting these leases as part of their real property inventory.

Similarly, for properties where GSA signs the lease and delegates operating authority to the agency, GSA will report the leased property.

However, for delegated leased properties, where GSA delegates its authority to another agency to lease space in which that agency signs a lease, that agency will report the leased property.

Note: For property occupied under a lease agreement where rental payments are zero (\$0), report property's Legal Interest as "Leased".

Legal Interest is used to identify a real property asset as being owned by the Federal Government, leased by the Federal Government (i.e., as lessee), or otherwise managed by the Federal Government (valid codes are in parenthesis)

- Owned (G): The Federal Government has fee simple interest for the real property.
- Leased (L): The rights to use the real property have been assigned to the Federal Government by a private entity or a non-Federal Government entity for a defined period of time in return for rental payments.

Otherwise Managed:

- State Government-Owned (S): A U.S. state government holds title to the real property but rights for use have been granted to a Federal Government entity in other than a leasehold arrangement.
- Foreign Government-Owned (F): A foreign government holds title to the real property but rights for use have been granted to a Federal Government entity in other than a leasehold arrangement.

Note: Section 2 of Executive Order (EO) 13327 defines Federal real property as including real property owned, leased, or otherwise managed by the Federal Government, both within and outside the United States, and improvements on Federal lands. The EO excludes other interests in real property (see section 2 of EO 13327). Therefore, only Federal Government owned, leased or otherwise managed (State owned or Foreign Government owned) is to be reported. For property where the Federal Government occupies the property via easement, the property is not reported as it is excluded in the EO. For Federal Government owned property where the Federal Government has issued an easement to another entity, the property should be reported as Federal Government owned, but the easement should be listed in data element 23, **Restrictions**.

2.4 STATUS

Status reflects the *predominant* physical/operational status of the asset. Buildings, structures and land parcels will have one of the following attributes (valid codes are in parenthesis):

- Active (A): Currently assigned a mission by the reporting agency.
- Inactive (I): Not currently being used but may have a future need. Includes real property
 in a caretaker status (closed pending disposal, for example facilities that are pending a
 BRAC action) and closed installations with no assigned current federal mission or function.
- Excess (E): Formally identified as having no further program use of the property by the landholding agency.

2.4.1 OUTGRANT INDICATOR

In addition to the predominant **Status** of the property, each asset where the **Legal Interest** equals "owned" or "leased" will have an **Outgrant Indicator**. **Outgrant** refers to Federal Government-owned or leased real property in which rights have been conveyed or granted to another entity.

 Outgranted/Outleased Indicator (Y/N): Indicate Yes(Y) or No(N) as to whether rights have been conveyed or granted to another entity.

2.5 HISTORICAL STATUS

Note: Otherwise Managed property is not reported for **Historical Status**.

Land, Buildings and structures (owned and leased) will have one of the following *Historical Status* attributes (valid codes are in parenthesis):

- (1) National Historic Landmark NHL;
- (2) National Register Listed NRL;
- (3) National Register Eligible NRE;
- (4) Non-contributing element of NHL/NRL district;
- (5) Not Evaluated;
- (6) Evaluated, Not Historic

Note: *Historical Status* is reported on all buildings, structures and land assets, except those land assets that have been evaluated and for which disclosure of historic status is restricted based upon EO 13007 and Section 304 of the National Historic Preservation Act.

2.6 REPORTING AGENCY

Reporting Agency refers to the Federal Government Agency/Bureau reporting the property to the FRPC Inventory database.

Provide the 4 digit Agency Bureau Code for your agency (i.e., agency reporting the property). The agency bureau code is a 4 digit GSA-provided code identifying the agency and bureau. The first two digits identify the agency; the last two digits identify the bureau within the agency.

Refer to Appendix for Agency Code listing.

Online Agency Bureau Code lookup: http://insite.gsa.gov/travel/bureaucode.htm

2.7 Using Organization

Using Organization refers to the *predominant* Federal Government Agency/Bureau (or other non-Federal Government entity) occupying the property.

Provide the 4 digit Agency Bureau Code of the predominant user of the property. If property is occupied by a non-Federal Government entity (e.g., private sector), provide "9999" for the **Using Organization** value. Agency Bureau Code list maintained by GSA, as described above.

Page 5

2.8 SIZE

Size refers to the size of the real property asset according to appropriate units of measure. The unit of measure used for the three real property types is as follows:

- For <u>land</u>, the unit of measure is acreage and is designated as either Rural Acres or Urban Acres.
- For buildings, the unit of measure is area in square feet and designated as Gross Square Feet (GSF).
- For <u>structures</u>, refer to the <u>Structure Unit of Measure</u> table below for the unit of measure to use in reporting the size for specific types of structures.

2.8.1 RURAL ACRES

Provide the number of rural acres⁷ associated with each land parcel record.

2.8.2 URBAN ACRES

Provide the number of urban acres associated with each land parcel record.

2.8.3 GROSS SQUARE FEET

Provide the total area in gross square feet.

2.8.4 STRUCTURAL UNIT (SIZE)

2.8.5 UNIT OF MEASURE

Provide both the size (or quantity) and the unit of measure for the structure. The table below provides the valid units of measure for each predominant use category.

Note: The unit of measure is reported along with size of the structure. The database codes for the units of measure are as follows:

- (1) Each
- (2) Lane Miles
- (3) Linear Feet
- (4) Miles
- (5) Square Yards

Structure Unit of Measure Table

Code	Predominate Use Category for Structures	Valid Units of Measure
12	Airfields Pavements	Square Yards
13	Harbors and Ports	Square Yards
15	Power Development and Distribution	Each, Linear Feet
16	Reclamation and Irrigation	Each, Linear Feet
18	Flood Control and Navigation	Each, Linear Feet
40	Storage (other than buildings)	Each, Linear Feet
50	Industrial (other than buildings)	Each, Linear Feet
60	Service (other than buildings)	Each
65	Space Exploration Structures	Each
66	Parking Structures	Square Yards
70	Research and Development (other than Labs)	Each
71	Utility Systems	Each, Linear Feet, Miles
72	Communications Systems	Each, Miles
73	Navigation and Traffic Aids (other than buildings)	Each
75	Recreational (other than buildings)	Each
76	Roads and Bridges	Lane Miles, Square Yards
77	Railroads	Miles
78	Monuments and Memorials	Each
79	Miscellaneous Military Facilities	Each
82	Weapons Ranges	Each
80	All Other	Each, Lane Miles, Linear Feet, Miles, Square Yards

⁷ Database will accept a maximum of 9 digits plus 2 decimal places

2.9 Utilization (Performance Measure 1)

Utilization will be required only for the five Building Predominant Use categories listed in the table:

- Office (code 10)
- Hospital (code 21)
- Warehouse (code 41)
- Laboratory (code 74)
- Housing (codes 30,31)

Note: For each building or structure report only the utilization category code:

- 1 (over-utilized)
- 2 (utilized)
- 3 (under-utilized)
- 4 (not utilized)

Agencies should however maintain the actual percentage for audit purposes. Utilization is defined as: The state of having been made use of, i.e., the rate of utilization.

Utilization rate for each of the five Building Predominant Use categories is defined as follows:

- Offices ratio of occupancy to current design capacity.
- Hospitals ratio of occupancy to current design capacity.
- Warehouses ratio of gross square feet occupied to current design capacity.
- Laboratories ratio of active units to current design capacity
- Housing percent of individual units that are occupied.

Note: The housing utilization rate does not need to be reported at the individual housing unit level; however, the manner in which it is measured and reported by the agency should be determined in consultation with OMB.

Current design capacity is defined as the maximum capacity of which an asset, facility or system can operate, regardless of statutory, regulatory, contractual or other conditions or restrictions.

- Agencies will have flexibility in judgment for determining current design capacity.
- Agencies may use their best judgment for determining utilization of laboratories when the
 data is not available to calculate utilization in accordance with the definition stated above.

Agencies will capture and maintain *Utilization* a percent utilization on a scale of 0% to 100%, but report only the associated category code (1, 2, 3, or 4) as shown in **Table 2**.

Table 2 below identifies the categories and percent utilization used to determine the rate of utilization.

Table 2: Categories & Percent Utilization

Building Use Categories/Codes

Utilization Categories & Codes for Reporting	Office (10)	Hospital (21)	Warehouse (41)	Laboratory (74)	Housing (30, 31)
(1) Over Utilized	>95%	>95%	>85%	>85%	N/A
(2) Utilized	75-95 %	70-95 %	50-85 %	60-85 %	85-100 %
(3) Under Utilized	<75%	25-70 %	10-50 %	30-60 %	< 85%
(4) Not Utilized	N/A	<25%	<10 %	<30%	N/A

Example: An owned office building is 25,000 GSF (design capacity) but only 15,000 square feet are occupied (occupancy).

The formula is as follows: $60\% = (15,000sf / 25,000sf) \times 100$.

For this utilization rate of 60% for the Office category, the *Utilization* value of 3 (for Under Utilized) would be reported.

Note: In this example office utilization is based on square feet, however it is up to each agency to determine the most appropriate unit of measure for occupancy and design capacity.

2.10 VALUE

Note: Land is excluded for Value. Only buildings and structures will be required to have a functional/plant replacement value reported in the inventory. **Value** is defined as: The functional/plant replacement value; the cost of replacing the existing constructed asset at today's standards.

Formula: Value = Unit x Unit Cost x Overhead Factor

The result is adjusted by area cost and inflation, as appropriate.

For leased and otherwise managed property, *Unit* should be based on the area as specified in the lease agreement.

Note: Overhead factor includes other costs that are associated with construction such as planning and design, historic factor, supervision, inspection and other overhead costs. The intent at the moment is for agencies to define their own guidance and regulations for implementing the **Value** formula. Agencies such as DoD and GSA have published cost guidance that can be used by other agencies.

2.11 CONDITION INDEX (PERFORMANCE MEASURE 2)

Note: Land is excluded for Condition Index. Only buildings and structures will be required to have a Condition Index. **Condition Index (CI)** is a general measure of the constructed asset's condition at a specific point in time. CI is calculated as the ratio of **Repair Needs** to **Plant Replacement Value** (PRV) (also known as functional replacement value).

Formula: CI = (1 - \$repair needs/\$PRV) x 100

The CI will be reported as a "percent condition" on a scale of 0% to 100% (positive whole numbers; for cases in which the calculation results in a negative number, the percentage should be reported as zero). The higher the CI the better the condition the constructed asset is in. The CI will be reported annually on an agency or department-wide basis.

Repair Needs: the amount necessary to ensure that a constructed asset is restored to a condition substantially equivalent to the originally intended and designed capacity, efficiency or capability. Agencies/departments will initially determine repair needs based on existing processes, with a future goal to further refine and standardize the definition.

Plant Replacement Value: (or functional replacement value) the cost of replacing an existing asset at today's standards (see section 2.10 Value)

Target CI levels will initially be set by the agencies/departments in consultation with OMB.

Note: If the agency only owns, leases or otherwise manages a portion of the constructed asset only report condition on the owned, leased or otherwise managed portion of the inventory.

For leased assets, only report condition for leases where the Government is responsible for maintaining the condition of the asset.

2.12 MISSION DEPENDENCY (PERFORMANCE MEASURE 3)

Mission Dependency is the value an asset brings to the performance of the mission as determined by the governing agency in one of the following categories (valid codes are in parenthesis):

- (1) Mission Critical without constructed asset or parcel of land, mission is compromised;
- **(2) Mission Dependent, Not Critical** does not fit into *Mission Critical* or *Not Mission Dependent* categories;
- (3) Not Mission Dependent mission unaffected.

2.13 Annual Operating Costs (Performance Measure 4)

Annual Operating Costs (for property other than leased) consist of the following :

- Recurring maintenance and repair costs;
- Utilities (includes plant operation and purchase of energy);
- Cleaning and/or janitorial costs (includes pest control, refuse collection and disposal to include recycling operations); and
- Roads/grounds expenses (includes grounds maintenance, landscaping and snow and ice removal from roads, piers and airfields).

Note: For leases, agencies should report annual lease costs plus any additional government operating expenses (as listed above) not covered in the lease.

Agencies are to provide actual costs annually.

2.14 Main Location

Main Location refers to the street/delivery address for the asset or the latitude and longitude coordinates. Either of the following will be provided for the constructed asset or parcel of land:

Street address:

ΟR

• Latitude and longitude (if no security concerns).

Note: For assets that do not have a specific street address and there is a security issue associated with reporting the latitude/longitude: Report the street address for the main gate or main entrance if the asset is located on an installation or campus. If the asset is not located on an installation or campus, report the ZIP code in this field (as well as in ZIP Code field). For overseas locations where zip codes are not applicable, report the nearest city and country.

2.14.1 STREET ADDRESS

Provide the **Street Address** in geo-codable format, i.e., an address that can be mapped by Geographic Information System (GIS) software or used by an overnight delivery service to deliver packages. An example of a geo-codable address is 1800 F Street. **Do not use the following:**

- Mailing address that is different than the location's address,
- Building name,
- Street corner (e.g., 18th & F Streets),
- Other description (such as a Post Office Box number), or
- Symbols such as double quote ("), underline (_), plus (+), percent (%), and ampersand (&).

2.14.2 LATITUDE

2.14.3 LONGITUDE

Indicate the *Latitude* and *Longitude* of the asset's physical address. Report *Latitude* and *Longitude* in either decimal format or degrees, minutes, seconds and direction.

2.15 REAL PROPERTY UNIQUE IDENTIFIER

Real Property Unique Identifier is a code that is unique to an item of real property that will allow for linkages to other information systems. The **Real Property Unique Identifier** is assigned by the Reporting Agency and can contain up to 24 alpha-numeric digits.

2.16 CITY

Provide the 4 digit GLC for the *City* or town associated with the reported *Main Location* in which the land parcel, building or structure is located.

GLCs (Geo Location Codes) can be found at:: http://www.gsa.gov/glc

2.17 STATE

Provide the 2 digit GLC for the **State** associated with the reported **Main Location** in which the land parcel, building or structure is located.

2.18 COUNTRY

Provide the 3 digit GLC for the *Country* associated with the reported *Main Location* in which the land parcel, building or structure is located.

2.19 COUNTY

Provide the 3 digit GLC for the *County* associated with the reported *Main Location* in which the land parcel, building or structure is located.

2.20 CONGRESSIONAL DISTRICT

Provide the value for the **Congressional District** associated with the reported **Main Location** in which the land parcel, building or structure is located.

2.21 ZIP CODE

Provide the 5 digit ZIP code associated with the reported *Main Location* in which the land parcel, building or structure is located and, if known, the additional four-digit zip code suffix. Zip codes can be found at http://www.usps.com.

2.22 Installation/Sub-installation Identifier

Type 10-Installation records are now required only if agency has a waiver from OMB for reporting assets at a summary level.

2.22.1 INSTALLATION ID

Headquarters Installations – Land, buildings, other structures, and facilities, or any combination of these. Examples of installations are a national forest, national park, hydroelectric project, office building, warehouse building, border station, base, post, camp, or an unimproved site.

Provide a 24 digit alpha-numeric code for the *Installation ID* assigned by the Reporting Agency. Installation ID was formerly referred to as Installation Number in FRPP-IA

2.22.2 Sub-Installation ID

Sub-installation – Part of an installation identified by a different geographic location code than that of the headquarters installation. An installation must be separated into Sub-installations (and reported separately) when the installation is located in more than one state or county. However, an agency may elect to separate an installation into Sub-installations even if the installation is not located in more than one state or county.

Provide a 6 digit alpha-numeric code for the **Sub-installation ID** assigned by Reporting Agency. **Sub-installation** was formerly referred to as 'Site Code' in FRPP-IA.

2.22.3 INSTALLATION NAME (OPTIONAL)

Installation Name - Installation Name is an optional data element. An installation name can be

the building name in the case of a single building installation or the name of the entire installation as in the case of a National park. You may <u>not</u> use symbols such as quotes (), underline (_), plus (+), percent (%), and ampersand (&).

Provide up to 100 alpha-numeric digits for the *Installation Name* assigned by Reporting Agency.

2.23 RESTRICTIONS

See section Restrictions – Categories & Codes for legal descriptions.

Note: More than one restriction value is acceptable; if a property has multiple restrictions associated with it, agency should report them all. Partial restrictions should also be reported (e.g., easement granted on part of the land parcel).

Restrictions are limitations on the use of real property. Provide one or more of the following values for each building, structure and parcel of land (valid codes are in parenthesis):

- (1) Environmental Restrictions (cleanup-based restrictions, etc.);
- (2) Natural Resource Restrictions (endangered species, sensitive habitats, floodplains, etc.);
- (3) Cultural Resource Restrictions (archeological, historic, Native American resources (except those excluded by EO 13007, Section 304 of the National Historical Preservation Act), etc.);
- (4) Developmental (improvements) Restrictions;
- (5) Reversionary Clauses from Deed;
- (6) Zoning Restrictions;
- (7) Easements (including access for maintenance rights, etc.);
- (8) Rights-of-Way;
- (9) Mineral Interests;
- (10) Water Rights;
- (11) Air Rights;
- (12) Other;
- (13) Non Applicable

3 REPORTING & DATA SUBMISSION GUIDANCE

DATA SUBMISSION PROCESS

Figure 1 below provides the process for FRPP-IA data submission. Previously, the file upload, error checking, and validation were done offline and then the file was uploaded in a manual step. With the modified FRPP-IA version that will be released for October 2005, all the manual steps shall be automated and made available for the Agency Administrator.

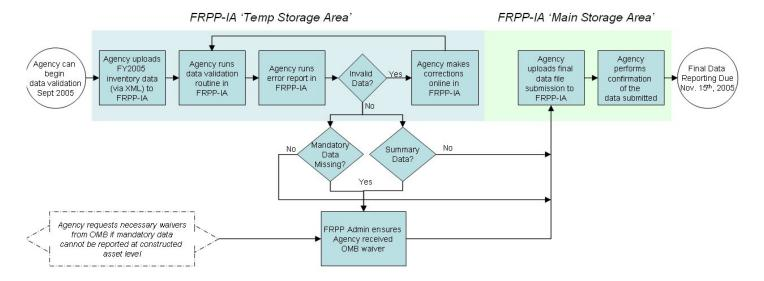


Figure 1: Data Submission Process of Validation and Waiver Authorization

For the upcoming FY2005 reporting cycle, agencies can begin submitting data to the modified FRPP-IA for testing and validation (i.e., in the "Temp Storage Area") in September 2005. Starting October 15th, official data submission/reporting will begin (i.e., "Main Storage Area"). The cut-off date for final data reporting is November 15th.

DATA DICTIONARY

Refer to the **Quick Guide - Data Dictionary** in the Appendix for a summarized listing of the data elements, valid codes/"pick lists", field lengths and formats and notes that include a summary of changes from FY2004 FRPP-IA data fields.

CHANGES FROM PREVIOUS (FY2004) REPORTING

- Many of the 23 data elements existed previously. Some have been renamed, some are new, however most were either optional or reported at the installation level rather than at the constructed asset/land parcel level. Constructed asset level reporting is one of the most significant changes from the previous year. In addition, the "pick lists" (i.e., valid codes) for most all of the previously existing data elements have undergone changes.
- Installation Type 10 records are no longer required and are only to be submitted for data that cannot be provided at the constructed asset level (OMB waiver is required for summary reporting). Previously the Installation Type 10 records were required in order to accomplish roll-up reporting; now the required Installation/Sub-installation ID provided for each asset record will provide the linkages to perform roll-up reporting.
- Building Summary Type 30 records are no longer reported.
- Lease Type 50 records are no longer reported (although the 23 data elements are now required for leased property).
- Occupant Agencies Type 31 records are no longer reported (however Using Organization is now reported as a data element for each asset).
- Latitude/Longitude Type 11 records are no longer reported.
- Real Property Unique ID is required for each land, building and structure record.

Table 3 provides a list of the previous FRPP-IA data fields no longer supported for FY2005 data submission.

Table 3: FRPP-IA Data Fields No Longer Supported						
Installation, Land,	Building, Structure Records	Lease Records				
Types	10, 20, 30, 35, 40	Type 50				
 Fair value Highest and best use Excess indicator Last survey date Baseline Deferral Next survey Change in mission 	 GSA assistance needed Acquisition code (Land only) Date acquired from Date acquired to Acquisition cost Negligible cost indicator Anticipated excess date 	 Effective date Expiration Date Annual Rental Amount Renewal Option Years Other Structures and Facilities Indicator Number of leases reported 				

3.1 Relationship Between Real Property Assets and Installation

Each real property asset record requires an *Installation/Sub-installation ID* and therefore all assets that are part of the same installation should have the same *Installation ID* but a unique *Real Property ID*. Figure 2 below provides a schematic of the relationship between real property asset records (each with a Real Property Unique ID) and the Installation/Sub-installation hierarchy. Although the installation hierarchy is the same from previous years, Installation Type 10 records are no longer required, however *Installation/Sub-installation IDs* are required for each asset record.



Figure 2: Relationship of Installation/Sub Installation Hierarchy to Real Property Unique ID (each asset record)

Note: A waiver from OMB is required for any data that cannot be reported at the constructed asset level.

3.2 Reporting at the Constructed Asset Level

Example 1: Constructed Asset Level Reporting with Allocated Annual Operating Costs

There are 3 buildings on a campus. All data elements except for **Annual Operating Costs** can be reported at an individual building level. For this particular situation, the agency may decide to report information at the constructed asset level by devising a formula that can best represent information for each asset. For example, if annual operating and maintenance costs are only available at the campus level then allocating the total O&M costs amongst the three buildings (based on a prorata methodology) and providing this number in each Type 35 building record would be a suitable formula. **Figure 3** below provides an illustration of this example.

Note: The methodology for capturing this data should be addressed with OMB with the waiver process.

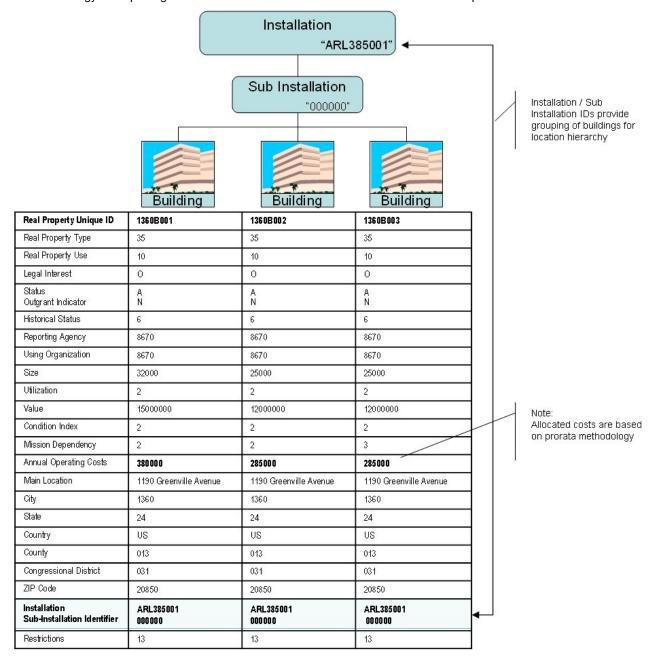


Figure 3: Example of Constructed Asset Level Reporting with Allocated Annual Operating Costs.

3.3 REPORTING AT THE SUMMARIZED ASSETS LEVEL

- All data should be provided at a constructed asset level, however when certain data elements are available only at the summary level, then the Type 10 installation record is used in conjuction with at least one constructed asset record (Type 20, Type 35, Type 40) to report just the summary information. The data element containing the summarized data provided in the Type 10 installation record should be blank in the associated constructed asset record
- The constructed asset record(s) (Type 20, Type 35, Type40) associated with the Type 10 installation record must have the same Installation/Sub-installation ID.
- To report summarized assets a waiver from OMB is required. Again, a waiver from OMB is required for each data element that cannot be reported at the constructed asset level, along with the reason why the data will not be available and a reasonable timeframe for when the data will be available for reporting.

The example below in Figure 4 provides an illustration of a scenario for summarized asset level reporting.

Example 2: Summarized Asset Level Reporting

There are 3 leased buildings on a campus. *Utilization, Value, Condition Index, Mission Dependency* and the *Annual Operating Costs* can only be provided as a single value. One Type 10 installation record and three Type 35 building records should be reported. The Type 10 record will hold the *Installation/Sub-installation Identifier* and the *Utilization, Value, Condition Index, Mission Dependency* and the *Annual Operating Costs*, and the Type 35 records will hold data specific to the buildings. Permission to report at summary level can be granted only by OMB in consultation with the Senior Real Property Officer.

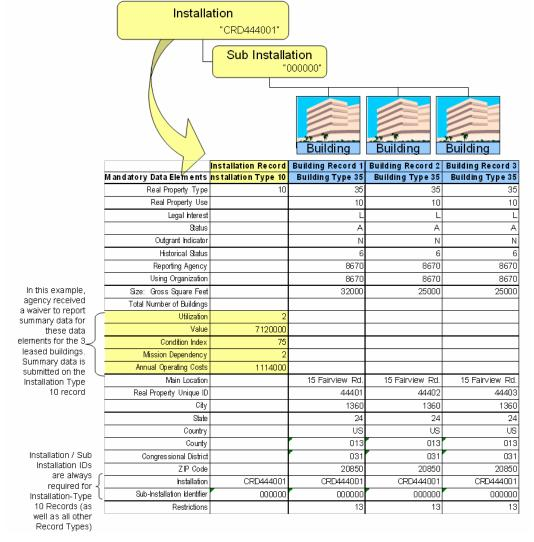


Figure 4: Example of Summarized Asset Level Reporting for Buildings

3.4 XML Submission for Federal Real Property Profile - Internet Application (FRPP-IA)

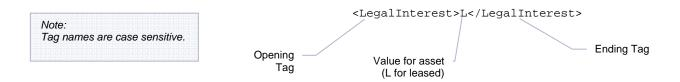
The Federal Real Property Profile - Internet Application (FRPP-IA) holds the Federal real property inventory. Agencies report their real property inventory annually by submitting a file in a predetermined format or by entering the data online.

Up until 2004, XML format along with the 1166 format were accepted. The 1166 format - the ASCII format with positional interpretations of data fields - proved to very difficult to work with, as error detection and debugging were very convoluted and manual. The XML format is the industry standard for transferring data for Internet applications, and is easy for error detection and correction. Currently XML is the only acceptable format for data submission to the FRPP-IA application.

New XML Schema

With the latest guidance provided by the FRPC, only the 23 mandatory data elements shall be collected from the agencies. Some of the data elements are composite fields, i.e. made up of sub elements. The composite fields are: **Status, Size, Main Location, Installation/Sub-installation Identifier**. The composite fields are easily identified in the XML Template below, with the associated sub-elements tags indented on the lines following the composite fields.

As shown in the XML template below, each data element is represented with a "tag". The tag name (or data element name) is display between < >; the value for that data element is placed between the opening tag and ending tag. For example:



As shown in the XML Templates in the following section, the XML format is organized according to the *Real Property Types* (or Record Type) of Land, Buildings, and Structures (the XML tags are indicated as: *Type 20Land, Type35BuildingDetail*, and *Type40Structure*). These are referred to as record type "nodes". Each record type node has the same data element name tags, except for the sub elements for Size. Size sub elements are dependent on the record type, e.g., Land requires Urban/Rural Acres, Buildings require GSF, and Structures are based on the unit of measure particular to the structure itself.

The optional fields are represented in *blue italicized font* in the XML Templates. Optional fields with blank values do not need to be included in the file. *Latitude and Longitude* are represented as optional fields, however, agencies have the option of reporting either *Latitude and Longitude* or *Street Address*. If *Latitude and Longitude* values are reported, then *Street Address* is optional.

If an agency is reporting some assets at the summary level, these assets will require the XML schema for the Installation Node listed in the following section, 3.4.2 XML Template for Summary Level Reporting - Installation Node. For summarized reporting, provide the Type 10 installation record and the associated constructed asset level records in the same file.

Common Errors

Six agencies reported their annual inventory in XML format last year; the common errors encountered were as follows:

- Invalid tag names or misplaced ending tags
- Case sensitivity of tag names
- Invalid special characters in the data elements

3.4.1 XML TEMPLATE FOR ASSET LEVEL REPORTING

```
Be sure to
   include
 these tag
   lines at
beginning
     of file
```

```
<?xml version="1.0"?>
<FRPPData FY="2005">
   <Type20Land>
     <RealPropertyType></RealPropertyType>
     <RealPropertyUse></RealPropertyUse>
     <LegalInterest></LegalInterest>
     <Status>
        <StatusIndicator></StatusIndicator>
        <OutgrantIndicator></OutgrantIndicator>
             </Status>
     <HistoricalStatus></HistoricalStatus>
     <ReportingAgency></ReportingAgency>
     <UsingOrganization></UsingOrganization>
           <Size>
        <RuralAcres></RuralAcres>
                    <UrbanAcres></UrbanAcres>
     </Size>
     <Utilization></Utilization>
     <Value></Value>
     <ConditionIndex></ConditionIndex>
```

Type 20 Land Node Schema

Each of the 23 data elements is represented with an opening tag and an ending tag. The value goes in between.

> Type 35 **Building Node** Schema

> > (continued on next page)

```
<MissionDependency></MissionDependency>
  <AnnualOperatingAndMaintenanceCosts></AnnualOperatingAndMaintenanceCosts>
        <MainLocation>
     <StreetAddress></StreetAddress>
                 <Latitude></Latitude>
          <Longitude></Longitude>
  </MainLocation>
  <RealPropertyUniqueIdentifier></RealPropertyUniqueIdentifier>
          <City></City>
          <State></State>
          <Country></Country>
          <County></County>
          <CongressionalDistricts></CongressionalDistricts>
  <Zipcode></Zipcode>
     <InstallationAndSubInstallationIdentifier>
              <InstallationName></InstallationName>
              <InstallationIdentifier></InstallationIdentifier>
              <SubInstallationIdentifier></SubInstallationIdentifier>
          </InstallationAndSubInstallationIdentifier>
  <Restrictions></Restrictions>
</Type20Land>
<Type35BuildingDetail>
  <RealPropertyType></RealPropertyType>
  <RealPropertyUse></RealPropertyUse>
  <LegalInterest></LegalInterest>
  <Status>
     <StatusIndicator></StatusIndicator>
     <OutgrantIndicator></OutgrantIndicator>
          </Status>
  <HistoricalStatus></HistoricalStatus>
  <ReportingAgency></ReportingAgency>
  <UsingOrganization></UsingOrganization>
     <GrossSquareFeet></GrossSquareFeet>
  </Size>
  <Utilization></Utilization>
  <Value></Value>
  <ConditionIndex></ConditionIndex>
  <MissionDependency></MissionDependency>
  <AnnualOperatingAndMaintenanceCosts></AnnualOperatingAndMaintenanceCosts>
```

Note: All data fields are required except optional fields as indicated with blue italicized font

Type 35 Building Node

Schema

(continued from

previous page)

Note that Size requires

two values. Structural

(numeric value). Unit

of Measure should be

the numeric code that

represents one of the

valid units of measure

(e.g., 1=each, 2=lane miles, etc.) which is

based on structure's

Predominant Use.

Type 40

Schema

Structure Node

Unit represents the size or quantity

```
<MainLocation>
     <StreetAddress></StreetAddress>
                 <Latitude></Latitude>
          <Longitude></Longitude>
  </MainLocation>
  <RealPropertyUniqueIdentifier></RealPropertyUniqueIdentifier>
          <City></City>
          <State></State>
          <Country></Country>
          <County></County>
          <CongressionalDistricts></CongressionalDistricts>
  <Zipcode></Zipcode>
     <InstallationAndSubInstallationIdentifier>
              <InstallationName></InstallationName>
              <InstallationIdentifier></InstallationIdentifier>
              <SubInstallationIdentifier></SubInstallationIdentifier>
          </InstallationAndSubInstallationIdentifier>
  <Restrictions></Restrictions>
</Type35BuildingDetail>
   <Type40Structure>
  <RealPropertyType></RealPropertyType>
  <RealPropertyUse></RealPropertyUse>
  <LegalInterest></LegalInterest>
  <Status>
     <StatusIndicator></StatusIndicator>
     <OutgrantIndicator></OutgrantIndicator>
          </Status>
  <HistoricalStatus></HistoricalStatus>
  <ReportingAgency></ReportingAgency>
  <UsingOrganization></UsingOrganization>
       <Size>
              <StructuralUnit></StructuralUnit>
              <UnitOfMeasure></UnitOfMeasure>
  </Size>
  <Utilization></Utilization>
  <Value></Value>
  <ConditionIndex></ConditionIndex>
  <MissionDependency></MissionDependency>
  <AnnualOperatingAndMaintenanceCosts></AnnualOperatingAndMaintenanceCosts>
        <MainLocation>
     <StreetAddress></StreetAddress>
                 <Latitude></Latitude>
          <Longitude></Longitude>
  </MainLocation>
  <RealPropertyUniqueIdentifier></RealPropertyUniqueIdentifier>
          <City></City>
          <State></State>
          <Country></Country>
          <County></County>
          <CongressionalDistricts></CongressionalDistricts>
  <Zipcode></Zipcode>
     <InstallationAndSubInstallationIdentifier>
              <InstallationName></InstallationName>
              <InstallationIdentifier></InstallationIdentifier>
              <SubInstallationIdentifier></SubInstallationIdentifier>
          </InstallationAndSubInstallationIdentifier>
  <Restrictions></Restrictions>
```

of file

</Type40Structure>

</FRPPData>

include this ending tag at end

Be sure to

Note: All data fields are required except optional fields as indicated with blue italicized font

3.4.2 XML TEMPLATE FOR SUMMARY LEVEL REPORTING - INSTALLATION NODE

Note: The XML schema listed below for Type 10 installation records are applicable only for summary level reporting of constructed assets. A Type 10 installation record is used in conjunction with at least one constructed asset record (Type 20, Type 35, Type 40) to report just the summary information. The data element containing the summarized data provided in the Type 10 installation record should be blank in the associated constructed asset record. Provide the Type 10 installation record and the associated constructed asset level records in the same file. Optional fields with blank values do not need to be included in the file.

Permission to report at summary level can be granted only by OMB in consultation with the agency's Senior Real Property Officer.

Type 10 Installation Node

```
<Type10Installation>
                   <RealPropertyType></RealPropertyType>
                   <RealPropertyUse></RealPropertyUse>
                   <LegalInterest></LegalInterest>
                   <Status>
                      <StatusIndicator></StatusIndicator>
                      <OutgrantIndicator></OutgrantIndicator>
                            </Status>
                   <HistoricalStatus></HistoricalStatus>
                   <ReportingAgency></ReportingAgency>
                   <UsingOrganization></UsingOrganization>
                         <Size>
            Note:
  Summarized size is
                      <GrossSquareFeet></GrossSquareFeet>
 optional for buildings
                         <NumberOfBuildings></NumberOfBuildings>
      records only.
                   <Utilization></Utilization>
                   <Value></Value>
                   <ConditionIndex></ConditionIndex>
                   <MissionDependency></MissionDependency>
                   <AnnualOperatingAndMaintenanceCosts></AnnualOperatingAndMaintenanceCosts>
                         <MainLocation>
                      <StreetAddress></StreetAddress>
            Note:
                                   <Latitude></Latitude>
 Real Property Unique
                            <Longitude></Longitude>
     Indentifier is not
included for Installation
                   </MainLocation>
      Node schema.
                   <City></City>
                            <State></State>
                            <Country></Country>
                            <County></County>
                            <CongressionalDistricts></CongressionalDistricts>
                   <Zipcode></Zipcode>
                      <InstallationAndSubInstallationIdentifier>
            Note:
                               <InstallationName></InstallationName>
     Installation/Sub
   Installation IDs are
                               <InstallationIdentifier></InstallationIdentifier>
required for Summary
                               <SubInstallationIdentifier></SubInstallationIdentifier>
     Level Reporting
                      </InstallationAndSubInstallationIdentifier>
                </Type10Installation>
```

Note: All data fields are required except optional fields as indicated with blue italicized font

4 FREQUENTLY ASKED QUESTIONS - FAQS

The following are frequently asked questions from agencies are grouped by data element number. Questions related to data submission can be found at the end of the list.

Data Element/ Keyword		Question
1. Real Prop	perty T	уре
1. Real Property Type;	(1)	What types of real property must be reported for the annual real property Inventory, and how is this different from last year's reporting requirement?
		Agencies must report all land, buildings, and other structures owned, leased or otherwise managed. Refer to EO 13327 for additional information.
1. Real Property Type; Land	(2)	Our agency is using land on a permit-basis from another Federal agency that owns the land. Which agency should report the land to GSA for the purposes of reporting real property inventory information?
Land		The agency that owns the land should report the land to GSA.
1. Real	(3)	Are trailers considered buildings or structures?
Property Type; Buildings; Structures;		This would depend on an individual agency's internal regulations. If the trailer is considered personal property within the agency, then it is not reported. If it is considered to be real property, then it should be reported to the FY2005 inventory system.
2. Real Prop	perty L	Jse
2. Real	(4)	Can more than one land use classification code be reported for one land record?
Property Use		No. Unlike previous reporting years, only one predominant land use classification code can be used for each land record.
2. Real	(5)	How should I report a structure, such as the Vietnam Memorial, that is located on Government-owned land?
Property Use		The land and the structure are separate records. Report information on the structure itself (Vietnam Memorial) and the land on which the structure is located. For the structure, using the Use Categories, identify the Vietnam Memorial with the use code "78 – Monuments and Memorials." Identify the land the Vietnam Memorial is located on with the predominant use code "08 – Parks and Historic Sites."
2. Real	(6)	How would I report structures such as antennas and water towers?
Property Use		Antennas are reported as use code "73- "Navigation and Traffic Aids (Other than Buildings)", and water towers as use code "71 - "Utility Systems (Heating, Sewage, Water, and Electrical Systems)".
3. Legal Inte	erest	
3. Legal Interest	(7)	Are all 23 data elements required for leased and otherwise managed properties, specifically does Plant Replacement <i>Value, Historical Status,</i> and <i>Condition Index</i> apply to leased and otherwise managed properties?
		All data elements will apply to owned, leased and otherwise managed property (with exception of Historical Status which is not required for otherwise managed properties).
3. Legal Interest	(8)	Does a record for Government owned property contain the same information as a record for leased or otherwise managed property?
		Yes, all 23 data elements apply to owned, leased and otherwise managed property (although Historic Status is not required for otherwise managed property)
3. Legal Interest; Leased Properties	(9)	What data elements are required for leased properties (e.g., Value, Condition Index, etc.)? Are the previous lease fields optional?
		All 23 data elements are required for leased assets; other leased related data fields previously in the FRPP-IA have been dropped. For leased asset, only report condition for leases where the government is responsible for maintaining the condition of the asset.
3. Legal Interest;	(10)	An option for easements is not included in Legal Interest. Where does an easement get indicated?
Easement		If the property is Federally-owned and an easement is granted, the property should be reported with the Legal Interest as "owned" and easement should be reported in the Restrictions field. If the Federal Government has an easement onto non-Federally owned property, the property should not be reported.

 July 2005
 Revision Date: July 15, 2005
 Page 20

Data Element Keyword	1	Question
3. Legal Interest;	(11)	If the Government occupies a property via an easement, does the property need to be reported in the inventory?
Easement;		If the Government occupies a non-Federally owned property via an easement, the property does not need to be reported in the inventory. If it is Government-owned property and we have given an easement to another entity to occupy/use the property, then the property does get reported in the inventory as follows: the property should be reported with the <i>Legal Interest</i> as "owned" and easement should be reported in the <i>Restrictions</i> field.
3. Legal nterest;	(12)	How does an agency handle reporting data on concession-operated facilities?
Concessions;		For concession-operated facilities, the agency should first identify the <i>Legal Interest</i> , i.e., either Government-owned or Government-leased. If it is an owned property, the agency would then address the concession component in the <i>Using Organization</i> field.
3. Legal Interest;	(13)	How is a facility handled if it is only partially occupied by the Government?
Partially occupied;		For owned assets, report on the entire asset. For leased and otherwise managed assets, report on the portion addressed through the lease or other agreement.
4. Status		
4. Status;	(14)	How is the Status field handled in cases where the property is an outgrant or outlease?
Outgrant;		An outgrant is reported within the Status fields, under the Outgrant Indicator . The Outgrant Indicator is applicable to owned and leased property only. Within the Status field, the agency should first identify if the asset is active, inactive, or excess, then provide a "yes/no" as to whether or not the property is outgranted.
4. Status;	(15)	What values for Status and Outgrant Indicator should be provided for the following situations:
Outgrant; Jsing		Q: If the owned property is outgranted outside of the Reporting Agency but still within the Government,
Organization		a) If the owned property is outgranted outside of the Reporting Agency, but still within the Government, "yes" would be provided for <i>Outgrant Indicator</i> , with the Agency Bureau Code reported for the predominant <i>Using</i> <i>Organization</i> .
		Q: If the owned property is outgranted to a non-Federal Government entity?
		a) If the owned property is outgranted to a non-Federal Government entity, "yes" would be provided for <i>Outgrant Indicator</i> , with "9999-Non-Federal Government Entity" reported for <i>Using Organization</i> .
4. Status;	(16)	How should the information be entered if there is more than one Status?
		Agencies should report the predominant status of the property.
4. Status; Outgrant;	(17)	What percentage of constructed asset should be outgranted for a "Yes" response?
Outgrant,		Using the predominant status guideline, if less than 51% is not outgranted, then report "No" for <i>Outgrant Indicator</i> .
5. Historica	l Status	s
5. Historical Status	(18)	If the asset is located in a historical district but not on the registry, how is this reported?
Otatus		If asset is in an historical district and is not applicable to other values the <i>Historical Status</i> should be indicated as "4-Non-contributing element of NHL/NRL district".
5. Historical Status	(19)	Would properties that have been designated as historical to the foreign country in which they are located be identified as historical?
		No, the intent is to capture only those that fall under US Historic Preservation guidelines.
6. Reporting	g Agen	су
6. Reporting Agency; Restriction;	(20)	If Federal Government owned property is occupied via a Memorandum of Understanding (MOU) with another agency, who would report the facility?
		If the property is owned by the Federal Government and granted to another Federal agency via an MOU, the property is reported by the agency holding the title. All 23 data elements, including Restrictions are reported by the agency holding the title.
7. Using Or	ganizat	tion
7. Using	(21)	How should the information be entered if there is more than one Using Organization?
Organization;		Agencies should report the predominant user of the property.

Data Elementa Keyword		Question
8. Size		
8. Size; Structure Unit of Measure	(22)	We anticipate a problem if the same Real Property Use category code is used for structures that have different unit of measure, e.g., roads and bridges.
		The FRPC category codes are broad categories; therefore, internal agency systems should allow for more detailed units of measures.
9. Utilizatior	า	
9. Utilization	(23)	How do agencies report information for Utilization?
		Agencies should use the methodology provided for the utilization calculation. It is up to the agency in determining the specifics of design capacity and units of measure in their formula. The agency should report only by category code (1,2,3,4 not the specific percentage. Agencies have the option of reporting <i>Utilization</i> for remaining assets other than the 5 categories specified in the definition of <i>Utilization</i> ; see section 2.9 <i>Utilization</i> (<i>Performance Measure 1</i>).
9. Utilization;	(24)	For Utilization, what does design capacity mean for hospitals, laboratories, warehouses, etc.? Can you provide examples of formulas?
		For FRPC's definition of <i>Utilization</i> refer to section 2.9 <i>Utilization</i> (<i>Performance Measure 1</i>).
11. Conditio	n Inde	x
11. Condition	(25)	Will the FRPP-IA be able to accept negative values for Condition Index?
Index;		No, the condition index must be reported as a percentage (whole number – not a decimal) and cannot be negative. In case in which the agency's calculation results in a negative number, the percentage should be reported as zero.
13. Annual (Operat	ing Costs
13. Annual	(26)	Are Annual Operating Costs reported for the past or current fiscal year?
Operating Costs		Operating costs should be reported for past fiscal year (i.e., data represents FY2005, but it is submitted in Q1 of FY2006).
13. Annual	(27)	For categories of operating costs, should any additional costs be included beyond those indicated in the definition
Operating Costs		For owned and otherwise managed properties, agencies are required to include only those components that are in the data element definition: 1) Recurring maintenance and repair costs; 2) Utilities; 3) Cleaning and/or janitorial costs; and 4) Roads and grounds expenses. For leased properties agencies should report annual lease costs plus any additional government operating expenses (as defined above) not covered in the lease.
13. Annual Operating	(28)	How should agencies report <i>Annual Operating Costs</i> when a building is not metered? For instance, one meter exists for a number of connected buildings/structures.
Costs		Each agency will need to report operation and maintenance costs at the constructed asset level. In the example mentioned the agency might decide to allocate the costs amongst the buildings. The agency needs to obtain a waiver/agreement from OMB if there are any gaps in required data.
13. Annual Operating Costs	(29)	How are Annual Operating Costs reported to GSA/PBS for buildings in which agency has Delegated Authority status?
Costs		Agencies that lease space from GSA/PBS do not report this information to the inventory. GSA/PBS will be responsible for obtaining the required information from the agency and reporting the <i>Annual Operating Costs</i> for delegated buildings.
14. Main Lo	cation	
14. Main	(30)	For Main Location, do agencies fill out both Street Address and Latitude/Longitude information?
Location; Street address; Latitude/		Agencies must report Street Address OR Latitude/Longitude information. If they chose to report both, the system will accept this.
Longitude 14. Main	(31)	If there is a security concern limited to reporting <i>Main Location</i> information, how is the information reported?
Location;		If there is a security concern with provide <u>either</u> street address information <u>or</u> latitude/longitude information, the agency should report the street address for the main gate or entrance. If the asset is not located on a campus or installation, report the ZIP Code.
14. Main	(32)	How should an agency identify the Main Location for a linear structure, such as a road or fence?
Location;		Until a more developed Federal wide geospatial capability is available, an asset which does not have a street address or a lat/long should use the street address or lat/long of the <u>main gate</u> . If there is no main gate, agency should provide the zip code.

Data Element Keyword	t/	Question
15. Real Pro	operty	Unique Identifier
15. Real Property Unique (33		What is the distinction between the Real Property Unique Identifier versus the Installation/Sub-installation Identifier (noncontiguous)?
Identifier; Installation/Sub-installation Identifier		Real Property Unique Identifier provides a unique code for each asset (similar to a person's Social Security Number). The Installation/Sub-installation ID provided for each asset record will allow the grouping of asset by installations/Sub-installations for roll-up reporting.
16-19. City,	State,	Country
16. Location;	(34)	Are the Geo Location Codes (GLCs) for domestic and/or overseas properties?
GLC;	` ,	The GLCs are for both domestic and overseas properties.
20. Congres	ssional	District
20.	(35)	How should Congressional District data be handled for overseas locations?
Congressional District		The value "999" for oversees locations. The validation process alerts you if the Congressional District submitted by the agency is different than the system generated value.
21. ZIP Cod	le	
21. ZIP Code	(36)	What value for ZIP Code (or a postal code) do I provide for real property located in a United States territory or a foreign country?
		For real property located in a United States territory or a foreign country without a ZIP Code, the value "99999" should be entered.
23. Restrict	ions	
23. Restrictions;	(37)	How should the information be entered if there is more than one Restriction?
Restrictions,		If a property has multiple restrictions associated with it, agency should report all restrictions that apply. Partial restrictions should also be reported.
Data Submi	ission	
Data Submission	(38)	What do you include in a field if you don't have a value?
Submission		A waiver from OMB must be requested for any gaps in data. In this situation, a waiver validation will be compared to any missing data.
Data Submission	(39)	Is submission of any of the data elements optional?
Submission		Submission of the 23 data elements is not an option (except where noted). Agencies must make every effort to submit the data as accurately as possible beginning in October 2005. OMB recognizes that agencies may have difficulty collecting this data within the agency and that this is a business process issue that must be addressed by the SRPO with OMB. In cases where the data cannot be collected at the constructed asset/land parcel level, the agency SRPO needs to request a waiver from OMB.
Data Submission	(40)	How must our agency submit real property information? When does the official FRPP-IA reporting cycle begin?
Cubinission		Each agency must submit real property information annually as follows:
		a) Data for agencies' real property inventory is as of last day of each fiscal year. The fiscal year ends September 30 th .
		b) Agencies can begin uploading data to the Federal Real Property Profile Internet Application (FRPP-IA), via XML, for testing and validation beginning in September 2005. Starting October 15 th , official data submission and certification will begin. The cut-off date for data submission ends November 15 th . Federal agencies electing to update on the FRPP-IA (rather than using XML data submission) should also use these instructions as guidance.
Data Submission	(41)	If agencies upload data using the XML format, will they still need to go through the validation and certification process in FRPP-IA?
		Yes, the users will be required validation and certify the data online. Earlier, the file upload, error checking, and validation were done offline and then the file was uploaded in a manual step. With the modified FRPP-IA, all the manual steps will be automated and made available for the Agency Administrator.
Data	(42)	Can agencies have multiple data submissions to the system and then upload it once?
Submission		Yes, the agencies shall be allowed to import files from different regions, but only one official data submission shall be permitted.

Data Element/ Keyword	'	Question
Data Submission	(43)	Is there the potential for new data elements for FY2005 data submission? Will data elements be changing for FY2006?
		The 23 data elements are set for FY 2005. However, for FY 2006, the FRPC may decide to further refine the existing 23 data elements and to develop additional ones.
Data Submission; Summary Level	(44)	Can agencies provide some data elements at the summary (installation) level and others at the constructed asset level?
Reporting		Agencies must make every effort to report data element information at the constructed asset level. In instances where this is not possible for the FY 2005 inventory report, each agency's SRPO must communicate this to OMB via the waiver process.
Data	(45)	Last year we needed to pad field size to maximum length, will this be required for FY2005 data submission?
Submission; Field Length;		No padding necessary, the length specified in the Data Dictionary is the maximum length allowed.
GIS	(46)	Has there been discussion on how the GIS standards developed by the Federal Geographic Data Committee (established as a result of another EO) will relate to the GIS standards used for the modified FRPP-IA?
		Yes, the FRPC is aware of this issue, as there has been limited discussion regarding GIS standards and the Federal Geographic Data Committee. This issue is not being addressed for the FY 2005 inventory system; however, it will be dealt with for the future inventory system to be further developed.

5 RESTRICTIONS - CATEGORIES & CODES

The following Restriction categories and associated codes are used for the **Restrictions** data element. Report all restrictions that apply to each building, structure and parcel of land.

Code Restriction Category

- 1 Environmental Restrictions (clean-up based restrictions, etc.): Legally enforceable restrictions placed on the use of real property or any of its natural resources (e.g., surface water or ground water) due to the presence of hazardous substances, pollutants or contaminants (terms that are defined in the Comprehensive Environmental Response, Compensation and Liability Act (CERCLA), 42 U.S.C. 9601 (14) and (33)), and the need to protect human health and the environment from exposure to such hazardous substances, pollutants or contaminants. These restrictions could also be necessary due to the presence of petroleum, which is a type of contaminant that is not regulated by CERCLA but instead, typically, by the Solid Waste Disposal Act, 42 U.S.C. 6991, et seq. These restrictions can be temporary such as in the case where a cleanup of the contamination is being undertaken and limitations on the use of the property are required to allow the cleanup to safely proceed. These restrictions can also be permanent such as in the case where the cleanup is complete but at a level that allows for low levels of contamination to continue to be present as long as the full use of the property is curtailed (e.g., the property is cleaned to allow commercial or industrial uses, but not residential).
- Natural resource restrictions: Legally enforceable restrictions placed on the use of real property or any of its natural resources to protect a given resource from harm (e.g., an endangered species or its habitat), or to protect activities on the real property or the use of any of its natural resources from the harms caused by outside, natural forces (e.g., floodplains). In either case, the need to restrict the use of the property may be compelled either by a determination that such restrictions are necessary to achieve the purpose compelled by the applicable law, regulation or Executive Order (e.g., the Endangered Species Act), or due to a written agreement with other federal agencies or state or local government, that compel such restrictions (e.g., the terms of any authorization from the Army Corps of Engineers to build in a certain wetlands)
- 3 Cultural resource restrictions (archeological, historic, Native American resources, etc.): Legally enforceable restrictions placed on the use of real property by the owner of the property to protect and preserve historic or Tribal resources deemed worthy of preservation giving a government agency or preservation organization the right to review and approve changes to the historically or culturally significant property before they are undertaken.
- 4 Developmental (improvements) restrictions: Legally enforceable restrictions on land use to protect the health, safety and welfare of the community such as the kind of buildings that can be built on the property, what size the buildings may be and which materials can be used in their construction.
- 5 Reversionary clauses from deed: Interest that exists when the grant is limited such that it may possibly terminate on the occurrence of a condition subsequent and title to the property returns to the original owner.
- 6 Zoning restrictions: Municipal regulations having to do with structural and architectural designs of buildings and prescribing the use to which buildings within designated districts may be put.
- 7 Easements (including access for maintenance rights, etc.): A nonpossessory interest in the land of another that gives the party a right of use over the other person's property for a designated purpose.
- 8 Rights of way: A right belonging to a party to pass over land of another. The interest is the same as an easement with the owner of the soil retaining all other rights and benefits of ownership consistent with the easement. The phrase is also used to describe that strip of land upon which railroad companies construct their road bed and, when so used, the term refers to the land itself, not just the right of passage over it.
- 9 Mineral interests: An interest in minerals in land, with or without ownership of the surface of the land, and the right to take minerals or a right to receive a royalty.
- 10 Water rights: A legal right to use the water of a natural stream or water furnished through a ditch or canal, for general or specific purposes, such as irrigation, mining, power, or domestic use, either to its full capacity or to a measured extent or during a defined period of time.
- 11 Air rights: The right to use all or a portion of the air space above real property. Such right is vested by grant (e.g., fee simple, lease or other conveyance).
- 12 Other: All other restrictions that cannot be classified elsewhere.
- 13 Non applicable: Restrictions are non-applicable to the real property asset.

6 REAL PROPERTY PREDOMINANT USE CATEGORIES & CODES

Real Property Predominant Use Categories along with its description and associated two-digit code are listed below for each *Real Property Record Type* (Land-20, Building-35, Structure-40). A real property asset must have one and only one predominant use code.

Predominant Use Categories & Codes Associated With Land

Code	Land Predominant Use Classifications
01	Agriculture: Land under cultivation for food or fiber production.
04	Grazing: Conservation lands primarily administered to preserve, protect, manage, or develop grass and other forage resources suitable for livestock. Exclude Wilderness Areas from this classification.
07	Forest and Wildlife: Conservation lands primarily administered to preserve, protect, manage, or develop timber, wildlife, watershed, and recreational resources. Exclude Wilderness Areas from this classification.
08	Parks and Historic Sites: Land administered for cemeteries, memorials, monuments, parks (national, historical, military, memorial, and national capital), sites (battlefield and historic), parkways, and recreation areas. Exclude Wilderness Areas from this classification.
09	Wilderness Areas: Land designated by Congress as a part of the National Wilderness Preservation System.
10	Office Building Locations: Land containing office buildings or future planned office buildings, to include military headquarters buildings.
11	Miscellaneous Military Land: Department of Defense (DoD) and U.S. Coast Guard (USCG) controlled land used for military functions that cannot be classified elsewhere.
12	Airfields: Land used for military air bases or air stations, and military or civilian landing fields.
13	Harbor and Port: Land used for harbor and port facilities.
14	Post Offices: Land used in conjunction with a Post Office and used predominately as a general service and access area.
15	Power Development and Distribution: Land used for power development and distribution projects.
16	Reclamation and Irrigation: Land used for reclamation and irrigation projects.
18	Flood Control and Navigation: Land used for flood control and navigation projects.
19	Vacant: Land not being used.
20	Institutional: Land used for institutional purposes such as hospitals, prisons, schools, libraries, chapels, and museums.
30	Housing: Land used primarily for public housing projects, military personnel quarters, and dwellings for other federal personnel.
40	Storage: Land used primarily for supply depots and other storage.
50	Industrial: Land used for physical plants engaged in producing and manufacturing ammunition, aircraft, ships, vehicles, electronic equipment, chemicals, aluminum, magnesium, etc.
65	Space Exploration: Land used in direct support of space exploration and utilization, including launch and test sites, emergency landing sites (not airfield), and astronaut training.
70	Research and Development: Land used directly in basic or applied research such as in science, medicine, and engineering.
72	Communications Systems: Land used for telephone and telegraph lines, data transmission lines, satellite communications, and other communications facilities or towers.

Code	Land Predominant Use Classifications
73	Navigation and Traffic Aids: Land used for aircraft and ship navigation aids, such as beacon lights, antenna systems, ground control approach systems, and obstruction lighting.
81	Training Land: Land containing training buildings, or land that is used to conduct outdoor training, such as firefighting, weapons training, or other military training activities.
80	All Other Land: Land that cannot be classified elsewhere.

Predominant Use Categories & Codes Associated with Buildings

Code	Building Predominant Use Classifications
10	Office: Buildings primarily used for office space or military headquarters.
14	Post Office: Buildings or portions of buildings used as a Post Office.
21	Hospital: Buildings used primarily for furnishing in-patient diagnosis and treatment under physician supervision and havin 24-hour-a-day registered graduate nursing services. This category also includes medical laboratories used for routin testing. This category excludes buildings used directly in basic or applied medical research.
22	Prison (Government-owned only): Buildings under the jurisdiction of the Department of Justice or Department of Defense used for the confinement of federal or military prisoners.
23	School: Buildings used primarily for formally organized instruction, such as schools for dependent children of federal employees, Indian schools, and military training buildings including specialized training facilities.
29	Other Institutional Uses: Buildings used for institutional purposes other than schools, hospitals, and prisons, such a libraries, chapels, museums, and out-patient clinics. This category also includes food preparation and dining facilities buildings housing entertainment and recreational activities, and visitor's centers.
30	Family Housing: Buildings primarily used as dwellings for families/dependents. Includes apartment houses, single house row houses, public housing, military personnel housing, federal employee housing, and housing for institutional personnel.
31	Dormitories/Barracks: Buildings primarily used as dwellings for housing individuals (without families/dependents).
41	Warehouses: Buildings used for storage, such as ammunition storage, covered sheds, and buildings primarily used for storage of vehicles or materials. Also included are underground or earth covered ammunition storage bunkers are magazines. This category excludes water reservoirs and POL storage tanks which are storage structures.
50	Industrial: Buildings specifically designed and primarily used for production or manufacturing, such as the production manufacture of ammunition, aircraft, ships, vehicles, electronic equipment, fish production, chemicals, aluminum, ar magnesium. Included are buildings that house utility plants or utility system components such as pump stations or valves.
60	Service: Buildings used for service activities, such as maintenance and repair shops, dry cleaning plants, post exchang stores, airport hangars, and buildings primarily used for vehicle maintenance and repair.
72	Communications Systems: Buildings used for telephone and telegraph systems, data transmission, satelli communications, and/or associated with radio towers or other communications facilities.
73	Navigation and Traffic Aids: Includes buildings that house aircraft or ship navigation and traffic aids, such as beacon light antenna systems, ground control approach systems, and obstruction lighting.
74	Laboratories: Buildings used directly in basic or applied research in the sciences (including medicine) and in engineerin such as medical laboratories; meteorological research laboratories; and buildings used in designing, developing, and testir of prototypes and processes for chemistry and physics. This category excludes medical or industrial laboratories used for routine testing.
80	All Other: Buildings that cannot be classified elsewhere.

Predominant Use Categories & Codes Associated with Structures

Code	Structure Predominant Use Classifications
12	Airfield Pavements: Runways, helicopter landing pads, taxiways, and aprons.
13	Harbors and Ports: Docks, piers, wharves, jetties and breakwaters, and other harbor, port, or coastal facilities.
15	Power Development and Distribution: Hydroelectric and other power development projects that produce power for resale (generally consisting of dams and powerhouses). Include transmission lines that are an integral part of federal power development, even if the power is produced by another federal agency.
16	Reclamation and Irrigation: Canals, laterals, pumping stations, storage, and diversion dams.
18	Flood Control and Navigation: River improvements, revetments, dikes, dams, and docks.
40	Storage (other than buildings): Storage tanks, silos, igloos, underground vaults, and open storage improved areas. This category includes water reservoirs and POL storage tanks.
50	Industrial (other than buildings): Structures and facilities (other than buildings) used for production or manufacturing, such as sliding shipways, retaining basins, and pipelines.
60	Service (other than buildings): Structures used for maintenance and repair, such as underground fueling systems, vehicle washing and greasing facilities, aircraft bore sight ranges, guided missile maintenance facilities, and ship repair structures.
65	Space Exploration Structures: Structures used in direct support of space exploration and testing, including test structures, and specialized associated structures that cannot be classified elsewhere.
66	Parking Structure: Independent structures for non-residential parking of more than two vehicles.
70	Research and Development (other than Laboratories): Structures and facilities used directly in basic or applied research in science, medicine, and engineering, such as facilities used in the design, development, and testing of prototypes and processes and space and aeronautics research and development. Excludes facilities used for routine testing.
71	Utility Systems: Heating, sewage, water, and electrical systems when they serve several buildings or other structures of an installation. When these systems serve a single building that is reported separately, include the utility systems' cost in the cost of the building. Includes heating plants and related steam and gas lines; sewage disposal plants; storm and sanitary sewer lines; water treatment plants, wells, pump houses, reservoirs, and pipelines. Also includes electrical substations, standby or auxiliary power plants, lighting structures, and conduits.
72	Communications Systems: Telephone and telegraph lines, data cables, radio towers, and other communications-related structures.
73	Navigation and Traffic Aids (other than buildings): Structures for aircraft and ship navigation aids, such as beacon lights, antenna systems, ground control approach systems, and obstruction lighting. Includes demarcation lighting along runways, taxiways, and other airfield pavements.
75	Recreational (other than buildings): Outdoor recreational structures such as athletic fields and courts, stadiums, golf courses, and ski slopes.
76	Roads and Bridges: Federally-owned highways, roads, related culverts, and connecting bridges. Includes surfaced and unsurfaced roads within national parks and forests, military installations, and other federal installations.
77	Railroads: Tracks, bridges, tunnels, and fuel or water stations servicing railroads.
78	Monuments and Memorials: Federal monuments, memorials, and statues.
79	Miscellaneous Military Facilities: Structures and facilities of DoD and USCG used for military functions that are not included in any other classification.
82	Weapons Ranges: Ranges where weapons are fired, and areas where explosives are detonated.
80	All Other: Sidewalks, parking areas, fences, and walking trails that cannot be readily classified under the above categories. Includes improvements to public domain lands, such as drainage, grading, and landscaping.

 July 2005
 Revision Date: July 15, 2005
 Page 28

APPENDICES

- A. ACRONYMS
- B. QUICK GUIDE EXCEPTIONS TO MANDATORY DATA ELEMENTS
- C. QUICK GUIDE PREDOMINANT USE CATEGORIES & CODES
- D. QUICK GUIDE DATA DICTIONARY
- E. AGENCY BUREAU CODES

APPENDIX A: ACRONYMS

CI Condition Index

FRPC Federal Real Property Council

FRPP-IA Federal Real Property Profile – Internet Application

FRV Functional Replacement Value

FY Fiscal Year

GSA General Services Administration

ID Identifier

OGP Office of Government wide Policy
OMB Office of Management & Budget

PBS Public Buildings Service

POL Petroleum, Oil and Lubricant (as in POL Pipelines)

PP&E property, plant and equipment
PRV Plant Replacement Value
SRPO Senior Real Property Officer
XML Extensible Markup Language

QUICK GUIDE - EXCEPTIONS TO MANDATORY DATA ELEMENTS

			Real P	Property (Reco	ord) Type		Legal Inter	est
			Land	Building	Structure	Owned	Leased	Otherwise Managed
Data E	lement #	Data Element Name	Υ	Υ	Υ	Y	Y	Υ
1		Real Property Type	Υ	Υ	Υ	Υ	Y	Υ
2		Real Property Use	Υ	Υ	Y	Υ	Y	Y
3		Legal Interest	Υ	Y	Υ	Υ	Y	Υ
4	+	Status	Υ	Y	Υ	Υ	Y	Υ
		Outgrant Indicator	Υ	Υ	Υ	Υ	Υ	NA
5		Historical Status	Υ	Υ	Υ	Υ	Y	NA
6		Reporting Agency	Υ	Y	Υ	Υ	Y	Υ
7		Using Organization	Υ	Υ	Υ	Υ	Υ	Υ
8	+	Size						
		Urban/Rural Acres	Υ	NA	NA	Υ	Y	Υ
		Gross Square Feet	NA	Y	NA	Υ	Υ	Υ
		Structure/ Unit of Measure	NA	NA	Υ	Υ	Y	Υ
9	(PM)	Utilization	NA	Y*	NA	Υ	Y	Υ
10		Value	NA	Y	Υ	Υ	Υ	Υ
11	(PM)	Condition Index	NA	Υ	Υ	Υ	Y*	Υ
12	(PM)	Mission Dependency	Υ	Υ	Υ	Υ	Y	Υ
13	(PM)	Annual Operating Costs	Υ	Υ	Υ	Υ	Υ	Υ
14	+	Main Location (either)	Υ	Υ	Υ	Y	Υ	Υ
		Street Address						
		Latitude/Longitude						
15		Real Property Unique Identifier	Υ	Υ	Υ	Y	Υ	Υ
16		City	Υ	Υ	Υ	Υ	Y	Υ
17		State	Υ	Υ	Υ	Υ	Υ	Υ
18		Country	Y	Υ	Y	Υ	Y	Υ
19		County	Y	Υ	Y	Υ	Y	Υ
20		Congressional District	Υ	Υ	Υ	Υ	Υ	Υ
21		ZIP Code	Υ	Υ	Υ	Υ	Υ	Y
22	+	Installation/Sub-Installation Identifier	Υ	Y	Y	Υ	Y	Υ
23		Restrictions	Υ	Υ	Υ	Υ	Υ	Υ

Summary of Exceptions:

- Historical Status is not reported for "Otherwise Managed" property. Historical Status is reported on all buildings, structures and land assets, except those land assets that have been evaluated and for which disclosure of historic status is restricted based upon EO 13007 and Section 304 of the National Historic Preservation Act.
- Value is not reported for Land.
- Condition Index is not reported for Land. For leased assets, only report Condition Index for leases where the Government is responsible for maintaining the condition of the asset.
- *Utilization* is only required for 5 Building Use Categories; optional for all other assets

Legend:

- Y: Data is reported to inventory (however it may be dependent on *Real Property Record Type* or *Legal Interest* value)
- NA: Not Applicable/not reported to inventory
- +' Indicates composite field
- *' Refer to exception notes
- PM: Performance Measure

LAND PREDOMINANT USE **CATAGORIES**

BUILDING PREDOMINANT USE **CATAGORIES**

Predominate Use Category

Post Office

Office

Hospital

Prison (Government Owned only)

Other Institutional Uses

School

Dormitories/Barracks

Warehouses

Industrial

Service

Family Housing

_	
	STRUCTURE PREDOMINANT USE CATAGORIES & UNITS of MEASURE
Ц	

Code	Predominate Use Category	Code
-	Agriculture	10
4	Grazing	14
7	Forest and Wildlife	21
ω	Parks and Historic Sites	22
6	Wilderness Areas	23
10	Office Building Locations	59
7	Miscellaneous Military Land	30
12	Airfields	31
13	Harbor and Port	41
14	Post Office	20
15	Power Development and Distribution	09
16	Reclamation and Irrigation	72
18	Flood Control and Navigation	73
19	Vacant	74
20	Institutional	80
30	Housing	
40	Storage	
20	Industrial	
65	Space Exploration	
20	Research and Development	
72	Communications Systems	
73	Navigation and Traffic Aids	
81	Training Land	
80	All Other	

Navigation and Traffic Aids Communications Systems

Laboratories

All Other

			Valid Units of
1	Code	Predominate Use Category	Measure
1	12	Airfields Pavements	Square Yards
- 	13	Harbors and Ports	Square Yards
	15	Power Development and Distribution	Each, Linear Feet
	16	Reclamation and Irrigation	Each, Linear Feet
1	18	Flood Control and Navigation	Each, Linear Feet
- 	40	Storage (other than buildings)	Each, Linear Feet
-	20	Industrial (other than buildings)	Each, Linear Feet
- 	09	Service (other than buildings)	Each
-	92	Space Exploration Structures	Each
- 	99	Parking Structures	Square Yards
-	20	Research and Development (other than Labs)	Each
- 	71	Utility Systems	Each, Linear Feet, Miles
-	72	Communications Systems	Each, Miles
-	73	Navigation and Traffic Aids (other than buildings)	Each
-	75	Recreational (other than buildings)	Each
-	9/	Roads and Bridges	Lane Miles, Square Yards
-	2.2	Railroads	Miles
-	78	Monuments and Memorials	Each
-	62	Miscellaneous Military Facilities	Each
-	82	Weapons Ranges	Each
=	80	All Other	Each, Lane Miles, Linear Feet, Miles, Square Yards

The following valid codes for the "picklists" associated with the 23 data elements (and additional composite fields) are to be used for XML data submission. Unless otherwise noted all 23 data elements are:

- To be reported as the constructed asset level (i.e., constructed asset level for buildings and structures and the parcel level for land). If constructed asset level reporting cannot be accomplished, waiver from OMB must be obtained.
- Applicable for all Property Types (land, building, structures)
- Applicable for all Legal Interests (owned, leased, otherwise managed) ci ε;

Fieldname	To Report	246.	l enouth	Data Element Manned to Previous	Notes
	1000		(Maximum)	FRPP-IA	
Real Property Type		Numeric	2	"Record Type"	
Land	20	numeric	2	same	
Building	35	numeric	2	same	
Structure	40	numeric	2	same	
With OMB waiver Installation	10	numeric	8	same	Type 10 installation records are applicable only for summary level reporting of constructed assets (OMB waiver is required). A Type 10 installation record is used in conjunction with at least one constructed asset record (Type 20, Type 35, Type 40) to report just the summary information.
Real Property Use		Numeric	2	"Usage Code"	Use code used is based on Real Property Type.
A. Land (Type 20) Usage Categories				Land "Usage Code"	Omitted from former list: Trust Land (90), Interim Use (95) Note: only one predominant use code for each parcel/land record
Agriculture	10	numeric	2	same	
Grazing	04	numeric	2	same	
Forest and Wildlife	20	numeric	2	same	
Parks and Historic Sites	08	numeric	2	same	
Wilderness Areas	00	numeric	2	same	
Office Building Locations	10	numeric	2	same	
Miscellaneous Military Land	11	numeric	2	renamed	Renamed and differentiated from former "Military -11"
Airfields	12	numeric	2	same	
Harbor and Port	13	numeric	2	same	
Post Office	14	numeric	2	same	
Power Development and Distribution	15	numeric	2	same	
Reclamation and Irrigation	16	numeric	2	same	
Flood Control and Navigation	18	numeric	2	same	
Vacant	19	numeric	2	same	
Institutional	20	numeric	2	same	
Housing	30	numeric	2	same	
Storage	40	numeric	2	same	
Industrial	50	numeric	5	same	
Space Exploration	65	numeric	5	new	New Usage Code
Research and Development	70	numeric	2	same	
Communications Systems	72	numeric	2	same	
Navigation and Traffic Aids	73	numeric	2	same	
Training Land	81	numeric	2	new	New Usage Code, differentiated from former "Military -11"
All Other	80	numeric	2	same	
B. Building (Type 35, 30) Usage Categories				Building "Usage Code"	Omitted from former Building Usage list: Storage (40), Interim Use (90), Trust Building (99)
* Office	10	numeric	2	same	* Utilization Field value Required
Post Office	14	numeric	2	same	
* Hospital	21	numeric	2	same	*Utilization Field value Required
Prison (Government Owned only)	22	numeric	2	same	
School	23	numeric	2	same	
Other Institutional Uses (such as Libraries	00	nımeric	6	same	

#	Data Element Fieldname	List of Values - "Pick List"	Valid Codes To Report	Data Type	Field Length (Maximum)	Data Element Mapped to Previous FRPP-IA	Notes
	*	Family Housing	30	numeric	2	renamed	*Utilization Field value Required; Renamed and differentiated from former "Housing-30"
	*	Dormitories/Barracks	31	numeric	2	new	"Utilization Field Required; NEW Usage Code, differentiated from former "Housing-30"
	*	Warehouses	41	numeric	2	weu	"Utilization Field Required; New Usage Code, differentiated from former "Storage - 40"
		Industrial	20	numeric	2	same	
		Service	09	numeric	2	same	
		Communications Systems	72	numeric	2	same	
	-	Navigation and Traffic Aids	73	numeric	2	same	
	*	Laboratories	74	numeric	7	new/rename	*Utilization Field Required; New Usage Code, differentiated from former "R&D - 70"
		All Other	80	numeric	2	same	
2C.	C. Structure (Type 4	C. Structure (Type 40) Usage Categories				Structure "Usage Code"	Omitted from former Structure Usage list: Interim Use (90)
		Airfields Pavements	12	numeric	2	same	
		Harbors and Ports	13	numeric	2	same	
		Power Development and Distribution	15	numeric	2	same	
		Reclamation and Irrigation	16	numeric	2	same	
		Flood Control and Navigation	18	numeric	2	same	
		Storage (other than buildings)	40	numeric	2 6	same	
		Service (other than buildings)	09	numeric	2 2	same	
		Space Exploration Structures	65	numeric	2	new	New Usage Code
		Parking Structures	99	numeric	2	weu	New Usage Code
		Research and Development (other than	20	numeric	2	same	
		Labs)	7.4	nimeric	0	ewes	
		Communications Systems	72	numeric	2 0	Samo Samo Samo	
		Navigation and Traffic Aids (other than	73	numeric	2 0	same	
		buildings)	2		7	Salic	
		Recreational (other than buildings)	75	numeric	2	new	New Usage Code
		Roads and Bridges	92	numeric	2	same	
		Railroads	77	numeric	5	same	
		Monuments and Memorials	78	numeric	2	same	
		Miscellaneous Military Facilities	6/	numeric	2 0	same	ALT MILLS OF THE STATE OF THE S
		weapons Kanges	87	numeric	7	new	NEW Usage Code, differentiated from former Miscellaneous Military Facilities -79"
		All Other	80	numeric	2	same	
eć.	Legal Interest			Alpha	~	"Property Type"	
		Federal Government Owned Property	9	alpha	-	same	
		Federal Government Leased Property (lessee)	_	alpha	-	same	
		Otherwise Managed: State Government Owned Property	တ	alpha	-	new	
		Otherwise Managed: Foreign Government Owned Property	ш	alpha	-	new	
4	Status (composite field)			Alpha	-	New Data Element	
		Active	∢	alpha	-	new	
		Inactive	_	alpha	-	new	
		Excess	Ш	alpha	1	new	

andmark (NHL); Listed (NRL); Listed (NRE); lement of NHL/NRL storic ode ode sınment Entity storic storic ode sınment Entity sçs	#	Data Element Fieldname	List of Values - "Pick List"	Valid Codes To Report	Data Type	Field Length	Data Element Mapped to Previous	Notes
Historical Status National Historic Landmark (NHL); National Register Listed (NRE); National Register Listed (NRE); National Register Listed (NRE); Non-confluence dement of NHL/NRL Land Reporting Agency Size (Composite Field) Building Records (20) Rural Acres Composite Field) Building Records (20) Rural Acres Composite Field) Gross Square Feet Control Measure: Building Records Control Measure: Composite Field) Building Records Composite Field) Composite Field Composite Field) Composite Field) Composite Field) Composite Field) Composite Field Composite	4.1	Outgrant Indicator	Is property outgranted /outleased?	Υ, Ν	alpha	-	new	Applicable for owned and leased property only
National Historic Landmark (NHL); National Register Eligible (NRE); National Register Eligible (NRE); National Register Eligible (NRE); Non-contributing element of NHLNRL Non-contributing element of NHLNRL Non-training element of NHLNRL Non-training element of NHLNRL Size	က်	Historical Status			Numeric	-	New Data Element	Otherwise managed property is excluded for Historical Status. Historical Status is reported on all buildings, structures and land assets, except those land assets that have been evaluated and for which disclosure of historic status is restricted based upon EO 13007 and Section 304 of the National Historic Preservation Act.
National Register Listed (NRL); National Register Eligible (NRE); Nan-contributing element of NHLNRL district; Non-contributing element of NHLNRL district; Non-contributing element of NHLNRL district; Non-Evaluated, Not Historic Non-Federal Government Entity Size (Composite Field) Rural Acres Building Records (20) Rural Acres Composite Field) Gross Square Feet For Summary Number of Buildings Structural Unit (Size) Composite Field Composite Field Composite Fi			National Historic Landmark (NHL);	1	numeric	1	new	
National Register Eligible (NRE); Not Contributing element of NHLNRL Non-contributing element of NHLNRL Non-contributing element of NHLNRL Not Evaluated, Evaluated, Not Historic Reporting Agency/Bureau Code Non-Federal Government Entity Size Non-Federal Government Entity Non-Federal Government Entity Non-Federal Government Entity Size Non-Federal Government Entity Non-Federal Government Entity Non-Federal Government Entity Size			National Register Listed (NRL);	2	numeric	1	new	
Non-contributing element of NHL/NRL district			National Register Eligible (NRE);	3	numeric	1	new	
Not Evaluated Not Historic			Non-contributing element of NHL/NRL district:	4	numeric	-	new	If asset is in Historic District and other values do not apply, then use 4.
Reporting Agency Reporting Agency Agency/Bureau Code Using Organization Agency/Bureau Code Composite Field Non-Federal Government Entity			Not Evaluated	5	numeric	1	new	
Reporting Agency Agency/Bureau Code			Evaluated, Not Historic	9	numeric	1	new	
Using Organization	.9	Reporting Agency			Numeric	4	"Agency Code"	
Using Organization Agency/Bureau Code			Agency/Bureau Code	*	numeric	4		*See Agency/Bureau Code list maintained by GSA
Agency/Bureau Code	7.	Using Organization			Numeric	4	"Occupant Agency" (for Buildings)	Expanded to Land and Structures for asset level reporting
Size (Composite Field) Land Records (20) Building Records (35) Gross Square Feet For Summary Level Reporting Structure Records (40) Structural Unit of Measure: Each Lane Miles Linear Feet Miles Linear Feet Miles Linear Feet			Agency/Bureau Code	*	numeric	4		*See Agency/Bureau Code list maintained by GSA
Size (Composite Field) Land Records (20) Building Records (35) For Summary Level Reporting Structure Records (40)			Non-Federal Government Entity	9999	numeric	4		Non-Federal Government Entity includes private sector and concession-operated entities
Composite Field) Land Records (20) Building Records (35) For Summary Level Reporting Structure Records (40)	œί	Size			Numeric	9+5	(see below)	New element for structures.
Building Records (35) (35) For Summary Level Reporting Structure Records (40)		(Composite Field)				decimal		
Building Records (35) For Summary Level Reporting Structure Records (40)	8A.	Land Records (20)						
Building Records (35) For Summary Level Reporting Structure Records (40)			Rural Acres		numeric	9 + 2 decimal places	"Rural Acres"	Provide the number of acres, preferably to the nearest tenth acre (one decimal). Database will accept up to two decimals.
Building Records (35) For Summary Level Reporting Structure Records (40)			Urban Acres		numeric	9 + 2 decimal places	"Urban Acres"	Ѕате аѕ аbove.
For Summary Level Reporting Structure Records (40)	8B.	Building Records (35)						
For Summary Level Reporting Structure Records (40)			Gross Square Feet		numeric	9 + 2 decimal places	"Gross Square Feet"	
Structure Records (40)		For Summary Level Reporting	Number of Buildings		numeric	6	"Number of Buildings"	Use with Installation (Record Type 10) to report buildings at a summary level. OMB waiver is required.
Structural Unit (Size) Unit of Measure: Each	8C.	Structure Records (40)					New Data Element	Size of structure should be reported according to the units of measure table below, based on the structure's predominant use (Real Property Use - Data Element #2)
Unit of Measure: Each Each Lane Miles Linear Feet Miles			Structural Unit (Size)		numeric	9 + 2 decimal places	new	Provide the size or quantity of the structure.
Each Lane Miles Linear Feet Miles			Unit of Measure:		numeric	1	new	Provide the code associated with the appropriate unit of measure. Refer to the Unit of Measure Table below.
Lane Miles Linear Feet Miles			Each	1	numeric	-	new	
Linear Feet Miles			Lane Miles	2	numeric	-	new	
INIIES			Linear Feet	ω <	numeric		new	
Square Yards			Square Yards	5	numeric	- 1	new	

Notes		ure												iles				ards					near	fards	Land is evoluded for Hillization:	Land is excluded on unitation, Refer to Categories & Percent Utilization Table 2. Utilization will be captured as a percent utilization on a scale of 0 to 100%, mapped to the Categories & Percent Utilization Table, and be reported by					Land is excluded for Value (for Buildings and Structures only)		Land is excluded for Condition Index	Land is excluded by Condition friends. The formal period of as a percentage (a whole number, not a decimal) and cannot be negative. In cases in which the Agency's calculation results in a negative number, the percentage should be reported as zero.				
		Valid Units of Measure	Square Yards	Square Yards	Each, Linear Feet	Each, Linear Feet	Each, Linear Feet	Each, Linear Feet	Each, Linear Feet			Square Yards		Each, Linear Feet, Miles	Miles			Lane Miles, Square Yards					Each, Lane Miles, Linear	Feet, Miles, Square Yards	ovo si bac I	Refer to Category Capted the Categories	on Conform				Land is exc		Jand is exc	The CI must be recurred decimal) and can calculation results reported as zero.				
Data Element Mapped to Previous FRPP-IA	sure Table	-	Square			Each,	Each,	Each,	Each,	Each	Each			Each,	Each, Miles	nan Each	Each	Lane	Miles	Each	Each	Each	Each,	Feet, N	Now Data Flomont		new	new	new	new	New Data Element		New Data Flement		i	New Data Element	new	New new
Field Length (Maximum)	Unit of Measure Table	ategory		:	t and Distributio	igation	lavigation	buildings)	huildings) ר	buildings)	structures		lopment (other		stems	fic Aids (other th	than buildings)			morials	rry Facilities				-	-	-		1	1	9+2 decimal	places	č			-	1	
Data Type		Predominate Use Category	Airfields Pavements	Harbors and Ports	Power Development and Distribution	Reclamation and Irrigation	Flood Control and Navigation	Storage (other than buildings)	Industrial (other than buildings)	Service (other than buildings)	Space Exploration Structures	Parking Structures	Research and Development (other than Labs)	Utility Systems	Communications Systems	Navigation and Traffic Aids (other than buildings)	Recreational (other than buildings)	Roads and Bridges	Railroads	Monuments and Memorials	Miscellaneous Military Facilities	Weapons Ranges	All Other		Nimorio		numeric	numeric	\vdash		Numeric		Nimeric			Numeric	numeric	numeric
Valid Codes To Report		Code														73	75		77	78		82						2	3	4			Othroligh 100				1	3 2
List of Values - "Pick List"																											Over Utilized	Utilized	Under Utilized	Not Utilized							Mission Critical	Mission Dependent, Not Critical Not Mission Dependent
Data Element Fieldname																									I Hili zotion	Cenformance (Performance Measure #1)					Value		Condition Index (CI)	(Performance Measure #2)		Mission Dependency (Performance Measure #3)		
#																									σ	i					10.		1		!	12.		

Notes	Annual operating and maintenance costs to include for owned and otherwise managed property are: 1. Recurring maintenance and repair costs 2. Utilities 3. Cleaning and/or janitorial costs 4. Roads and ground expenses For leased properties, report annual contract costs only.	Agencies must report Street Address OR Lat/Long. System will accept both if Agency reports both. Waiver from OMB is required if there are security concerns.	Asset level Street Address is now required, refer to Guidance for unacceptable Street Address values. For assets that do not have a specific street address and there is a security issue associated with reporting the latitude/longitude: Report the street address for the main gate or main entrance if the asset is the street address for the main gate or main entrance if the asset is installation or campus. If the asset is not located on an installation or campus, report the ZIP code in this field (as well as in ZIP Code field.)	Formerly Record Type 11; report in either decimal format or degrees, minutes, seconds	Formerly Record Type 11; report in either decimal format or degrees, minutes, seconds	σ	*Use GLCs maintained by GSA (www.gsa.gov/glc)	Provide 5 digit ZIP Code plus 4 digit suffix if known		Provided by agency; optional data element Provided by agency	Provided by agency	Multiple Restriction values can be provided for each asset and are to be separated by a comma.							
Data Element Mapped to Previous FRPP-IA	New Data Element	New Data Element	"Installation Street Address"	"Latitude"	"Longitude"	New Data Element	"City or Town"	"State"	"County or Country"	"County or Country"	"Congressional District"	"Zip code/suffix"	(woled ees)	"Installation Name" "Installation Number"	"Site code"	New Data Element	new	new	new
Field Length (Maximum)	9+2 decimal places	140 total	100	20	20	24	4	2	ဇ	ဇ	20	6	130 total	100 24	9	2	2	2	2
Data Type	Numeric	Alpha	Alpha	Alpha	Alpha	Alpha	Alpha	Alpha	Alpha	Alpha	Alpha	Alpha	Alpha	<i>Alpha</i> Alpha	Alpha	Numeric	numeric	numeric	numeric
Valid Codes To Report							*GLC City Code	*GLC State Code	*GLC Country Code	*GLC County							01	02	04
List of Values - "Pick List"						Real Property Unique Identifier	Name of the City	Name of the State	Name of the Country	Name of the County	Congressional District Code	U.S Postal Zip code					Environmental Restrictions	Cultural Resource Restrictions	Developmental Restrictions
Data Element Fieldname	Annual Operating Costs (Performance Measure #4)	Main Location (Composite Field)	Street Address	Latitude	Longitude	Real Property Unique Identifier	City	State	Country	County	Congressional District	Zip code	Installation / Sub- Installation (Composite Field)	Installation Name Installation	Sub-Installation Identifier	Restrictions			
**	13.	14	14.1	14.2	14.3	15.	16.	17.	18.	19.	20.	21.	22.	22.1	22.3	23.			

**	Data Element Fieldname	List of Values - "Pick List"	Valid Codes To Report	Data Type	Field Length (Maximum)	Data Element Mapped to Previous FRPP-IA	Notes
		Reversionary Clauses from Deed	90	numeric	2	new	
		Zoning Restrictions	90	numeric	2	new	
		Easements	20	numeric	2	new	
		Rights-of-way	80	numeric	2	new	
		Mineral Interests	60	numeric	2	new	
		Water Rights	10	numeric	2	new	
		Air Rights	11	numeric	2	new	
		Other	12	numeric	2	new	
		Not Applicable	13	numeric	2	new	



U.S.General Services Administration

Office of Governmentwide Policy Real Property Policy Division 1800 F Street, NW Washington, DC 20405 202.501.0856

www.gsa.gov