13.0 Reference List

- Anacostia Watershed Restoration Partnership. 2009. Indian Creek Subwatershed Action Plan. Available at: http://www.anacostia.net/Restoration_Plan/download/ActionPlans/Indian_Creek.html. Accessed June 30, 2015.
- Absher, V. 2015. Pers. Comm. Email correspondence with Vicki Absher, GSA, on May 20, 2015.
- American Bird Conservancy. 2015. Glass Collisions: An End to Birds Dying at Windows. Available at: http://abcbirds.org/program/glass-collisions/. Accessed September 30, 2015.
- Babar, S. 2015. Floodplain Department of Permitting, Inspections and Enforcement, Utility and Technical Support Section, Largo, MD, to A. Anolik, Louis Berger, regarding base flood elevations. February 20, 2015.
- Baird, A. 2014. Scoping memorandum received from Alli Baird, Coastal Zone Locality Liaison, Virginia Department of Conservation and Recreation, regarding impacts to biological resources in the vicinity of the Springfield Site. October 17, 2014.
- Barsoum, E.L. 1995a. Central National Bank, National Register Nomination Form, Prepared by the District of Columbia Historic Preservation Office, Washington, D.C.
- Barsoum, E.L. 1995b. Hotel Washington, National Register Nomination Form, Prepared by the District of Columbia Historic Preservation Office, Washington, D.C.
- Barsoum, E.L. 2006. Temperance Fountain National Register Nomination Form, Prepared by the National Conference of State Historic Preservation Officers, Washington, D.C.
- Beauchamp, T. 1973a. South Side of the 800 Block of F Street, NW, National Register Nomination Form, Prepared by the National Capital Planning Commission, Washington, D.C.
- Beauchamp, T. 1973b. Willard Hotel, National Register Nomination Form, Prepared by the National Capital Planning Commission, Washington, D.C.

- Beauchamp, T. 1974. Washington Branch, National Bank of Washington, NW, National Register Nomination Form, Prepared by the National Capital Planning Commission, Washington, D.C.
- Beauchamp, T. 1983. Downtown Historic District, National Register Nomination Form, Prepared by the National Capital Planning Commission, Washington, D.C.
- Beauchamp, T. and A.H. Adams. 1983. Fifteenth Street Financial Historic District, National Register Nomination Form, Prepared by the Historic Preservation Division, Department of Consumer and Regulatory Affairs, Washington, D.C.
- Bilvardi, V. 2015. Pers. Comm. Correspondence between Vahid Bilvardi, DC Water, and Thomas Payne, Louis Berger. March 2, 2015. Blume, H.P. 2011. Global Climate Change Effects on Soils. Institute of Plant Nutrition and Soil Science.
- BoltBus. n.d. Greenbelt Tickets. Available at: www. boltbus.com. Accessed February 17, 2015.
- Boward, D.M., P.F. Kazyak, S.A. Stranko, M.K. Hurd, and T.P. Prochaska. 1999. From the Mountains to the Sea: The State of Maryland's Freshwater Streams. EPA 903-R-99-023. Maryland Department of Natural Resources, Monitoring and Non-tidal Assessment Division, Annapolis, Maryland.
- Brasell, E.E. 2006. United States Courthouse for the District of Columbia National Register Nomination. Prepared by Earth Tech Inc., Baltimore, MD.
- Brown, M.W. III. 1971. National Portrait Gallery and National Collection of Fine Arts/Old Patent Office, National Register Nomination Form, Prepared by the National Park Service, National Capital Region, Washington, D.C.
- Brunton, R. 2014.Pers. Comm. Email correspondence between Robert Brunton, Studley, Inc., and Carol Zurawski, Louis Berger. February 20, 2014.

- BEA (Bureau of Economic Analysis). 2013. Regional Data. Table SA25N: Total Full-Time and Part-Time Employment by NAICS Industry. Available at: http://www.bea.gov/iTable/index_regional.cfm. Accessed March 25, 2015.
- BLS 2001. Local Area Unemployment Statistics.
 Geographic Areas: States of Maryland and
 Virginia; Washington, D.C.; Washington-ArlingtonAlexandria, DC-VA-MD-WV Metropolitan Statistical
 Area; Prince George's County, MD; and Fairfax
 County, VA. Data Year: 2001 Annual Average.
 Employment Statistics. Available online at: http://
 data.bls.gov/ Last Accessed: September 4, 2015.
- BLS 2013. Local Area Unemployment Statistics.
 Geographic Areas: States of Maryland and
 Virginia; Washington, D.C.; Washington-ArlingtonAlexandria, DC-VA-MD-WV Metropolitan Statistical
 Area; Prince George's County, MD; and Fairfax
 County, VA. Data Year: 2013 Annual Average.
 Employment Statistics. Available online at: http://
 data.bls.gov/ Last Accessed: September 4, 2015.
- BLS. (Bureau of Labor Statistics). 2014.
 Databases, Tables & Calculators by Subject.
 Unemployment. Available at: http://www.bls.gov/data/#unemployment. Accessed January 9, 2015.
- Burke, A. 2015. Letter to Nancy Witherell, GSA Regional Historic Preservation Officer, from Andrea Burke. June 12, 2015.
- Burke, T. 2015. Pers. Comm. Email correspondence between Thomas Burke, Fairfax County Department of Transportation, and Mark Berger, Louis Berger, regarding Non-Tysons Trip Reduction Goals. March 26, 2015.
- Byrne, L. 2015. Pers. Comm. E-mail correspondence between Lori Byrne, MDDNR, and Susan Van Dyke, Louis Berger, regarding the northern long-eared bat in the vicinity of the Greenbelt and Landover sites. June 19, 2015.



- Canan, T. 1992. Local Planning Activities in Metropolitan Washington. *Metropolitan Washington Council of Governments.*
- Capital Bikeshare Station. 2014. Capital Bikeshare Station XML Feed. Available at: http://www.capitalbikeshare.com/data/stations/bikeStations.xml. Accessed August 14, 2014.
- Cherry Hill Park. 2015. About Us. Available at: http://www.cherryhillpark.com/index.cfm/action/home.about. Accessed June 16, 2015.
- CityCenterDC. 2014. Parking/Access. Available at: http://citycenterdc.com/sites/default/files/CityCenterDC_Parking_0.pdf. Accessed March 27, 2015.
- City of Alexandria. 2015. 'HAWK' pedestrian signal. Available at: https://alexandriava.gov/HAWK. Accessed April 28, 2015.
- City of Greenbelt. n.d. Greenbelt Municipal Code. Chapter 11.5, Section 11.5-6. Noise Level and Noise Disturbance Violations. Available at: http:// www.greenbeltmd.gov/index.aspx?nid=165. Accessed June 24, 2015.
- City of Greenbelt. 2014. City of Greenbelt Pedestrian and Bicyclist Master Plan. Available at: http://md-greenbelt.civicplus.com/DocumentCenter/View/1733. Accessed January 16, 2015.
- City of Greenbelt. 2015a. Springhill Lake Recreation Center. Available at: http://www.greenbeltmd.gov/Facilities/Facility/Details/Springhill-Lake-Recreation-Center-4. Accessed June 19, 2015.
- City of Greenbelt. 2015b. Buddy Attick Lake Park. Available at: http://www.greenbeltmd.gov/Facilities/ Facility/Details/Buddy-Attick-Lake-Park-7. Accessed June 19, 2015.
- City of Greenbelt. 2015c. Information obtained from the Greenbelt Police Department webpage. Police. Available at: http://www.greenbeltmd.gov/police. Accessed June 22, 2015.

670

- City of Hyattsville. 2014. City of Hyattsville Charter and Code. 2015. Chapter 79, Noise. Available at: http://www.hyattsville.org/DocumentCenter/Home/View/361. Accessed June 24. 2015.
- Clark Construction. 2014. FedExField Home of the Washington Redskins. Available at: http://www.clarkconstruction.com/our-work/projects/fedex-field-0. Accessed June 30, 2015.
- William and Mary Department of Geology. 2015.
 Piedmont Province: The Geology of Virginia.
 Available at: http://web.wm.edu/geology/virginia/provinces/piedmont/piedmont.html. Accessed June 16, 2015.
- CRS (Congressional Research Service). 2007. Congressional Research Service Report for Congress: The Interagency Security Committee and Security Standards for Federal Buildings.
- Cummings, M. 2014. Pers. Comm. E-mail correspondence between Megan Cummings, City of Alexandria, and David Miller, FourSquare, allowing the use of the TMP report data for the Transportation Impact Analysis.
- Daily Caller, The. 2013. It's Raining Snakes in Washington, D.C. Available at: http://dailycaller.com/2013/05/30/its-raining-snakes-in-washington-dc/. Accessed December 12, 2014.
- Army. 2008. Final Environmental Assessment, Implementation of 2005 Realignment and Closure Recommendation 133 (Washington Headquarters Services), Fort Belvoir, Virginia.
- Department of Defense. 2012. Washington
 Headquarters Services Transportation
 Management Plan, March 2012. Available at:
 https://www.alexandriava.gov/uploadedFiles/
 tes/BRAC/2012-07-18%20LTR%20William%20
 Brazis%20DoD%20WHS%20TMP%20Interim%20
 Evaluation%20Report.pdf. Accessed March 3.
 2015.

- Development. 2013. CityCenterDC: A New Focal Point for Downtown Washington, D.C. p.52-57. Available at: http://citycenterdc.com/sites/default/ files/CCDC-A-New-Focal-Point-for-DC_Devel-Mag_Summer-2013.pdf. Accessed March 27, 2015.
- DOH (District of Columbia Department of Health). 2003. 2003 District of Columbia Standards and Specifications for Soil Erosion and Sediment Control. Available at: http://ddoe.dc.gov/soil-erosion-and-sediment-control-handbook.
- DC.gov. 2014a. D.C. GIS Services. Available at: http://octo.dc.gov/service/dc-gis-services. Accessed June 19, 2015.
- DC.gov. 2014b. First District Overview Maps. JEH -District 1, PSA 101. Available at: http://mpdc.dc.gov/node/201092. Accessed June 22, 2015.
- D.C. GIS. 2014. DDOT Bicycle Facility GIS Shapefile, Received December 11, 2014.
- DC SHPO (District of Columbia Historic Preservation Office). 2009. District of Columbia Historic Preservation Office, District of Columbia Inventory of Historic Sites, September 30, 2009.
- DCODAI (District of Columbia Office of Documents and Administrative Issuances). 1977. Section 5 of the District of Columbia Noise Control Act of 1977.
- DCOP (District of Columbia Office of Planning). 2006. 2006 Revised Comprehensive Plan. Available at: http://planning.dc.gov/planning/ cwp/view,a,1354,q,639789,PM,1.asp. Accessed January 16, 2015.
- DCOP. January 2012. Streetcar Land Use Study. Available at: https://comp.ddot.dc.gov/Documents/ Streetcar%20Land%20Use%20Study%20 Phase%20One.pdf. Accessed January 26, 2015.

- DCOP (District of Columbia Office of Planning) and DDOT (District Department of Transportation). 2011. Public Realm Design Manual. Available at: http://ddot.dc.gov/sites/default/files/dc/sites/ddot/publication/attachments/ddot_public_realm_design_manual_2011.pdf. Accessed May 28, 2015.
- D.C. Office of Zoning. 2014a. Zoning Regulation Review Subtitle I Downtown (D) Zones. December 2014. Available at: http://dcoz.dc.gov/zrr/Sub%20 I%20(D)%20Proposed%20Action.pdf. Accessed July 1, 2015.
- D.C. Office of Zoning. 2014b. Zoning Commission (ZC) Proposed Action, December 2014: Subtitle A: Authority and Applicability. Available at: http:// www.dcoz.dc.gov/zrr/Sub%20I%20%28D%29%20 Proposed%20Action.pdf. Accessed January 16, 2015.
- D.C. Office of Zoning. November 2014c. ZC Proposed Action, December 2014: Subtitle I: Downtown (D) Zones. Available at: http://www.dczoningupdate.org/documentframeset.asp?docname=https://www.communicationsmgr.com/projects/1355/docs/Sub%20I%20(D)%20Proposed%20Action.pdf. Accessed January 15, 2015.
- DCPS (District of Columbia Public Schools). 2014.
 DCPS Website. Enrollment by Grade. Available at: http://dcps.dc.gov/DCPS/About+DCPS/DCPS+Data/DCPS+at+a+Glance. Accessed June 10. 2015.
- DC Water. n.d. Low Area Trunk Sewer Rehabilitation Product. Available at: http://www.dcwater.com/ workzones/projects/pdfs/Low_area_trunk_sewer_ rehabilitation_project.pdf. Accessed June 19, 2015.
- DC Water. 2015a. History. Available at: http://www.dcwater.com/about/history.cfm. Accessed June 19, 2015.
- DC Water. 2015b. General Information. Available at: http://www.dcwater.com/about/gen_information. cfm. Accessed June 19, 2015.

- DC Water. 2015c. Water Supply and Treatment. Available at: http://www.dcwater.com/about/ facilities.cfm#supplytreatment. Accessed June 19, 2015.
- DC Water. 2015d. Facilities. Available at: http://www.dcwater.com/about/facilities. cfm#storagedistribution. Accessed June 19, 2015.
- DC Water. 2015e. Wastewater Collection/Sewer Services. Available at: http://www.dcwater.com/wastewater_collection/default.cfm. Accessed June 19, 2015.
- DC Water. 2015f. Combined Sewer System. Available at: http://www.dcwater.com/wastewater_collection/css/default.cfm. Accessed June 19, 2015.
- DC Water. 2015g. Blue Plains Intermunicipal Agreement (IMA). Available at: http://www.dcwater.com/about/bpl_intermunicipal_agreement.cfm. Accessed June 19, 2015.
- DC Water. 2015h. Combined Sewer. Available at: http://www.dcwater.com/about/cip/cso.cfm. Accessed June 19, 2015.
- DDOE (District Department of the Environment). 2006. District of Columbia Wildlife Action Plan. Available at: http://ddoe.dc.gov/sites/default/files/dc/sites/ddoe/publication/attachments/Wildlife%20 Action%20Plan%20Ch%201-3.pdf. Accessed December 15, 2014.
- DDOE. 2013. Stormwater Management Guidebook. Available at: http://ddoe.dc.gov/node/610622.
- District Department of Public Works. 2000. Downtown Streetscape Regulations. Available at: http://ddot.dc.gov/sites/default/files/dc/sites/ddot/publication/attachments/ddot_streetscape_regulations.pdf. Accessed May 28, 2015.
- DDOT (District Department of Transportation). n.d. Traffic Volume Maps. Available at: http://ddot. dc.gov/page/traffic-volume-maps. Accessed July 30. 2014.

- DDOT. 2005. 2005 D.C. Bicycle Master Plan. Available at: http://ddot.dc.gov/publication/2005-dc-bicycle-master-plan. Accessed June 16, 2015.
- DDOT. 2009a. District of Columbia Pedestrian Master Plan, Washington, D.C. Available at: http://ddot. dc.gov/sites/default/files/dc/sites/ddot/publication/attachments/pedestrianmasterplan_2009.pdf. Accessed July 30, 2014.
- DDOT. 2009c. Design and Engineering Manual. Page 5-5. Available at: http://ddot.dc.gov/node/466692. Accessed May 28, 2015.
- DDOT. 2010. Incorporation of Transportation Demand Management (TDM) into the Development Review Process: Final Report and Recommendations. Available at: http://ddot.dc.gov/sites/default/files/dc/sites/ddot/publication/attachments/tdm-final-report.pdf. Accessed June 25, 2015.
- DDOT. 2012. DDOT Guidelines for Comprehensive Transportation Review (CTR) Requirements. Available at: http://ddot.dc.gov/publication/ddot-guidelines-comprehensive-transportation-review-ctr-requirements. Accessed February 3, 2014.
- DDOT. 2013a. 2012 Traffic Volumes. Available at: http://ddot.dc.gov/sites/default/files/dc/sites/ddot/ publication/attachments/DCTrafficCityWide2012. pdf. Accessed February 20, 2015.
- DDOT. 2013b. Union Station to Georgetown
 Alternatives Analysis for Premium Transit Service,
 Appendix E: Travel Demand and Traffic Analysis.
 Available at: http://www.unionstationtogeorgetown.
 com/images/pdfs/AA%20Report/Appendix%20E_
 TravelDemand&TrafficAnalysis.pdf. Accessed
 November 1, 2013.
- DDOT. 2014a. District of Columbia Functional Classification Map. Available at: http://ddot. dc.gov/sites/default/files/dc/sites/ddot/publication/attachments/functional_classification_map_0.pdf, accessed February 18, 2015.



- DDOT. 2014b. D.C. Streetcar: North-South Corridor Planning Study. Available at: http://www.dcstreetcar.com/wp-content/uploads/2014/06/B7-Four-Alternatives.pdf. Accessed January 29, 2015.
- DDOT. 2014d. MoveDC Plan. Available at: http://www.wemovedc.org/. Accessed March 23, 2015.
- DDOT. 2014e. Trip Generation Data Collection in Urban Areas Final Report. Available at: http://nelsonnygaard.com/wp-content/uploads/2014/04/2014-01_Urban-Trip-Generation-Final-Report.pdf. Accessed May 31, 2015.
- DDOT. 2015a. Bicycle Lanes Map. Available at: http://ddot.dc.gov/publication/2015-bike-lanes-map. Accessed March 19, 2015.
- DDOT. 2015b. DDOT Enhancing Nearly 200 Traffic Signals in District. Available at: http://ddot.dc.gov/release/ddot-enhancing-nearly-200-traffic-signals-district. Accessed June 6. 2015
- DCH (Doctors Community Hospital). 2014. Doctors Community Hospital Facts. Available at: http://www.dchweb.org/about-us/media-center/media-kit/doctors-community-hospital-facts. Accessed June 16, 2015.
- Dominion. 2015a. Company Profile. Available at: https://www.dom.com/corporate/about-us/company-profile. Accessed June 24, 2015.
- Dominion. 2015b. Warren County Power Station. Available at: https://www.dom.com/corporate/ what-we-do/electricity/generation/fossil-fueledpower-stations/warren-county-power-station. Accessed June 24, 2015.
- Dominion. 2015c. Brunswick County Power Station. Available at: https://www.dom.com/corporate/what-we-do/electricity/generation/fossil-fueled-power-stations/brunswick-county-power-station. Accessed June 24, 2015.

- Dominion. 2015d. Virginia utility meeting on March 31, 2015.
- Drake, A. Jr. and A.J. Froelich. 1986. Geologic Map of the Annandale Quadrangle, Fairfax and Arlington Counties, and Alexandria City, Virginia. U.S. Department of the Interior, U.S. Geological Survey.
- Enterprise CarShare. 2015. Washington, D.C. Available at: http://www.enterprisecarshare.com/car-sharing/program/dc. Accessed June 22, 2015.
- EDR (Environmental Data Resources, Inc.). 2014a. Radius Map Report with Geocheck, Landover Site, Landover Road, Hyattsville, MD, October 10, 2014.
- Exelon. 2015. Sustainable Growth. Available at: http://www.exeloncorp.com/Pages/aboutus.aspx. Accessed June 19, 2015.
- Fairfax County. n.d. GIS Map. Available at: http://icare.fairfaxcounty.gov/ffxcare/maps/mapadv.aspx. Accessed May 21, 2015.
- Fairfax County. 2005. Chesapeake Bay Resource Preservation Areas for Map Tile 90-2. Department of Information Management, Digital Map Viewer. Available at: http://www.fairfaxcounty.gov/gis/DMV/ cbpa/2005/90-2. Accessed December 15, 2014.
- Fairfax County. 2008. Springfield Connectivity Study August 2008. Available at: http://www.fairfaxcounty.gov/dpz/springfield/. Accessed January 14, 2015.
- Fairfax County. 2009. Fairfax County Transit
 Development Plan Ridecheck Data Collection.
- Fairfax County. 2011. Digital Map Viewer. Available at: http://www.fairfaxcounty.gov/gis/DMV/Default.aspx. Accessed June 24, 2015.
- Fairfax County. 2013a. Fairfax County, Virginia Wildlife. Available at http://www.fairfaxcounty.gov/living/wildlife/. Accessed December 11, 2014.

- Fairfax County. 2013b. Fairfax County Comprehensive Plan, 2013 Edition: Franconia-Springfield Area and Fort Belvoir North Area. Available at: http://www.fairfaxcounty.gov/dpz/comprehensiveplan/area4/franconiaspring.pdf. Accessed February 5, 2015.
- Fairfax County. 2013c. Fairfax County Police
 Department District Station Boundaries. Available
 at: http://www.fairfaxcounty.gov/police/contact/
 maps/092413policeonlinemap.pdf. Accessed June
 26, 2015.
- Fairfax County. 2014a. Fairfax County, Virginia Website. Available at: http://www.fairfaxcounty.gov/. Accessed January 12, 2015.
- Fairfax County. 2014b. Fairfax County GIS Data Layer Information. Available at: http://www.fairfaxcounty.gov/maps/metadata.htm. Accessed January 15, 2015.
- Fairfax County. 2014c. Fairfax County Bicycle Master Plan. Available at: http://www.fairfaxcounty.gov/fcdot/pdf/bike/bicycle_master_plan_draft-final.pdf. Accessed March 19, 2015.
- Fairfax County. 2014d. Stormwater for Map Tile 90-2. Department of Information Management, Digital Map Viewer. Available at: http://www.fairfaxcounty.gov/gis/dmv/stw/2009/90-2. Accessed December 15, 2014.
- Fairfax County. 2014e. Fairfax County, Virginia: FY 2015 FY 2019 Adopted Capital Improvement Program. Available at: http://www.fairfaxcounty.gov/dmb/fy2015/adopted/cip/cip.pdf. Accessed April 10, 2015.
- Fairfax County. 2014f. Fairfax County Title VI Program. Received March 4, 2015.
- Fairfax County. 2015a. Information on the Franconia Station obtained from Fairfax County Police Department website. Available at: http://www.fairfaxcounty.gov/police/stations/franconia/. Accessed February 1, 2015.

- Fairfax County, Virginia. 2015b. Where Does Drinking Water Come From? Available at: http://www.fairfaxcounty.gov/nvswcd/newsletter/drinkingwater.htm. Accessed June 24, 2015.
- Fairfax County. 2015c. Wastewater Management.
 Available at: http://www.fairfaxcounty.gov/dpwes/wastewater. Accessed June 24, 2015.
- Fairfax County. 2015d. Wastewater Treatment.
 Available at: http://www.fairfaxcounty.gov/dpwes/
 wastewater/treatment.htm. Accessed June 24,
 2015.
- Fairfax County. 2015e. Wastewater Management Certified as Extraordinary Environmental Enterprise. Available at: http://www.fairfaxcounty.gov/news/2010/wasterwater-management-extraordinary-environmental-enterprise.htm. Accessed June 24, 2015.
- Fairfax County. 2015f. Wastewater Treatment
 Plant Earns Pollution Control Award for 13th
 Consecutive Year. Available at: http://www.
 fairfaxcounty.gov/news/2011/updates/wastewaterplant-receives-pollution-control-award.htm.
 Accessed June 24, 2015.
- Fairfax County. 2015g. Stormwater. Available at: http://www.fairfaxcounty.gov/dpwes/stormwater/. Accessed June 24, 2015.
- Fairfax County. 2015h. The Fairfax County Zoning Ordinance. Available at:
- http://www.fairfaxcounty.gov/dpz/zoningordinance/. Accessed June 17, 2015.
- Fairfax County. 2015i. FAQs: Resource Protection Area Webpage. Available at: http://www.fairfaxcounty.gov/dpwes/navbar/faqs/rpa.htm. Accessed June 19, 2015.
- Fairfax County. 2015j. Fairfax County, Virginia Website. Fairfax County Park Authority. Available at: http://www.fairfaxcounty.gov/parks/. Accessed June 19, 2015.

- Fairfax County. 2015k. All Fairfax Connector Routes. Available at: http://www.fairfaxcounty.gov/connector/routes/routes.htm. Accessed June 25, 2015.
- Fairfax County. 2015l. Code of Ordinances. Chapter 108. Section 108-4-4. Noises Prohibited.
- Fairfax County. 2015m. Fairfax County, Tax Rates. Available at: http://www.fairfaxcounty.gov/dta/tax rates.htm. Accessed June 26, 2015.
- Fairfax County. 2015n. Fairfax County, Comprehensive Annual Financial Report. Available at: http://www.fairfaxcounty.gov/finance/pdf/fy2014cafr.pdf. Accessed June 26, 2015.
- Fairfax County. 2015o. Fairfax County Assessor, Online Property Search. Available at: http://www. fairfaxcounty.gov/dta/real-estate-assessments.htm. Accessed: June 29, 2015.
- FCDOT (Fairfax County Department of Transportation). 2008. Springfield Metro Center II Phase I Traffic Impact Study.
- FCDOT. 2009. Loisdale Road Corridor Transportation Study – September 30, 2009. Available at: http://www.fairfaxcounty.gov/fcdot/pdf/brac/ loisdale_road_corridor_transportation_study.pdf. Accessed January 14, 2015.
- FCDOT. 2012. Frontier Drive Extension Final Report 2012. Available at: http://www.virginiadot.org/business/resources/LocDes/FrontierDrFinalReport.pdf. Accessed December 30, 2014.
- FCDOT. 2013. Safford Automobile Dealership Traffic Impact Study. Prepared by Gorove Slade.
- FCDOT. 2014a. Bike Fairfax Interactive Map. Available at: http://www.fairfaxcounty.gov/fcdot/bike/bikemap/. Accessed February 17, 2015.
- FCDOT. 2014b. Countywide Dialogue on Transportation: Board of Supervisors Approved Projects – January 28, 2014. Available at: http:// www.fairfaxcounty.gov/fcdot/cdot/projects/ approved.htm. Accessed June 13, 2015.

- FCDOT. 2015a. Springfield Town Center Proffers Text and Springfield Town Center Proffers Graphics.
- FCDOT. 2015b. Route1 Appendix E Additional Traffic Analysis For Future Land Use Scenarios. Available at: http://www.drpt.virginia.gov/media/1562/route_1_appendix_e_additional_traffic_analysis_for_future_land_use_scenarios_2015-01-29.pdf. Accessed May 29, 2015.
- FCPS (Fairfax County Public Schools). 2014. Fairfax County Public Schools Website. Available at: http://www.fcps.edu/index.shtml. Accessed January 12, 2015.
- FC OCR (Fairfax County Office of Community Revitalization). 2014a. Presentation to Transportation Association of Greater Springfield (TAGS), August 6, 2014. Available at: http://www.fcrevit.org/springfield/download/TAGS%20 Springfield%20Presentation_20140809.pdf. Accessed April 10, 2015.
- FC OCR. 2014b. Springfield Revitalization Report, February 2014. Available at: http://www.fcrevit.org/ publications/download/SpringfieldAnnualReport. pdf. Accessed April 10, 2015.
- Fairfax Water. 2011a. History. Available at: https://www.fairfaxwater.org/about_us/history.htm. Accessed June 24, 2015.
- Fairfax Water. 2011b. About Us. Available at: https://fcwa.org/about_us/index.htm. Accessed June 24, 2015.
- Fairfax Water. 2014. Vulcan Quarry as a Water Supply Reservoir. Available at: https://www.fcwa.org/current/Vulcan%20Fact%20Sheet.pdf. Accessed June 24, 2015.
- Fairfax Water. 2015a. Fairfax Water 2015 Annual Water Quality Report. Available at: https://www.fcwa.org/water/ccr/2015%20CCR%20for%20web.pdf. Accessed June 24, 2015.



- Fairfax Water. 2015b. Utility Meeting on March, 12, 2015.
- FBI (Federal Bureau of Investigation). n.d. Overview. Available at: http://www.fbi.gov/about-us/cjis/overview. Accessed July 1, 2015.
- FBI. 2013. FY 2013 Source File for FBI GHG Data Report. Accessed December 16, 2013.
- FEMA (Federal Emergency Management Agency).
 1989. Flood Insurance Rate Map (FIRM) for Prince
 George's County, Maryland Unincorporated Areas.
 Panel 2452080015D. Map Revised December
 15, 1989. Available at: http://msc.fema.gov/portal.
 Accessed July 1, 2015.
- FEMA. 1996. Flood Insurance Rate Map Number 2452080045D for Prince George's County, Maryland Unincorporated Areas. September 6, 1996. Available at: https://msc.fema.gov/portal/search. Accessed December 15, 2014.
- FEMA. 2010a. Flood Insurance Rate Map Number 1100010019C for the District of Columbia., Washington, D.C. September 27, 2010. Available at: https://msc.fema.gov/portal/search. Accessed December 17, 2014.
- FEMA. 2010b. Flood Insurance Rate Map Number 51059C0295E for Fairfax County, Virginia and Incorporated Areas. September 17, 2010. Available at: https://msc.fema.gov/portal/search. Accessed December 15, 2014.
- FEMA. 2012. Executive Order 11988: Floodplain Management. Available at: https://www.fema.gov/environmental-planning-and-historic-preservation-program/executive-order-11988-floodplain-management. Accessed November 24, 2014.
- FEMA. 2013a. Flood Insurance Study for Prince George's County, Maryland and Incorporated Areas, Volume 1. Available at: https://www. rampp-team.com/county_maps/maryland/ PrinceGeorges_R_CPMR/prince_georges_md_ fis tables 1 r cpmr.pdf.

- FEMA. 2013b. Preliminary Updated Flood Insurance Study (FIS) and FIRM for Prince George's County, Maryland. Available at: http://maps.riskmap3.com/ MD/PrinceGeorgesCo/. Accessed December 17, 2014.
- FEMA. 2014. View Your Community's Preliminary Flood Hazard Data Webpage. Available at: https://www.fema.gov/view-your-communitys-preliminary-flood-hazard-data-0. Accessed February 21, 2015.
- FEMA. 2014b. Zone AE and A1-30 webpage. Available at: https://www.fema.gov/floodplain-management/zone-ae-and-a1-30. Accessed December 17, 2014.
- FEMA. 2014a. Zone A. Last updated July 24, 2014. Available at: https://www.fema.gov/floodplain-management/zone. Accessed December 17, 2014.
- FEMA. 2015. Maryland Mapping Status. Available at: https://www.rampp-team.com/md.htm. Accessed June 17, 2015.
- FHWA (Federal Highway Administration). 1995. Highway Traffic Noise Analysis and Abatement Policy and Guidance.
- FHWA. 2006. University Course on Bicycle and Pedestrian Transportation. Available at: http://safety.fhwa.dot.gov/ped_bike/univcourse/pdf/swless13.pdf. Accessed July 23, 2014.
- FHWA. 2014a. Carbon Monoxide Categorical Hot-Spot Finding Tool. Available at: http://www.fhwa.dot.gov/environment/air_quality/conformity/policy_and_guidance/cmcf/tool.cfm. Accessed July 1, 2015.
- FHWA. 2014b. Designing Sidewalks and Trails for Access. Available at: http://www.fhwa.dot.gov/environment/bicycle_pedestrian/publications/sidewalks/chap4a.cfm. Accessed May 17, 2015.

674

- FHWA (Federal Highway Administration) and VDOT (Virginia Department of Transportation). Environmental Assessment Fairfax County Parkway Interchange Improvements March 30, 2010. Available at: http://www.virginiadot.org/projects/resources/NorthernVirginia/Ffx_Cty_Pkwy_Intch_Improvements_-_Draft_EA.pdf. Accessed July 1, 2015.
- FireCompanies.com. 2014. Washington, D.C. Fire &EMS Engine 2 & Rescue Squad 1. Available at: http://engine2rescue1.com/. Accessed June 22, 2015.
- Fleming, A.H., Drake, Avery Ala Jr., and McCartan, Lucy. 1994. Geologic map of the Washington West quadrangle, District of Columbia, Montgomery and Prince George's counties, Maryland, and Arlington and Fairfax counties, Virginia / U.S. Department of the Interior, U.S. Geological Survey. Available at: http://ngmdb.usgs.gov/Prodesc/proddesc_277.htm. Accessed December 2, 2014.
- Florida Atlantic University. n.d. Light Pollution Kills Birds in the Environment. Available at: http://physics.fau.edu/observatory/lightpol-Birds.html. Accessed June 30, 2015.
- Foursquare. 2014. Site Visit to Landover Alternative site on December 19, 2014.
- Franklin Park at Greenbelt Station. 2012. Features & Amenities: Community Plan. Available at: http://www.franklinparkliving.com/features-amenities/. Accessed April 28, 2015.
- Froelich, A.J., and J.T. 1975. Hack. Preliminary Geologic Map, District of Columbia. Report. Open-File Report. USGS Publications Warehouse. Available at: http://pubs.er.usgs.gov/publication/ ofr75537. Accessed June 5, 2015.
- Ganschinietz, S. 1971a. District Building, National Register Nomination Form, Prepared by the National Capital Planning Commission, Washington, D.C.

- Ganschinietz, S. 1971b. National Archives, National Register Nomination Form, Prepared by the National Capital Planning Commission, Washington, D.C.
- Ganschinietz, S. and N.C. Taylor. 1973. Old Post Office and Tower, National Register Nomination Form, Prepared by the National Capital Planning Commission, Washington, D.C.
- GSA (General Services Administration). 2008. Record of Decision Department of Homeland Security Headquarters Consolidation at St. Elizabeths in Southeast, Washington, D.C. December 16, 2008.
- GSA. 2010. Overview of the Recommendations for Federal Local Transportation Logistics Report, Presentation on March 2010. Available at: http:// www.mwcog.org/uploads/committee-documents/ bl5XXl9Z20101026074646.pdf, Accessed January 14. 2015.
- GSA. 2013a. Trump International Hotel, The Old Post Office Building: Final Design Submission to NCPC. Available at: http://oporedevelopment. com/wp-content/uploads/2014/March/NCPC%20 Final%20Submission Decmber 2013.pdf. Accessed March 24, 2015
- GSA. 2013b. Old Post Office Redevelopment Revised Transportation Study Final.
- GSA. 2014a. Green Roof Tracker webpage. Available at: http://www.gsa.gov/portal/content/103493, updated October 15, 2014. Accessed December 29. 2014.
- GSA. 2014b. Draft Phase I Environmental Site Assessment Report for Greenbelt Site. Greenbelt Metro Drive, Greenbelt, MD, November 2014.
- GSA, 2014c, Draft Phase I Environmental Site Assessment Report for GSA Franconia Warehouse Complex, 6808-6812 & 7000 Loisdale Road, Map Number 0902-01-0057, Springfield, VA. November 2014.

- GSA. 2015. Phase 1 RFP. The U.S. General Services Administration is Seeking an Exchange Partner to Develop, Design, Construct, and Deliver a Consolidated Headquarters Facility of up to 2.1 Million Rentable Square Feet for the U.S. Federal Bureau of Investigation. Available at: https:// www.fbo.gov/index?s =opportunity&mode= form &id=23824905013a2ac4a56d43de74d0f75f&tab =core& cview=0. Accessed December 18, 2014.
- GSA (General Services Administration) in cooperation with NCPC (National Capital Planning Commission). 2013a. Old Post Office Building Redevelopment Revised Transportation Study Appendix.
- GSA in cooperation with NCPC. 2013b. Old Post Office Redevelopment Final Environmental Assessment and Appendices. Available at: http://oporedevelopment.com/wp-content/ uploads/2013/01/OPO_EA_Public_Review_ FEA 508.pdf. Accessed March 24, 2015.
- Georgakakos, A., P. Fleming, M. Dettinger, C. Peters-Lidard, T.C. Richmond, K. Reckhow, K. White, and D. Yates. 2014. Ch. 3: Water Resources. Climate Change Impacts in the United States: The Third National Climate Assessment, J. M. Melillo, Terese (T.C.) Richmond, and G. W. Yohe, Eds., U.S. Global Change Research Program, 69-112. Available at: http://nca2014.globalchange.gov/ report/sectors/water. Accessed July 1, 2015.
- George Washington University Hospital, The. 2015. About the hospital. Available at: http://www. gwhospital.com/patients-and-visitors/about-thehospital. Accessed June 14, 2015. Statistic is based on 2014 information.
- Glaser J. D. 2003. Geologic Map of Prince George's County, Maryland and Silt-Loam Soils with Hardpan in Upland Deposits from Hack (1977). Scale 1:62,500. Maryland Geological Survey.

- Golden, G. 2015. Pers. Comm. E-mail correspondence between Greg Golden, MDDNR, and Susan Van Dyke. Louis Berger, regarding aquatic species present in the vicinity of the Greenbelt and Landover sites. February 12, 2015.
- Google. 2015. Map Data Google. Available at: https:// www.google.com/maps.
- GS (Gorove Slade). 2008. Technical Memorandum to Old Convention Center Site Master Developer.
- GSVFD (Greater Springfield Volunteer Fire Department). 2015. Greater Springfield Volunteer Fire Department Website. Available at: http://www. gsvfd.org/sitecontent/index/page/About%20Us. Accessed June 10, 2015.
- GVFD (Greenbelt Volunteer Fire Department). 2015. Greenbelt Volunteer Fire Department Engine Company 35. Available at: http://engine35.com/ index.html. Accessed June 10, 2015.
- Greyhound. 2015. Greyhound Express Schedules, Springfield, VA. Available at: https://www. greyhound.com/Express/Default.aspx. Accessed January 27, 2015.
- Groffman, P. M., P. Kareiva, S. Carter, N. B. Grimm, J. Lawler, M. Mack, V. Matzek, and H. Tallis, 2014: Ch. 8: Ecosystems, Biodiversity, and Ecosystem Services. Climate Change Impacts in the United States: The Third National Climate Assessment, J. M. Melillo, Terese (T.C.) Richmond, and G. W. Yohe, Eds., U.S. Global Change Research Program, 195-219. doi:10.7930/ J0TD9V7H. Available at: http://nca2014.globalchange.gov/ report/sectors/ecosystems#intro-section-2. Accessed June 4, 2015.
- Groisman, P.Y., R.W. Knight, T.R. Karl, D.R. Easterling, B. Sun, and J.H. Lawrimore. 2002. Contemporary Changes of the Hydrological Cycle over the Contiguous United States: Trends Derived from In Situ Observations. Journal of Hydrometeorology 5(1):64-85.

- Inova. 2015. Inova Franconia Springfield Surgery Center Website. Available at: http://www.inova. org/franconia-springfield-surgery-center. Accessed June 17, 2015.
- ITE (Institute of Transportation Engineers). 2004. Institute of Transportation Engineers, Trip Generation Manual, 2nd Edition. Washington, D.C.
- ITE. 2012. Trip Generation Manual, 9rd Edition, Washington, D.C.
- ITE. 2014. Trip Generation Handbook, Third Edition, Institute of Transportation Engineers, Washington, D.C.
- IPCC (Intergovernmental Panel on Climate Change). 2012. Managing the Risks of Extreme Events and Disasters to Advance Climate Change Adaptation. Available at: http://ipcc-wg2.gov/SREX/images/uploads/SREX-All_FINAL.pdf. Accessed July 1, 2015.
- Jacobs Engineering. 2015. Memorandum from Lars Carlson, Ph.D., PWS to Catherine Shaw on the implications of wetlands and waterway infringement at the Greenbelt Site. April 13, 2015.
- Joseph, J.W. and David Price. 2007. An Architectural Historical Assessment of the GSA Warehouse Property, Springfield, Virginia. Prepared for the U.S. Army Corps of Engineers Mobile District by New South Associates, Stone Mountain, Georgia, and Tetra Tech, Fairfax, Virginia. On file, Virginia Department of Historic Resources, Richmond, Virginia.
- Karl, T.R., G.A. Meehl, C.D. Miller, S.J. Hassol, A.M. Waple, and W.L. Murray. 2008. Weather and climate extremes in a changing climate. Regions of focus: North America, Hawaii, Caribbean, and U.S. Pacific Islands. Department of Commerce, NOAA, National Climatic Data Center, U.S. Climate Change Science Program and the Subcommittee on Global Change Research, SAP 3.3.
 Washington, D.C. Available at: http://downloads.globalchange.gov/sap/sap3-3/sap3-3-final-all.pdf. Accessed July 1, 2015.


- Karl, T.R., J.M. Melillo, and T.C. Peterson (eds). 2009. Global Climate Change Impacts in the United States. Cambridge University Press.
- Kentland Volunteer Fire Department. 2015. Operations information for Kentland Volunteer Fire Department 33 obtained from Kentland Volunteer Fire Department 33 website. Available at: http://www.kentland33.com/sitecontent/index/page/Operations. Accessed May 21, 2015.
- Kernes, B. 2001. Hollywood (PG:66-39) Maryland Historical Trust NR-Eligibility Review Form. On file at Maryland Historical Trust, Crownsville, Maryland.
- Landwermeyer, H.T. Jr. 2007. Letter from H.T.
 Landwermeyer Jr., Brigadier General, U.S. Army,
 Director, Operations, Washington, D.C., to Marc
 Holma, Office of Review and Compliance, Virginia
 Department of Historic resources, Richmond,
 Virginia. On file, Virginia Department of Historic
 Resources, Richmond, Virginia.
- Leach, S.A., and E. Barthold. 1994. L'Enfant Plan of the City of Washington, District of Columbia, National Register Nomination. Prepared by the National Park Service, Historic American Buildings Survey/Historic American Engineering Record, Washington, D.C.
- Lithonia Lighting. 2015. Loiinsert diagram. Caption:
 An illustration of Luminaire Classifications for
 Controlling Glare. Available at: http://www.lithonia.
 com/micro_webs/nighttimefriendly/cutoff.asp.
 Accessed June 30, 2015.
- Loudoun County. n.d. Loudoun County Transit. Available at: http://www.loudoun.gov/index. aspx?NID=228. Accessed August 5, 2014.
- Louis Berger. 2014a. Greenbelt Site, Greenbelt Metro Drive, Greenbelt, MD. Draft Phase I Environmental Site Assessment Report. Contract Number GS-00F-0004L/HS-P-11-13-MK-0126. November 2014.

- Louis Berger. 2014b. Former Landover Mall, Brightseat Road and Landover Road, Landover, MD Draft Phase I Environmental Site Assessment Report Contract Number GS-00F-0004L/HS-P-11-13-MK-0126.
- Louis Berger. 2014c. GSA Franconia Warehouse Complex, 6808–6812 & 7000 Loisdale Road, Map Number 0902-01-005, Springfield, VA. Draft Phase I Environmental Site Assessment Report Contract Number GS-00F-0004L/HS-P-11-13-MK-0126. November 2014.
- Louis Berger. 2014d. Final Report of Environmental Investigation Services. For GSA: FBI Headquarters Consolidation Project Franconia Buildings A & B, Springfield, Virginia. PROJECT NO. 2002549 FINAL Submission: December 17th, 2014.
- Louis Berger. 2014. Site visits to Springfield Alternative site. March and April 2014.
- Louis Berger. 2015. Site visit to Landover Alternative site for parking and sidewalk information. May 1, 2015.
- Louis Berger. 2015. Site Visit to Springfield for parking and sidewalk information. May 8, 2015.
- Machester Lakes. 2015. Machester Lakes Master Association. Available at: http://www. manchesterlakes.org/splash/index.php. Accessed June 19, 2015.
- Mactec. 2008. Preliminary Assessment (PA), Franconia Warehouses Site, Loisdale Road, Springfield, Virginia. Prepared by Mactec Engineering and Consulting, Inc. March 5, 2008.
- MARTZ National Coach Works. n.d. Available at: http://www.martzgroupva.com/locations. asp?state=DC. Accessed August 5, 2014.

- MDE (Maryland Department of the Environment). n.d. Maryland's NPDES Municipal Separate Storm Sewer System (MS4) Permits Webpage. Available at: http://www.mde.state.md.us/programs/water/stormwatermanagementprogram/pages/programs/waterprograms/sedimentandstormwater/storm_gen_permit.aspx. Accessed February 21, 2015.
- MDE. 2005. Source Water Assessment for Prince George's County, MD. March 2005. Available at: http://www.mde.state.md.us/programs/Water/ Water_Supply/Source_Water_Assessment_ Program/Documents/www.mde.state.md.us/ assets/document/watersupply/SWAPS/Prince%20 Georges/Prince%20George_27s%20County.pdf. Accessed July 1, 2015.
- MDE. 2011. Maryland Nontidal Wetland
 Mitigation Guidance. Second Edition.
 Available at: http://www.mde.state.md.us/
 programs/Water/WetlandsandWaterways/
 AboutWetlands/Documents/www.mde.state.
 md.us/assets/document/wetlandswaterways/
 MITGUIDEfeb72011.pdf. Accessed June 30, 2015.
- MDE. 2012. Groundwater Protection Program
 Annual Report to the Maryland General
 Assembly 2012. Available at: http://www.mde.
 maryland.gov/programs/water/water_supply/
 source_water_assessment_program/documents/
 gwreport 2012 final.pdf. Accessed June 30, 2015.
- MDE. 2014. Maryland's Draft 2014 Integrated Report of Surface Water Quality. August 2014.
- MDDNR (Maryland Department of Natural Resources).
 n.d. Maryland DNR Wetlands Inventory
 Sample Data Webpage. Available at: http://
 dnrweb.dnr.state.md.us/gis/data/sampledata.
 asp?data=WETDNR. Accessed February 25, 2015.
- MDDNR. 2005. DNR Wetlands Inventory Prince George's County GIS Data. Revised November 29, 2005. Available at: http://dnrweb.dnr.state.md.us/ gis/data/data.asp. Accessed February 25, 2015.

- MDDNR. 2010a. Freshwater mussel records collected by the Maryland Department of Natural Resources' Monitoring and Non-Tidal Assessment Division (1995-2009): Investigating environmental conditions and host fishes of select species. Available at: http://www.dnr.maryland.gov/streams/pdfs/musselFactSheet.pdf. Accessed January 5, 2015.
- MDDNR. 2010b. Current and Historical Rare, Threatened, and Endangered Species of Prince George's County, Maryland. Available at: http:// www.dnr.state.md.us/wildlife/Plants_Wildlife/rte/ pdfs/rteprin.pdf. Accessed December 17, 2014.
- MDDNR. 2014. Maryland's Wildlife Species. Available at: http://www.dnr.state.md.us/wildlife/ Plants_Wildlife/mdwllists.asp. Accessed December 10. 2014.
- MDDOT (Maryland Department of Transportation). n.d. MARC Camden Line Weekday Schedule. Available at: http://mta.maryland.gov/marc-train. Accessed January 8, 2015.
- MDDOT (Maryland Department of Transportation), Maryland SHA (Maryland State Highway Administration), and MTA (Maryland Transit Administration). 2014. Suburban Maryland Capital Improvement Table. Pages 21, 22, 59, 62, 65, 66, 67. Available at: http://www.mwcog.org/clrp/projects//tip/fy1520tip/MD-FY15-20TIP-11072014. pdf. Accessed March 18, 2015.
- Maryland Environmental Trust. 2014. Grant of Conservation Easement by the State of Maryland CONCEPTUAL REVIEW.
- MGS (Maryland Geologic Society). 2001. A Brief Description of the Geology of Maryland.
- MGS. 2014. Coastal Plain Aquifer Information webpage. Available at: http://www.mgs.md.gov/groundwater/coastal_plain_aquifers_mobile.html. Accessed December 12, 2014.

- M-NCPPC (Maryland-National Capital Park and Planning Commission). 2009. Landover Gateway Sector Plan and Sectional Map Amendment. May 2009. Available at: http://issuu.com/mncppc/docs/landover_gateway_approved_plan?e=2864017/3384967#search. Accessed December 15, 2014.
- M-NCPPC. 2012. Prince George's County:
 Transportation Review Guidelines. Available
 at: http://www.pgplanning.org/Assets/Planning/
 Transportation/TRG2012/TRGPart1.pdf. Accessed
 May 28, 2014.
- M-NCPPC. 2012. PGAtlas. Available at: http://www.pgatlas.com/. Accessed June 30, 2015.
- M-NCPPC. 2012. Woodmore Town Centre Preliminary Plan 4-06016, including pages from the Traffic Impact Assessment from The Traffic Group from 2006. Available at: http://mncppcapps.org/planning/Resolutions/2006%20Resolution%20 PDFs/4-06016.pdf. Accessed March 20, 2014.
- M-NCPPC. 2013. The Approved Greenbelt Metro Area and MD 193 Corridor Sector Plan and Sectional Map Amendment. Available at: http:// www.pgplanning.org/Resources/Publications/ Greenbelt_193.htm. Accessed January 29, 2015.
- M-NCPPC. 2014. Plan Prince George's 2035. Available at: http://www.planpgc2035.com/approved-plan. Accessed January 29, 2015.
- M-NCPPC. 2014. Planning Board Resolution 14-07 regarding CSP-01008-02 (Greenbelt Station). Available at: https://princegeorgescountymd.legistar.com/LegislationDetail.aspx?ID=1673370&GUID=01C06ED0-AEB0-4EB3-A2BB-85238DAC81A3. Accessed June 3, 2015.
- Maryland-National Capital Park and Planning
 Commission; Prince George's County Planning
 Department. 2009. Approved Landover Gateway
 Sector Plan and Proposed Sectional Map
 Amendment. Available at: http://www.pgplanning.
 org/Resources/Publications/Approved_Landover_
 Plan.htm. Accessed January 15, 2015.



- Maryland State Archives. 2014. Maryland at a Glance: Wildlife Insects. Available at: http://msa. maryland.gov/msa/mdmanual/01glance/wildlife/insects/html/insects.html. Accessed December 11, 2014.
- Maryland SHA (Maryland State Highway Administration). 2014a. '2013_Functional_Class. shp' (GIS data). Available at: http://sha.maryland.gov/Index.aspx?PageId=282. Accessed April 27, 2015.
- Maryland SHA. 2014b. AADT's of Stations for the Years 2007-2013. Available at: http://www.marylandroads.com/oppen/station_history.pdf. Accessed January 1, 2015.
- Maryland SHA. 2015. High Occupancy Vehicle (HOV) Lanes Frequently Asked Questions. Available at: http://marylandroads.com/Index. aspx?PageId=249&d=39. Accessed April 29, 2015.
- MTA (Maryland Transit Administration). 2014.

 Commuter Bus. Available at: http://mta.maryland.
 gov/commuter-bus. Accessed August 5, 2014.
- MTA. 2015. MARC Station Ridership Report, 2001-2015. Received May 12, 2015.
- Masog, T. 2014. Pers. Comm. Meeting between Tom Masog, M-NCPPC, and Mark Berger, Louis Berger. December 22, 2014.
- Matheson G. M., Schneider J, Zmijewski D., and Amini F. 1994. Definition of Groundwater Flow in the Water Table Aquifer of the Southern Anacostia River Basin. D.C. Water Resources Research Center. D.C. WRRC Report NO. 147.
- McDermott, J.D. 1970. Lafayette Square Historic District National Register Nomination. Prepared by the Office of Archaeology and Historic Preservation, National Park Service, Washington, D.C.
- MedStar Washington Hospital Center. 2014. Facts and Figures Website. Available at: http://www.medstarwashington.org/our-hospital/facts-and-figures/#q={}. Accessed June 17, 2015.

- MWCOG (Metropolitan Washington Council of Governments). n.d. Environment Webpage for Prince George's County. Available at: http://www. mwcog.org/environment/water/watersupply/ prince_george.asp.
- MWCOG. 2009. Appendix 3 Indian Creek Environmental Baseline Conditions and Restoration Report. Prepared for: Anacostia Watershed Restoration Partnership.
- MWCOG. 2010. Growth Trends to 2040: Cooperative Forecasting in the Washington Region. Round 8.0/Fall 2010. Available at: http://www.mwcog.org/uploads/pub-documents/oV5fV1o20110120090230.pdf. Accessed December 30, 2014.
- MWCOG. 2011. 2010 State of the Commute Survey Report. Available at: http://www. mwcog.org/commuter2/pdf/publication/2010-StateOftheCommute-Final.pdf. Accessed March 16, 2014.
- MWCOG. 2014. Round 8.3 Cooperative Forecasting (Digital Materials): Employment, Population, and Households. Available at: http://www.mwcog.org/publications/departmental.asp?CLASSIFICATION_ID=6&SUBCLASSIFICATION_ID=27. Accessed December 30, 2014.
- MWCOG. 2014a. District of Columbia FY 2015–2020 Transportation Improvement Program. Available at: http://www.mwcog.org/clrp/projects//tip/fy1520tip/DC-FY15-20TIP-11072014.pdf. Accessed March 31, 2015.
- MWCOG. 2014c. Round 8.3 Cooperative Forecasts by Traffic Analysis Zone. Received on April 14, 2014.
- MWCOG. 2014. Memo to Louis Berger from Meseret Seifu, MWCOG Travel Demand Model Data.
- MWCOG. 2015. About COG. Available at: http://www.mwcog.org/about/jurisdiction/. Accessed June 16, 2015.

- MWCOG. 2015. Round 8.3 regional growth rates by mode, 2008-2025. Received on January 20, 2015.
- MWCOG. 2015x. Round 8.3 Regional Travel Demand Model.
- MWCOG. 2015. Transportation Model Inputs and Outputs. Available at: http://www.mwcog. org/transportation/activities/models/inputs.asp. Accessed May 26, 2015.
- Milner, J.D. 1973. District of Columbia Court Appeals, National Register Nomination Form, Prepared by the National Heritage Corporation, Chadds Ford, Pennsylvania.
- NCPC (National Capital Planning Commission). The Pennsylvania Avenue Initiative. Available at: http://www.ncpc.gov/pennavenue/. Accessed January 28, 2015.
- NCPC. 1997. Extending the Legacy: Planning America's Capital for the 21st Century. Available at: http://www.ncpc.gov/ncpc/Main(T2)/ Publications(Tr2)/iframpages/monumental_core_framework_plan_a.html#LegacyPub. Accessed March 3, 2015.
- NCPC. 2004. The Comprehensive Plan for the National Capital; Federal Elements. Available at: http://www.ncpc.gov/ncpc/Main%28T2%29/Planning%28Tr2%29/ComprehensivePlan.html. Accessed January 30, 2015.
- NCPC. 2010. Levee Fact Sheet. Available at: http://www.ncpc.gov/DocumentDepot/LeveeFactSheet.pdf. Accessed December 31, 2014.
- NCPC. 2011. Federal Elements of the Comprehensive Plan for the National Capital Draft Update to the Policies in the Transportation and Workplace Elements. Available at: http://www.ncpc.gov/DocumentDepot/Actions_Recommendations/2011July/Comp_Plan_Update_Transportation_Workplace_Elements_CP01_Recommendation_July2011_.pdf. Accessed March 21, 2014.

- NCPC. 2014. Climate Adaptation Plan Interim, Update 2014. June 2014. Available at: https://www.ncpc.gov/DocumentDepot/Planning/NCPC_Climate_Adaptation_Plan_FY14_FINAL.pdf. Accessed July 1, 2015.
- NOAA (National Oceanic and Atmospheric Administration). 2013a. Regional Climate Trends and Scenarios for the U.S. Climate Assessment, Part 1. Climate of Northeast U.S. NOAA Technical Report NESDIS 142-1.
- NOAA. 2013b. Regional Climate Trends and Scenarios for the U.S. Climate Assessment, Part 2. Climate of the Southeast U.S. NOAA Technical Report NESDIS 142-2.
- NPS (National Park Service). n.d. Pennsylvania Avenue Development Corporation Plan- 1974. Available at: http://parkplanning.nps.gov/document. cfm? parkID=427&projectID=47303&documentID =53318. Accessed June 12, 2015
- NPS. n.d. Pennsylvania Avenue National Historic site & Old Post Office Building. Available at: http://www.nps.gov/nr/travel/wash/dc41.htm. Accessed June 5, 2015.
- NPS. 2007. National Register Nomination, Pennsylvania Avenue National Historic Site.
- NPS. 2008. National Capital Parks—East Geologic Resource Evaluation Report Natural Resource Report NPS/NRPC/GRD/NRR—2008/039.
- NPS. 2015. Greenbelt Park Website. Available at: http://www.nps.gov/gree/planyourvisit/basicinfo. htm. Accessed June 19, 2015.
- NPS. 2015. National Mall & Memorial Parks History & Culture. Available at: http://www.nps.gov/nama/learn/historyculture/index.htm. Accessed June 16, 2015.
- Nearing, F.F. Pruski and M.R. O'Neal. 2004. Journal of Soil and Water Conservation. Journal of Soil and Water Conservation 2004 59(1):43-50.

- OCTO (Office of the Chief Technology Officer). 2015. District of Columbia GIS data. Available at: http://octo.dc.gov/service/dc-gis-services. Accessed January 15, 2015.
- PEPCO. 2015a. About Us. Available at: http://www.pepco.com/connect-with-us/about-us/. Accessed June 19, 2015.
- PEPCO. 2015b. Service Territory. Available at: http://www.pepco.com/connect-with-us/about-us/service-territory/. Accessed June 19, 2015.
- PEPCO. 2015. Pepco Utility Meetings on April 22, 2015 and May 1, 2015.
- Pepco Holdings, Inc. (PHI) 2015a. About Us. Available at: http://www.pepcoholdings.com/library/templates/interior.aspx?pageid=1636. Accessed June 19, 2015.
- Pepco Holdings, Inc. (PHI) 2015b. Exelon and Pepco Holdings, Inc. Combining to create the leading mid-Atlantic electric and gas utility company. Available at: http://www.pepcoholdings.com/about-us/exelon-acquisition/. Accessed June 24, 2014.
- Pfanz, D.C. 1981. The National Mall, Washington, D.C., National Register of National Register Nomination. Prepared by the National Capital Region of the National Park Service, Washington, D.C.
- Prince George's County. 2009. Prince George's County Bicycle Master Plan. Available at: http://www.pgplanning.org/Assets/Planning/Programs+and+Projects/Transportation+Plans/Bike+Planning/Bikeways+Trails+Map.pdf. Accessed March 20, 2015.
- Prince George's County. 2013. Approved Greenbelt Metro Area and MD 193 Corridor Sector Plan and Sectional Map Amendment. Available at: http://www.pgplanning.org/Resources/Publications/Greenbelt_193.htm. Accessed February 4, 2015.

- Prince George's County. 2013. Maps and Schedules. Available at: http://www.princegeorgescountymd. gov/sites/PublicWorks/Transit/TheBus/Pages/Maps-and-Schedules.aspx. Accessed June 23, 2015.
- Prince George's County. 2013. Utilities. Available at: http://www.princegeorgescountymd.gov/sites/ District6/Resources/Utilities/Pages/default.aspx. Accessed June 23, 2015.
- Prince George's County. 2013. Expression of Interest.
- Prince George's County. 2014a. Information on the Prince George's County Police Department and District 2 Station obtained from Prince George's County website. About District 2 Bowie Station. Available at: http://www.princegeorgescountymd.gov/sites/PoliceDepartment/MyNeighborhood/Bowie2/Pages/About-District-2-Bowie.aspx. Accessed February 1, 2014.
- Prince George's County. 2014b. Information on Prince George's County Fire and EMS Services obtained from Prince George's County Fire/EMS webpage. Our Stations. Available at: http://www.princegeorgescountymd.gov/sites/Fire/About/OurStations/Pages/default.aspx. Accessed February 1, 2014.
- Prince George's County. 2015. Clean Water Partnership Frequently Asked Questions: Prince George's County Department of the Environment, Stormwater Management Division. Available at: http://www.princegeorgescountymd.gov/sites/StormwaterManagement/Documents/CWP_FAQ.pdf. Accessed June 23, 2015.
- Prince George's County Department of Parks. 2015. Available at: http://www.pgparks.com/ Things_To_Do/Community_Centers.htm. Accessed June 19, 2015.
- Prince George's County Economic Development Corporation. 2013. Developments and Projects: Woodmore Towne Centre at Glenarden. Available at: http://www.pgcedc.com/business-development/ developments-projects. Accessed June 19, 2015.

- Prince George's County Planning Department. 2009. Approved Countywide Master Plan of Transportation. Available at: http://www. pgplanning.org/Resources/Publications/Mpot.htm. Accessed March 3, 2015.
- Prince George's County Planning Department. 2010. Guide to Zoning Categories. Available at: http://www.pgplanning.org/Assets/Planning/ Planning+Resource/Guide+to+Zoning+Categories. pdf. Accessed January 30, 2015.
- Prince George's County Planning Department. 2012.
 Greenbelt Metro Area and MD 193 Corridor
 Sector Plan and Sectional Map Amendment
 Community Workshop 7: North Core Concepts
 and Design Springhill Lake Elementary
 School. Available at: http://www.pgplanning.
 org/Assets/Planning/Programs+and+Projects/
 Community+Plans/Greenbelt+Metro/
 GMA+03+15+12+Transcription+of+Table+Notes.
 pdf. Accessed June 24, 2015.
- PGCPS (Prince George's County Public Schools). 2014. Prince George's County Public Schools Website. Available at: http://www1.pgcps.org/. Accessed January 12, 2015.
- PRTC (Potomac-Rappahannock Transit Commission). 2015. OmniRide and Metro Direct Schedules. Available at: http://www.prtctransit.org/commuter-bus/schedules/index.html. Accessed June 25, 2015.
- RTA (Regional Transportation Agency). 2015. Maps and Schedules. Available at: http://marylandtransit. org/find-a-bus/maps-schedules/. Accessed June 23, 2015.
- Renard. 2014. Greenbelt WMATA Internal Traffic Flow Analysis. Received October 27, 2014.
- Richardson, C.A. 1976. Availability of Ground Water in Prince George's County, Maryland. U.S. Geological Survey. Available at: http://pubs.er.usgs.gov/publication/ofr76197. Accessed June 24, 2015.

- Schaffer, F. 2015. Personal Communication between Fred Schaffer, Maryland-National Capital Park and Planning Commission, and Sean Gannon, Louis Berger. February 6, 2015.
- Schneider, J., H.H. Watt, J.V. O'Connor, F.M. Chang, and C.W. Wade. 1993. Ground Water Resource Assessment Study Final Report for the District of Columbia. October 1993. Prepared by the D.C. Water Resources Research Center, University of the District of Columbia.
- Scott, G. n.d. Pension Building, National Register Nomination Form, Prepared by the National Park Service, National Capital Region, Washington, D.C.
- Seneviratne, S.I., N. Nicholls, D. Easterling, C.M. Goodess, S. Kanae, J. Kossin, Y. Luo, J. Marengo, K. McInnes, M. Rahimi, M. Reichstein, A. Sorteberg, C. Vera, and X. Zhang. 2012. Changes in climate extremes and their impacts on the natural physical environment. In: Managing the Risks of Extreme Events and Disasters to Advance Climate Change Adaptation, Field, C.B., V. Barros, T.F. Stocker, D. Qin, D.J. Dokken, K.L. Ebi, M.D. Mastrandrea, K.J. Mach, G.-K. Plattner, S.K. Allen, M. Tignor, and P.M. Midgley (eds.). A Special Report of Working Groups I and II of the Intergovernmental Panel on Climate Change (IPCC). Cambridge University Press, Cambridge, UK, and New York, NY, USA, pp. 109-230.
- Slug-Lines.com. 2015. What's new... Available at: www.slug-lines.com. Accessed June 22, 2015.
- Smithsonian. 2012. Birds of D.C. Available at: http://dcbirds.si.edu/. Accessed December 10, 2014.
- Smolka, D. 2015. Pers. Comm. Correspondence between Daniel Smolka, Pepco Engineering, and Thomas Payne, Louis Berger. May 8, 2015.
- Southworth S. and D. Denenny. 2006. Mount Vernon Estate and Gardens and Fort Washington Park, Geologic Cross Section: B-B, Geologic Map of the National Parks in the National Capital Region. U.S. Geological Survey.

- Springfield Crossing. n.d. A Location for Living Just the Way You Want to. Available at: http://www.springfieldcrossingapartments.com/area.html. Accessed March 16, 2015.
- State of Maryland. 2014. Comptroller of Maryland, Spotlight on Maryland Taxes. Available at: http://finances.marylandtaxes.com/Where_the_Money_Comes_From/General_Revenue_Reports/Income_Tax_Summary_Reports.shtml. Accessed June 26, 2015.
- State of Maryland. 2015. Maryland Department of Assessments & Taxation, 2014. Seventeenth Report of the Department of Assessments and Taxation, FY 2014. Available at: http://www.dat.state.md.us/sdatweb/stats/index.html. Accessed June 26, 2015.
- State of Maryland. 2015. Maryland Green Infrastructure Hubs and Corridors. Obtained from Maryland Department of Information Technology Open Information Portal. Available at: https://data.maryland.gov/Energy-and-Environment/Maryland-Green-Infrastructure-Hubs-and-Corridors/hahp-aks6. Accessed June 30, 2015.
- Taylor, N.C. 1970. Washington Loan & Trust Company, National Register Nomination Form, Prepared by the National Capital Planning Commission, Washington, D.C.
- Teague, J., L. Sneddon, R. Simmons, J. Parrish, M. Tice, and M. Strong. 2006. Upper Anacostia Watershed Plant Communities of Conservation Significance. NatureServe, Arlington, Virginia.
- TRB (Transportation Research Board). 2000. Highway Capacity Manual (HCM), Transportation Research Board for the National Academies of Science, Washington, D.C.
- TRB. 2010. Highway Capacity Manual (HCM), Transportation Research Board for the National Academies of Science, Washington, D.C.

- TRB. 2011. National Cooperative Highway Research Program Report 684, Enhancing Internal Trip Capture Estimation for Mixed-Use Developments, Transportation Research Board for the National Academies of Science, Washington, D.C.
- UCompareHealthCare. 2015. Howard
 University Hospital. Available at: http://www.
 ucomparehealthcare.com/hospital/howard_
 university hospital/. Accessed June 14, 2015.
- Udall, S.L. 1965. The Pennsylvania Avenue National Historic Site, Washington, D.C. (Order of Designation), September 30, 1965.
- USACE (U.S. Army Corps of Engineers). 2009.

 National Hurricane Program Storm Surge Mapping for the District of Columbia (Washington, D.C).

 June 2009. U.S. Army Corps of Engineers,
 Baltimore District.
- U.S. Census Bureau. 1990. U.S. Census Decennial Census Historical Populations, 1900-1990. Available at: http://www.census.gov/population/ cencounts/1900-90.txt. Accessed December 31, 2014.
- U.S. Census Bureau. 2000. Summary File 1 (SF 1) 100-Percent Data. DP-1 Profile of General Demographic Characteristics: 2000. Available at: http://factfinder.census.gov/faces/tableservices/jsf/pages/productview.xhtml?fpt=table Accessed December 31, 2014.
- U.S. Census Bureau. 2000a. Summary File 3 9 (SF3) 100-Percent Data. DP04 Profile of Selected Housing Characteristics: 2000. Available at: http://factfinder.census.gov/faces/tableservices/jsf/pages/productview.xhtml?fpt=table. Accessed April 2. 2015.
- U.S. Census Bureau. 2003. Metropolitan Statistical Areas and Components, December 2003. Available at: http://www.census.gov/population/estimates/metro-city/0312msa.txt. Last Accessed: June 17, 2015.

- U.S. Census Bureau. 2009-2013. American Community Survey Table B08006. Available at: http://factfinder.census.gov/faces/nav/jsf/pages/ searchresults.xhtml?refresh=t. Accessed March 31, 2015.
- U.S. Census Bureau. 2010a. Summary File 1 (SF 1) 100-Percent Data. DP-1 Profile of General Demographic Characteristics: 2010. Available at: http://factfinder.census.gov/faces/tableservices/jsf/pages/productview.xhtml?pid=DEC_10_SF1_SF1DP1&prodType=table. Accessed December 31, 2014.
- U.S. Census Bureau. 2010c. American Community Survey 5-Year Estimates, 2006-2010. DO04. Selected Housing Characteristics. Available at: http://factfinder.census.gov/faces/tableservices/ jsf/pages/productview.xhtml?fpt=table. Accessed January 9, 2015.
- U.S. Census Bureau. 2013. American Community Survey 5-Year Estimates, 2009-2013. DO05. Selected Housing Characteristics. Available at: http://factfinder.census.gov/faces/tableservices/ jsf/pages/productview.xhtml?fpt=tabl. Accessed December 30, 2014.
- U.S. Census Bureau. 2013a. American Community Survey 5-Year Estimates, 2009-2013. DO03. Selected Economic Characteristics. Available at: http://factfinder.census.gov/faces/tableservices/ jsf/pages/productview.xhtml?fpt=table. Accessed December 31, 2014.
- U.S. Census Bureau. 2013b. American Community Survey 5-Year Estimates, 2008-2012. DO04. Selected Housing Characteristics. Available at: http://factfinder.census.gov/faces/tableservices/ jsf/pages/productview.xhtml?fpt=table. Accessed January 9, 2015.
- USDA (United States Department of Agriculture). 1963. Soil Survey – Fairfax County, Virginia. May, 1963.
- USDA. 1967. Soil Survey Prince George's County, Maryland.

- USDA. 2014. Shuttle Services. Available at: http://www.ars.usda.gov/PandP/docs.htm?docid=9078. Accessed February 17, 2015.
- USDA. 2015. Soil Survey Soil Descriptions. Available at: http://websoilsurvey.sc.egov.usda.gov/App/WebSoilSurvey.aspx. Accessed June 11, 2015.
- USDA. 2015. Web Soil Survey Soil Descriptions. Available at: http://websoilsurvey.sc.egov.usda. gov/App/WebSoilSurvey.aspx. Accessed June 11, 2015.
- USDOJ (United States Department of Justice). 2007. Civil Rights Division, Standards for Accessibility Design - Chapter 6, Curb Ramps and Pedestrian Crossings.
- U.S. Department of State. n.d. FASTC Project Details and Updates. Available at: http://www.state.gov/recovery/fastc/z/. Accessed July 1. 2015.
- U.S. Department of State. 2015. Final Environmental Impact Statement for FASTC Nottoway County, Virginia.
- USEPA. n.d. Extreme Low-Temperature Cold Starts. Available at: http://www3.epa.gov/otaq/ stateresources/policy/transp/tcms/xteme_temp_ cold.pdf. Accessed September 30, 2015.
- USEPA (United States Environmental Protection Agency). 1971. Noise from Construction Equipment and Operations, Building Equipment, and Home Appliances. December 1971.
- USEPA. 1995. Emissions Factors & AP 42, Compilation of Air Pollutant Emission Factors. Ch. 13.2.1 - Heavy Construction Operations. Available at: http://www.epa.gov/ttn/chief/ap42/ch13/final/ c13s02-3.pdf. Accessed July 1, 2015.
- USEPA. 1998. Emissions Factors & AP 42, Compilation of Air Pollutant Emission Factors. Ch.1.4 - Natural Gas Combustion. Available at: http://www.epa.gov/ttnchie1/ap42/ch01/final/ c01s04.pdf. Accessed July 1, 2015.



- USEPA. 2001. Land Cover Class Definitions. Available at: http://www.epa.gov/mrlc/definitions.html. Accessed December 8, 2014.
- USEPA, 2006. National Management Measures to Protect and Restore Wetlands and Riparian Areas for the Abatement of Nonpoint Source Pollution. Available at: http://water.epa.gov/polwaste/nps/wetmeasures/upload/2005_08_19_NPS_wetmeasures_ch2.pdf. Accessed September 2, 2015.
- USEPA. 2009. Technical Guidance on Implementing the Stormwater Runoff Requirements for Federal Projects under Section 438 of the Energy Independence and Security Act. Available at: http://water.epa.gov/polwaste/nps/upload/eisa-438.pdf. Accessed June 30, 2015.
- USEPA. 2012a. 2012 Waterbody Report for Potomac River D.C. Available at: http://iaspub.epa.gov/tmdl_waters10/attains_waterbody.control?p_list_id=DCPMS00E_03&p_cycle=2012&p_report_type=. Accessed November 24, 2014.
- USEPA. 2012b. 2012 Waterbody Report for Anacostia River D.C. Available at: http://iaspub.epa.gov/tmdl_waters10/attains_waterbody.control?p_list_id=DCANA00E_01&p_cycle=2012&p_report_type=. Accessed November 24, 2014.
- USEPA. 2014. AirData Interactive Map. Available at: http://www.epa.gov/airdata/ad_maps.html. Accessed July 1, 2015.
- USEPA. 2014. National Ambient Air Quality Standards. Available at: http://www.epa.gov/oar/criteria.html. Accessed January 5, 2015.
- USEPA. 2014. Air Data: Air Quality Index Report. Washington, D.C.
- USEPA. 2014. Air Data: Air Quality Index Report. Prince George's County, MD.
- USEPA. 2014a. Air Data: Air Quality Index Report. Fairfax County, VA.

- USEPA. 2015b. Federal Green Building Requirements. Available at: http://www.epa.gov/oaintrnt/projects/requirements.htm. Accessed July 2, 2015.
- USEPA. 2015. Examination of the Multiplier Used to Estimate PM2.5 Fugitive Dust Emissions from PM10. Available at: http://www.epa.gov/ttnchie1/conference/ei14/session5/pace.pdf. Accessed July 1, 2015.
- USEPA. 2015. Information on National Priorities List obtained from EPA website. National Priorities List. Available at: http://www.epa.gov/superfund/sites/npl/. Accessed May 21, 2015.
- USEPA. 2015a. Scenario-Based Projected Changes Map. Available at: http://water.epa.gov/infrastructure/watersecurity/climate/scenario.cfm. Accessed February 2, 2015.
- USEPA. 2015a. EnviroMapper interactive web map. Available at: http://www.epa.gov/myem/efmap/index.html?ve=15,38.89416977763176,-77.02473543584347&pText=935%20 Pennsylvania%20Ave%20NW,%20 Washington,%20DC%2020004EPA. Accessed January 13, 2015.
- USEPA. 2015b. Storm Surge Inundation and Hurricane Strike Frequency Map. Available at: http://water.epa.gov/infrastructure/watersecurity/climate/stormsurge.cfm. Accessed April 7, 2015.
- USEPA. 2015b. Information obtained from the EPA CERCLIS Database. Available at: http://cumulis.epa.gov/supercpad/cursites/csitinfo.cfm?id=0300031. Accessed January 13, 2015.
- USEPA. 2015c. Information obtained from EPA RCRA Info Database. Available at: http://www.epa.gov/enviro/facts/rcrainfo/search.html. Accessed January 13, 2015.
- USFWS (U. S. Fish and Wildlife Service). 2006. Fifty Birds of Town and City. Available at: https://www.fws.gov/dpps/visualmedia/printingandpublishing/publications/5002_FiftyBirdsofTown.pdf. Accessed December 12, 2014.

- USFWS. 2010. National Wetlands Inventory website. U.S. Department of the Interior, Fish and Wildlife Service, Washington, D.C. Available at: http://www. fws.gov/wetlands/. Accessed July 1, 2015.
- USFWS. 2014a. IPaC- Information, Planning, and Conservation: Trust Source List.


 Available at: http://ecos.fws.gov/ipac/wizard/chooseLocation! prepare.action; jsessionid=2FEF54089845402AB8247E78C3B92CFD.

 Accessed December 16, 2014.
- USFWS. 2014b. Species Listed in District of Columbia Based on Published Historic Range and Population. Available at: http://ecos.fws.gov/tess_public/reports/species-listed-by-state-report?state=DC&status=listedc. Accessed December 16, 2014.
- USFWS. 2014c. Species by County Report: Fairfax, VA. Available at: http://ecos.fws.gov/tess_public/countySearch!speciesByCountyReport. action?fips=51059. Accessed December 15, 2014.
- USFWS. 2015a. National Wetlands Inventory Data Mapper. Available at: http://www.fws.gov/wetlands/Data/Mapper.html. Accessed June 17, 2015.
- USFWS. 2015b. Data Limitations, Exclusions and Precautions. Available at: http://www.fws.gov/wetlands/Data/Limitations.html. Accessed February 21, 2015.
- USGS (United States Geological Survey). n.d. National Water Information System Groundwater Sites data. Available at: http://maps.waterdata.usgs.gov/mapper/index.html. Accessed June 24, 2015.
- USGS. 2003. Principal Aquifers of the 48
 Conterminous United States, Hawaii, Puerto Rico, and the U. S. Virgin Islands GIS data. Available at: http://water.usgs.gov/lookup/getspatial?aquifers_us. Accessed June 24, 2015.
- USGS. 2010. National Water Summary: Groundwater Resources, Maryland and the District of Columbia. Water Supply Paper 2275. Available at: http://md.water.usgs.gov/publications/wsp-2275/md-dc-html.html. Accessed November 24, 2014.

- USGS. 2011. NLCD 92 Land Cover Class Definitions. Available at: http://landcover.usgs.gov/classes.php. Accessed January 6, 2015.
- USGS, 2012. Water-resources data for the United States, Water Year 2012; U.S. Geological Survey Water-Data Report WDR-US-2012, site 390151076561501. Available at: http://wdr.water. usgs.gov/wy2012/pdfs/390151076561501.2012. pdf. Accessed July 1, 2015.
- USGS. 2014. National Climate Change Viewer (NCCV). Available at: http://www.usgs.gov/ climate landuse/clu rd/apps/nccv viewer.asp. Accessed March 12, 2015.
- U.S. Government Accountability Office. 2011. Federal Bureau of Investigation, Actions Needed to Document Security Decisions and Address Issues with Condition of Headquarters Buildings.
- U.S. National Bureau of Standards, 1976, Quieting: A Practical Guide to Noise Control, NBS Handbook 119.
- University of Maryland The Department of Transportation Services. n.d. Shuttle Schedules. Available at: http://www.dots.umd.edu/schedules. html. Accessed February 17, 2015.
- VADCR (Virginia Department of Conservation & Recreation). 2011. Virginia Stormwater Management Handbook, Second Edition.
- VADCR, 2015b. Common Wildlife Species, Available at: http://www.dcr.virginia.gov/virginia naturally/ documents/WildlifeList.pdf. Accessed January 7, 2015.
- VADEQ (Virginia Department of Environmental Quality). 2014. Cadium Nature and Extent Study.

- VADEQ. 2014. Draft 2014 305(b)/303(d) Water Quality Assessment Integrated Report. Available at: http://www.deg.virginia.gov/Programs/ Water/WaterQualityInformationTMDLs/ WaterQualityAssessments/2014305(b)303(d) IntegratedReport.aspx#factsheets. Accessed December 30, 3014.
- VADGIF (Virginia Department of Game and Inland Fisheries). 2014. Special Legal Status Faunal Species in Virginia. Available at: http://www. dgif.virginia.gov/wildlife/virginiatescspecies.pdf. Accessed December 15, 2014.
- VADGIF. 2015. Information obtained from the DGIF Fish and Wildlife Information System. Available at: http://vafwis.org/fwis/. Accessed February 25, 2015.
- Virginia Department of Taxation. 2015. Virginia Department of Taxation, Sales and Use Tax. Available at: http://www.tax.virginia.gov/content/ sales-and-use-tax. Accessed June 26. 2015.
- Virginia Department of Taxation. 2015. Virginia Department of Taxation, Annual Report 2014. Available at: http://www.tax.virginia.gov/content/ annual-reports. Accessed June 26, 2015.
- VDOT (Virginia Department of Transportation). 2008. Springfield Metro Center II Phase II record. Available at: http://landtrx.vdot.virginia.gov/. Accessed February 25, 2014.
- VDOT. 2012. Traffic Impact Analysis Regulations. Available at: http://www.virginiadot.org/projects/ resources/chapter527/Traffic Impact Analysis Regulations_24VAC30-155_1.2012.pdf. Accessed October 17, 2013.
- VDOT. 2013. BMP Design Manual of Practice. Available at: http://www.virginiadot.org/business/ locdes/bmp_designmanual.asp. Accessed July 1, 2015.
- VDOT. 2013a. Average Daily Traffic Volumes with

- Vehicle Classification Data on Interstate, Arterial and Primary Routes. Available at: http://www. virginiadot.org/info/2013 traffic data.asp. Accessed January 21, 2015.
- VDOT. 2013b. 2013 Virginia Department of Transportation Daily Traffic Volume Estimates Including Vehicle Classification Estimates; Jurisdiction Report 29. Available at: http://www. virginiadot.org/info/resources/Traffic 2013/ AADT 029 Fairfax 2013.pdf. Accessed May 6, 2015.
- VITA. 2013. Virginia Base Mapping Program (VBMP) Road Centerline Program (RCL). Available at: http://www.vita.virginia.gov/isp/default. aspx?id=12120. Accessed May 25, 2015.
- Virginia Museum of Natural History. n.d. The Insects of Virginia. Available at: http://www.vmnh.net/ the-insects-of-virginia. Accessed December 11,
- VRE (Virginia Railway Express). 2014. VRE Ridership by Station, FY2014. Received July 18, 2014.
- VRE. 2015a. Springfield VRE Station Details. Available at: http://www.vre.org/service/stations/FNC.htm. Accessed February 18, 2015.
- VRE. 2015b. Fredericksburg Line Schedule. Available at: http://www.vre.org/service/schedule.htm. Accessed January 27, 2015.
- Walsh, J., D. Wuebbles, K. Hayhoe, J. Kossin, K. Kunkel, G. Stephens, P. Thorne, R. Vose, M. Wehner, J. Willis, D. Anderson, S. Doney, R. Feely, P. Hennon, V. Kharin, T. Knutson, F. Landerer, T. Lenton, J. Kennedy, and R. Somerville, 2014. Chapter 2: Our Changing Climate. Climate Change Impacts in the United States: The Third National Climate Assessment, J.M. Melillo, Terese (T.C.) Richmond, and G.W. Yohe, Eds., U.S. Global Change Research Program, 19-67. Available at: http://nca2014.globalchange.gov/report/ our-changing-climate/introduction. Accessed March 9, 2015.




- Washington, D.C. 2012. District of Columbia
 Occupational Projections 2012-2022. Available
 at: http://does.dc.gov/sites/default/files/dc/
 sites/does/publication/attachments/District%20
 of%20Columbia%20Occupational%20
 Projections%2C%202012%20-%202022_1.pdf.
 Accessed June 16, 2015.
- Washington, D.C. Office of the Chief Financial Officer. 2013. Fire and Emergency Medical Services Department FY 2013 Proposed Budget and Financial Plan. Available at: http://cfo.dc.gov/sites/default/files/dc/sites/ocfo/publication/attachments/ocfo_fb_fems_chapter_0.pdf. Accessed June 22, 2015.
- Washington Gas. 2015a. About Us. Available at: http://www.washgas.com/pages/CompanyProfileHistory. Accessed June 19, 2015.
- Washington Gas. 2015b. Map WG-99923 provided by Washington Gas on February 25, 2015 3:50:22 PM.
- Washington Gas. 2015c. Map WG-99921 provided by Washington Gas on February 25, 2015 3:05:42 PM.
- Washington Gas. 2015. Map WG-99929 provided by Washington Gas on February 26, 2015 10:58:22am.
- Washington Gas. 2015. Map WG-99927 provided by Washington Gas on February 26, 2015 10:18:14am.
- Washington Gas. 2015e. Utility meeting on April 10, 2015.
- WMATA (Washington Metropolitan Area Transit Authority). 2008. Franconia Springfield Station Vision Plan. Available at: https://www.wmata.com/pdfs/planning/Station%20Access/F-S_Report090508.pdf. Accessed January 15, 2015.

- WMATA. 2014a. Metrorail Station Inventory. Available at: http://www.wmata.com/rail/stations.cfm. Accessed August 1, 2014.
- WMATA. 2014b. Metrorail Frequency. Available at: http://www.wmata.com/rail/frequency.cfm. Accessed December 20, 2014.
- WMATA. 2014d. Weekday Metrorail Faregate Data. Received August 4, 2014.
- WMATA. 2014e. District of Columbia Metrobus schedules. Available at: http://www.wmata.com/bus/timetables/timetables-state.cfm?State=DC. Accessed August 11, 2014.
- WMATA. 2014f. Automatic Passenger Counter (APC) Data, March 2014. Received July 25, 2014.
- WMATA. 2014b. Greenbelt Metrorail Station Faregate Data. October 2014. Received on December 16, 2014.
- WMATA. 2014c. Largo Town Center Metrorail Station Faregate Data. October 2014. Received December 16. 2014.
- WMATA. 2014n. Maryland Metrobus schedules. Available at: http://www.wmata.com/bus/timetables/timetables-state.cfm?State=MD. Accessed December 19, 2014.
- WMATA. 2014I. Franconia-Springfield Metro Station Faregate Data. October 2014.
- WMATA. 2014. Virginia Metrobus schedules. Available at: http://www.wmata.com/bus/timetables/timetables-state.cfm?State=VA. Accessed December 19, 2014.

- WMATA. 2015. Information on Metro Transit
 Police Department obtained from Washington
 Metropolitan Area Transit Authority website. Metro
 Transit Police. Available at: http://www.wmata.com/
 about_metro/transit_police/. Accessed June 19,
 2015.
- WMATA. 2015. Parking. Available at: http:// www.wmata.com/rail/parking/parking_detail. cfm?station=80. Accessed May 4, 2015.
- WMATA. 2015b. Franconia-Springfield Parking. Available at: http://www.wmata.com/rail/parking/ parking_detail.cfm?station=95. Accessed March 19, 2015.
- WMATA. 2014h. Metrobus Priority Corridor Study: Rhode Island Avenue & Baltimore Avenue Lines. Available at: http://www.metrobus-studies.com/ Rhode%20Is%20Ave/Rhode%20Island%20 Avenue_Final_Report.pdf. Accessed April 15, 2015
- WMATA. 2014g. Momentum Strategic Plan. Available at: http://www.wmata.com/about_metro/news/Momentum_Strategic_Plan_2013-01-28-secure.pdf. Accessed April 15, 2015.
- WMATA. 2014i. Metro Plans to Increase Number of 8-car trains on Blue Line. Available at: http://www.wmata.com/about_metro/news/PressReleaseDetail.cfm?ReleaseID=5739. Accessed March 9, 2014.
- WMATA. 2013b. WMATA Title VI Service Standards, Policies, and Definitions. Available at: http://www.wmata.com/about_metro/board_of_directors/board_docs/091213_3BTitleVI.pdf. Accessed February 14, 2015.

- WMATA. 2006. 2005 Development-Related Ridership Survey Final Report. Available at: https://www.wmata.com/pdfs/planning/2005_Development-Related_Ridership_Survey.pdf. Accessed June 29, 2015.
- Watson, J. 2015. Hand-drawn distribution map by James Watson, Gorove Slade, emailed to Mark Berger, Louis Berger. July 24, 2014.
- WMATA. 2014a. Weekday Metrorail Load Data. Received on February 23, 2015.
- Washington Post. 1957. Start of Work on 4 Schools Authorized. September 26:B1.
- Washington Post. 2015. Pepco, Exelon to appeal D.C. merger rejection. By Thomas Heath. Available at: http://www.washingtonpost.com/business/capitalbusiness/pepco-exelon-commit-to-pursuing-merger/2015/08/31/00ae9834-5016-11e5-8c19-0b6825aa4a3a_story.html. Accessed October 1, 2015.
- Washington Post. 2014. Glenarden Apts. in Landover area to be razed, replaced with mixed-used community. By Luz Lazo. Available at: http://www.washingtonpost.com/local/trafficandcommuting/glenarden-apts-in-landover-area-to-be-razed-replaced-with-mixed-used-community/2014/10/28/d44c8fc2-595c-11e4-bd61-346aee66ba29_story.html. Accessed December 14, 2014.
- WSP (WSP Environment & Energy). 2015. Hazardous Building Materials Report, J. Edgar Hoover Building, 935 Pennsylvania Avenue, NW, Washington, D.C. March 10, 2015.

- WSSC (Washington Suburban Sanitary Commission). 2015a. WSSC History. Available at: https://www.wsscwater.com/about-us/wssc-history.html. Accessed June 23, 2015.
- WSSC. 2015b. Overview. Available at: https://www.wsscwater.com/about-us/overview.html. Accessed June 23, 2015.
- WSSC. 2015c. Water Filtration. Available at: https://www.wsscwater.com/education-and-recreation/about-water/water-filtration-1.html. Accessed June 23, 2015.
- WSSC. 2015d. Washington Suburban Sanitary Commission Meeting, March 11, 2015.
- WSSC. 2015e. Wastewater Collection System.
 Available at: https://www.wsscwater.com/
 education-and-recreation/about-wastewater/
 wastewater-collection-system.html. Accessed June
 23, 2015.
- Zipcar. 2015. Find Zipcar Car Sharing Locations in Washington, D.C. Available at: http://www.zipcar.com/dc/find-cars. Accessed June 22, 2015.



(This page intentionally left blank.)