# 2021 Muirkirk Road Campus Master Plan

### **CONSULTING PARTIES INFORMATION MEETING**

March 24, 2021

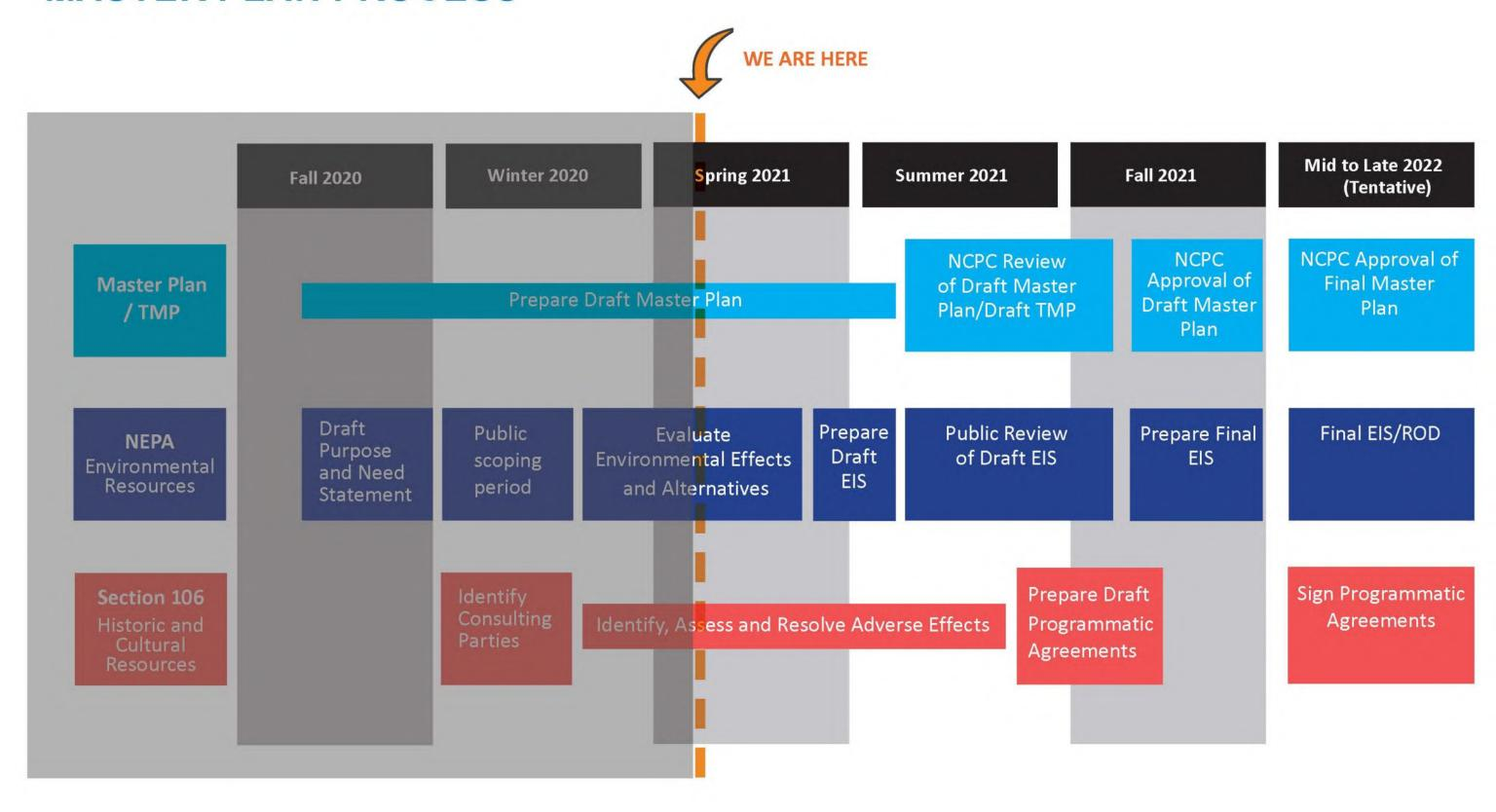
# **Consulting Parties Information Meeting**

#### **Welcome and Introduction**



# **Consulting Parties Information Meeting**

#### **MASTER PLAN PROCESS**



# **NHPA/Section 106**

#### Introduction



Beltsville Research Facility Building

National Historic Preservation Act (NHPA), 1966

Section 106, Protection of Historic Properties (36 CFR 800)

National Environmental Policy Act (NEPA), 1970

Integration of NEPA and Section 106

# **NHPA/NEPA**

#### **NHPA** and **NEPA** Schedule

Draft Determination of Eligibility Concurrence	March 4, 2021
Draft Master Plan Development Alternatives	March 10, 2021
Introductory Consulting Parties Meeting	Today, March 24, 2021
Preparation of Draft EIS	December 2020-end March 2021
Second Consulting Parties Meeting	End of April 2021 (Tentative)
Draft MP Submission to NCPC	June 4, 2021
Draft EIS Public Review Period	June 4-July 19, 2021
Draft EIS Public Hearing	June 23, 2021
NCPC Commission Hearing – Draft MP	September 2, 2021
NCPC Approval of Final Master Plan	Mid to late 2022 (tentative)
Final EIS/ROD	Mid to late 2022 (tentative)
Sign Programmatic Agreement	Mid to late 2022 (tentative)

### **Section 106**

#### **Process**

#### Initiation

- Determine undertaking
- Coordination with other reviews
- Notification (SHPO/THPO and consulting parties)
- Public engagement plan

#### **Identify historic properties**

- Determine Area of Potential Effect (APE)
- Identify Historic Properties
- Consultation/public engagement

#### **Assess potential adverse effects**

- Apply criteria of adverse effect
- Consultation/public engagement

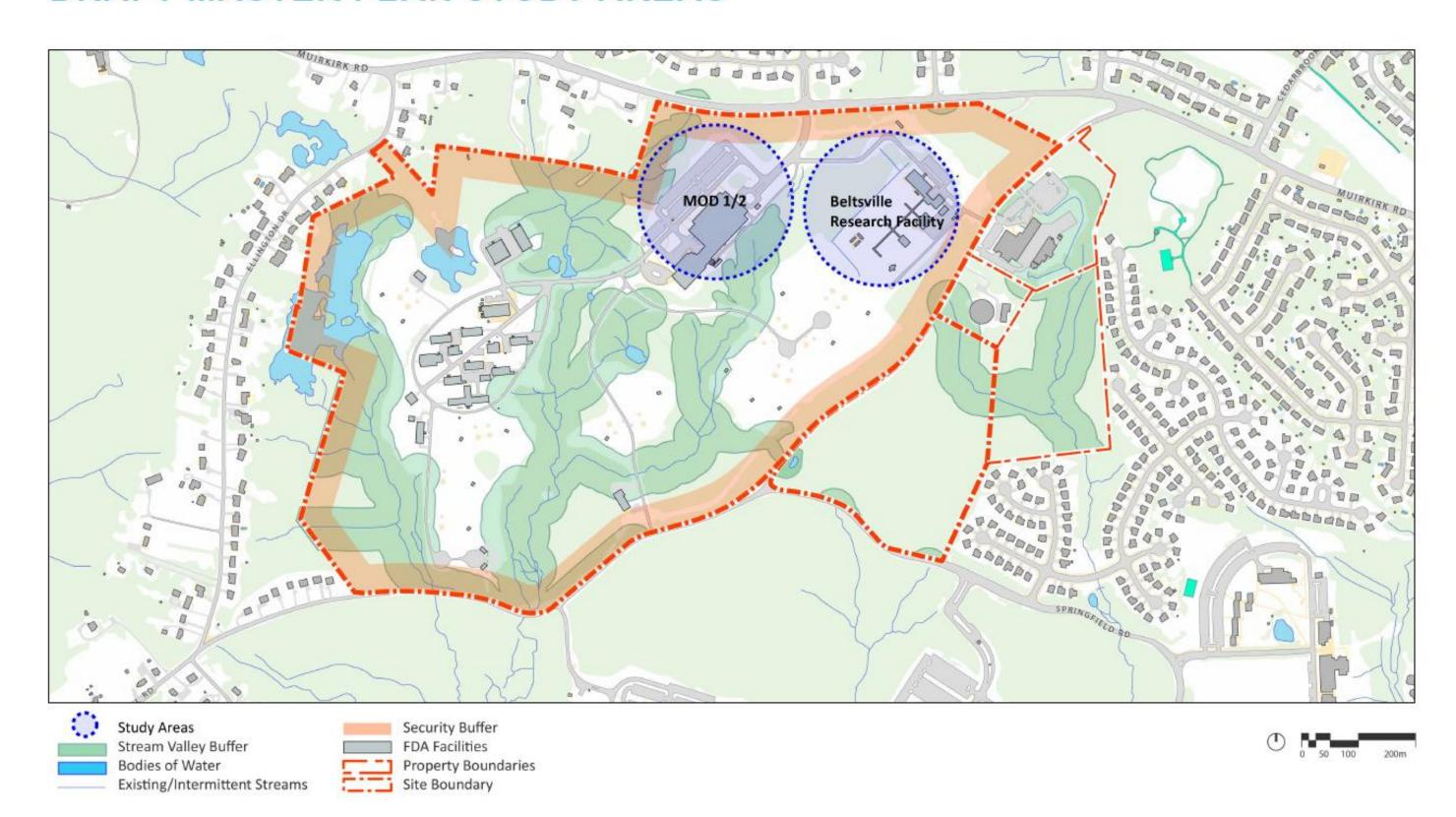
#### Resolve adverse effects

- Avoidance, minimization, mitigation
- Notify Advisory Council on Historic Preservation (ACHP)
- Consultation/public engagement

**Agreement Documents** (MOA or PA)

# **Undertaking**

#### DRAFT MASTER PLAN STUDY AREAS



Expansion of MRC to consolidate FDA staff and to accommodate a total population of up to 1,800 employees in two phases over approximately 20 years.

# **Area of Potential Effect (APE)**

#### **Determining the Area of Potential Effect**



Module I

### Physical Effects

- Building and Parking Structure Construction
- Site Construction

**Visual Effects** 

Changes in Traffic Patterns

**Auditory Effects** 

**Vibration Effects** 

**Construction Activities** 

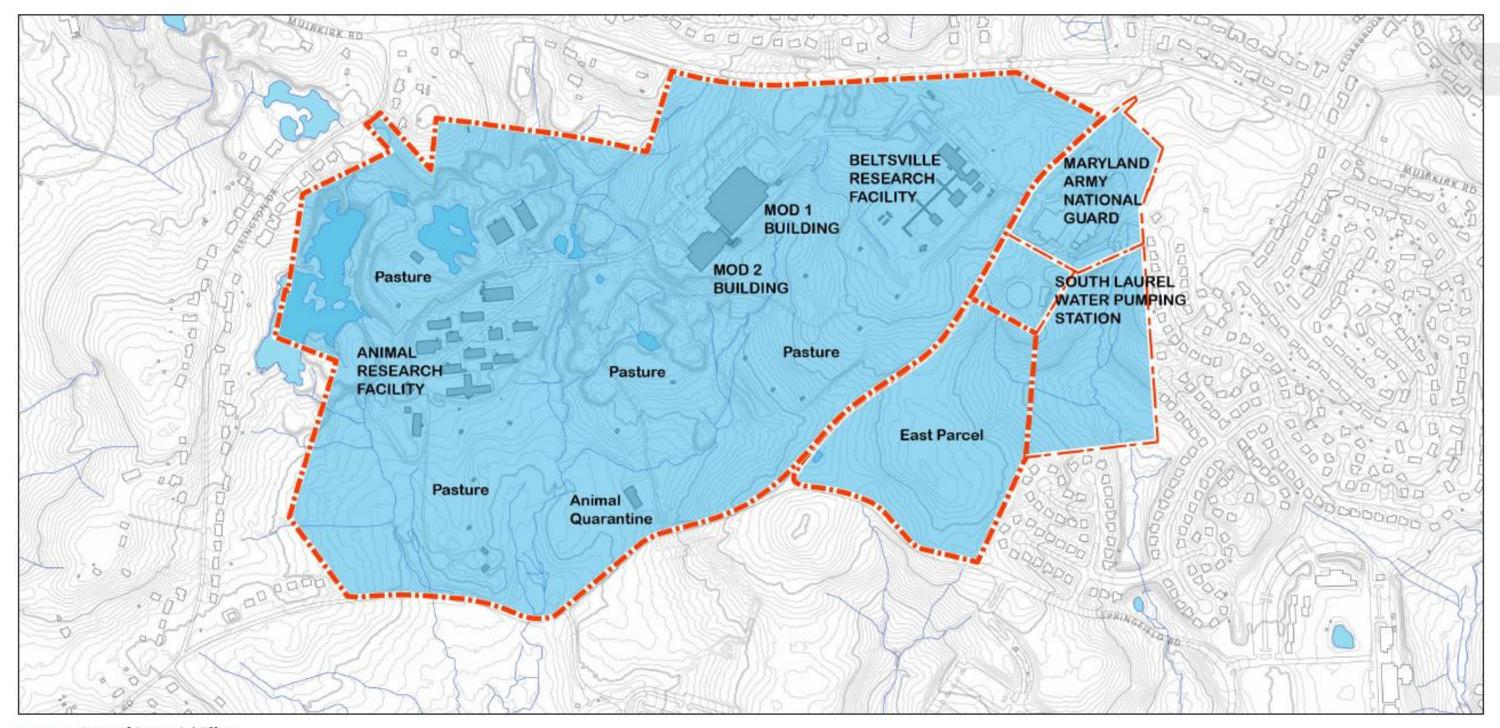
**Indirect Effects** 

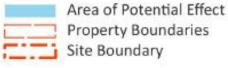
View Sheds

**Cumulative Effects** 

# **Area of Potential Effect (APE)**

#### **Draft Map of the Area of Potential Effect**

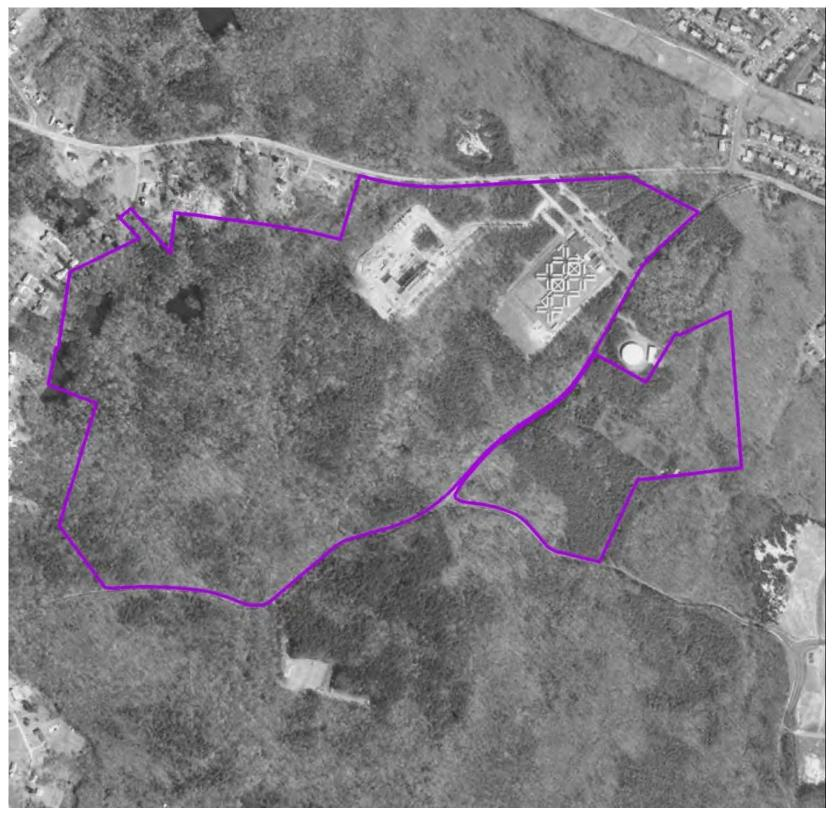






### **Previous NHPA/Section 106 Consultation**

#### **Previous Section 106 consultation results**



1984 aerial

### 1966 Site Development Plan

Predated Section 106

### 1981 Master Plan Update

- Phase I Archeological Survey identified one site; Phase II evaluation determined it not eligible
- No eligible above-ground resources

#### 1995 Module II

 Environmental Assessment: no historic or archeological resources

# **Muirkirk Road Campus History**



1938 aerial

#### Muirkirk Ironworks

#### Agriculture

- 19th Century
- Beltsville Agricultural Research Center (BARC)

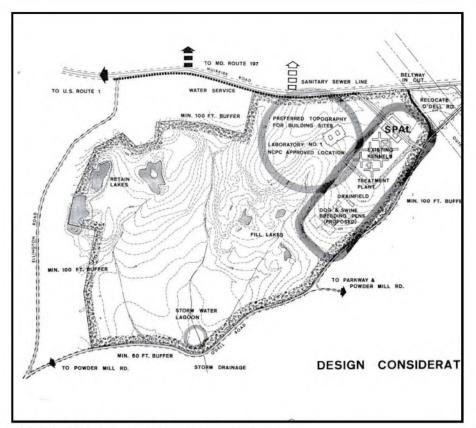
#### US Food and Drug Administration

- 1963: Special Pharmacological Animal Laboratory
   AKA Beltsville Research Facility (BRF)
- 1983-1991: Module I
- 1994-1998: Module II/Animal Research Facility
- 1998-2002: BRF kennels removed

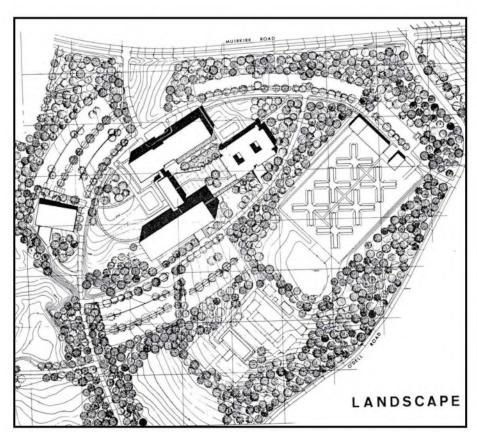
#### East Parcel

- 1979: Acquisition of East Parcel
- ca. 1981: South Laurel Water Pumping Station
- ca. 1993: Maryland Army National Guard

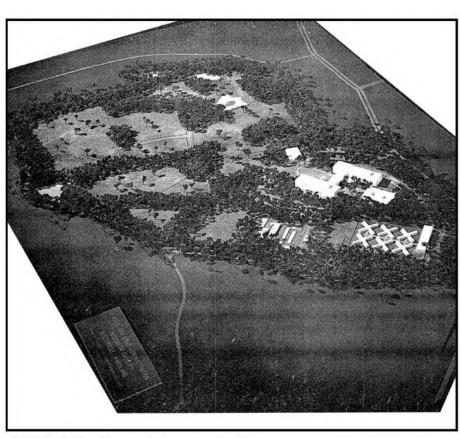
# **Previous Planning at Muirkirk Road Campus**



1966 Site Development Plan Design concept



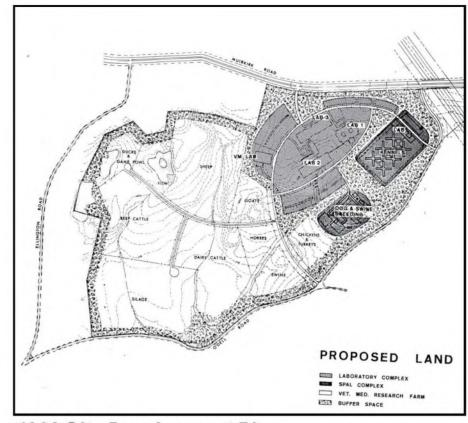
1966 Site Development Plan Landscape concept




1966 Site Development Plan Model and site planning



1966 Site Development Plan Architectural concept

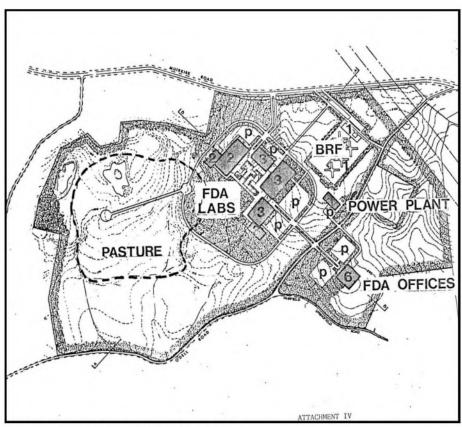


1966 Site Development Plan Landscape concept

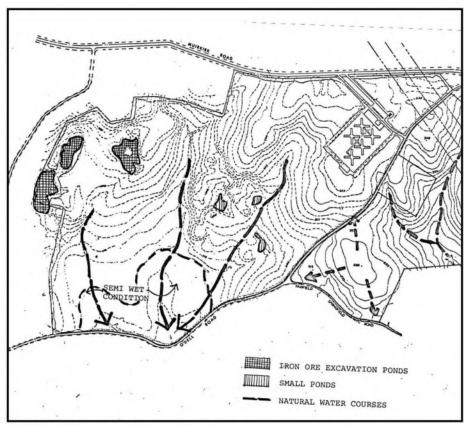


1966 Site Development Plan Architectural concept

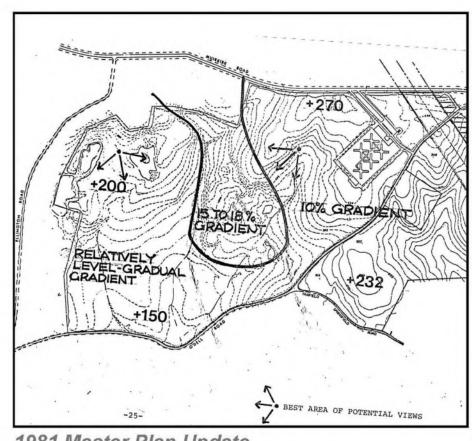
# Previous Planning at Muirkirk Road Campus



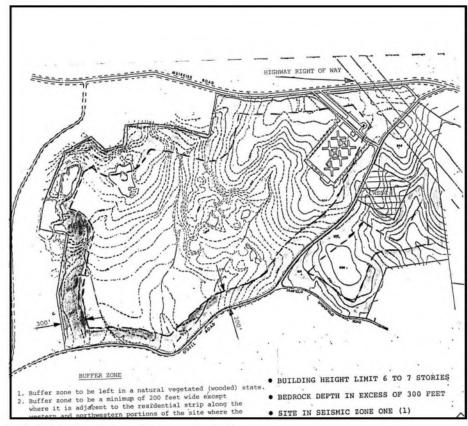
1981 Master Plan Update Site development



1981 Master Plan Update Natural features



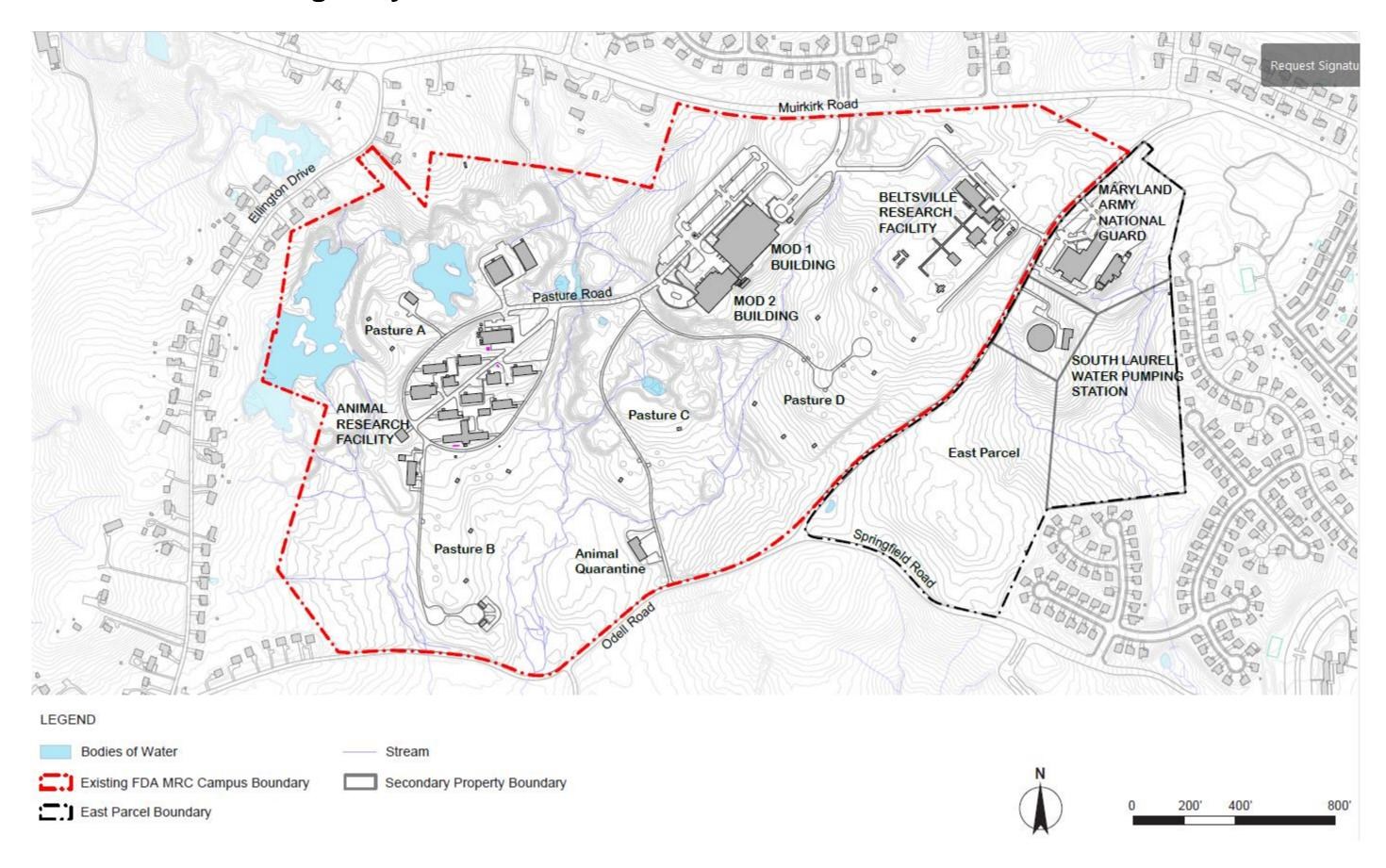
1981 Master Plan Update Best area of potential views



1981 Master Plan Update Buffer zone

# Resources in the APE

#### **Determination of Eligibility Site Plan**



### **Historic Resources in the APE**

#### **Determination of Eligibility Findings**

#### **Criterion A (History)**

- Evaluated Contexts: Agriculture, Industry, African American Heritage, Federal Presence
- Determined Not Eligible

### **Criterion B (Significant persons)**

- No significant individuals
- Determined Not Eligible

### Criterion C (Design)

- Lacks integrity
- Not exceptionally significant
- Determined Not Eligible

### Maryland Historical Trust Concurrence: March 4, 2021

# **Resources in the APE**











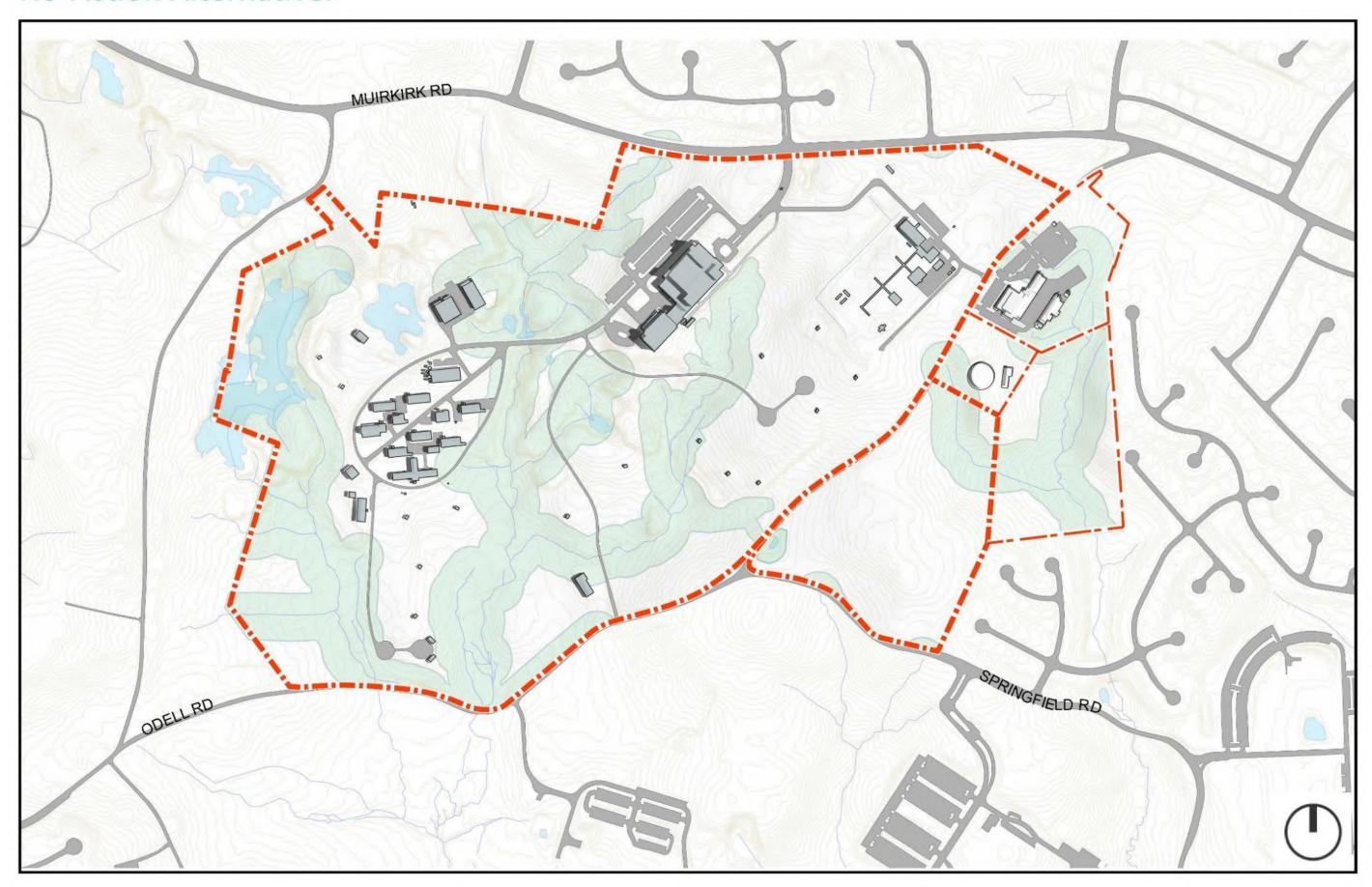








#### **No-Action Alternative:**

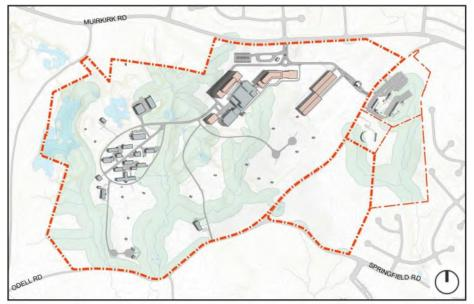


NO ACTION ALTERNATIVE
Aerial View Looking North

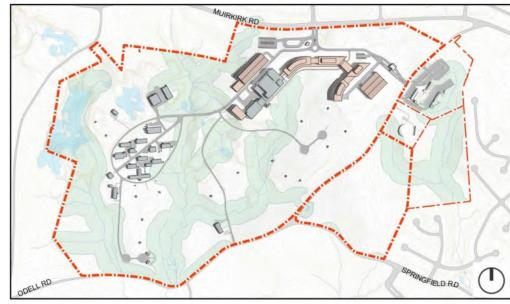




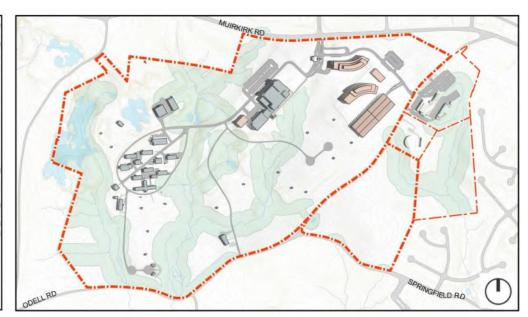
Alternative A: Compact Campus; Integrating old and new



Alternative B: Dual Campus; Distributing development between two sites



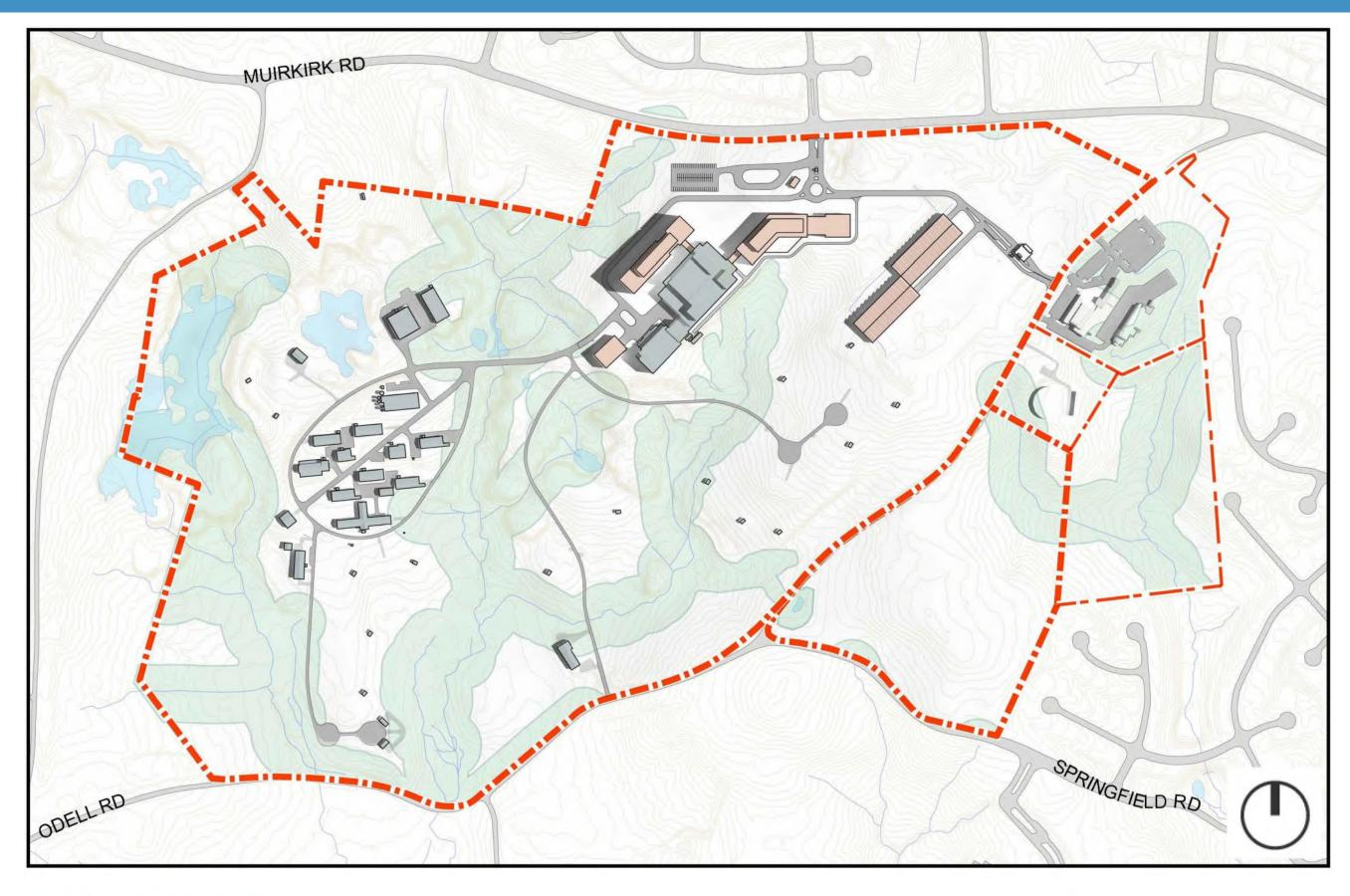
Alternative C: Northeast Campus; Re-imagining BRF



- Concentrates new office development at Mod 1 and 2
- Locates all new parking at BRF in two garages
- Is most disruptive during construction
- Adds the least impervious surfaces
- Requires more new roadways than B but less than C

- Splits new office development between Mod 1 and 2 and BRF
- Locates one new parking garage at Mod 1 and 2 and one at BRF
- Causes moderate disruption during construction
- Adds more impervious surfaces than A but less than C
- Requires least new roadways

- Concentrates new office development at BRF
- Locates all new parking at BRF in one garage
- Is least disruptive during construction
- Adds most impervious surfaces
- Requires most new roadways



Alternative A:
Compact Campus; Integrating old and new

Alternative A: Compact Campus; Integrating old and new

Concept Diagram

Natural landscape amenity space

Central campus landscape space



MRC Boundary

Other FDA-Owned Parcels

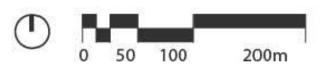
Existing Buildings

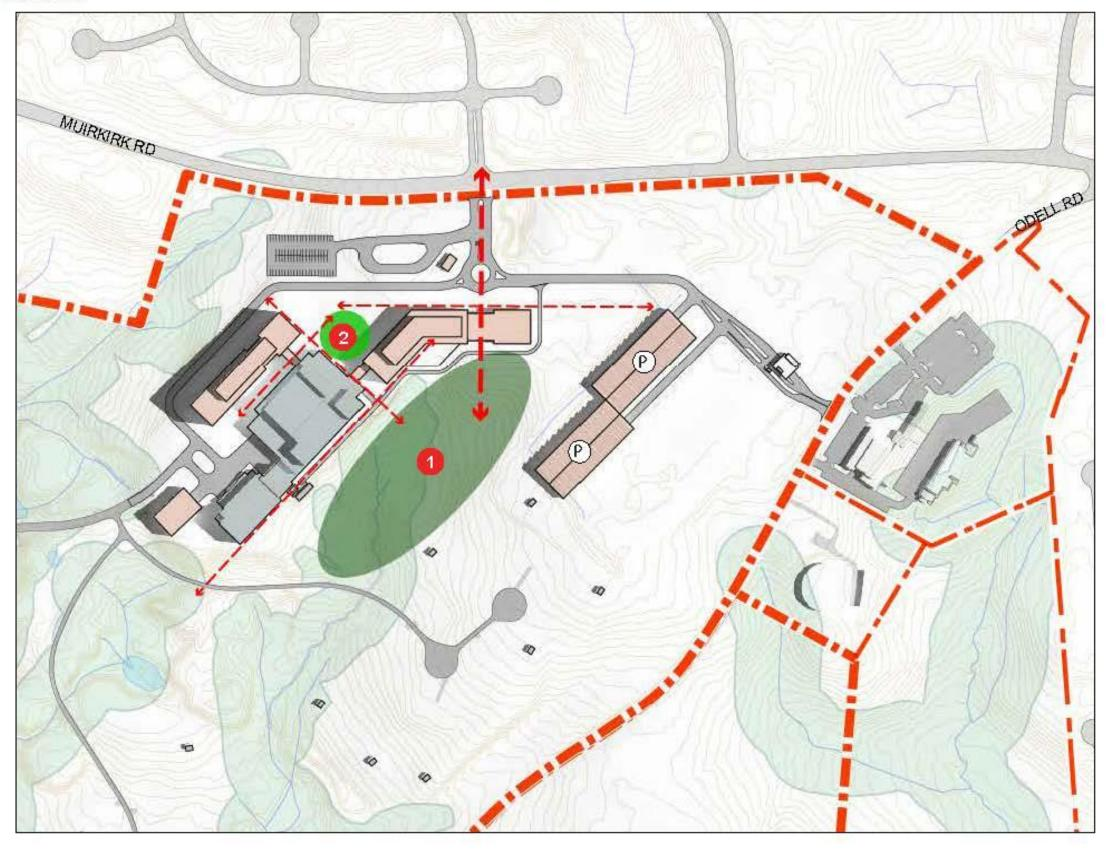
New Buildings

) Parking Structure

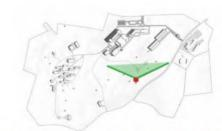
<---> Axial Relationship

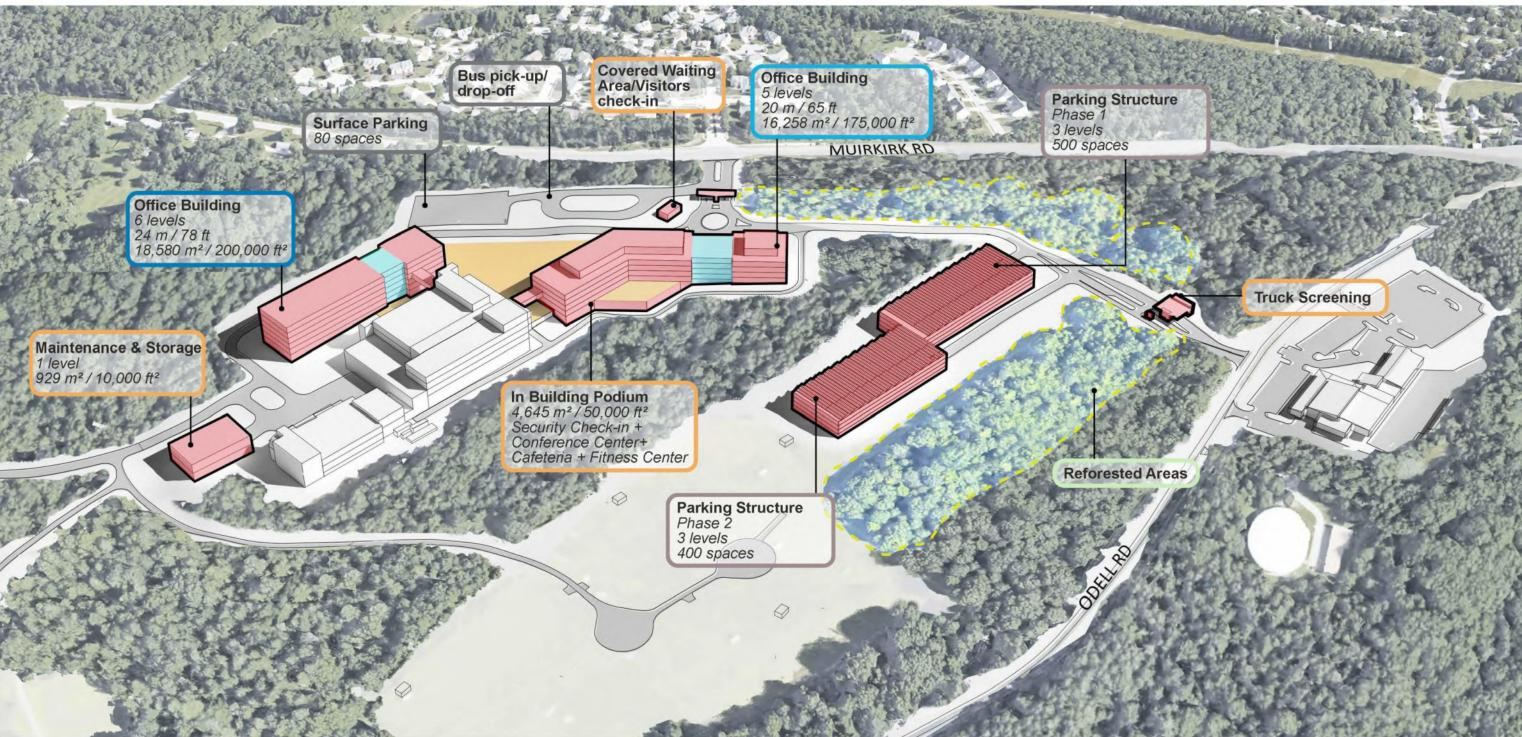
Stream Valley Buffer





Alternative A: Compact Campus; Integrating old and new Aerial View Looking North







Alternative A: Compact Campus; Integrating old and new

Illustrative Plan - Overall Land Use

- New Office Building
- New Parking Garage
- Maintenance & Storage
- 4 Truck Screening
- **5** Covered Waiting Area/Visitors Check-in
- 6 Bus pick-up/drop-off
- Surface Parking

#### **SUSTAINABILITY FEATURES**

- 1 Bio-Swale Adj. Roads & Parking Areas
- 2 Green Roof
- 3 Solar Panels
- Green Wall Adj. Parking Garage
- Micro-Bio Retention
- 6 Potential Underground S.W. Storage

#### **LEGEND**



**MRC Boundary** 



Other FDA-Owned Parcels



**Existing Buildings** 



**Parking Structure** 



Stream Valley Buffer



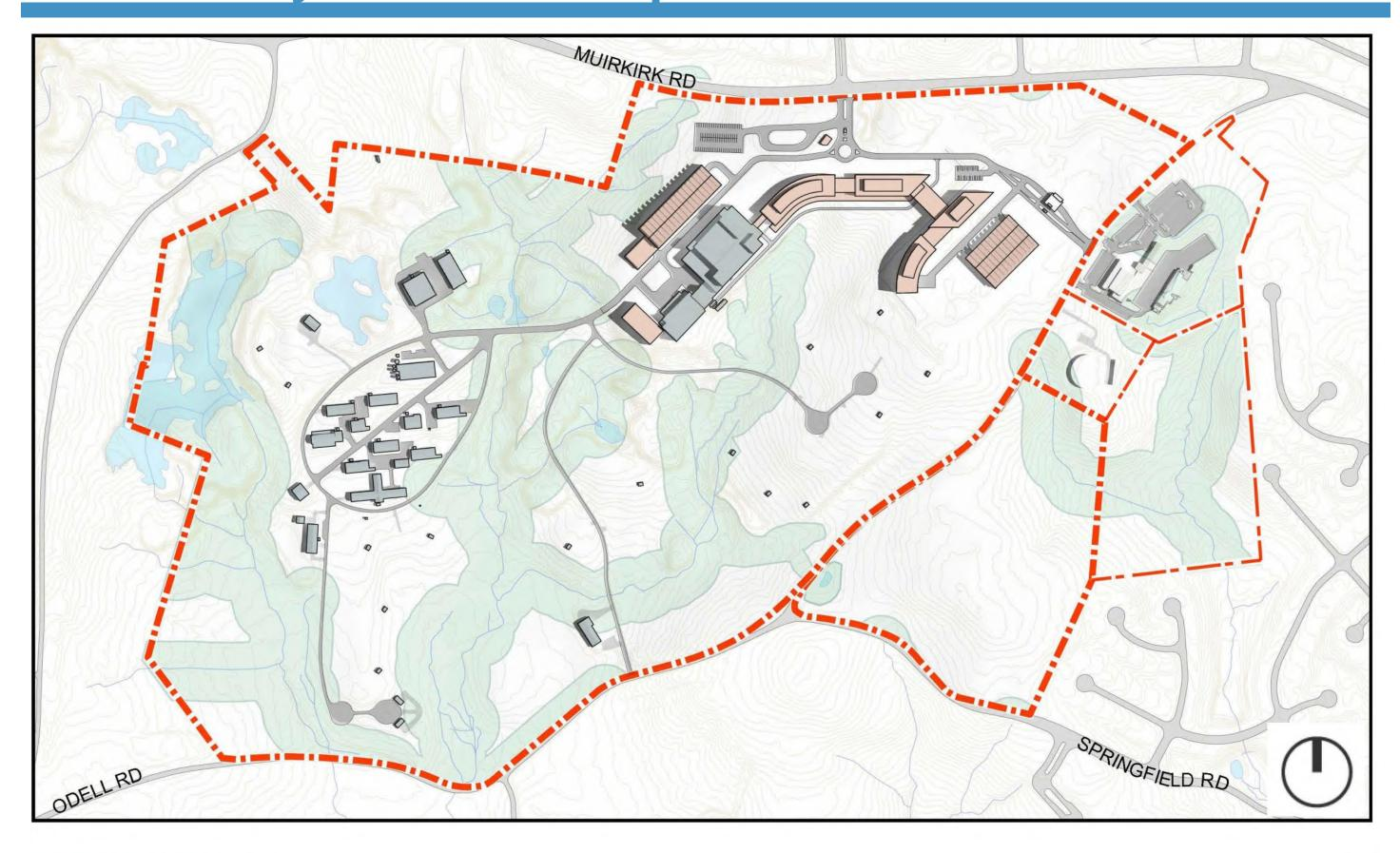




Alternative A: Compact Campus; Integrating old and new View from Muirkirk Road Looking Southeast







Alternative B: Dual Campus; Distributing development between two sites

Alternative B: Dual Campus; Distributing development between two sites

Concept Diagram

Natural landscape amenity space

2 Distributed campus landscape space

#### LEGEND

MRC Boundary

Other FDA-Owned Parcels


Existing Buildings

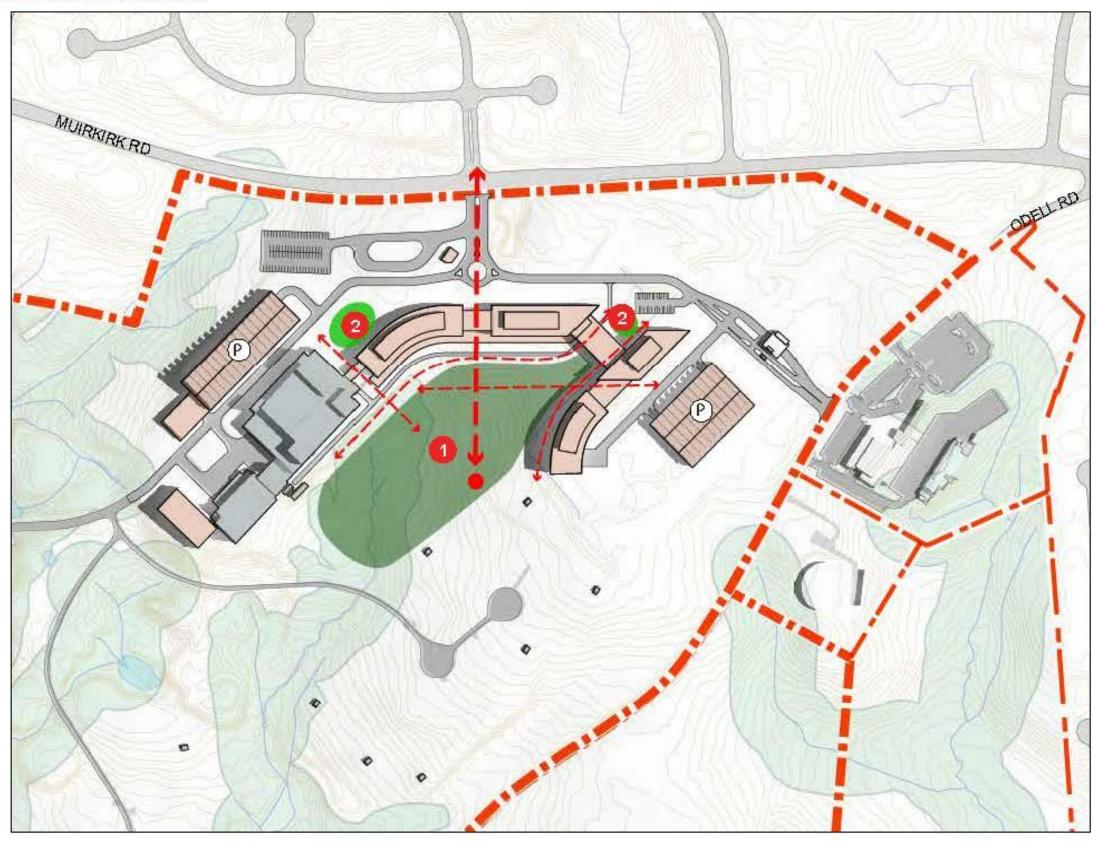
New Buildings

P Parking Structure

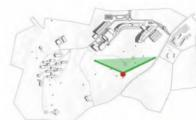
4---> Axial Relationship

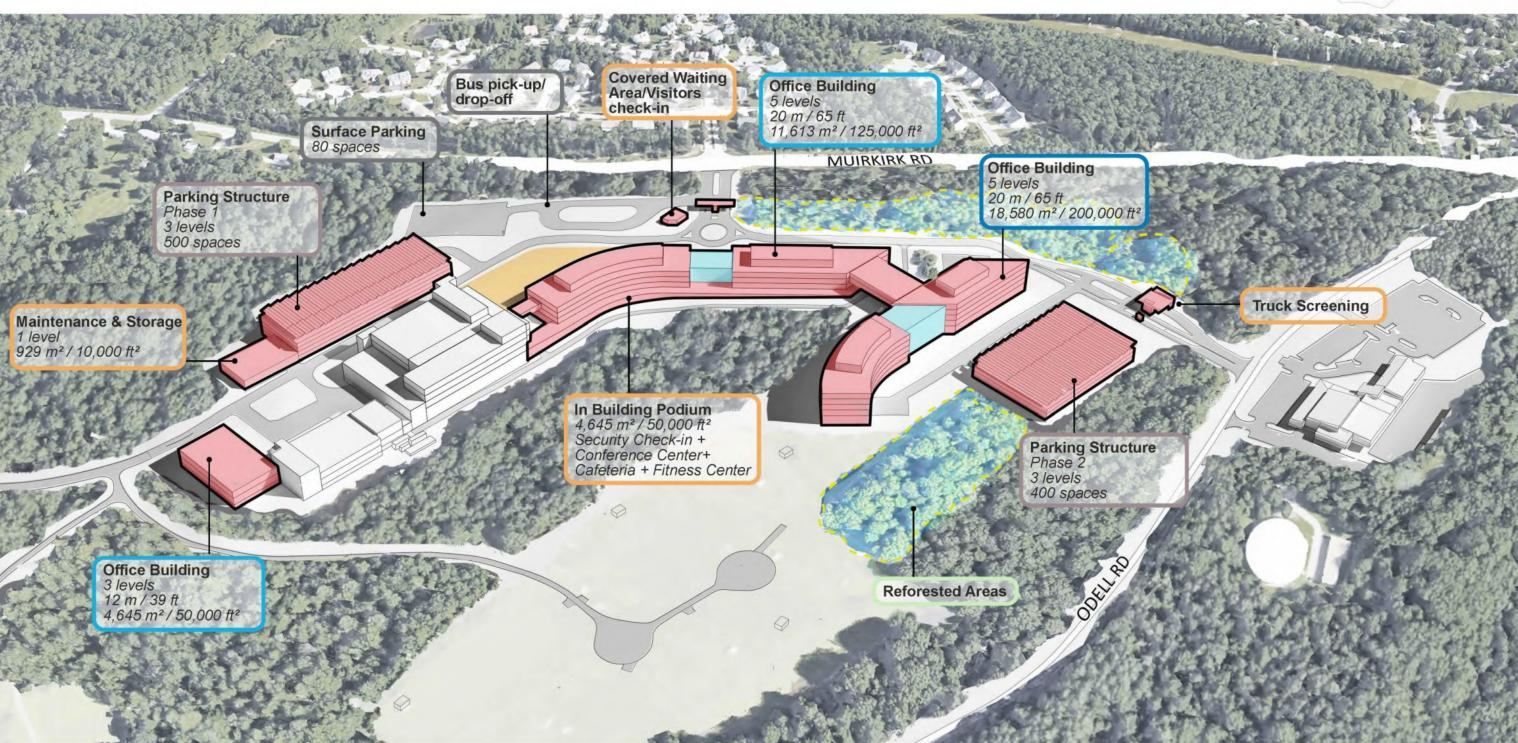
Stream Valley Buffer





Alternative B: Dual Campus; Distributing development between two sites Aerial View Looking North







Alternative B: Dual Campus; Distributing development between two sites

Illustrative Plan - Overall Land Use

- New Office Building
- New Parking Garage
- Maintenance & Storage
- 4 Truck Screening
- 6 Covered Waiting Area/Visitors Check-in
- 6 Bus pick-up/drop-off
- Surface Parking

#### **SUSTAINABILITY FEATURES**

- Bio-Swale Adj. Roads & Parking Areas
- 2 Green Roof
- 3 Solar Panels
- 4 Green Wall Adj. Parking Garage
- Micro-Bio Retention
- 6 Potential Underground S.W. Storage

#### **LEGEND**



**MRC Boundary** 



Other FDA-Owned Parcels



**Existing Buildings** 




**Parking Structure** 



Stream Valley Buffer



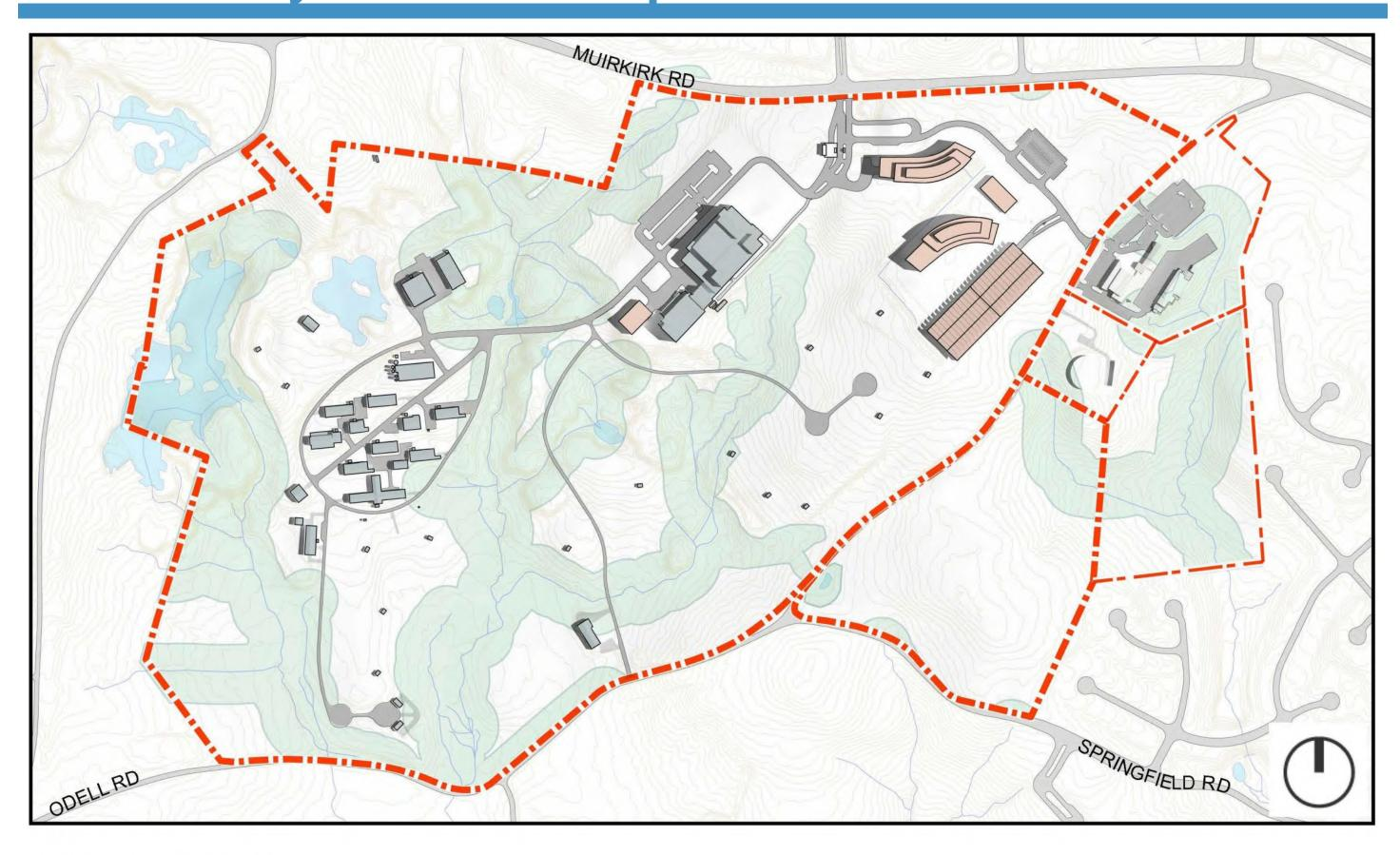




Alternative B: Dual Campus; Distributing development between two sites View from Muikirk Road Looking Southeast







Alternative C: Northeast Campus; Re-imagining BRF

Alternative C: Northeast Campus; Reimaging BRF

Concept Diagram

Natural landscape amenity space

Distributed campus landscape space

#### LEGEND

MRC Boundary

Other FDA-Owned Parcels



**Existing Buildings** 



**New Buildings** 



**Parking Structure** 




**Axial Relationship** 



Stream Valley Buffer

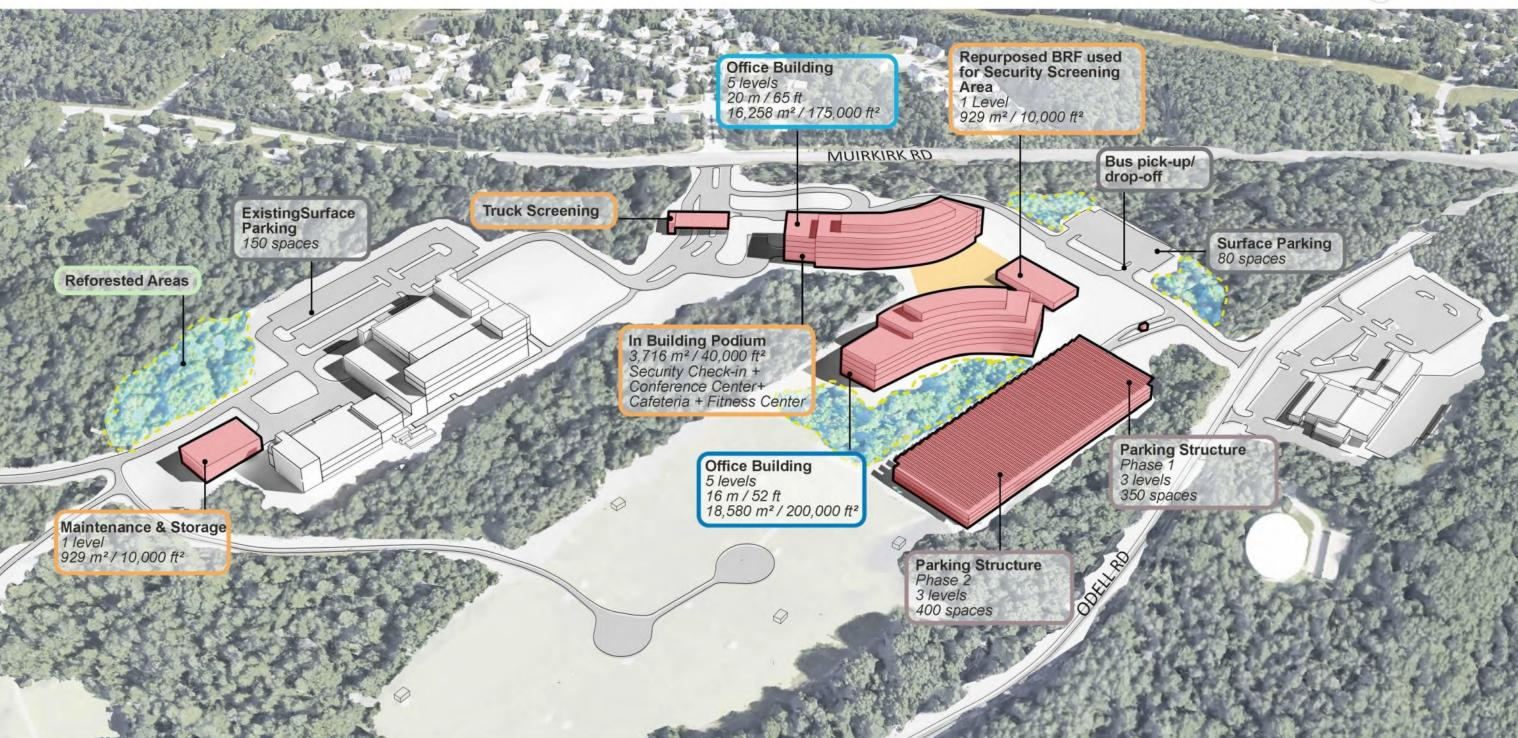






Alternative C: Northeast Campus; Reimaging BRF Aerial View Looking North







Alternative C: Northeast Campus; Re-imagining BRF

Illustrative Plan - Overall Land Use

- New Office Building
- 2 New Parking Garage
- Maintenance & Storage
- Truck Screening
- 6 Covered Waiting Area/Visitors Check-in
- 6 Bus pick-up/drop-off
- Surface Parking

#### **SUSTAINABILITY FEATURES**

- Bio-Swale Adj. Roads & Parking Areas
- 2 Green Roof
- 3 Solar Panels
- Green Wall Adj. Parking Garage
- Micro-Bio Retention
- 6 Potential Underground S.W. Storage

#### **LEGEND**



**MRC Boundary** 



Other FDA-Owned Parcels



**Existing Buildings** 



Parking Structure



Stream Valley Buffer







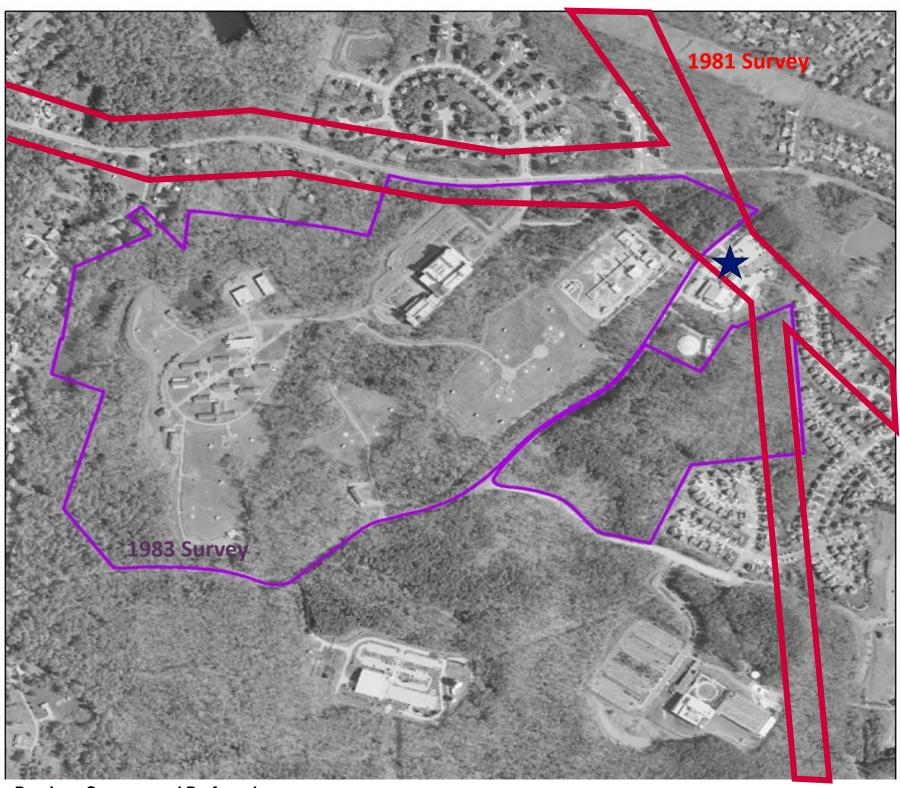
Alternative C: Northeast Campus; Reimaging BRF View from Muirkirk Road Looking Southeast





# **ARCHAEOLOGICAL FINDINGS**

#### **Previous Archaeological Surveys**

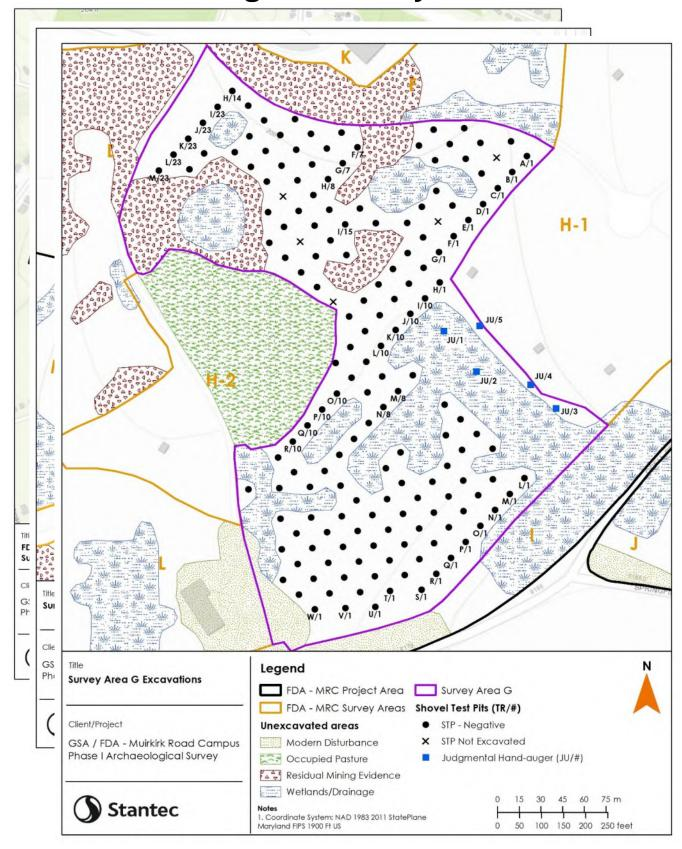


Previous Surveys and Preferred Alternative

- 1981 McCarthy and Thomas
  - East of Odell Rd, MdNG Facility
    - 18PR377
  - South and West of BRF
  - North of Odell Rd, Quarantine Facility
- Curry 1983
  - ICC Alternative
  - "Windshield" Survey

# **ARCHAEOLOGICAL FINDINGS**

#### 2020 Archaeological Survey

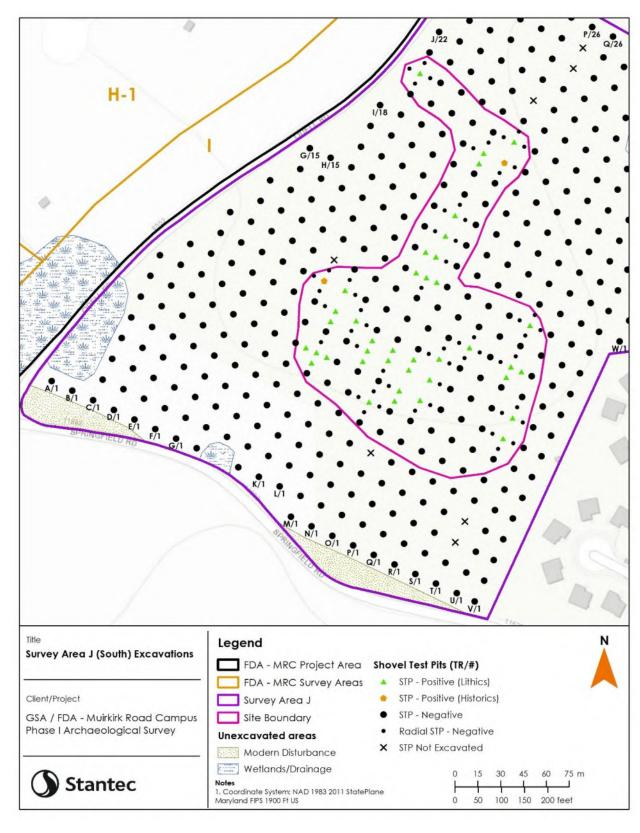


2020 Survey Areas

- Total APE 233.2-ac
  - 194.7-ac main campus
  - 38.5-ac east parcel
- Shovel Test Pits (STPs) and Pedestrian Survey
  - 14 Survey areas
  - 1,738 STPs
  - 43 hand auger tests

# **ARCHAEOLOGICAL FINDINGS**

#### **Results of Archaeological Survey**




Site 18PR1198

- No artifacts in main campus area
- Mining Pits Throughout
- No evidence of Moore and Snowden Residences from 19<sup>th</sup> century maps
- Site 18PR1198 in East Parcel

### Site 18PR1198

#### **Results of Archaeological Survey**



18PR1198 Stone Tools

- 5.8 acres on knoll east of Odell Rd
- 41 positive STPs
- Lithic Scatter
  - Late stage production flakes
  - Ground stone tool
  - Late stage bifacial tools
- Diagnostic artifacts
  - Middle Archaic (6,200-5,000 BP)
  - Late Archaic (4,500-3,500 PB)
  - Early Woodland (3,100-2,500 BP)
- No evidence of features
- Site may be unplowed or minimally plowed, but logged

# **Next Steps**

### **Environmental Impact Statement (EIS)**

#### **Draft EIS**

 December 2020 – end of March 2021

#### **Public Review Draft EIS**

- June 4-July 19, 2021
- Public Hearing Week of June 23, 2021

#### Final EIS/Record of Decision

Mid to late 2022 (tentative)

#### NHPA/Section 106

### **Consulting Parties Meetings**

- March-April 2021
  - Introduction
  - Alternatives
  - Effects
  - Draft Agreement Documents

### **Draft Agreement Documents**

June 2021 (EIS Appendix)

### Sign Agreement Document

Mid to late 2022 (tentative)

# **Questions and Answers**



Beltsville Research Facility, Rendering from Architectural Forum, 1963.