

FINAL

Phase I Environmental Site Assessment Report

Chet Holifield Federal Building and Support Facilities

24000 Avila Road, Laguna Niguel, California 92677 and 23731 Avila Road, Laguna Niguel, California 92677

Contract No. 47QRAA18D0074 Order No. 47PK0119F009

Prepared For:

United States General Services Administration

Office of Real Property Utilization and Disposal (9PZ) 50 United Nations Plaza – 4th Floor North San Francisco, California 94102

Prepared By:

Potomac-Hudson Engineering, Inc.

3990 Old Town Avenue, Suite C300 San Diego, California 92110

December 24, 2019

Date of Site Visit: October 2, 2019

FINAL FINAL

Christopher Rua, CHMM

Christophe &

Technical Reviewer/Environmental Professional

Paul DIPaolo

Project Manager

Paul DiPaolo



TABLE OF CONTENTS

EXECUT	IVE SUMMARY	ES-1
СНАРТІ	ER 1 INTRODUCTION	1-1
1.1	Limitations/Reliance	1-1
1.2	Purpose	1-2
CHAPTI	ER 2 SITE LOCATION AND DESCRIPTION	2-1
2.1	Topography	2-1
2.2	Surface Water/Wetlands	2-1
2.3	Area Geology and Soils	2-2
2.4	Area Hydrology And Hydrogeology	2-2
CHAPTI	ER 3 SITE OWNERSHIP AND USE	3-1
3.1	Site Ownership	3-1
3.2	Site Use – Historical	3-1
	3.2.1 Historical Aerial Photographs	3-1
	3.2.2 Historical Topographic Maps	3-2
	3.2.3 Historical Fire Insurance Maps	3-2
	3.2.4 Historical City Directories	
	3.2.5 Historical Building Permits	
	3.2.6 Property Tax Map	
3.3	Site Use – Current	
СНАРТЕ	ER 4 SITE INSPECTION	4-1
4.1	Site Buildings And Grounds	4-1
4.2	Utility Areas, Heating, Ventilating And Air Conditioning System	
4.3	Drywells/Storm Drains	4-1
4.4	SURFACE WATER, PITS/PONDS/LAGOONS	4-1
4.5	Surface Staining	
4.6	Stressed Vegetation	
4.7	Storage Tanks	
4.8	Site Records.	
4.9	Wastewater	
4.10	Electrical Transformers And Equipment	
4.11	Pesticide And Herbicide Use	
4.12	Indoor Air	
1,12	4.12.1 Mold	
	4.12.2 Radon Gas	
4.13	Radioactive Materials	
4.14	Asbestos	
4.15	Lead-Based Paint.	
СНАРТІ	ER 5 REGULATORY REVIEW	5_5
5.1	Records Review	
J.1	5.1.1 Site	
	5.1.2 Surrounding Areas	
5.2	Local/Other Records	



CHAPTER 6 A	DJACENT AND NEIGHBORING PROPERTIES	6-1
	hboring Properties – Current	
6.2 Neig	hboring Properties – Historical	6-1
CHAPTER 7 H	AZARDOUS MATERIALS AND WASTE MANAGEMENT	7-1
	ardous Materials	
7.2 Haza	ardous And Non-Hazardous Waste Management	7-1
	SER PROVIDED ENVIRONMENTAL INFORMATION AND	
	WS	
	view With Owner Or Representative	
	view With Past Occupantsview With Adjacent Property Owners	
8.4 User	Provided Information	8-1
	EVIATIONS	
	CONCLUSIONS AND RECOMMENDATIONS	
	clusions	
	ommendations	
10.3 Limi	tations	10-3
CHAPTER 11 I	REFERENCES	11-1
	LIST OF TABLES	
Table 2-1.	Summary of Chet Holifield Federal Building Site	2-1
Table 5-1.	Environmental EDR Report Summary	5-5
	LIST OF FIGURES	
Figure 1	Site Location Map	
	APPENDICES	
Appendix A	Phase I ESA Site Photographs	
Appendix B	Environmental Data Resources, Inc. Report with GeoCheck	
Appendix C	Aerial Photographs	
Appendix D	Historical Topographic Maps	
Appendix E	Certified Sanborn Map Report	
Appendix F	Historical City Directories	
Appendix G	Historical Chain of Title and Environmental Lien Report	
Appendix H	Additional Information Reviewed	
Appendix I	Environmental Professional Resumes	

TABLE OF CONTENTS II





ACRONYM LIST

Acronym	Definition
ACM	Asbestos-containing materials
AST	Aboveground storage tank
ASTM	American Society for Testing and Materials International
AUL	Activity Use Limitation
BER	Business Environmental Risk
CERCLA	Comprehensive Environmental Response, Compensation, and Liability Act of 1980
CFR	Code of Federal Regulations
CORTESE	State Water Resources Control Board, Integrated Waste Board, and Department of Toxic Substances Control Sites
CREC	Controlled Recognized Environmental Condition
DTSC	Department of Toxic Substances Control
DWR	California Department of Water Resources
EDR	Environmental Data Resources, Inc.
ENVIROSTOR	California Department of Toxic Substances Control Site Mitigation and Brownfields Reuse Program
ESA	Environmental Site Assessment
FLB	Fluorescent Light Ballast
FEMA	Federal Emergency Management Agency
FOIA	Freedom of Information Act
GSA	U.S. General Services Administration
HIST UST	Historical underground storage tank
HREC	Historical Recognized Environmental Condition
HVAC	Heating, ventilating, and air conditioning system
LBP	Lead-based paint
LLP	Landowner Liability Protection
LUST	leaking underground storage tank
msl	mean sea level
NRCS	National Resources Conservation Service
NWI	National Wetland Inventory
PCB	Polychlorinated biphenyl
pCi/L	picoCuries per liter

ACRONYMS



Acronym	Definition
PHE	Potomac-Hudson Engineering, Inc.
ppm	parts per million
RCRA-SQG	Resource Conservation and Recovery Act – Small Quantity Generator REC
REC	Recognized Environmental Conditions
Site	Chet Holifield Federal Building, 24000 and 23731 Avila Road, Laguna Niguel, Orange County, California 92677
SWEEPS UST	Statewide Environmental Evaluation and Planning System Underground Storage Tank
USDA	United States Department of Agriculture
USEPA	United States Environmental Protection Agency
USFWS	United States Fish and Wildlife Service
USGS	United States Geological Survey
UST	Underground storage tank
SWRCB	State Water Resources Control Board
WSS	Web Soil Survey

ACRONYMS





EXECUTIVE SUMMARY

Chet Holifield Federal Building and Support Facilities 24000 Avila Road and 23731 Avila Road, Laguna Niguel, California 92677

Potomac-Hudson Engineering, Inc. (PHE) completed a Phase I Environmental Site Assessment (ESA) of the Chet Holifield Federal Building located at 24000 Avila Road, Laguna Niguel, Orange County, California, as well as the central utility plant for the building across the street at 23731 Avila Road (Site), for the benefit of the United States (U.S.) General Services Administration (GSA). The project scope-of-work was designed and executed to assess the potential for recognized environmental conditions (REC) associated with the Site, including historical RECs and controlled RECs (HRECs and CRECs, respectively).

The environmental assessment was conducted based on the methods and procedures described in the ASTM International (ASTM) Standard Practice for Environmental Site Assessments: Phase I Environmental Site Assessment Process (E 1527-13) modified to meet GSA-specific standards.

The Site consists of the Main Property and Central Utility Plant (CUP) property. The Main Property is 86.5 acres and includes the Chet Holifield Federal Building and surrounding parking lots, basketball courts, roads/driveways, landscaped areas, as well as other supporting facilities such as guard stations, a reservoir for fire suppression, and service building. The CUP property is 5.5 acres located north of Avila Road and includes chillers, boilers, cooling tower, and other utility infrastructure.

The Phase I ESA identified the following findings at the Site:

- PHE considers the presence of the existing underground storage tank (UST) onsite to be a REC. The presence of a UST onsite creates the potential for past or spills or leaks to impact onsite soil and/or groundwater.
- PHE considers the historical use of the site for agricultural purposes to be a REC. The Site was formerly used for agricultural purposes from at least 1930s until the 1960s. The long-time use of the site for agricultural purposes indicates the possibility for pesticides to have been applied at the site historically. The potential for shallow soil contamination resulting from historical pesticide application exists at the Site. However, due to the site's subsequent development, most of the original topsoil associated with the agricultural usage is assumed to have been stripped away and removed, while any remaining soil is located largely beneath impervious cover. However, the absence of soil contamination can only be conclusively determined through sampling.
- PHE considers the use of the several nearby dry-cleaning facilities with reported use(s) of perchloroethylene (PCE) with potential unreported releases to be a REC. Although groundwater flow direction is assumed to be towards the southwest or south-southwest, this has not been confirmed. A release of PCE from this facility could impact groundwater and migrate towards the Site. In addition, PCE is a volatile organic compound, creating the potential for vapor intrusion at the Site as well. Vapors from groundwater contamination have the potential to migrate into the occupied space of the building, creating a health and safety concern. It should also be noted that preferential pathways for vapor migration may not coincide directly with the flow of groundwater, and therefore vapor migration to the site could occur even from properties which may be hydraulically up-gradient.
- PHE considers the exterior areas of grass and soil immediately adjacent to the building to be a REC. The presence of lead-based paint (LBP) debris (paint chips, etc.) observed on the ground surface in these areas creates the potential for lead to leach into soil, resulting in contamination.



- PHE considers the six previously removed, closed, and remediated petroleum USTs to be HRECs. Six USTs containing petroleum products were formerly located onsite but have been removed. Leaks/releases associated with several of the tanks were observed during removal, but remedial actions have occurred, and all tanks have received formal closure approval from the State of California.
- PHE considers the location of portions of the Site within a flood zone to be a business environmental risk (BER).
- PHE considers the age of infrastructure and utilities the be a **BER**.
- PHE considers the presence of asbestos-containing materials and lead-based paint throughout the interior of the building to be **BERs**.
- PHE considers the reported presence of radon formerly detected at the site to be a **BER**.





CHAPTER 1 INTRODUCTION

Potomac-Hudson Engineering, Inc. (PHE) was retained by the United States (U.S.) General Services Administration (GSA) to perform a Phase I Environmental Site Assessment (ESA) the Chet Holifield Federal Building and support facilities, located at 24000 Avila Road and 23731 Avila Road, Laguna Niguel, Orange County, California (Site) (Figure 1 and 2). This Phase I ESA serves as an update to a Phase I conducted in September 2018 by Tetra Tech, Inc. for a 27.15-acre parcel on the southern end of the Site. PHE was authorized to conduct this Phase I ESA under GSA Contract Number 47QRAA18D0074 and Order No. 47PK0119F0009. Mr. Paul DiPaolo, a PHE Environmental Scientist, performed the site visit on October 2, 2019. Access to the Site was granted by Ms. Sherry Hutchinson of the Public Buildings Service/Laguna Niguel Field Office, who served as GSA's Site representative. Mr. DiPaolo was accompanied by Mr. Osmahn Kadri, GSA Project Manager during the Site inspection. PHE understands that GSA performed these environmental activities to evaluate real or potential environmental conditions at the Site.

The purpose of the assessment was to identify potential environmental concerns related to current and historical activities conducted on or near the Site and to qualify for a Landowner Liability Protection (LLP) under the Comprehensive Environmental Response, Compensation, and Liability Act (CERCLA). During the site inspection, environmental conditions of the Site and neighboring properties were noted. Additional information used to evaluate the Site was obtained from historical and regulatory agency sources. The environmental site assessment (ESA) was conducted based on the methods and procedures described in the ASTM International (ASTM) Standard Practice for Environmental Site Assessments: Phase I Environmental Site Assessment Process (E 1527-13). Information regarding the site inspection is presented below:

Date of site inspection: October 2, 2019.

Name of PHE staff that performed site inspection: Mr. Paul DiPaolo

Name(s) of Site representatives providing information during site inspection: Ms. Sherry Hutchinson with the Public Buildings Service/Laguna Niguel Field Office. Ms. Hutchinson provided access to the Site and information about the Site.

The Site consists of the Main Property and Central Utility Plant (CUP) property. The Main Property is 86.5 acres and includes the Chet Holifield Federal Building and surrounding parking lots, basketball courts, roads/driveways, landscaped areas, as well as other supporting facilities such as guard stations, a reservoir for fire suppression, and service building. The CUP property is 5.5 acres located north of Avila Road and includes chillers, boilers, cooling tower, and other utility infrastructure.

1.1 LIMITATIONS/RELIANCE

This report was compiled based partially on information supplied to PHE from outside sources and other information in the public domain. The conclusions and opinions herein are based on the information PHE obtained in compiling the report. PHE makes no warranty as to the accuracy of statements made by others that may be contained in the report, nor are any other warranties or guarantees, expressed or implied, included or intended by the report, except that it has been prepared in accordance with the current generally accepted practices and standards consistent with the level of care and skill exercised under similar circumstances by other professional consultants or firms performing the same or similar services.

Because the facts forming the basis for the report are subject to professional interpretation, differing conclusions could be reached. PHE does not assume responsibility for the discovery and elimination of hazards that could possibly cause accidents, injuries, or damage. Compliance with submitted recommendations or suggestions does not ensure elimination of hazards or the fulfillment of client's



obligations under local, state, or federal laws or any modifications or changes to such laws. None of the work performed hereunder shall constitute or be represented as a legal opinion of any kind or nature but shall be a representation of findings of fact from records examined.

Estimates and professional opinions of potential environmental risks are based upon information derived from the site reconnaissance and from other activities described herein. GSA is herewith advised that the conditions observed by PHE are subject to change. Indicators of the presence of hazardous substances and petroleum products that were not indicated or observable at the time of the most recent site reconnaissance may subsequently become present or observable.

PHE has generally used the standard of care recommended by Standard E 1527-13 developed by ASTM and modified to meet client-specific standards. Because these standards of care only set forth minimum requirements, any additional services and service enhancements that GSA has authorized are contained in the scope of services.

Representatives for GSA are the only parties that have been involved in shaping the scope of services needed to satisfactorily manage risks from GSA's point of view; therefore, GSA is the only intended beneficiary of this report. Reliance on this report by parties other than GSA may result in reliance on assumptions whose extent and nature could distort the meaning and impact of the estimates given in this report. As such, no party, except GSA, should rely upon estimates for the potential of hazardous materials to exist at the Site. With the consent of GSA, PHE is available to work with other parties in developing probability estimates, given other parties unique risk management concerns. The guidelines used to define hazardous substances and petroleum products were obtained from the ASTM Standard of Practice E 1527-13. For the purposes of this report, the vicinity of the Site is defined as properties located within an approximately one-fourth mile-radius of the Site.

This ESA does not include a radon survey, lead paint sampling, a comprehensive asbestos survey, or wetland delineation. This ESA report is based on information obtained from a variety of usually reliable sources, which are listed in the report. PHE does not guarantee the authenticity or reliability of the information it has received from outside sources.

This report is not a comprehensive site characterization and should not be construed as such. This report presents opinions that are based on the findings of visually observable on-site and off-site conditions, a review of specific regulatory records and historical sources, and comments made by interviewees. ESAs, by their very nature, are limited. PHE has endeavored to meet the applicable standard of care and in so doing, is advising GSA of the ESA limitations. PHE believes this information is essential to help GSA identify and manage risks. These risks can be reduced but cannot be completely eliminated through additional research. PHE will, upon request, advise GSA of the additional research opportunities available, their impact on risk, and their cost.

1.2 Purpose

The goal of this ESA is to determine the existence of "Recognized Environmental Conditions" (RECs) at the subject property. The following is a description of REC as defined in ASTM E 1527-13:

"Recognized Environmental Condition" is defined as "the presence or likely presence of any hazardous substances or petroleum products in, on, or at a property: (1) due to release to the environment; (2) under conditions indicative of a release to the environment; or (3) under conditions that pose a material threat of a future release to the environment. De minimis conditions are not recognized environmental conditions."



The ASTM E 1527-13 document also discusses two specific subsets of RECs, namely Controlled RECs and Historical RECs. Per ASTM:

"Controlled Recognized Environmental Condition" is defined as "a recognized environmental condition resulting from a past release of hazardous substances or petroleum products that has been addressed to the satisfaction of the applicable regulatory authority (for example, as evidenced by the issuance of a no further action letter or equivalent, or meeting risk-based criteria established by regulatory authority), with hazardous substances or petroleum products allowed to remain in place subject to the implementation of required controls (for example, property use restrictions, activity and use limitations, institutional controls, or engineering controls)."

"Historical Recognized Environmental Condition" is defined as "a past release of any hazardous substances or petroleum products that has occurred in connection with the property and has been addressed to the satisfaction of the applicable regulatory authority or meeting unrestricted use criteria established by a regulatory authority, without subjecting the property to any required controls."



CHAPTER 2 SITE LOCATION AND DESCRIPTION

The Site is located at two addresses in Laguna Niguel, California. The Main Property is located at 24000 Avila Road, Laguna Niguel, Orange County, California and is bounded by Avila Road to the north, Alicia Parkway to the west, and El Lazo to the south and east. The CUP is located at 23731 Avila Road, just north of the larger parcel at the corner of Alicia Parkway and Avila Road. Figure 1 shows the layout of the Site and surrounding areas and Figure 2 shows an aerial photograph of the Site. The Main Property is 86.5-acres and has two Assessor Parcel Numbers (634-031-04 and 634-031-01). The CUP Is 5.5-acres and is identified as Assessor Parcel Number 634-361-01. The owner of the Site is identified as the United States of America. A copy of the parcel report for the Site is included in Appendix H.

The legal description of the Site is: Parcel 634-031-01, 634-031-04, and Parcel 634-361-01, Orange County, Laguna Niguel, California.

Table 2-1 summarizes information obtained regarding the Site. Copies of select Site photographs are included in Appendix A.

Year Built **Building Size Property** Address Lot Size (acre) Developed Description (approx.) (square feet) 24000 Avila Road 1971 1,050,580 86.5 Parking lots, Yes basketball courts, roads/driveways, landscaped areas, and a Goodwill donation drop-off location 23731 Avila Road 1971 unknown 5.5 Chillers, Thermal Yes Energy Storage, Cooling Tower

Table 2-1. Summary of Chet Holifield Federal Building Site

The Site consists of the Main Property and CUP property. The Main Property is 86.5 acres and includes the Chet Holifield Federal Building and surrounding parking lots, basketball courts, roads/driveways, landscaped areas, as well as other supporting facilities such as guard stations, a reservoir for fire suppression, and service building. The CUP property is 5.5 acres located north of Avila Road and includes chillers, boilers, cooling tower, and other utility infrastructure.

2.1 TOPOGRAPHY

According to the United States Geological Survey (USGS) 7.5-minute series, 2012 San Juan Capistrano, California Topographic Quadrangle Map, the Site ranges in elevation from approximately 160 to 240 above mean sea level (msl). Topography generally slopes downward from north to south.

2.2 SURFACE WATER/WETLANDS

The Site was inspected for potential wetlands and water bodies. For purposes of this report, potential wetlands include areas that are saturated with water or covered by shallow water and support hydrophytic vegetation (cattails, fern, bald cypress, etc.). Wetlands do not include constructed drainage ditches and retention ponds that are maintained for the purpose of storm water or wastewater control. A wetlands delineation study was not included in the scope of work for the Phase I ESA.



Potential wetlands were not observed on the Site. PHE reviewed the U.S. Fish and Wildlife Service's (USFWS) Online Wetlands Mapper and National Wetlands Inventory (NWI), which depicted no on-Site wetlands. A Riverine wetland and Freshwater Forested/Shrub Wetland were depicted directly adjacent to the site across Alicia Parkway, along the path of Aliso Creek.

According to the Federal Emergency Management Agency (FEMA) Flood Insurance Rate Maps (FIRM) depicting the Site, Panels No. 06059C 0437J and 06059C 0429J, much of the southern and eastern portions of the Site are located within the 500-year flood zone (Zone X [shaded]). Zone X (shaded) is defined as areas of 0.2% annual chance flood hazard or areas of 1% annual chance flood with average depth less than one foot or with drainage areas of less than one square mile. Much of the central and northern portion of the Site are not within a 100- or 500-year flood zone. The location of a portion of the Site within a flood zone is considered to be a business environmental risk (BER).

A permanent body of water or other standing water was not observed on the Site. The closest major water feature is Aliso Creek located directly adjacent to the site across Alicia Parkway.

2.3 AREA GEOLOGY AND SOILS

PHE used the 2010 Geologic Map of California to evaluate the geology of the area. Underlying geology in the vicinity of the Site consists of stratified sequences of marine sedimentary rocks of the Micene era that is comprised of sandstone, shale, siltstone, conglomerate, and breccia (California Geological Survey 2019).

According to the United States Department of Agriculture (USDA) Natural Resources Conservation Service's (NRCS) Web Soil Survey (WSS) for Orange County, California, native soils at the Site and surrounding area consist of Bosanko clay, Calleguas clay loam, Capistrano sandy loam, Myford sandy loam, Riverwash, Sorrento loam, and Sorrento clay loam. These types of soils do not meet the requirements for hydric soil, except for Riverwash (Environmental Data Resources, Inc. [EDR] 2019a).

According a Groundwater Sampling Results and Closure Request (TTMS, Inc. 1994), soils encountered north of the Site during UST removal activities at the Chet Holifield Federal Building property included silty sand, silty clay, silty sandy clay, clay.

2.4 Area Hydrology And Hydrogeology

According to the County of Orange Aliso Creek Map (2009), the Site is located within the Aliso Creek Watershed. According to the California Department of Water Resources (DWR) California Groundwater Bulletin 118, Interim Update 2016 (DWR 2016), no designated groundwater basins are located in the area of the Site.

According a Groundwater Sampling Results and Closure Request (TTMS, Inc. 1994), groundwater was encountered on the south end of the building during UST removal activities at the Chet Holifield Federal Building property at depths ranging from approximately 11.9 to 16.1 feet below ground surface. No onsite information regarding groundwater flow direction was available for the subject property; however, according to a Report of Results for the Monitoring Well Installation, Sampling and Analysis (TPE Environmental 1990) at Laguna Niguel Regional Park Maintenance Yard, (located at 28241 La Paz Road, directly south of the property), groundwater in the vicinity of the Site flows in a southwest direction.





CHAPTER 3 SITE OWNERSHIP AND USE

Information pertaining to the historical nature of the Site was obtained from Environmental Data Resources, Inc. (EDR).

3.1 SITE OWNERSHIP

According to chain-of-title information contained in the Environmental Lien and Activity Use Limitations (AULs) Search report (EDR 2019a), included in Appendix G, the parcels associated with the Site are currently owned by the United States of America which purchased the parcels via a Warranty Deed on March 21, 1974 from the Rockwell International Corporation, formerly known as the North American Rockwell Corporation. The parcel numbers associated with the property are 634-031-01, 634-031-04, and 634-361-01. No other title records were available in the Environmental Lien and AULs Search report.

According to the Environmental Lien and AULs Search Report (EDR 2019a), included in Appendix G, no environmental liens or AULs are associated with the Site.

3.2 SITE USE - HISTORICAL

General information regarding the historical use of the Site was obtained from a review of available historical documents provided by EDR and interviews with Ms. Sherry Hutchinson with the Public Buildings Service/Laguna Niguel FieldOffice (Site representative) and maintenance staff. According to historical information, the Site was depicted as undeveloped land in at least 1902, undeveloped and agricultural land (row crops, field crops, and/or groves) from at least 1938 to at least 1967, and parking lots, driveways, basketball courts, and landscaped areas of the Chet Holifield Federal Building property by 1972. The existing basketball courts on the southwest portion of the site were present by 2005. Aliso Creek was depicted crossing the western portion of the Site in a north-south direction prior to development of the Chet Holifield Federal Building.

Historical documents reviewed to gather information about historical site use included:

- Historical aerial photographs;
- Historical topographic maps;
- · Historical city directories; and
- Orange County Assessor property tax map.

3.2.1 Historical Aerial Photographs

Thirteen aerial photographs of the property dated 1938, 1946, 1952, 1963, 1967, 1972, 1977, 1980, 1989, 1994, 2005, 2009, 2012, and 2016 were obtained from EDR (EDR 2019b). Copies of the aerial photographs are included in Appendix C. Based on the aerial photographs, the Site was depicted as undeveloped and agricultural land (row crops, field crops, and/or groves) from at least 1938 to at least 1967. The Chet Holifield Federal Building property was constructed by 1972 and the Site was depicted as developed with parking lots, driveways, and landscaped areas. The existing basketball courts on the southwest portion of the site were present by 2005. Aliso Creek was depicted crossing the western portion of the Site in a north-south direction prior to development of the Chet Holifield. By 1972, Aliso Creek had been realigned and was located directly west of the Site.

Aerial photographs show that the surrounding properties were undeveloped and agricultural land (row crops, field crops, and/or groves) prior to development. Adjacent properties east of the Site had been graded, and existing streets constructed, by 1972. The existing multi-tenant commercial properties to the east of the Site (beyond El Lazo and north of Shelley Road) had been constructed by 1989. The existing Laguna Niguel



Promenade buildings to the east and south of the Site (beyond El Lazo) had been constructed by 2005. The existing Laguna Design Center buildings to the south of the Site (beyond El Lazo) had been constructed by 1989. By 1994, Alicia Parkway had been constructed adjacent and west of the Site, with undeveloped land beyond. By 2005, the existing skate and soccer park had been constructed. The shopping center and commercial properties north of Avila Road were under construction in 1994 and completed by 2005. Since they have been developed, the areas surrounding the Site appeared similar to conditions observed during site reconnaissance.

The review of historical aerial photographs confirmed that the site was used for agricultural purposes from at least 1938 to 1967. Due to the potential widespread application of pesticides and herbicides associated with agricultural usage, PHE considers this to be a REC, specifically if future site use includes residential use, child daycare, or similar activities.

3.2.2 Historical Topographic Maps

Seven historical USGS topographic maps were obtained from EDR (EDR 2019c). The maps, dated 1902, 1942, 1948, 1949, 1968, 1981, and 2012 are included in Appendix D. The map dated 1902 is a USGS 30-minute map depicting the Corona, California quadrangle; the map dated 1942 is a USGS 15-minute map depicting the Santiago Peak, California quadrangle; and the maps dated 1948, 1949, 1968, 1981, and 2012, are USGS 7.5-minute maps depicting the San Juan Capistrano, California quadrangle. The maps indicate that the Site ranges in elevation from approximately 160 to 240 feet above msl. Based on the topographic maps, the Chet Holifield Federal Building property was first depicted on the 1981 topographic map, with parking areas and driveways depicted on the Site area. Prior to 1981, the Site was depicted as undeveloped land, with Aliso Creek and one or two unpaved roads crossing the western portion of the Site.

The surrounding areas were depicted as undeveloped on the 1902, 1942, 1948, 1949, 1968 topographic maps. The 1981 topographic map showed the Chet Holifield Federal Building property as constructed, and Aliso Creek had been realigned and was located directly west of the Site. The 2012 topographic map depicted Alicia Parkway to have been constructed adjacent and west of the Site. No additional RECs were observed in association with the historical use of the Site and surrounding areas based on a review of historical topographic maps.

3.2.3 Historical Fire Insurance Maps

Historical Fire Insurance Maps were requested from EDR (EDR 2019d); however, coverage was not available for the Site (an "unmapped property"). The No Coverage notice is included in Appendix E.

3.2.4 Historical City Directories

Historical City Directories were obtained from EDR (EDR 2019e). Research sources consulted included Haines Criss-Cross Directories and the EDR Digital Archives, as well as additional city directory information obtained from the 2018 Phase I (EDR 2018). Records were searched for the following years: 1972, 1975, 1977, 1980, 1982, 1985, 1987, 1990, 1992, 1995, 2000, 2005, 2010, and 2014 and results are included in an EDR summary report in Appendix F. The Site address was identified in city directories searched by EDR with multiple government and professional office-type tenants in the years from 1975 to 2014. No city directories were on file for 23731 Avila Road.

Surrounding properties were identified in the city directory report including multiple professional office and/or commercial-type tenants to the north, south, east, and west of the Site in the years primarily from 1982 to 2014. Dry cleaners at 27901 La Paz Road were identified in 2000. Dry cleaners at 27932 La Paz Road (Y S Cleaners) were identified from 1995 to 2005. No listings were included for 23984 Aliso Creek Street. PHE considers the historical (and current) uses of several nearby properties as dry cleaning facilities to represent RECs for the Site (refer to Section 5.1.1 for further details).



3.2.5 Historical Building Permits

Historical Building Permits were requested from the City of Laguna Niguel. Building records are included in Appendix H. Permits included construction related findings from the late 1960s and early 1970s mostly involving electrical systems.

Based on recommendation from the City of Laguna Niguel, PHE sent an email request for water-related permits to the Moultan Water District. The wastewater discharge permit for the building (dated July 15, 1997) and a Special Wastewater Discharge Permit for treated thermo energy tank water (dated October 2, 2013) were provided.

3.2.6 Property Tax Map

A property tax map was obtained from the Orange County Assessor. The property tax map is included in Appendix H.

3.3 SITE USE - CURRENT

The Site is currently owned by the United States of America (since 1974) by way of Warranty Deed from the Rockwell International Corporation, formerly known as the North American Rockwell Corporation. The Site consists of the Main Property and CUP property. The Main Property is 86.5 acres and includes the Chet Holifield Federal Building and surrounding parking lots, basketball courts, roads/driveways, landscaped areas, as well as other supporting facilities such as guard stations, a reservoir for fire suppression, and service building. The CUP property is 5.5 acres located north of Avila Road and includes chillers, boilers, cooling tower, and other utility infrastructure.





CHAPTER 4 SITE INSPECTION

Chapter 4 describes general site observations from the October 2, 2019 Site visit. Photographs of selected Site features were taken during the Site visit. Copies of select Site photographs are included in Appendix A.

4.1 SITE BUILDINGS AND GROUNDS

The Site is located at two addresses in Laguna Niguel, California. The Main Property is located at 24000 Avila Road, Laguna Niguel, Orange County, California and is bounded by Avila Road to the north, Alicia Parkway to the west, and El Lazo to the south and east. The CUP is located at 23731 Avila Road, just north of the Main Property at the corner of Alicia Parkway and Avila Road. Figure 1 shows the layout of the Site and surrounding areas and Figure 2 shows an aerial photograph of the Site. The Main Property is 86.5 acres and includes the Chet Holifield Federal Building and surrounding parking lots, basketball courts, roads/driveways, landscaped areas, as well as other supporting facilities such as guard stations, a fire suppression reservoir, and service building. The CUP property is 5.5 acres located north of Avila Road and includes chillers, boilers, cooling tower, and other utility infrastructure.

4.2 UTILITY AREAS, HEATING, VENTILATING AND AIR CONDITIONING SYSTEM

The following utility areas and heating, ventilating, and air conditioning (HVAC) systems were observed during the site reconnaissance:

- Basement level, including piping and ductwork
- Building roof, including air handling units and air conditioning units
- Emergency generator and day tank
- UST
- Fire Pump House
- CUP, including chillers, abandoned boilers, active boilers, cooling tower, and thermal energy storage tank.

Utility areas observed during the site visit appeared to generally be in fair condition. However, per the project Feasibility Study (KMA Architecture and HDR 2019), most of the existing building systems are beyond their useful life and deficiencies have been documented in all major mechanical and electrical systems including life-safety, fire protection and fire sprinkler systems. PHE considers the age of infrastructure and utilities as a business environmental risk (BER).

4.3 DRYWELLS/STORM DRAINS

Multiple storm drains were observed along the perimeter of the Site during site reconnaissance. Storm drains appeared to be in good condition.

No drywells were observed onsite.

4.4 SURFACE WATER, PITS/PONDS/LAGOONS

No surface water bodies, pits, ponds, or lagoons were observed on the Site during site reconnaissance. The closest major water feature is Aliso Creek located approximately 250 feet west of the Site.

4.5 SURFACE STAINING

No surface staining was observed on the Site during site reconnaissance.





4.6 STRESSED VEGETATION

No stressed vegetation was observed on the Site during site reconnaissance.

4.7 STORAGE TANKS

One 4,000-gallon diesel fuel UST is located at the site. A small day tank, estimated to be approximately 200 gallons in size, was observed next to the emergency generator in the basement. An additional diesel-fired emergency generator maintained by ICE is located outside on the southwest corner of the Building and has a belly tank with an assumed capacity of 3,000 gallons. All tanks appeared to be in good condition.

Historical ASTs and USTs were formerly associated with the Chet Holifield Federal Building property, as discussed in Section 5.1.1.

4.8 SITE RECORDS

No Site records were provided during the site visit pertaining to previous environmental investigations completed at the Site. However, several reports were provided prior to the site visit related to condition of building utilities (see Section 4.2), asbestos surveys (see Section 4.14), lead based paint surveys (see Section 4.15), and UST closures (see Section 5.1).

4.9 WASTEWATER

Wastewater generated at the site is typical of standard office space and is discharged to the local sewer. Sanitary sewer service is provided by the Moulton Niguel Water District. No oil/water separators or large exterior grease traps are present onsite.

4.10 ELECTRICAL TRANSFORMERS AND EQUIPMENT

U.S. Environmental Protection Agency (USEPA) Code of Federal Regulations (CFR) Title 40, Part 761, governs the manufacturing, processing, and distribution of polychlorinated biphenyls (PCB). The guideline defines a PCB transformer as any transformer that contains 500 parts per million (ppm) PCBs. PCB-containing electrical equipment is defined as "any electrical equipment including, but not limited to, transformers (including those used in railway locomotives and self-propelled cars), capacitors, circuit breakers, reclosers, voltage regulators, switches (including sectionalizers and motor starters), electromagnets, and cable, that contain PCBs at concentrations of 50 ppm and less than 500 ppm in the contaminating fluid."

No transformers or potential PCB-containing fluorescent light ballasts (FLB) were observed at the Site during site reconnaissance; however, a formal inventory of light ballasts and electrical equipment was not performed nor intended. Per interviews with property maintenance staff, all transformers on site are dry and do not contain PCBs.

4.11 PESTICIDE AND HERBICIDE USE

PHE observed use of bait box rodenticide for rodents, ground squirrel, and pocket gopher. Safety Data Sheets for these products have been included in Appendix H. Based on interviews with site personnel, no spraying of pesticide or herbicide is conducted at the facility. The Site was historically agricultural land (row or field crops) between at least 1938 and 1967. Based on the grading and development of the Site, it is unlikely in PHE's experience that elevated concentrations of pesticide- or herbicide-related hazardous substances would remain in Site soils; however, this can only be verified with soil sampling. For that reason, PHE has identified the potential presence of pesticides/herbicides in onsite soils as a REC.





4.12 INDOOR AIR

4.12.1 Mold

No evidence of mold was observed at the Site during site reconnaissance; however, a formal mold inspection was not performed nor intended. During site interviews, the site Point of Contact Sherry Hutchinson communicated that a pipe burst in 2013 that lead to flooding on the 3rd floor of the building. Drywall was removed up to 18 inches. There were no reports of mold growth. Reports documenting the pipe burst and follow-on work were not readily available during the time of the site inspection. Interviews with other site maintenance staff did not identify mold as recurring problem in the building.

4.12.2 Radon Gas

Radon gas is a colorless, odorless gas that occurs naturally from the breakdown of uranium. Radon can be found in high concentrations where there are soils and rocks containing high levels of uranium, granite, shale, or phosphate. In open air or in areas with high air circulation, radon is not considered a health problem. However, in confined spaces (such as poorly ventilated basements), radon can concentrate and become a health hazard.

The USEPA has classified Orange County, California as being located within the USEPA Radon Zone 3, with indoor average radon levels less than 2 picocuries per liter (pCi/L) (Appendix H). During site interviews, personnel indicated that radon testing had been conducted around 2011 by the Internal Revenue Service. High hits were recorded on the ground floor of the west side of the Building, although the site Point of Contact indicated she believed those levels to be correlated with the storage and repair of electronics that was being conducted in that area by the Internal Revenue Service. Reports documenting these measurements were not readily available during the time of the site inspection.

The USEPA residential threshold value for radon in indoor air is 4 pCi/L. According to the EDR Radius Report, 136 facilities were tested in Orange County in the same zip code as the Site, with all but nine of the tests having radon concentrations under 4 pCi/L (EDR 2019f). Based on the results of testing in Orange County, it appears that radon is not a concern for the Site. However, only site-specific testing can confirm the presence and levels of radon at the property. The previous recordation of radon at the site is considered to be a BER.

4.13 RADIOACTIVE MATERIALS

GSA personnel and the Site contact were not aware of permitted radiological activities or materials at the Site. No information obtained indicated radioactive material use or storage within the neighboring properties. Therefore, radioactive materials are not a concern associated with the Site.

4.14 ASBESTOS

An asbestos assessment is not in the scope of work or ASTM standard and was not conducted as part of this investigation. Asbestos-containing materials (ACM) were used in the construction of structures prior to 1980, when use gradually was reduced in the United States. As the Chet Holifield Building began construction in 1969, ACM was used in construction materials as documented in a May 2017 Asbestos Environmental Study (Tectonics 2017). Results of the report are as follows:

 Asbestos-containing spray-on fire-resistive material (SFRM) was applied to the steel framing for the first-floor roof structure. The SFRM is friable, meaning that if it is damaged by physical contact, or shaken loose by building vibration or movement resulting for example, from a seismic event, it can be turned to dust and released into the air/environment where it could eventually be inhaled by building occupants.



- Asbestos containing dust has been found in numerous locations at the first floor ceiling space, including interstitial areas under the second-floor concrete slab, beyond the areas with structural steel overhead. It has also been discovered above ceilings at first floor spaces where abatement has previously been performed.
- Other ACMs on the first floor include gypsum drywall compound at joints, floor tile, roofing system mastic and piping insulation, all of which are not as friable and pose a lower level health hazard.
- Micro-vac tests taken at areas above the ceiling at the upper floors of the building have detected the presence of asbestos. This causes concern due to the following:
 - There is no known asbestos-containing SFRM located above the first floor as the SFRM originally installed at the 2nd and 3rd floors was removed as part of an abatement project in the 1980s.
 - The first-floor HVAC system serves only the first floor; there is no known interconnection between the first-floor system and the systems serving the upper floors. Therefore, it is not likely that contaminated ACM dust at the first floor could travel and be deposited in the ceiling space of the upper floors through the HVAC system.

Boilers at the CUP and the cooling tower also are known to contain asbestos.

Indoor air quality is monitored for asbestos on a quarterly basis at the CHFB. Air-sampling results continue to indicate there are no recognized health hazards in areas sampled at this property and the building remains safe to occupy (GSA 2019). However, PHE considers the presence of asbestos throughout the building as a BER.

4.15 LEAD-BASED PAINT

A lead-based paint (LBP) survey was not conducted as part of this investigation. LBP is not an ASTM scope item; however, an LBP Survey Report and Management Plan was prepared in December 2005 for the Chet Holifield Federal Building (Jonas & Associates and Earth Tech, Inc. 2005). The survey identified seven (7) small areas with painted surfaces with lead in quantities greater than or equal to 0.7 mg/cm² (the threshold definition for LBP) in the building. In addition, numerous other locations on the interior and exterior of the building were noted as having levels less than 0.7 mg/cm² but containing some trace of lead. PHE considers the presence of LBP throughout the building as a BER.

PHE observed evidence of deteriorating and flaking paint on the exterior of the building, particularly in areas near the ground near soil and grass. Lead from chips of old, peeling, LBP on the outside of a building can leach into soil from years of precipitation and weathering. Lead can build up in the soil over time in concentrations which exceed applicable soil standards. Soil testing is the only way to determine if lead contamination is present. For this reason, PHE considers this to be a REC.



CHAPTER 5 REGULATORY REVIEW

5.1 RECORDS REVIEW

Environmental databases maintained by state and federal agencies identify properties with confirmed or possible contamination, facilities that generate hazardous wastes, sites with USTs, and properties involved in federal, state, or municipal enforcement actions were reviewed to assess the environmental status of the Site. Table 5-1 presents a summary of the information provided by EDR (EDR 2019f) for the Site. The complete environmental EDR report is provided in Appendix B.

Table 5-1. Environmental EDR Report Summary

Database Reference	EDR Search Radius (miles)	Site	Surrounding/Adjoining Properties
NPL	1.3	Not Listed	0 Listed
Proposed NPL	1.3	Not Listed	0 Listed
NPL LIENS	1.3	Not Listed	0 Listed
Delisted NPL	1.3	Not Listed	0 Listed
FEDERAL FACILITY	0.8	Not Listed	0 Listed
SEMS	0.8	Not Listed	0 Listed
SEMS – ARCHIVE	0.8	Not Listed	0 Listed
CORRACTS	1.3	Not Listed	0 Listed
RCRA-TSDF	0.8	Not Listed	0 Listed
RCRA-LQG	0.5	Not Listed	4 Listed
RCRA-SQG	0.5	1 Listed	11 Listed
RCRA-CESQG	0.5	Not Listed	0 Listed
LUCIS	0.8	Not Listed	0 Listed
US ENG CONTROLS	0.8	Not Listed	0 Listed
US INST CONTROL	0.8	Not Listed	0 Listed
ERNS	0.3	Not Listed	2 Listed
RESPONSE	1.3	Not Listed	0 Listed
ENVIROSTOR	1.3	Not Listed	3 Listed
SWF/LF	0.8	Not Listed	0 Listed
LUST	0.8	3 Listed	15 Listed
INDIAN LUST	0.8	Not Listed	Listed
CPS-SILC	0.8	Not Listed	1 Listed
FEMA UST	0.5	Not Listed	0 Listed
UST	0.5	1 Listed	10 Listed
AST	0.5	2 Listed	4 Listed
INDIAN UST	0.5	Not Listed	0 Listed
INDIAN VCP	0.8	Not Listed	0 Listed
VCP	0.8	Not Listed	0 Listed
BROWNFIELDS	0.8	Not Listed	0 Listed



Database Reference	EDR Search Radius (miles)	Site	Surrounding/Adjoining Properties
US BROWNFIELDS	0.8	Not Listed	0 Listed
WMUDS/SWAT	0.8	Not Listed	0 Listed
SWRCY	0.750	Not Listed	1 Listed
HAULERS	0.250	Not Listed	0 Listed
INDIAN ODI	0.750	Not Listed	0 Listed
DEBRIS REGION 9	0.750	Not Listed	0 Listed
ODI	0.750	Not Listed	0 Listed
IHS OPEN DUMPS	0.750	Not Listed	0 Listed
US HIST CDL	0.250	Not Listed	0 Listed
HIST Cal-Sites	1.250	Not Listed	0 Listed
SCH	0.500	Not Listed	1 Listed
CDL	0.250	Not Listed	0 Listed
Toxic Pits	1.250	Not Listed	0 Listed
CERS HAZ WASTE	0.500	1 Listed	26 Listed
US CDL	0.250	Not Listed	0 Listed
PFAS	0.750	Not Listed	0 Listed
SWEEPS UST	0.500	1 Listed	2 Listed
HIST UST	0.500	2 Listed	3 Listed
CA FID UST	0.500	1 Listed	2 Listed
CERS TANKS	0.500	1 Listed	8 Listed
LIENS	0.250	Not Listed	0 Listed
LIENS 2	0.250	Not Listed	0 Listed
DEED	0.750	Not Listed	0 Listed
HMIRS	0.250	Not Listed	0 Listed
CHMIRS	0.250	Not Listed	9 Listed
LDS	0.250	Not Listed	0 Listed
MCS	0.250	Not Listed	0 Listed
Orange Co. Industrial Site	0.250	Not Listed	0 Listed
SPILLS 90	0.250	Not Listed	0 Listed
RCRA NonGen / NLR	0.500	Not Listed	41 Listed
FUDS	1.250	Not Listed	0 Listed
DOD	1.250	Not Listed	0 Listed
SCRD DRYCLEANERS	0.750	Not Listed	0 Listed
US FIN ASSUR	0.250	Not Listed	0 Listed
EPA WATCH LIST	0.250	Not Listed	0 Listed
2020 COR ACTION	0.500	Not Listed	0 Listed
TSCA	0.250	Not Listed	0 Listed



Database Reference	EDR Search Radius (miles)	Site	Surrounding/Adjoining Properties
TRIS	0.250	Not Listed	0 Listed
SSTS	0.250	Not Listed	0 Listed
ROD	1.250	Not Listed	0 Listed
RMP	0.250	Not Listed	0 Listed
RAATS	0.250	Not Listed	0 Listed
PRP	0.250	Not Listed	0 Listed
PADS	0.250	Not Listed	0 Listed
ICIS	0.250	Not Listed	0 Listed
FTTS	0.250	Not Listed	0 Listed
MLTS	0.250	Not Listed	0 Listed
COAL ASH DOE	0.250	Not Listed	0 Listed
COAL ASH EPA	0.750	Not Listed	0 Listed
PCB TRANSFORMER	0.250	Not Listed	0 Listed
RADINFO	0.250	Not Listed	0 Listed
HIST FTTS	0.250	Not Listed	0 Listed
DOT OPS	0.250	Not Listed	0 Listed
CONSENT	1.250	Not Listed	0 Listed
INDIAN RESERV	1.250	Not Listed	0 Listed
FUSRAP	1.250	Not Listed	0 Listed
UMTRA	0.750	Not Listed	0 Listed
LEAD SMELTERS	0.250	Not Listed	0 Listed
US AIRS	0.250	Not Listed	0 Listed
US MINES	0.500	Not Listed	0 Listed
ABANDONED MINES	0.500	Not Listed	0 Listed
FINDS	0.250	2 Listed	32 Listed
DOCKET HWC	0.250	Not Listed	0 Listed
ECHO	0.250	1 Listed	23 Listed
UXO	1.250	Not Listed	0 Listed
FUELS PROGRAM	0.500	Not Listed	0 Listed
CA BOND EXP. PLAN	1.250	Not Listed	0 Listed
Cortese	0.750	Not Listed	0 Listed
CUPA Listings	0.500	Not Listed	0 Listed
DRYCLEANERS	0.500	Not Listed	25 Listed
EMI	0.250	1 Listed	4 Listed
ENF	0.250	Not Listed	1 Listed
Financial Assurance	0.250	Not Listed	0 Listed
HAZNET	0.250	7 Listed	56 Listed



Database Reference	EDR Search Radius (miles)	Site	Surrounding/Adjoining Properties
HIST CORTESE	0.750	1 Listed	5 Listed
HWP	1.250	Not Listed	0 Listed
HWT	0.500	Not Listed	0 Listed
MINES	0.500	Not Listed	0 Listed
MWMP	0.500	Not Listed	0 Listed
NPDES	0.250	Not Listed	2 Listed
PEST LIC	0.250	Not Listed	0 Listed
PROC	0.750	Not Listed	0 Listed
Notify 65	1.250	Not Listed	0 Listed
UIC	0.250	Not Listed	0 Listed
UIC GEO	0.250	Not Listed	0 Listed
WASTEWATER PITS	0.750	Not Listed	0 Listed
WDS	0.250	Not Listed	3 Listed
WIP	0.500	Not Listed	0 Listed
MILITARY PRIV SITES	0.250	Not Listed	0 Listed
PROJECT	0.250	Not Listed	0 Listed
WDR	0.250	Not Listed	0 Listed
CIWQS	0.250	Not Listed	5 Listed
CERS	0.250	1 Listed	21 Listed
NON-CASE INFO	0.250	Not Listed	0 Listed
OTHER OIL GAS	0.250	Not Listed	0 Listed
PROD WATER PONDS	0.250	Not Listed	0 Listed
SAMPLING POINT	0.250	Not Listed	0 Listed
WELL STIM PROJ	0.250	Not Listed	0 Listed
EDR MGP	1.250	Not Listed	0 Listed
EDR Hist Auto	0.375	Not Listed	3 Listed
EDR Hist Cleaner	0.375	Not Listed	4 Listed
RGA LF	0.250	Not Listed	0 Listed
RGA LUST	0.250	2 Listed	5 Listed

For databases above with multiple surrounding/adjoining properties listings, there may be multiple listings at a single address, including the same facility or business.

Notes:

2020 COR ACTION = 2020 Corrective Action Program List; AST = Aboveground Storage Tanks; BROWNFIELDS = Petroleum Brownfields Program Sites; CA BOND EXP. PLAN = Bond Expenditure Plan; CA FID UST = California Facility Inventory UST; CDL = Clandestine Drug Labs; CERS = California Environmental Reporting System; CERCLIS = Comprehensive Environmental Response, Compensation, and Liability Information System; CHMIRS = California Hazardous Material Incident Report System; CIWQS = California Integrated Water Quality System; COAL ASH DOE = Steam-Electric Plant Operation Data; COAL ASH USEPA = Coal Combustion Residues Surface Impoundments List; CONSENT = Superfund (CERCLA) Consent Decrees; CORRACTS = Corrective Action Report; Cortese = "Cortese" Hazardous Waste & Substances Sites List; CPS-SILC - Cleanup Program Sites - Spills, Leaks, Investigations, and Cleanups; CUPA = Certified Unified Program Agency; CUPA Listings = CUPA Resources List;



Database Reference	EDR Search	Site	Surrounding/Adjoining
	Radius (miles)		Properties

- Database Debris Region 9 = Debris Sites; DEED = Deed Restriction Listing; Delisted NPL = National Priority List Deletions; DOCKET HWC = Hazardous Waste Compliance Docket Listing; DOD = Department of Defense Sites; DOT OPS = Incident and Accident Data; DRYCLEANERS = Registered Dry-Cleaning Facilities;
- ECHO = Enforcement and Compliance History Information; EDR MGP = EDR Proprietary Manufactured Gas Plants; EDR US Hist Auto Stat = EDR Exclusive Historical Gas Stations; EDR US Hist Cleaners = EDR Exclusive Historical Dry Cleaners; EMI = Emissions Inventory Data; ENF = Generators Associated with Enforcement Log; ENVIROSTOR = California Department of Toxic Substances Controls Site Mitigation and Brownfields Reuse Program Database; EPA WATCH LIST = EPA Watch List Sites; ERNS = Emergency Response Notification System;
- FEDERAL FACILITY = Federal Facility Site Information listing; FEMA UST = Underground Storage Tank Listing; FINDS = Facility Index System/Facility Registry System; FTTS-FIFRA/TSCA Tracking System = FIFRA (Federal Insecticide, Fungicide, and Rodenticide Act)/TSCA (Toxic Substances Control Act); FUDS = Formerly Used Defense Sites; FUELS PROGRA = EPA Fuels Program Registered Listing; FUSRAP = Formerly Utilized Sites Remedial Action Program;
- HAZNET = Facility and Manifest Data; HIST CORTESE = Historical State Water Resources Control Board, Integrated Waste Board, and Department of Toxic Substances Control Sites; HIST FTTS = FIFRA/TSCA Tracking System Administrative Case Listing; HAULERS = Registered Waste Tire Haulers Listing; HMIRS = Hazardous Materials Information Reporting System; HWP= Detailed information on permitted hazardous waste facilities and corrective action tracked in EnviroStor; HWT = Registered Hazardous Waste Transporter Database;
- ICIS = Integrated Compliance Information System; IHS OPEN DUMPS = Open Dumps on Indian Land; INDIAN LUST = Leaking Underground Storage Tanks on Indian Land; INDIAN ODI = Report on the Status of Open Dumps on Indian Land; INDIAN RESERV = Indian Reservations; INDIAN UST = Underground Storage Tanks on Indian Land; INDIAN VCP = Voluntary Cleanup Priority Listing;
- LDS = Land Disposal Sites Listing; LEAD SMELTERS = Lead Smelter Sites; LIENS = Environmental Liens Listing; LIENS 2 = CERCLA Lien Information; LUCIS = Land Use Control Information System; LUST = Leaking Underground Storage Tank Sites;
- MCS = Military Cleanup Sites Listing; MINES = Mines Site Location Listing; MILITARY PRIV SITES = Military Privatized Sites; MLTS = Material Licensing Tracking System Notify 65 = Proposition 65 Records; MWMP = Medical Waste Management Program Listing;
- NONE-CASE INFO = Non-Case Information Sites; Notify 65 = Proposition 65 Records; NPDES = NPDES Permits Listing; NPL LIENS = Federal Superfund Liens; NPL = National Priorities List;
- ODI = Open Dump Inventory; OTHER OIL GAS = Other Oil & Gas Projects Sites;
- PADS = PCB Activity Database System; PCB TRANSFORMER = PCB Transformer Registration Database; PEST LIC = Pesticide Regulation Licenses Listing; PROC = Certified Processors Database; PROD WATER PONDS = Produced Water Ponds Sites; PROJECT = define; Proposed NPL = Proposed National Priorities List Sites; PRP = Potentially Responsible Parties;
- RAATS = RCRA Administrative Action Tracking System; RADINFO = Radiation Information Database; RCRA NonGen / NLR = RCRA Non-Generators/No Longer Regulated; RCRA-CESQG = RCRA-Conditionally Exempt Small Quantity Generators; RCRA-LQG = RCRA-Large Quantity Generators; RCRA NonGen/NLR = define; RCRA-SQG = RCRA-Small Quantity Generators; RCRA-TSDF = RCRA-Treatment, Storage and Disposal Facilities; RESPONSE = State Response Sites; RGA LF = Recovered Government Archive Solid Waste Facilities List; RGA LUST = Recovered Government Archive Leaking Underground Storage Tank; RMP = Risk Management Plans; ROD = Records of Decision;
- SAMPLING POINT = Sampling point public sites; SEMS = Superfund Enterprise Management System; SEMS-ARCHIVE = Superfund Enterprise Management System Archive SLIC = Spills, Leaks, Investigations and Cleanup Database; SPILLS 90 = Spills90 data from FirstSearch; SSTS = Section 7 Tracking Systems; SWF/LF = Permitted Solid Waste Disposal Facilities; SWEEPS UST = Statewide Environmental Evaluation and Planning System Underground Storage Tank; SWRCY = Recycling Facilities;
- TANKS = Petroleum Tank Sites TP = Target Property; TRIS = Toxic Chemical Release Inventory System TSCA = Toxic Substances Control Act;
- UIC = UIC Listing; UIC GEO = Underground Injection Control Sites; UMTRA = Uranium Mill Tailings Sites; US AIRS = Aerometric Information Retrieval System Facility Subsystem; US BROWNFIELDS = Listing of Brownfields Sites; US CDL = Clandestine Drug Labs; US ENG CONTROLS = Engineering Controls Sites List; US FIN ASSUR = Financial Assurance Information; US HIST CDL = National Clandestine Drug Laboratory Register; US INST CONTROL = Sites with Institutional Controls; US MINES = Mines Master Index File; UST = Underground Storage Tank Database; UXO = Unexploded Ordnance Sites;
- VCP = Voluntary Cleanup Program;
- WASTEWATER PITS = Oil Wastewater Pits Listing; WDR = Waste Discharge Requirements Listing; WDS = Waste Discharge System; WELL STIM PROJ = Well Stimulation Project; WIP = Well Investigation Program Case List; WMUDS/SWAT = Waste Management Unit Database.

December 2019 5-9





5.1.1 Site

The Site was identified on 28 state or federal database lists searched by EDR under at least seven different names. All Site addresses in the EDR Radius Report were associated with 24000 Avila Road; no results were found for 23731 Avila Road.

- The Site was reported in the RCRA-Small Quantity Generators database in 1986. Specific types of hazardous waste generated were not reported. EDR reported no violations were found.
- The Site was listed on CERS, CERS HAZWASTE, and CERS TANKS databases. The CERS database contains compliance and reporting information for sites which store hazardous materials above a certain threshold. Likewise, the CERS HAZWASTE and CERS TANKS databases contain compliance and reporting information on sites which generate hazardous waste or have petroleum storage tanks above a certain threshold. The Site was included in each of these databases for various and numerous compliance violations. These violations related to labeling, handling, and storage of hazardous waste; failure to obtain and maintain a valid UST permit; failure to conduct required testing, inspections, or training; and other administrative or paperwork issues between 2013 and 2019.
- The HAZNET database provides waste generation activity information for a site or facility. It contains data extracted from copies of hazardous waste manifests received each year by the Department of Toxic Substances Control (DTSC). For the Site, the HAZNET listings reported the following hazardous waste types generated from 1987 to 2017: other organic solids, waste oil and mixed oil, paint sludge, latex waste, other inorganic solid waste, unspecific solvent mixture, unspecified oil-containing waste, off-specification, aged or surplus organics, asbestos-containing waste, PCB and material containing PCBs, aqueous solution with total organic residues less than 10 percent; oil/water separation sludge; and contaminated soil from site cleanup.
- The ECHO database, maintained by USEPA, focuses on inspection, violation, and enforcement
 data under the Clean Air Act, Clean Water Act and Resource Conservation and Recovery Act
 (RCRA) and also includes Safe Drinking Water Act and Toxics Release Inventory data. Violations
 were reported under the CERS, CERS HAZWASTE, and CERS TANKS databases; no additional
 information for the Site was provided in the ECHO database.
- The Emissions Inventory database listing pertained to air emissions in 1990 (one ton of total organic hydrocarbon gases).
- This facility was reported in the above ground storage tank (AST) database as having one or more ASTs totaling 1,320 gallons.
- This facility was listed in the UST databases as having seven or eight USTs (depending on the database) for the storage of gasoline, diesel, and waste oil.
- According to the leaking underground storage tank (LUST) database, a release of diesel and gasoline that impacted the soil occurred in 1993. The status for the case is completed case closed. This facility was listed in the RGA LUST database in the years 1993 to 2012. The HIST CORTESE listing was related to the LUST case.

PHE reviewed Chet Holifield Federal Building property records available on the California Water Resources Control Board's (SWRCB's) GeoTracker website and at the Orange County Health Care Agency (OCHCA). According a Groundwater Sampling Results and Closure Request (TTMS, Inc. 1994), six USTs were removed from the property in January 1993 including two 10,000-gallon diesel USTs (referred to in the records as Tank #s or Tank Nos. 3 and 4) at the northern tank farm (the CUP), one 550-gallon waste oil UST (Tank #5) and two 10,000-gallon gasoline USTs (Tank #s 6 and 7) at the western tank farm (adjacent to the Services Support Building), and one 550-gallon diesel UST (Tank #8) at the southern tank



area (directly south of the Chet Holifield Federal Building). One 5,000-gallon sulfuric acid AST was also removed from the northern tank farm in January 1993.

Impacted soil was found at the western tank farm and southern tank area. Soil in the western tank farm was found to be impacted with benzene, toluene, ethylbenzene, and xylene (BTEX) up to 11, 48, 14, and 91 parts per billion (ppb), respectively. Soil in the southern tank area was found to be impacted with total petroleum hydrocarbons as diesel (TPHd) up to 220 parts per million (ppm).

According to an Additional Limited Subsurface Soil and Groundwater Investigation report (TTMS, Inc. 1993), a total of 1,800 cubic yards of impacted soil was removed from the western tank farm, a total of 70 cubic yards of impacted soil was removed from the southern tank area, and impacted soil was transported to a local landfill for disposal.

Additional soil sampling was performed in these areas after excavation. No remaining impacted soil was identified in the western tank farm and approximately 5 to 10 cubic yards of impacted soil was estimated to remain at the southern tank area. Two groundwater monitoring (GWM) wells were installed at the property, one each at the western tank farm and southern tank area and sampled in July 1993 and June 1994. No detectable concentrations of TPHd, total petroleum hydrocarbons as gasoline (TPHg), or BTEX were detected in the sampled groundwater during the sampling events.

The OCHCA issued a completion of corrective action letter (no further action required) for the UST/LUST case dated February 9, 1995. Copies of the OCHCA records are included in Appendix H.

Based on the information reviewed and regulatory status, PHE considers the UST/LUST case for the Chet Holifield Federal Building to be an HREC. No other RECs, HRECs, or CRECs were identified in the regulatory database search.

5.1.2 Surrounding Areas

Three hundred and four (304) listings were identified on state or federal database lists searched by EDR within their respective search radii. Thirty-four sites (34) have listings on one or more databases within a 0.25-mile radius of the Site. These sites are listed in Appendix B. Based on the information provided, those with a potential to present a direct environmental threat to the subject property are discussed below:

PHE reviewed the ERNS database for reported releases of oil and hazardous substances. A release from a pad mounted transformer was reported in 2004 due to a hit and run by a motorist at 27935 La Paz Road, southeast of the Site. Approximately 95 gallons of oil were released. A release from another pad mounted transformer was reported in 2017 due to a collision by motorist at 28022 La Paz Road, south southeast of the Site. Approximately 100 gallons of oil were released. Both incidents were surface releases which were promptly identified and cleaned up. Therefore, these releases are not a concern to the site.

PHE reviewed records at the OCHCA associated with one site within 0.25 miles of the Site that was listed on the LUST database for leaking underground storage tanks. This site is located to the east, north east of the site (and therefore is potentially upgradient), and is summarized below (see Appendix H for OCHCA records):

• 27611 La Paz – Release from a 1,000-gallon unleaded gasoline tank at the Bircher Niguel Facility. Completion of site investigation and remedial action as October 23, 1990. Due to the age of this release and the fact that remedial action was conducted, this facility/release is not expected to be of concern to the Site.

PHE also reviewed records for drycleaning facilities located within 0.25 mile of the Site. These included:

• Various Drycleaner Facilities (27901 La Paz Road): These facilities are/were located at 27901 La Paz Road, Suite C, located adjacent to the southeast beyond El Lazo and downgradient of the Site. They were listed in the Drycleaners or EDR Historical Drycleaners databases.



- Celebrity II Cleaners was listed in the Drycleaners database as an inactive perchloroethylene dry-cleaning facility (years of operation not listed).
- Lido Cleaners, Jsmi Jin Int'l Inc. was listed in the Drycleaners database as an inactive perchloroethylene dry-cleaning facility (years of operation not listed).
- SeaBreeze Cleaners was listed in the Drycleaners database as an inactive (former) perchloroethylene dry-cleaning facility and an active (current) petroleum solvent dry-cleaning facility with an active permit.
- This facility was also listed in the non-ASTM HAZNET database as generating hazardous wastes in the form of liquids with halogenated organic compounds ≥ 1,000 milligrams per liter (mg/L), solids or sludges with halogenated organic compounds ≥1,000 mg/L, unspecified oil-containing waste, and halogenated solvents in the years 2001 to 2005.
- Lido Cleaners, Oak Lee was listed in the Drycleaners database as an inactive perchloroethylene dry-cleaning facility (years of operation not listed).
- Lido Cleaners, Michael Mamelli, dba was listed in the Drycleaners database as an inactive perchloroethylene dry-cleaning facility (years of operation not listed).
- Pars Cleaners was listed in the EDR Historical Drycleaners database for the years 1999 to 2012.
- PHE reviewed the OCHCA records available for SeaBreeze Cleaners at 27901 La Paz Road obtained during the 2018 Phase I, as well as records provided via EDR. According to the records, inspections were performed by OCHCA at this facility in 2005, 2008, 2015, and 2018. During the most recent (April 2018) inspection, violations were found related to storing hazardous materials at quantities exceeding disclosure quantities (70 gallons of hydrocarbons), failure to provide adequate training to employees, and for not having/implementing a business plan. A July 2008 waste stream inventory noted that the tenant stored 55-gallon drums of wastes aliphatic hydrocarbons and generated 120 gallons of waste a year. The tenant was previously reported in October 2007 to store waste perchloroethylene (one 55-gallon drum) and generate 55 gallons of waste a year. The OCHCA records did not report any releases for this facility. Copies of the OCHCA records are included in Appendix H.
- Various Drycleaner Facilities (23984 Aliso Creek Street): These facilities were located at 23984
 Aliso Creek Street, located south and downgradient of the Site. They were listed in the Drycleaners
 or EDR Historical Drycleaners databases.
 - Village Cleaners was listed on the Drycleaners database as an inactive perchloroethylene drycleaning facility (years of operation not listed).
 - Village 1 hr Cleaners was listed on the Drycleaners database as an inactive perchloroethylene dry-cleaning facility and a petroleum solvent dry-cleaning facility (years of operation not listed).
 - Village 1 Hr Cleaners, Sung Hee Kim, DBA was listed on the Drycleaners database as an inactive perchloroethylene dry-cleaning facility (years of operation not listed).
 - Village 1-Hr cleaners was listed in the EDR Historical Drycleaners database for the years 1996 to 2014.
 - Village One Hour Cleaners was also listed in the non-ASTM HAZNET database as generating hazardous wastes: hydrocarbon solvents (benzene, hexane, Stoddard, Etc.); aqueous solution with total organic residues less than 10 percent; halogenated solvents (chloroforms, methyl chloride, perchloroethylene, etc.); hydrocarbon solvents (benzene, hexane, Stoddard, etc.), and solids or sludges with halogenated organic compounds >= 1,000 Mg./L



- PHE reviewed the OCHCA records available for Village 1 Hour Cleaners at 23984 Aliso Creek Street, as well as records provided via EDR. According to the records, inspections were performed by OCHCA at this facility in 2015, 2013, 2011, 2007, 2006, 2005, 2004, 2003, and annually from 1987 through 2001. Only administrative violations were noted. A 2007 waste stream inventory noted the tenant generated up to 165-gallons of waste petroleum distillate/solvent a year. The OCHCA records did not report any releases for this facility. Copies of the OCHCA records are included in Appendix H.
- Various Drycleaner Facilities (27932 La Paz): These facilities are/were located at 27932 La Paz, located southeast and downgradient of the Site. They were listed in the Drycleaners or EDR Historical Drycleaners databases:
 - Y S Cleaners was listed on the Drycleaners database as an inactive petroleum solvent drycleaning facility (years of operation not listed).
 - Brother's Cleaners was listed on the Drycleaners database as an active petroleum solvent dry-cleaning facility (years of operation not listed).
 - Y S Cleaners, Sung Won Pak DBA was listed on the Drycleaners database as an inactive perchloroethylene dry-cleaning facility and a petroleum solvent dry-cleaning facility (years of operation not listed).
 - Y S Cleaners was listed in the EDR Historical Drycleaners database for the years 1991 to 2014.
 - Y S Cleaners was also listed in the non-ASTM HAZNET database as generating hazardous wastes: hydrocarbon solvents (benzene, hexane, Stoddard, etc.); aqueous solution with total organic residues less than 10 percent; halogenated solvents (chloroforms, methyl chloride, perchloroethylene, etc.); other organic solids; and an unspecified organic liquid mixture.
 - PHE reviewed the OCHCA records available for Brother's Cleaners at 27932 La Paz Road, as well as records provided via EDR. According to the records, inspections were performed by OCHCA at this facility in 2014 and 2015. No violations were noted. One 55-gallon drum of used hydrocarbon/still bottom and 70 gallons of hydrocarbon solvent were noted on site. The OCHCA records did not report any releases for this facility. Copies of the OCHCA records are included in Appendix H.

Although records reviewed did not identify a release in association with the previous and current drycleaning activities at these three nearby addresses, the threat of an unreported material release in association with current and historical adjacent dry-cleaning facilities in close proximity are considered to be a REC.

5.2 Local/Other Records

PHE sent Freedom of Information Act (FOIA) records requests to the DTSC Cypress offices via email August 15, 2019, requesting copies of environmental records related to the Site. As of the date of this report, a response from the DTSC had not been received.

PHE reviewed the online California Division of Oil, Gas, and Geothermal Resources (CADOGGR) Online Mapping System. The map depicted no oil or gas wells at the Site or within one-quarter mile of the Site. The Site is not located within the limits of a producing or abandoned oil, gas, or geothermal field.

PHE reviewed the online National Pipeline Mapping System (NPMS) interactive mapping system for underground pipelines at or adjacent to the Site. No underground hazardous liquid pipelines were depicted at or adjacent to the Site.

PHE sent a FOIA records request to the California Regional Water Quality Control Board – San Diego Region (SDRWQCB) by email on August 15, 2019, requesting copies of environmental records related to



the Site. SDRWQCB responded that the only records they had were available on the SWRCB's GeoTracker website. The records reviewed by PHE were summarized in Section 5.1.

PHE reviewed the online South Coast Air Quality Management District (SCAQMD) Facility Information Detail (FIND) database. Fifteen listings were found for the Site address. Seven of the 15 listings were reported as active facilities: California Service Center, Immigration and Customs Enforcement (two listings), U.S. Government – Federal Archives and Records, U.S. Government – Internal Revenue Service, and Chet Holifield Federal Building. Only two of the reported active facilities (Immigration and Customs Enforcement and Chet Holifield Federal Building) had equipment listed. The Immigration and Customs Enforcement equipment reported as having a SCAQMD permit was an emergency generator (permit active). The Chet Holifield Federal Building equipment reported as having SCAQMD permits were boilers, emergency generators, fuel tanks (USTs), gasoline dispensing equipment, and amine regeneration. Only two emergency generators were listed as having active permits; the remaining permits were listed as inactive or expired. There were no active notices of violation or notices to comply.

PHE sent a FOIA records request to the Orange County Fire Authority (OCFA) by email on August 15, 2019, requesting copies of environmental records related to the Site. No records were found for 23731 Avila Road. As of the date of this report, records for 24000 Avila Road have not been received.

PHE sent a FOIA records request to the OCHCA via the county's NextRequest portal on August 23, 2019, requesting copies of environmental records related to the Site and four off-Site adjacent facilities. On September 9, 2019, PHE visited the OCHCA to conduct an on-site records review. The records reviewed by PHE were summarized in Section 5.1.1.

PHE sent a FOIA records request to the City of Laguna Niguel by email on August 15, 2019, requesting copies of building permits for the Site. A response was provided on August 23, 2019. Permits included construction related findings from the late 1960s and early 1970s mostly involving electrical systems.

Based on recommendation from the City of Laguna Niguel, PHE sent an email request for water-related permits to the Moultan Water District on October 8, 2019. A response was provided on October 28, 2019. The wastewater discharge permit for the building (dated July 15, 1997) and a Special Wastewater Discharge Permit for treated thermo energy tank water (dated October 2, 2013) were provided.

According to Laguna Niguel Planning Department (LNPD) online information, the Site is located in an area of Laguna Niguel zoned PI (Public/Institutional District).



CHAPTER 6 ADJACENT AND NEIGHBORING PROPERTIES

Chapter 6 provides information on the history of neighboring properties to identify potential environmental impacts to the site.

6.1 Neighboring Properties – Current

The Site is bounded by El Lazo to the east and south, beyond which are multi-tenant commercial properties (east [north of Shelley Road] – 27812 and 27822 El Lazo and 24051 Shelly Road), Laguna Niguel Promenade (southeast – 27871 to 27941 La Paz Road) including Sea Breeze Cleaners (27901 La Paz Road, Suite C), and Laguna Design Center (23811 Aliso Creek Road). The Site is bounded by Alicia Parkway to the west, beyond which is the Laguna Niguel Skate & Soccer Park (27745 Alicia Parkway). The Main Property is bounded to the north by Avila Road. The CUP property sits north of Avila Road, adjacent to a shopping center that includes numerous commercial properties, with those directly adjacent including Vista Paint (27450 Alicia Parkway), Walmart (27470 Alicia Parkway) and a Mobil gas station (27430 Alicia Parkway). No environmental concerns were observed on neighboring properties at the time of site reconnaissance.

6.2 Neighboring Properties – Historical

According to available historical documentation reviewed, neighboring properties were undeveloped and agricultural land (row crops, field crops, and/or groves) prior to development. Adjacent and north of the Site, the property had been graded by 1989, with structures starting to appear by 1994. Adjacent properties east of the Site had been graded, and existing streets constructed, by 1972. The existing multi-tenant commercial properties to the east of the Site (beyond El Lazo and north of Shelley Road) had been constructed by 1989. The existing Laguna Niguel Promenade buildings to the east and south of the Site (beyond El Lazo) had been constructed by 2005. The existing Laguna Design Center buildings to the south of the Site (beyond El Lazo) had been constructed by 1989. By 1994, Alicia Parkway had been constructed adjacent and west of the Site, with undeveloped land beyond. By 2005, the existing skate and soccer park had been constructed.



CHAPTER 7 HAZARDOUS MATERIALS AND WASTE MANAGEMENT

7.1 HAZARDOUS MATERIALS

Hazardous materials are stored onsite and include cleaning supplies; aerosol cans; petroleum, oil, and lubricant products; and other materials related to general building maintenance.

7.2 HAZARDOUS AND NON-HAZARDOUS WASTE MANAGEMENT

The Site is a Small Quantity Generator of hazardous waste. Site personnel communicated that wastes generated include aerosol cans, used oil, and oily rags. In 2017 the HAZNET database included asbestos containing waste and aqueous solution with total organic residues less than 10 percent as wastes generated onsite. PHE does not consider waste management at the Site to be a concern.



CHAPTER 8 USER PROVIDED ENVIRONMENTAL INFORMATION AND INTERVIEWS

The objective of the interviews is to obtain information concerning RECs in connection with the Site. This information was obtained verbally, as indicated below.

8.1 Interview With Owner Or Representative

PHE interviewed Ms. Sherry Hutchinson with the Public Buildings Service/Laguna Niguel Field Office, and maintenance staff, during the site inspection. According to Ms. Hutchinson, the Site has been used as an office building since the U.S. Government took ownership in 1974.

8.2 Interview With Past Occupants

The Site has been occupied by U.S. Government since 1974 and no past occupants were readily available for interview. Based on Site operations and review of regulatory data, as well as reviews of historical mapping, aerial photographs, and city directories, PHE does not consider this data gap a REC for the Site.

8.3 INTERVIEW WITH ADJACENT PROPERTY OWNERS

Neighboring property owners were not readily available or unwilling to be interviewed during the time of site vicinity reconnaissance. As historical and regulatory records were reviewed, PHE does not consider this data gap a REC for the Site.

8.4 User Provided Information

GSA provided no additional information regarding the Site in association with this Phase I ESA beyond what has already been disclosed in this report.



CHAPTER 9 DEVIATIONS

There were no deletions or deviations from ASTM E 1527-13 with the exception of the following:

- Interviews with previous landowners were not conducted.
- Interviews with neighboring property landowners were not conducted.
- Time gaps of more than 5 years were noted in available historical information.
- Responses to FOIA requests from some local agencies were not received.
- Historical Fire Insurance Maps were unavailable for the Site.

PHE does not believe that the identified deviations impact our ability to render an opinion regarding potential RECs, CRECs, HRECs, BERs, or *de minimis* conditions for the Site.





CHAPTER 10 CONCLUSIONS AND RECOMMENDATIONS

PHE has performed this Phase I ESA in conformance with the scope and limitations of the ASTM Standard Practice for Environmental Site Assessments: Phase I Environmental Site Assessment Process (E 1527-13) for the property located 23731 and 24000 Avila Road, Laguna Niguel, Orange County, California. Any exceptions to, or deletions from, this practice are described in Sections 1.1 and 9 of this report. This assessment has revealed no evidence of recognized environmental conditions in connection with the property except for the following.

10.1 CONCLUSIONS

The Phase I ESA identified the following findings at the Site:

- PHE considers the presence of the existing UST onsite to be a REC. The presence of a UST onsite creates the potential for past or spills or leaks to impact onsite soil and/or groundwater.
- PHE considers the historical use of the site for agricultural purposes to be a REC. The Site was formerly used for agricultural purposes from at least 1930s until the 1960s. The long-time use of the site for agricultural purposes indicates the possibility for pesticides to have been applied at the site historically. The potential for shallow soil contamination resulting from historical pesticide application exists at the Site. However, due to the site's subsequent development, most of the original topsoil associated with the agricultural usage is assumed to have been stripped away and removed, while any remaining soil is located largely beneath impervious cover. However, the absence of soil contamination can only be conclusively determined through sampling.
- PHE considers the use of the several nearby dry-cleaning facilities with reported use(s) of perchloroethylene (PCE) with potential unreported releases to be a REC. Although groundwater flow direction is assumed to be towards the southwest or south-southwest, this has not been confirmed. A release of PCE from this facility could impact groundwater and migrate towards the Site. In addition, PCE is a volatile organic compound, creating the potential for vapor intrusion at the Site as well. Vapors from groundwater contamination have the potential to migrate into the occupied space of the building, creating a health and safety concern. It should also be noted that preferential pathways for vapor migration may not coincide directly with the flow of groundwater, and therefore vapor migration to the site could occur even from properties which may be hydraulically up-gradient.
- PHE considers the exterior areas of grass and soil immediately adjacent to the building to be a REC. The presence of LBP debris (paint chips, etc.) observed on the ground surface in these areas creates the potential for lead to leach into soil, resulting in contamination.
- PHE considers the six previously removed, closed, and remediated petroleum USTs to be HRECs. Six USTs containing petroleum products were formerly located onsite but have been removed. Leaks/releases associated with several of the tanks were observed during removal, but remedial actions have occurred, and all tanks have received formal closure approval from the State of California.
- PHE considers the location of portions of the Site within a flood zone to be a **BER**.
- PHE considers the age of infrastructure and utilities the be a **BER**.
- PHE considers the known presence of asbestos and LBP throughout the interior of the building to be **BERs**.
- PHE considers the reported presence of radon formerly detected at the site to be a **BER**.

December 2019 10-1



10.2 RECOMMENDATIONS

Based on the conclusions outlined above, PHE makes the following recommendations to GSA for consideration with respect to the Site:

- An assessment of groundwater and/or soil vapor should be performed. Consider conducting
 preliminary indoor air, sub-slab, or subsurface soil vapor monitoring. Alternatively, temporary well
 points can be installed at the Site using direct-push technology to sample groundwater as a
 screening tool.
- An assessment of soil around the exterior of the building for lead impacts is recommended. Shallow
 soil samples can be collected by hand and sent for lead analysis as an efficient, inexpensive way to
 perform a preliminary assessment.
- In the event of future Site development, all applicable agencies should be contacted to determine what, if any, requirements need to be met for development within a flood zone.
- Radon retesting within the building is recommended to confirm the presence/absence of radon gas.
- If the future use of the site will include residential use or other child-occupied facilities (e.g., daycare center), it is recommended that an assessment of soil be conducted beforehand. The sampling should include analysis for pesticides, herbicides, and certain pesticide-related metals such as lead and arsenic. The sampling should be conducted in the top two feet of soil and should focus on potential playground areas, residential backyards, or other outdoor areas where children could potentially come into contact with soil.

Otherwise, in the event of any future construction and/or excavation activities at the Site, dust suppression may be necessary during construction activities. Additionally, near-surface soils should be sampled and analyzed for herbicide- and pesticide-related hazardous substances and lead prior to being removed from the Site for any purpose.



10.3 LIMITATIONS

The conclusions of the report are professional opinions based solely upon visual site observations, and interpretations of analyses as described in this report. The opinions presented within this report apply to the site conditions existing at the time of the investigations, and interpretation of current regulations. Therefore, opinions and recommendations provided within this report might not apply to future conditions that may exist at the Site.

The resumes of the environmental assessor who conducted the site reconnaissance and prepared the report and the resume of the environmental professional who oversaw completion of this work are provided in Appendix I. We declare that, to the best of our professional knowledge and belief, we meet the definition of Environmental Professional as defined in 40 CFR 312.10 of this part. We have the specific qualifications based on education, training, and experience to assess a Site of the nature, history, and setting of the Site. We have developed and performed the all appropriate inquiries in general conformance with the standards and practices set forth in 40 CFR Part 312 and attest to the completeness and accuracy of the information contained in this report.

Paul DiPaolo
Report Author/Site Assessor

Report Author/Site Assessor Mr. Paul DiPaolo Technical Reviewer/Environmental Professional

Mr. Christopher Rua, CHMM

Quality Control Coordinator Mr. Brian Whipple, P.E.





CHAPTER 11 REFERENCES

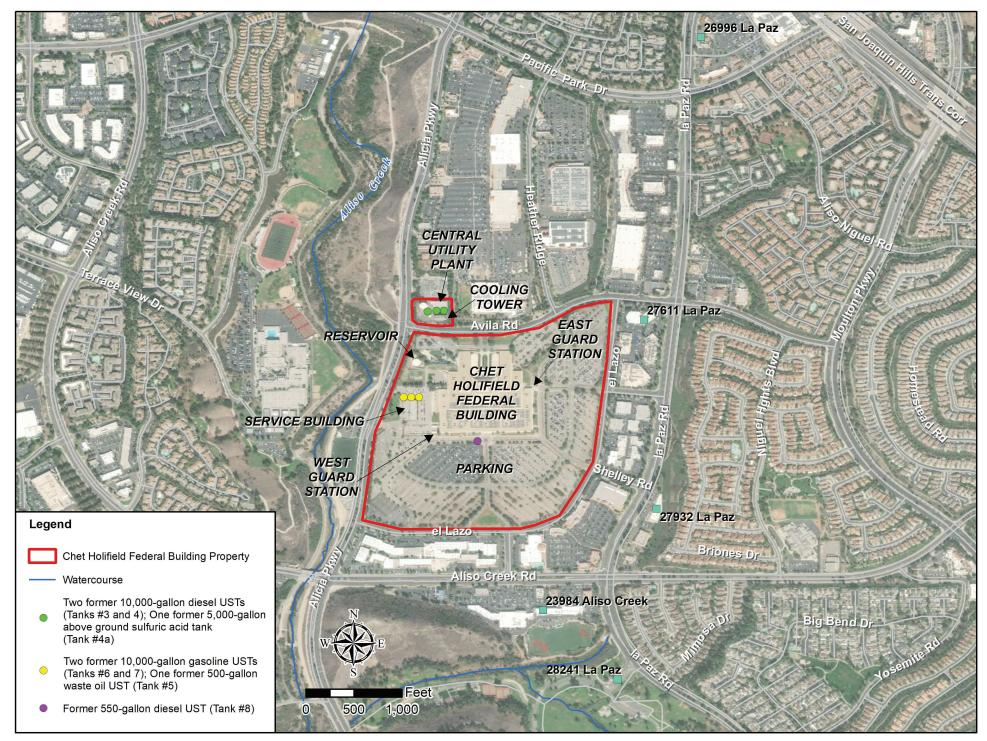
- ASTM International. 2013. Standard Practice for Environmental Site Assessments: Phase I Environmental Site Assessment Process E 1527-13.
- California Department of Water Resources (DWR). Bulletin 118, Interim Update 2016. California's Groundwater. December 22, 2016.
- California Division of Oil, Gas, and Geothermal Resources Online Mapping System. https://maps.conservation.ca.gov/doggr/wellfinder/ [Accessed September 9, 2018]
- California Geological Survey. 2019. 2010 Geologic Map of California Webviewer. http://maps.conservation.ca.gov/cgs/gmc/ [Accessed August 28, 2019]
- California Water Resources Control Board (SWRCB), GeoTracker Tool. California SWRCB, Sacramento, California. http://geotracker.waterboards.ca.gov/ [Accessed August 29, 2018]
- County of Orange, Aliso Creek Map: dated September 30, 2009.
- Environmental Data Resources, Inc. (EDR). 2019a. EDR Environmental Lien and AUL Search, 24000 Avila Road, Laguna Niguel, CA 92677. Inquiry Number 5739100.7. August 02, 2019.
- EDR. 2019b. The EDR Aerial Photo Decade Package, 24000 Avila Road, Laguna Niguel, CA 92677. Inquiry Number 5739100.11. August 05, 2019.
- EDR. 2019c. EDR Historical Topo Map Report with QuadMatch™, 24000 Avila Road, Laguna Niguel, CA 92677. Inquiry Number 5739100.4. August 02,2019.
- EDR. 2019d. Certified Sanborn® Map Report, 24000 Avila Road, Laguna Niguel, CA 92677. Inquiry Number 5739100.3. August 02, 2019.
- EDR. 2019e. The EDR City Directory Image Report, 24000 Avila Road, Laguna Niguel, CA 92677. Inquiry Number 5739100.5. August 07, 2019.
- EDR. 2019f. The EDR Radius Map™ Report with GeoCheck®, 24000D Avila Road, Laguna Niguel, CA 92677. Inquiry Number 5739100.2s. August 05, 2019.
- Federal Emergency Management Agency Federal Emergency Management Agency, Flood Insurance Rate Map, Panel No. 06059C 0437J. December 3, 2009.
- Google Earth. 2018. Distance check of listed sites and wetlands to the Site as compared to the EDR database report. Accessed August 29, 2018.
- Jennings, C.W. and Strand, R.G. 1956. Geologic Map of California, Santa Cruz Sheet. Scale 1:250,000.
- Jonas & Associates and Earth Tech, Inc. 2005. Lead-Based Paint Survey Report & Management Plan for the Chet Holifield Federal Building (CA0521). Prepared for the General Services Administration Safety & Environmental Branch (9PMS). December 30, 2005.
- KMA Architecture and HDR. 2019. Feasibility Study and Seismic Analysis. Final Submittal. May 22, 2019.
- Laguna Niguel Planning Department, City of Laguna Niguel Official Zoning Map. February 23, 2012.
- National Pipeline Mapping System (NPMS) Interactive Mapping System. https://pvnpms.phmsa.dot.gov/PublicViewer/ [Accessed September 9, 2018]



- Orange County Health Care Agency, 1995, Completion of Corrective Action, Chet Holifield Federal Building, 24000 Avila Road, Laguna Niguel, California: dated July 29, 1993.
- South Coast Air Quality Management District, Facility Information Detail database. http://www3.aqmd.gov/webappl/fim/prog/search.aspx [Accessed September 9, 2018]
- Tectonics. 2017. Asbestos A-E/Environmental Study. Chet Holifield Federal Building Asbestos Removal/Stabilization Project. 24000 Avila Road, Laguna Niguel, CA. 100% Submittal. CA0521SS. 31 May 2017.
- TPE Environmental, 1990. Report of Results for Monitoring Well Installations, Sampling and Analysis, Laguna Niguel Regional Park Maintenance Yard, 28241 La Paz Road, South Laguna, California.
- TTMS, Inc., 1993, Additional Limited Subsurface Soil and Groundwater Investigation, Chet Holifield Federal Building, 24000 Avila Road, Laguna Niguel, California: dated July 29, 1993.
- TTMS, Inc., 1994, Groundwater Sampling Results and Closure Request, Chet Holifield Federal Building, 24000 Avila Road, Laguna Niguel, California: dated August 8, 1994.
- USDA Natural Resources Conservation Service (NRCS). 2018. Web Soil Survey. USDA: Washington, DC. http://websoilsurvey.nrcs.usda.gov/app/ [Accessed August 29, 2018].
- United States Fish and Wildlife Service (USFWS). 2018. National Wetland Inventory Mapper: Data Download. US Fish and Wildlife Service: Washington, DC. www.fws.gov/wetlands/Wetlands-Mapper.html [Accessed August 29, 2018]



Figures



Chet Holifield Federal Building Property



Appendix A Phase I ESA Site Photographs





Photo 1. Southwest view of basketball courts on southwest portion of Site.



Photo 2. Northwest view of Goodwill donation drop-off on southern portion of the Site.





Photo 3. South view near southeast corner of Site from abandoned parking area.



Photo 4. North view of Site from south eastern parking area.





Photo 5. Northeast view looking towards landscaping staging area on northeast portion of the Site.



Photo 6. Northeast view of landscaping staging area.





Photo 7. West view of landscaping staging area.



Photo 8. West view of landscaping staging area.





Photo 9. South view of landscaping staging area.



Photo 10. South view of landscaping staging area.





Photo 11. South view of east parking area on northeast corner of the Site.



Photo 12. East view of main line back flow preventer on eastern portion of the Site.





Photo 13. South view of parking area from eastern portion of the Site.



Photo 14. Flaking paint on southeast side of CHFB.





Photo 15. Flaking paint on east side of CHFB.



Photo 16. Flaking paint on east side of CHFB.





Photo 17. Northeast view of upper parking area on northeast corner of the Site.




Photo 18. South view of CHFB from upper parking area on northeastern corner of the Site.





Photo 19. West view of stressed vegetation on northern portion of Site.



Photo 20. West view of air vent from underground tunnel connecting CHFB to adjacent parcel.





Photo 21. Southeast view of rooftop from north portion of the Site.




Photo 22. South view of CHFB from north portion of the Site.





Photo 23. North view of backflow preventer from northwest end of the Site.



Photo 24. East view of parking lot and CHFB from upper western parking area.





Photo 25. North view of Central Utility Plant from northern portion of the Site.



Photo 26. East view of loading dock and storage lots from western end of the Site.





Photo 27. South view of loading dock and storage lots from northwest corner of the Site.




Photo 28. East view of water storage tank from western end of the Site.





Photo 29. Abandoned DI water tanks in basement of CHFB on southwestern corner.




Photo 30. Basement view on southwestern corner of CHFB.





Photo 31. Air handling unit in southwest basement of CHFB.



Photo 32. Boilers at Central Utility Plant.





Photo 33. Cooling tower at Central Utility Plant.




Photo 34. East view of basement from southeastern corner of CHFB.





Photo 35. Day tank associated with generator in southeastern corner of CHFB basement.



Photo 36. Northeast view of underground storage tank on southern end of the CHFB.



Appendix B Environmental Data Resources, Inc. Report with GeoCheck

December 2019 В-1

Chet Hollifield Federal Building

24000 Avila Road Laguna Niguel, CA 92677

Inquiry Number: 5739100.2s

August 05, 2019

The EDR Radius Map™ Report with GeoCheck®



6 Armstrong Road, 4th floor Shelton, CT 06484 Toll Free: 800.352.0050 www.edrnet.com

TABLE OF CONTENTS

SECTION	PAGE
Executive Summary	ES1
Overview Map.	2
Detail Map.	3
Map Findings Summary	4
Map Findings.	
Orphan Summary.	
Government Records Searched/Data Currency Tracking	GR-1
GEOCHECK ADDENDUM	
Physical Setting Source Addendum	A-1
Physical Setting Source Summary	A-2
Physical Setting SSURGO Soil Map	A-5
Physical Setting Source Map	A-14
Physical Setting Source Map Findings.	A-16
Physical Setting Source Records Searched	PSGR-1

Thank you for your business.
Please contact EDR at 1-800-352-0050
with any questions or comments.

Disclaimer - Copyright and Trademark Notice

This Report contains certain information obtained from a variety of public and other sources reasonably available to Environmental Data Resources, Inc. It cannot be concluded from this Report that coverage information for the target and surrounding properties does not exist from other sources. NO WARRANTY EXPRESSED OR IMPLIED, IS MADE WHATSOEVER IN CONNECTION WITH THIS REPORT. ENVIRONMENTAL DATA RESOURCES, INC. SPECIFICALLY DISCLAIMS THE MAKING OF ANY SUCH WARRANTIES, INCLUDING WITHOUT LIMITATION, MERCHANTABILITY OR FITNESS FOR A PARTICULAR USE OR PURPOSE. ALL RISK IS ASSUMED BY THE USER. IN NO EVENT SHALL ENVIRONMENTAL DATA RESOURCES, INC. BE LIABLE TO ANYONE, WHETHER ARISING OUT OF ERRORS OR OMISSIONS, NEGLIGENCE, ACCIDENT OR ANY OTHER CAUSE, FOR ANY LOSS OF DAMAGE, INCLUDING, WITHOUT LIMITATION, SPECIAL, INCIDENTAL, CONSEQUENTIAL, OR EXEMPLARY DAMAGES. ANY LIABILITY ON THE PART OF ENVIRONMENTAL DATA RESOURCES, INC. IS STRICTLY LIMITED TO A REFUND OF THE AMOUNT PAID FOR THIS REPORT. Purchaser accepts this Report "AS IS". Any analyses, estimates, ratings, environmental risk levels or risk codes provided in this Report are provided for illustrative purposes only, and are not intended to provide, nor should they be interpreted as providing any facts regarding, or prediction or forecast of, any environmental risk for any property. Only a Phase I Environmental Site Assessment performed by an environmental professional can provide information regarding the environmental risk for any property. Additionally, the information provided in this Report is not to be construed as legal advice.

Copyright 2019 by Environmental Data Resources, Inc. All rights reserved. Reproduction in any media or format, in whole or in part, of any report or map of Environmental Data Resources, Inc., or its affiliates, is prohibited without prior written permission.

EDR and its logos (including Sanborn and Sanborn Map) are trademarks of Environmental Data Resources, Inc. or its affiliates. All other trademarks used herein are the property of their respective owners.

EXECUTIVE SUMMARY

A search of available environmental records was conducted by Environmental Data Resources, Inc (EDR). The report was designed to assist parties seeking to meet the search requirements of EPA's Standards and Practices for All Appropriate Inquiries (40 CFR Part 312), the ASTM Standard Practice for Environmental Site Assessments (E 1527-13), the ASTM Standard Practice for Environmental Site Assessments for Forestland or Rural Property (E 2247-16), the ASTM Standard Practice for Limited Environmental Due Diligence: Transaction Screen Process (E 1528-14) or custom requirements developed for the evaluation of environmental risk associated with a parcel of real estate.

TARGET PROPERTY INFORMATION

ADDRESS

24000 AVILA ROAD LAGUNA NIGUEL, CA 92677

COORDINATES

Latitude (North): 33.5600710 - 33° 33' 36.25" Longitude (West): 117.7133570 - 117° 42' 48.08"

Universal Tranverse Mercator: Zone 11 UTM X (Meters): 433783.2 UTM Y (Meters): 3713414.2

Elevation: 194 ft. above sea level

USGS TOPOGRAPHIC MAP ASSOCIATED WITH TARGET PROPERTY

Target Property Map: 5641316 SAN JUAN CAPISTRANO, CA

Version Date: 2012

West Map: 5641300 LAGUNA BEACH, CA

Version Date: 2012

AERIAL PHOTOGRAPHY IN THIS REPORT

Portions of Photo from: 20140515, 20140514, 20140603

Source: USDA

Target Property Address: 24000 AVILA ROAD LAGUNA NIGUEL, CA 92677

MAP ID	SITE NAME	ADDRESS	DATABASE ACRONYMS	RELATIVE ELEVATION	DIST (ft. & mi.) DIRECTION
A1	ONE SOURCE ENERGY	24000 AVILA RD	HAZNET		TP
A2	CHET HOLIFIELD BUILD	24000 AVILA RD	RGA LUST		TP
A3	CHET HOLIFIELD FEDER	24000 AVILA RD STE 4	HAZNET		TP
A4	CHET HOLIFIELD BUILD	24000 AVILA	FINDS		TP
A5	CHET HOLIFIELD BUILD	24000 AVILA RD	LUST		TP
A6	ISS ENERGY SERVICES,	24000 AVILA RD	HAZNET		TP
A7	GENERAL SERVICES ADM	2400 AVILA RD	HAZNET		TP
A8	CHET HOLIFIELD FEDER	24000 AVILA RD	UST		TP
A9		24000 AVILA RD STE 4	AST		TP
A10	ABM INDUSTRIES INC	24000 AVILA RD	HAZNET		TP
A11	CHET HOLLIFIELD FEDE	24000 AVILA RD 4100	SWEEPS UST		TP
A12	CHET HOLIFIELD BUILD	24000 AVILA	RGA LUST		TP
A13	USGSA CHET HOLIFIELD	24000 AVILA RD	RCRA-SQG, LUST, HIST UST, CA FID UST, FINDS, ECH	0,	TP
A14	CHET HOLIFIELD FEDER	24000 AVILA RD	LUST, AST, CERS HAZ WASTE, HIST UST, CERS TANK	S,	TP
A15	INTERNAL REVENUE SER	24000 AVILA RD, WARE	HAZNET		TP
B16	G S A LAGUNA NIGUEL	UNKNOWN	CERS	Lower	1 ft.
B17	G S A LAGUNA NIGUEL	UNKNOWN	FINDS	Lower	1 ft.
C18	UNIVISION BIRTCHER B	27632 EL LAZO RD BLD	HAZNET	Lower	56, 0.011, NE
C19	QPC FIBER OPTIC LLC	27612 EL LAZO	FINDS, ECHO	Lower	84, 0.016, NE
C20	QPC FIBER OPTIC LLC	27612 EL LAZO	RCRA NonGen / NLR	Lower	84, 0.016, NE
C21	UNIVISION	27632 EL LAZO	UST	Lower	101, 0.019, NE
D22	INTERFACE ASSOCIATES	27752 EL LAZO RD	HAZNET, CERS	Lower	114, 0.022, East
D23	INTERFACE ASSOCIATES	27752 EL LAZO	HAZNET	Lower	114, 0.022, East
D24	INTERFACE ASSOCIATES	27722 EL LAZO	CERS HAZ WASTE, CERS	Lower	207, 0.039, East
D25	INTERFACE CATHETER S	27722 EL LAZO	RCRA NonGen / NLR	Lower	207, 0.039, East
D26	AMORPHOUS TECHNOGIES	27722 EL LAZO ROAD	HAZNET	Lower	207, 0.039, East
D27	INTERFACE CATHETER S	27722 EL LAZO RD.	RCRA NonGen / NLR	Lower	207, 0.039, East
D28	INTERFACE CATHETER S	27722 EL LAZO	FINDS, ECHO	Lower	207, 0.039, East
D29	INTERFACE CATHETER S	27722 EL LAZO	HAZNET	Lower	207, 0.039, East
D30	INTERFACE CATHETER S	27722 EL LAZO RD.	FINDS, ECHO	Lower	207, 0.039, East
D31	INTERFACE CATHETER S	27722 EL LAZO	HAZNET	Lower	207, 0.039, East
D32	MINUTEMAN PRESS	24051 SHELLEY RD	HAZNET	Lower	236, 0.045, ESE
E33	24-HOUR FITNESS/ CLU	27921 S LA PAZ RD	FINDS	Lower	249, 0.047, SSE
E34	24-HOUR FITNESS/ CLU	27921 S LA PAZ RD	CERS	Lower	249, 0.047, SSE
E35	AVILA'S EL RANCHITO	27941 LA PAZ RD STE	CERS	Lower	249, 0.047, SSE
E36	ORCHARD SUPPLY HARDW	27921 LA PAZ RD	HAZNET	Lower	249, 0.047, SSE
D37	BIRTCHER NIGUEL	27841 LA PAZ RD	HAZNET	Lower	325, 0.062, ESE
D38	BIRTCHER NIGUEL	27841 LA PAZ RD	HAZNET	Lower	325, 0.062, ESE
D39	ITOP LA MONTE ACADEM	27841 LA PAZ RD	FINDS	Lower	325, 0.062, ESE

Target Property Address: 24000 AVILA ROAD LAGUNA NIGUEL, CA 92677

MAP	•			RELATIVE	DIST (ft. & mi.)
ID	SITE NAME	ADDRESS	DATABASE ACRONYMS	ELEVATION	DIRECTION
D40	LAGUNA NIGUEL CITY -	27801 LA PAZ	FINDS	Lower	370, 0.070, ESE
D41	LAGUNA NIGUEL CITY -	27801 LA PAZ ROAD	NPDES, CIWQS	Lower	370, 0.070, ESE
D42	LAGUNA NIGUEL MS4	27821 LA PAZ RD	WDS	Lower	381, 0.072, ESE
D43	DELPHI COMPONENTS IN	27721 A LA PAZ ROAD	HAZNET	Lower	382, 0.072, East
F44	KOHLS DEPT STORES	27380 HEATHER RIDGE	CIWQS	Higher	430, 0.081, NNE
F45	KOHL'S DEPARTMENT ST	27380 HEATHER RIDGE	HAZNET	Higher	430, 0.081, NNE
F46	KOHL'S DEPARTMENT ST	27380 HEATHER RIDGE	RCRA NonGen / NLR	Higher	430, 0.081, NNE
F47	KOHL'S DEPARTMENT ST	27380 HEATHER RIDGE	FINDS, ECHO	Higher	430, 0.081, NNE
G48	THE TORO COMPANY	27671 LA PAZ	HAZNET	Lower	442, 0.084, ENE
G49	THE TORO CO	27671 LA PAZ	RCRA NonGen / NLR, FINDS, ECHO	Lower	442, 0.084, ENE
G50	CHAPLIN WALTERS INTE	27671 LA PAZ RD	HAZNET	Lower	442, 0.084, ENE
G51	JAMES HARDIE IRRIGAT	27671 LA PAZ RD	EMI	Lower	442, 0.084, ENE
C52	IMAGYN MEDICAL INC	27651 LA PAZ RD	HAZNET	Lower	460, 0.087, NE
H53	BP WEST COAST PRODUC	27491 LA PAZ RD	HAZNET	Lower	478, 0.091, NE
H54	ARCO #5907	27491 LA PAZ RD	UST	Lower	478, 0.091, NE
H55	ARCO FACILITY NO 059	27491 LA PAZ RD	RCRA-SQG, FINDS, ECHO	Lower	478, 0.091, NE
H56	ARCO PRODUCTS COMPAN	27491 LA PAZ	HAZNET	Lower	478, 0.091, NE
H57	ARCO LAGUNA NIGUEL C	27491 LA PAZ RD	FINDS, ECHO	Lower	478, 0.091, NE
H58	ARCO LAGUNA NIGUEL C	27491 LA PAZ RD	RCRA NonGen / NLR	Lower	478, 0.091, NE
H59	ARCO LAGUNA NIGUEL C	27491 LA PAZ RD	CERS HAZ WASTE, CERS TANKS, HAZNET, CERS	Lower	478, 0.091, NE
H60	BP WEST COAST PRODUC	27491 LA PAZ RD	HAZNET	Lower	478, 0.091, NE
H61	HOME DEPOT 1077	27401 LAPAZ RD	HAZNET	Lower	493, 0.093, NE
H62	HOMEBASE #83	27401 LA PAZ	HAZNET	Lower	493, 0.093, NE
H63	HOME DEPOT USA INC H	27401 LA PAZ RD	RCRA-SQG, CERS HAZ WASTE, HAZNET, CERS	Lower	493, 0.093, NE
H64	HOME DEPOT USA INC H	27401 LA PAZ RD	FINDS, ECHO	Lower	493, 0.093, NE
E65	RALPHS GROCERY #34	27871 LA PAZ ROAD	FINDS	Lower	509, 0.096, SE
E66	PARTY CITY CORP DBA	27871 LA PAZ ROAD	RCRA NonGen / NLR	Lower	509, 0.096, SE
E67	PARTY CITY CORP DBA	27871 LA PAZ ROAD	FINDS, ECHO	Lower	509, 0.096, SE
E68	RALPHS GROCERY #34	27871 LA PAZ RD	HAZNET	Lower	509, 0.096, SE
F69	WALMART #2206	27470 ALICIA PKWY	FINDS, ECHO	Higher	538, 0.102, North
F70	WAL MART # 2206	27470 ALICIA PKWY	UST	Higher	538, 0.102, North
F71	BP SOLAR	27470 ALICIA PKWY	EDR Hist Auto	Higher	538, 0.102, North
F72	WALMART #2206	27470 ALICIA PKWY	RCRA-SQG, AST, CERS HAZ WASTE, CERS TANKS, H	AZNETḤigher	538, 0.102, North
F73	ROHM BUILDING & DEVE	27470 ALICIA PKWY.	FINDS, ECHO	Higher	538, 0.102, North
F74	WAL-MART STORE #2206	27470 ALICIA PKWY	HAZNET	Higher	538, 0.102, North
F75	ROHM BUILDING & DEVE	27470 ALICIA PKWY	RCRA NonGen / NLR	Higher	538, 0.102, North
F76	ROHM BUILDING & DEVE	27470 ALICIA PKWY.	RCRA NonGen / NLR	Higher	538, 0.102, North
E77	SEA BREEZE CLEANERS	27901 LA PAZ RD STE	CERS HAZ WASTE, HAZNET, CERS	Lower	541, 0.102, SE
E78	SEA BREEZE CLEANERS/	27901 LA PAZ RD STE	FINDS, ECHO	Lower	541, 0.102, SE

Target Property Address: 24000 AVILA ROAD LAGUNA NIGUEL, CA 92677

MAP ID	SITE NAME	ADDRESS	DATABASE ACRONYMS	RELATIVE ELEVATION	DIST (ft. & mi.) DIRECTION
E79	SEA BREEZE CLEANERS/	27901 LA PAZ RD STE	RCRA NonGen / NLR	Lower	541, 0.102, SE
E80	CELEBRITY II CLEANER	27901 LA PAZ RD SUIT	DRYCLEANERS	Lower	541, 0.102, SE
E81	CELEBRITY II CLEANER	27901 LA PAZ RD STE	HAZNET	Lower	541, 0.102, SE
E82	LIDO CLEANERS, MICHA	27901 LA PAZ RD SUIT	DRYCLEANERS	Lower	541, 0.102, SE
E83	LIDO CLEANERS, JSMI	27901 LA PAZ RD SUIT	DRYCLEANERS	Lower	541, 0.102, SE
E84	LIDO CLEANERS	27901 LA PAZ RD STE	HAZNET	Lower	541, 0.102, SE
E85	PARS CLEANERS	27901 LA PAZ RD	EDR Hist Cleaner	Lower	541, 0.102, SE
E86	LIDO CLEANERS, OAK L	27901 LA PAZ RD STE	DRYCLEANERS	Lower	541, 0.102, SE
E87	LAGUNA NIGUEL DENTAL	27901 LA PAZ RD STE	FINDS, ECHO	Lower	541, 0.102, SE
E88	LAGUNA NIGUEL DENTAL	27901 LA PAZ RD STE	RCRA NonGen / NLR	Lower	541, 0.102, SE
E89	LAGUNA NIGUEL DENTAL	27901 LA PAZ RD STE	HAZNET	Lower	541, 0.102, SE
E90	SEA BREEZE CLEANERS/	27901 LA PAZ RD STE	DRYCLEANERS, HAZNET	Lower	541, 0.102, SE
E91	SEABREEZE CLEANERS	27901 LA PAZ RD STE	DRYCLEANERS	Lower	541, 0.102, SE
E92	LIDO CLEANERS	27901 LA PAZ RD STE	DRYCLEANERS	Lower	541, 0.102, SE
C93	BIRTCHER NIGUEL FACI	27611 LA PAZ RD	LUST, HIST CORTESE, CERS	Lower	558, 0.106, ENE
C94	BIRTCHER NIGUEL CORP	27611 LA PAZ RD	RGA LUST	Lower	558, 0.106, ENE
C95	INTERTEK TESTING SER	27611 LA PAZ RD STE	HAZNET	Lower	558, 0.106, ENE
C96	BIRTCHER NIGUEL CORP	27611 LA PAZ RD	LUST	Lower	558, 0.106, ENE
C97	BIRTCHER NIGUEL CORP	27611 LA PAZ	RGA LUST	Lower	558, 0.106, ENE
C98	INTERTEK TESTING SER	27611 LA PAZ RD STE	HAZNET	Lower	558, 0.106, ENE
C99	BIRTCHER	27611 LA PAZ RD	UST, SWEEPS UST	Lower	558, 0.106, ENE
C100	BIRTCHER	27611 LA PAZ RD	CA FID UST	Lower	558, 0.106, ENE
C101	BIRTCHER NIGUEL FACI	27611 LA PAZ RD	RGA LUST	Lower	558, 0.106, ENE
C102	BIRTCHER NIGUEL CORP	27611 LA PAZ	FINDS	Lower	558, 0.106, ENE
E103		27932 LA PAZ DR.	CHMIRS	Lower	582, 0.110, SE
H104	MOULTON NIGUEL WATER	27500 LA PAZ	CERS	Lower	582, 0.110, NE
H105	MOULTON NIGUEL WD DR	27500 LA PAZ	FINDS, ECHO	Lower	582, 0.110, NE
H106	MOULTON NIGUEL WD DR	27500 LA PAZ	CERS	Lower	582, 0.110, NE
H107	MOULTON NIGUEL WATER	27500 LA PAZ	FINDS	Lower	582, 0.110, NE
H108	MOULTON NIGUEL WATER	27500 LA PAZ ROAD	ENF, WDS, CIWQS	Lower	582, 0.110, NE
H109	MOULTON NIGUEL WD DR	27500 LA PAZ ROAD	NPDES, CIWQS	Lower	582, 0.110, NE
H110	MOULTON NIGUEL WD-HY	27500 LA PAZ RD	WDS	Lower	582, 0.110, NE
I111	LAGUNA NIGUEL DENTIS	23876 ALISO CREEK	HAZNET	Lower	583, 0.110, South
I112	ALISO CREEK PRINTING	23862 ALISO CREEK RD	HAZNET	Lower	583, 0.110, SSW
I113	WHOLE FOODS MARKET #	23932 ALISO CREEK RO	FINDS, ECHO	Lower	585, 0.111, South
l114	MRS GOOCH'S NATURAL	23932 ALISO CREEK RD	CERS HAZ WASTE, HAZNET, CERS	Lower	585, 0.111, South
I115	MRS GOOCH'S NATURAL	23932 ALISO CREEK RD	RCRA NonGen / NLR	Lower	585, 0.111, South
I116	TAKE SIXTY ONE HOUR	23952 ALISO CREEK RD	HAZNET	Lower	585, 0.111, South
I117	TAKE SIXTY ONE HOUR	23952 ALISO CREEK RD	RCRA-SQG, FINDS, ECHO	Lower	585, 0.111, South

Target Property Address: 24000 AVILA ROAD LAGUNA NIGUEL, CA 92677

Click O	I Map ID to see Iuli detail.				
MAP ID	SITE NAME	ADDRESS	DATABASE ACRONYMS	RELATIVE ELEVATION	DIST (ft. & mi.) DIRECTION
l118	VILLAGE ONE HOUR CLE	23984 ALISO CREEK RD	RCRA-SQG, FINDS, ECHO, DRYCLEANERS, HAZNET	Lower	586, 0.111, South
I119	VILLAGE CLEANERS	23984 ALISO CREEK ST	DRYCLEANERS	Lower	586, 0.111, South
I120	VILLAGE 1-HOUR CLEAN	23984 ALISO CREEK RD	DRYCLEANERS	Lower	586, 0.111, South
l121	VILLAGE 1 HR CLEANER	23984 ALISO CREEK RD	DRYCLEANERS	Lower	586, 0.111, South
I122	VILLAGE 1 HR CLEANER	23984 ALISO CREEK RD	DRYCLEANERS	Lower	586, 0.111, South
I123	VILLAGE 1-HOUR CLEAN	23984 ALISO CREEK RD	EMI	Lower	586, 0.111, South
I124	VILLAGE ONE HOUR CLE	23984 ALISO CREEK RD	HAZNET	Lower	586, 0.111, South
I125	VILLAGE 1-HR CLEANER	23984 ALISO CREEK RD	EDR Hist Cleaner	Lower	586, 0.111, South
E126		27935 LAPAZ ROAD	ERNS	Lower	633, 0.120, SE
J127	Y S CLEANERS	27932 LA PAZ RD SUIT	DRYCLEANERS	Lower	651, 0.123, SE
J128	Y S CLEANERS	27932 LA PAZ RD SUIT	HAZNET	Lower	651, 0.123, SE
J129	Y S CLEANERS	27932 LA PAZ RD SUIT	DRYCLEANERS	Lower	651, 0.123, SE
J130	Y S CLEANERS, SUNG W	27932 LA PAZ RD 'E'	EMI	Lower	651, 0.123, SE
J131	BROTHERS CLEANERS	27932 LA PAZ RD STE	FINDS, ECHO	Lower	651, 0.123, SE
J132	M SONIA TAPIA DDS	27932 LA PAZ ROAD SU	HAZNET	Lower	651, 0.123, SE
J133	Y S CLEANERS	27932 LA PAZ RD	EDR Hist Cleaner	Lower	651, 0.123, SE
J134	BROTHERS' CLEANERS	27932 LA PAZ RD SUIT	DRYCLEANERS	Lower	651, 0.123, SE
J135	BROTHERS CLEANERS	27932 LA PAZ RD STE	RCRA NonGen / NLR	Lower	651, 0.123, SE
J136	BROTHERS CLEANERS	27932 LA PAZ RD STE	DRYCLEANERS	Lower	651, 0.123, SE
J137	Y S CLEANERS, SUNG W	27932 LA PAZ RD STE	DRYCLEANERS	Lower	651, 0.123, SE
K138		27430 ALICIA PKWY	CHMIRS	Higher	719, 0.136, NNW
K139	CIRCLE K STORES INC.	27430 ALICIA PKWY	FINDS, ECHO	Higher	719, 0.136, NNW
K140	MOBIL CORPORATION	27430 ALICIA PKWY	EDR Hist Auto	Higher	719, 0.136, NNW
K141	CIRCLE K STORE #2709	27430 ALICIA PKWY	RCRA NonGen / NLR	Higher	719, 0.136, NNW
K142	EXXONMOBIL OIL CORP	27430 ALICIA PKWY	HAZNET	Higher	719, 0.136, NNW
K143	CIRCLE K STORE #2709	27430 ALICIA PKWY	HAZNET	Higher	719, 0.136, NNW
K144	CIRCLE K STORES INC.	27430 ALICIA PKWY	UST	Higher	719, 0.136, NNW
K145		27430 ALICIA PARKWAY	CHMIRS	Higher	719, 0.136, NNW
K146		27430 ALICIA PKWY (M	CHMIRS	Higher	719, 0.136, NNW
K147	CIRCLE K STORES INC.	27430 ALICIA PKWY	CERS HAZ WASTE, CERS TANKS, CHMIRS, CERS	Higher	719, 0.136, NNW
E148	WALGREENS #6975	27982 LA PAZ RD	CERS HAZ WASTE, HAZNET	Lower	744, 0.141, SE
E149	WALGREENS #6975	27982 LA PAZ RD	RCRA-LQG	Lower	744, 0.141, SE
E150	WALGREEN STORN NO 69	27982 LA PAZ RD	CIWQS	Lower	744, 0.141, SE
E151	WALGREENS #6975	27982 LA PAZ RD	FINDS, ECHO	Lower	744, 0.141, SE
E152		LA PAZ RD 547' N/ALL	CHMIRS	Lower	744, 0.141, SE
153	SOUTHERN CALIFORNIA	27600 ALICIA PKWY	HAZNET	Lower	759, 0.144, SW
K154	VISTA PAINT #49	27450 ALICIA PKWY	FINDS, ECHO	Higher	786, 0.149, North
K155	SCE NIGUEL SUBSTATIO	27450 ALICIA PKWY	CERS HAZ WASTE, HAZNET, CERS	Higher	786, 0.149, North
K156	VISTA PAINT CORPORAT	27450 ALICIA PKWY	RCRA NonGen / NLR	Higher	786, 0.149, North

Target Property Address: 24000 AVILA ROAD LAGUNA NIGUEL, CA 92677

MAP ID	SITE NAME	ADDRESS	DATABASE ACRONYMS	RELATIVE ELEVATION	DIST (ft. & mi.) DIRECTION
H157	ORANGE COUNTY FIRE A	24241 AVILA RD	CERS	Lower	883, 0.167, ENE
K158		EXXON MOBILE, 27430	CHMIRS	Higher	898, 0.170, NNW
L159	MCDONALD'S #11563	27331 LA PAZ RD	CERS	Lower	1074, 0.203, NE
M160		28022 LAPAZ RD	ERNS	Lower	1107, 0.210, SSE
M161	CARL'S JR. #1100766	28022 LA PAZ RD	CHMIRS, CERS	Lower	1107, 0.210, SSE
M162	ALISO VIEJO ANIMAL H	24038 ALISO CREEK RD	HAZNET	Higher	1135, 0.215, SE
L163	PEI WEI ASIAN DINER,	27321 LA PAZ RD STE	CERS	Lower	1268, 0.240, NNE
N164	VONS STORE NO 2508	27320 ALICIA PKWY	RCRA-LQG, FINDS, ECHO	Higher	1275, 0.241, North
N165	2508 VONS A SAFEWAY	27320 ALICIA PKWY	FINDS	Higher	1275, 0.241, North
N166	VONS STORE #2508	27320 ALICIA PKWY	HAZNET	Higher	1275, 0.241, North
N167	2508 VONS A SAFEWAY	27320 ALICIA PKWY	CERS HAZ WASTE, CHMIRS, HAZNET, CERS	Higher	1275, 0.241, North
M168	THOMAS MARSHALL	28136 BLUEBELL DR	HAZNET	Lower	1313, 0.249, SE
M169	FRANK SARKEES	28131 CAMELLIA COURT	RCRA NonGen / NLR	Lower	1403, 0.266, SE
O170	ALISO NIGUEL HIGH SC	28000 WOLVERINE WAY	CERS HAZ WASTE, CERS	Lower	1449, 0.274, WNW
0171	CAPISTRANO USD/ALISO	28000 WOLVERINE WAY	RCRA NonGen / NLR	Lower	1449, 0.274, WNW
P172	COSTCO WHOLESALE #69	27220 HEATHER RIDGE	CERS HAZ WASTE, CERS TANKS, CHMIRS, CERS	Higher	1563, 0.296, North
P173	COSTCO WHOLESALE NO	27220 HEATHER RIDGE	RCRA-LQG, UST, FINDS, ECHO, HAZNET	Higher	1563, 0.296, North
174	CORONA DELMAR SHELL	24 BELVEDERE	EDR Hist Auto	Higher	1583, 0.300, WSW
Q175	LA PAZ CLEANERS	27261-C LA PAZ ROAD	CPS-SLIC, CERS	Higher	1767, 0.335, NNE
N176	HOBBY LOBBY	27200 ALICIA PKWY	CERS HAZ WASTE	Higher	1785, 0.338, North
N177	HOBBY LOBBY STORES I	27200 ALICIA PKWY	RCRA NonGen / NLR	Higher	1785, 0.338, North
Q178	PETCO STORE #5115	27281 LA PAZ RD STE	RCRA NonGen / NLR	Lower	1787, 0.338, NNE
Q179	SPROUTS FARMERS MARK	27271 LA PAZ RD	RCRA NonGen / NLR	Lower	1838, 0.348, NNE
Q180	SPROUTS FARMERS MARK	27271 LA PAZ RD	CERS HAZ WASTE, CERS	Lower	1838, 0.348, NNE
Q181	BANFIELD PET HOSPITA	27261 LA PAZ RD #H	RCRA NonGen / NLR	Lower	1888, 0.358, NNE
Q182	SPARKLING CLEANERS	27261 LA PAZ RD #C	DRYCLEANERS	Lower	1888, 0.358, NNE
Q183	SALLY BEAUTY SUPPLIE	27261 LA PAZ RD STE	RCRA NonGen / NLR	Lower	1888, 0.358, NNE
Q184	SALLY BEAUTY SUPPLY	27261 LA PAZ RD STE	CERS HAZ WASTE	Lower	1888, 0.358, NNE
Q185	SPARKLING CLEANERS	27261 LA PAZ RD STE	DRYCLEANERS	Lower	1888, 0.358, NNE
Q186	SPARKLING CLEANERS	27261 LA PAZ RD STE	RCRA NonGen / NLR	Lower	1888, 0.358, NNE
Q187	SPARKING CLEANERS, M	27261 LA PAZ RD #C	DRYCLEANERS	Lower	1888, 0.358, NNE
Q188	SPARKLING CLEANERS	27261 LA PAZ RD	EDR Hist Cleaner	Lower	1888, 0.358, NNE
Q189	SPARKLING CLEANERS	27261 LA PAZ RD #C	DRYCLEANERS	Lower	1888, 0.358, NNE
Q190	CVS PHARMACY #9924	27251 LA PAZ RD	CERS HAZ WASTE, HAZNET	Lower	1939, 0.367, NNE
Q191	CVS PHARMACY #9924	27251 LA PAZ RD	RCRA-LQG	Lower	1939, 0.367, NNE
R192	BATH & BODY WORKS #1	27150 ALICIA PKWY ST	CERS HAZ WASTE, HAZNET	Higher	1948, 0.369, North
R193	BATH & BODY WORKS #1	27150 ALICIA PKWY ST	RCRA NonGen / NLR	Higher	1948, 0.369, North
Q194	OSO NIGUEL HEALTHCAR	27231 LA PAZ RD	RCRA-SQG, FINDS, ECHO	Lower	2040, 0.386, NNE
S195	BOROWSKI, LINDA	24192 MIMOSA DRIVE	RCRA NonGen / NLR	Higher	2052, 0.389, SSE

Target Property Address: 24000 AVILA ROAD LAGUNA NIGUEL, CA 92677

	Timap 12 to oco rail dotail.				
MAP ID	SITE NAME	ADDRESS	DATABASE ACRONYMS	RELATIVE ELEVATION	DIST (ft. & mi.) DIRECTION
T196	ALISO CREEK SHELL #1	27882 ALISO CREEK RD	UST	Higher	2175, 0.412, WSW
T197	ALISO CREEK SHELL #1	27882 ALISO CREEK RD	CERS HAZ WASTE, CERS TANKS, HAZNET, CERS	Higher	2175, 0.412, WSW
T198	ALISO CREEK SHELL DB	27882 ALISO CREEK RD	RCRA NonGen / NLR	Higher	2175, 0.412, WSW
R199	OLD NAVY 5536	27130 ALICIA PKWY	RCRA NonGen / NLR	Higher	2228, 0.422, North
T200	HM FOR AGED PROTESTA	3 PURSUIT	ENVIROSTOR	Higher	2231, 0.423, WSW
U201	PARTY CITY CORPORATI	27110 ALICIA PKWY	RCRA NonGen / NLR	Higher	2323, 0.440, North
U202	PARTY CITY #751 LAGU	27110 ALICIA PKWY	CERS HAZ WASTE, HAZNET, CERS	Higher	2323, 0.440, North
V203	AT&T CALIFORNIA - LE	24421 ALISO CREEK RD	UST	Higher	2349, 0.445, ESE
V204	AT&T CALIFORNIA - LE	24421 ALISO CREEK RD	CERS HAZ WASTE, CERS TANKS, CERS	Higher	2349, 0.445, ESE
T205	JIFFY LUBE # 1339	27832 ALISO CREEK RD	RCRA NonGen / NLR	Higher	2371, 0.449, West
T206	JIFFY LUBE NO 1339	27832 ALISO CREEK RD	RCRA-SQG, CERS HAZ WASTE, CERS TANKS, HAZNI	ET, CER t gher	2371, 0.449, West
T207	JIFFY LUBE #1339	27832 ALISO CREEK RD	AST	Higher	2371, 0.449, West
T208	CALIFORNIA CLEANERS	27832 ALISO CREEK RD	DRYCLEANERS	Higher	2371, 0.449, West
T209	RENATO BENZ SERVICE,	27822 ALISO CREEK RD	RCRA NonGen / NLR	Higher	2373, 0.449, West
T210	RENATO BENZ SERVICE	27822 ALISO CREEK RD	CERS HAZ WASTE, CERS	Higher	2373, 0.449, West
211	LAGUNA NIGUEL ELEMEN	MOULTON PARKWAY/ALIS	ENVIROSTOR, SCH	Higher	2406, 0.456, ENE
S212	LAGUNA NIGUEL REGION	28241 LA PAZ	LUST, HIST CORTESE, CERS	Higher	2419, 0.458, SSE
S213	LAGUNA NIGUEL REGION	28241 E LA PAZ RD	LUST	Higher	2419, 0.458, SSE
S214	LAGUNA NIGUEL REGION	28241 LA PAZ RD	LUST, UST, HIST UST	Higher	2419, 0.458, SSE
W215	ALISO HILL CLEANERS	27792 ALISO CREEK RD	RCRA-SQG, FINDS, ECHO	Higher	2469, 0.468, West
W216	ALISO HILL CLEANERS	27792 ALISO CREEK RD	DRYCLEANERS, HAZNET	Higher	2469, 0.468, West
W217	ALISO HILL CLEANERS	27792 ALISO CREEK RD	DRYCLEANERS	Higher	2469, 0.468, West
W218	ALISO HILLS CLEANERS	27792 ALISO CREEK RD	DRYCLEANERS	Higher	2469, 0.468, West
T219	AP ALISO VIEJO LLC	27812 ALISO CREEK RO	RCRA NonGen / NLR	Higher	2563, 0.485, West
T220	SOUTHLAND TIRE AND S	27812 ALISO CREEK RD	RCRA NonGen / NLR	Higher	2563, 0.485, West
T221	LA PAZ SERVICE CENTE	27812 ALISO CREEK RD	RCRA NonGen / NLR	Higher	2563, 0.485, West
T222	ELITE MOTORS OC	27812 ALISO CREEK RD	RCRA NonGen / NLR	Higher	2563, 0.485, West
T223	LA PAZ SERVICE CENTE	27812 ALISO CREEK RD	CERS HAZ WASTE, CERS	Higher	2563, 0.485, West
U224	ULTA BEAUTY #1485 (L	27080 ALICIA PKWY ST	CERS HAZ WASTE	Higher	2569, 0.487, North
U225	ULTA BEAUTY 1485	27080 ALICIA PKWY ST	RCRA NonGen / NLR	Higher	2569, 0.487, North
226	LI-PING CHUANG	24322 WHITNEY CT	RCRA NonGen / NLR	Higher	2609, 0.494, SE
W227	BAW LLC DBA TRUSTED	27802 ALISO CREEK RD	RCRA NonGen / NLR	Higher	2623, 0.497, West
W228	ALISO VIEJO FOREIGN	27802 ALISO CREEK RD	RCRA-SQG, HAZNET	Higher	2623, 0.497, West
W229	MO INTERNATIONAL LLC	27802 ALISO CREEK RD	RCRA NonGen / NLR	Higher	2623, 0.497, West
W230	B & M AUTO SERVICES	27802 ALISO CREEK RD	RCRA NonGen / NLR	Higher	2623, 0.497, West
W231	ALISO VIEJO AUTO CTR	27802 ALISO CREEK RD	RCRA-SQG, HAZNET	Higher	2623, 0.497, West
W232	ALISO VIEJO AUTO SER	27802 ALISO CREEK RD	RCRA NonGen / NLR	Higher	2623, 0.497, West
W233	ALISO FOREIGN CAR IN	27802 ALISO CREEK RD	RCRA NonGen / NLR	Higher	2623, 0.497, West
W234	YOUR AUTO SERVICE	27802 ALISO CREEK RD	CERS HAZ WASTE, HAZNET, CERS	Higher	2623, 0.497, West

Target Property Address: 24000 AVILA ROAD LAGUNA NIGUEL, CA 92677

MAP ID	SITE NAME	ADDRESS	DATABASE ACRONYMS	RELATIVE ELEVATION	DIST (ft. & mi.) DIRECTION
X235	UNOCAL STATION # 694	24281 PACIFIC PARK D	LUST	Higher	2667, 0.505, NNE
X236	ALISO PLAZA 76	24281 PACIFIC PARK	LUST, SWEEPS UST, CA FID UST, Orange Co	Higher	2667, 0.505, NNE
V237	ELEMENTARY SCHOOL	ALISO CREEK ROAD/NIG	ENVIROSTOR, SCH, CERS	Higher	2698, 0.511, ESE
X238	MOBIL	26996 LA PAZ	LUST	Lower	2857, 0.541, NNE
X239	MOBIL STATION #18-17	26996 LA PAZ RD	LUST	Lower	2898, 0.549, NNE
X240	MOBIL STATION #18-17	26996 LA PAZ	HIST CORTESE	Lower	2898, 0.549, NNE
X241	MOBIL	26996 LA PAZ RD	LUST, SWEEPS UST, CERS	Lower	2898, 0.549, NNE
Y242	PEPSI COLA FACILITY	27717 ALISO CREEK RD	LUST	Higher	3198, 0.606, West
Y243	PEPSI COLA	27717 ALISO CREEK RD	LUST, HIST CORTESE, CERS	Higher	3198, 0.606, West
244	STATER BROS MARKETS	26892 LA PAZ RD	SWRCY, CERS HAZ WASTE, HAZNET, CERS	Higher	3320, 0.629, NNE

EXECUTIVE SUMMARY

TARGET PROPERTY SEARCH RESULTS

The target property was identified in the following records. For more information on this property see page 8 of the attached EDR Radius Map report:

Site	Database(s)	EPA ID
ONE SOURCE ENERGY 24000 AVILA RD LAGUNA NIGUEL, CA 92656	HAZNET GEPAID: CAC002350975	N/A
CHET HOLIFIELD BUILD 24000 AVILA RD LAGUNA NIGUEL, CA	RGA LUST	N/A
CHET HOLIFIELD FEDER 24000 AVILA RD STE 4 LAGUNA NIGUEL, CA 92677	HAZNET GEPAID: CA7470090203	N/A
CHET HOLIFIELD BUILD 24000 AVILA LAGUNA NIGUEL, CA 92677	FINDS Registry ID:: 110065434159	N/A
CHET HOLIFIELD BUILD 24000 AVILA RD LAGUNA NIGUEL, CA 92677	LUST Database: ORANGE CO. LUST, Date of Government Version Facility Id: 93UT009	N/A n: 05/01/2019
ISS ENERGY SERVICES, 24000 AVILA RD LAGUNA NIGUEL, CA 92656	HAZNET GEPAID: CAC001084400	N/A
GENERAL SERVICES ADM 2400 AVILA RD LAGUNA NIGUEL, CA 92677	HAZNET GEPAID: CAC001179896	N/A
CHET HOLIFIELD FEDER 24000 AVILA RD LAGUNA NIGUEL, CA 92677	UST Database: ORANGE CO. UST, Date of Government Version: Database: UST, Date of Government Version: 06/10/2019 Facility Id: FA0023992 Facility Id: FA0023992 Facility Id: 10237	N/A 04/02/2019
24000 AVILA RD STE 4 24000 AVILA RD STE 4 LAGUNA NIGUEL, CA	AST Database: AST, Date of Government Version: 07/06/2016	N/A

EXECUTIVE SUMMARY

ABM INDUSTRIES INC HAZNET N/A
24000 AVILA RD GEPAID: CAL000344383

24000 AVILA RD GEPAID: CAL000344383 LAGUNA NIGUEL, CA 92677

CHET HOLLIFIELD FEDE SWEEPS UST N/A

24000 AVILA RD 4100 Status: A
LAGUNA NIGUEL, CA 92677 Tank Status: A
Comp Number: 10237

CHET HOLIFIELD BUILD RGA LUST N/A 24000 AVILA

USGSA CHET HOLIFIELD RCRA-SQG CA7470090203

24000 AVILA RD EPA ID:: CA7470090203 LAGUNA NIGUEL, CA 92677

LAGUNA NIGUEL, CA

24000 AVILA RD

LAGUNA NIGUEL, CA 92677

Database: LUST REG 9, Date of Government Version: 03/01/2001

Closed Date: 2/2/95 Status: Case Closed Case Number: 9UT2386

HIST UST

Facility Id: 00000060652

CA FID UST Facility Id: 30001477

Status: A FINDS

Registry ID:: 110002625730

ECHO

Registry ID: 110002625730

EMI

Facility Id: 36756

CHET HOLIFIELD FEDER LUST N/A

Database: LUST, Date of Government Version: 12/10/2018

Status: Completed - Case Closed

Global Id: T0605902473

AST

Database: AST, Date of Government Version: 07/06/2016

CERS HAZ WASTE HIST UST CERS TANKS HAZNET

GEPAID: CAC002723700

HIST CORTESE

Reg Id: 9UT2386

CERS

INTERNAL REVENUE SER 24000 AVILA RD, WARE LAGUNA NIGUEL, CA 92656 HAZNET GEPAID: CAC000738496 N/A

DATABASES WITH NO MAPPED SITES

No mapped sites were found in EDR's search of available ("reasonably ascertainable ") government records either on the target property or within the search radius around the target property for the following databases:

STANDARD ENVIRONMENTAL RECORDS

Federal NPL site list	
NPLProposed NPLNPL LIENS	Proposed National Priority List Sites
Federal Delisted NPL site lis	st
Delisted NPL	National Priority List Deletions
Federal CERCLIS list	
	Federal Facility Site Information listing Superfund Enterprise Management System
Federal CERCLIS NFRAP si	te list
SEMS-ARCHIVE	Superfund Enterprise Management System Archive
Federal RCRA CORRACTS	facilities list
CORRACTS	Corrective Action Report
Federal RCRA non-CORRA	CTS TSD facilities list
RCRA-TSDF	RCRA - Treatment, Storage and Disposal
Federal RCRA generators li	st
•	RCRA - Conditionally Exempt Small Quantity Generator
Federal institutional control	ls / engineering controls registries
	Land Use Control Information System

US ENG CONTROLS...... Engineering Controls Sites List US INST CONTROL...... Sites with Institutional Controls

State- and tribal - equivalent NPL

RESPONSE...... State Response Sites

State and tribal landfill and/or solid waste disposal site lists

SWF/LF..... Solid Waste Information System

State and tribal leaking storage tank lists

INDIAN LUST..... Leaking Underground Storage Tanks on Indian Land

State and tribal registered storage tank lists

FEMA UST..... Underground Storage Tank Listing

INDIAN UST...... Underground Storage Tanks on Indian Land

State and tribal voluntary cleanup sites

INDIAN VCP......Voluntary Cleanup Priority Listing VCP.....Voluntary Cleanup Program Properties

State and tribal Brownfields sites

BROWNFIELDS..... Considered Brownfieds Sites Listing

ADDITIONAL ENVIRONMENTAL RECORDS

Local Brownfield lists

US BROWNFIELDS..... A Listing of Brownfields Sites

Local Lists of Landfill / Solid Waste Disposal Sites

WMUDS/SWAT_____ Waste Management Unit Database HAULERS_____ Registered Waste Tire Haulers Listing

ODI....... Open Dump Inventory IHS OPEN DUMPS...... Open Dumps on Indian Land

Local Lists of Hazardous waste / Contaminated Sites

US HIST CDL..... Delisted National Clandestine Laboratory Register

Local Land Records

LIENS..... Environmental Liens Listing

LIENS 2...... CERCLA Lien Information
DEED...... Deed Restriction Listing

Records of Emergency Release Reports

Other Ascertainable Records

SCRD DRYCLEANERS...... State Coalition for Remediation of Drycleaners Listing

US FIN ASSUR_____ Financial Assurance Information

EPA WATCH LIST..... EPA WATCH LIST

TRIS...... Toxic Chemical Release Inventory System

RAATS...... RCRA Administrative Action Tracking System

ICIS...... Integrated Compliance Information System

FTTS......FIFRA/ TSCA Tracking System - FIFRA (Federal Insecticide, Fungicide, & Rodenticide

Act)/TSCA (Toxic Substances Control Act)

COAL ASH EPA..... Coal Combustion Residues Surface Impoundments List

PCB TRANSFORMER...... PCB Transformer Registration Database

RADINFO...... Radiation Information Database

HIST FTTS...... FIFRA/TSCA Tracking System Administrative Case Listing

DOT OPS...... Incident and Accident Data

CONSENT...... Superfund (CERCLA) Consent Decrees

INDIAN RESERV.....Indian Reservations

FUSRAP..... Formerly Utilized Sites Remedial Action Program

UMTRA..... Uranium Mill Tailings Sites

LEAD SMELTERS..... Lead Smelter Sites

US AIRS..... Aerometric Information Retrieval System Facility Subsystem

US MINES..... Mines Master Index File ABANDONED MINES..... Abandoned Mines

DOCKET HWC..... Hazardous Waste Compliance Docket Listing

UXO...... Unexploded Ordnance Sites

FUELS PROGRAM EPA Fuels Program Registered Listing

CA BOND EXP. PLAN..... Bond Expenditure Plan

Cortese "Cortese" Hazardous Waste & Substances Sites List

CUPA Listings..... CUPA Resources List

Financial Assurance Information Listing HWP..... EnviroStor Permitted Facilities Listing

HWT...... Registered Hazardous Waste Transporter Database

MINES..... Mines Site Location Listing

MWMP..... Medical Waste Management Program Listing

PROC..... Certified Processors Database

Notify 65..... Proposition 65 Records

UIC Listing

UIC GEO (GEOTRACKER) WASTEWATER PITS...... Oil Wastewater Pits Listing

WIP...... Well Investigation Program Case List
MILITARY PRIV SITES...... MILITARY PRIV SITES (GEOTRACKER)

PROJECT.....PROJECT (GEOTRACKER)

EDR HIGH RISK HISTORICAL RECORDS

EDR Exclusive Records

EDR MGP..... EDR Proprietary Manufactured Gas Plants

EDR RECOVERED GOVERNMENT ARCHIVES

Exclusive Recovered Govt. Archives

SURROUNDING SITES: SEARCH RESULTS

Surrounding sites were identified in the following databases.

Elevations have been determined from the USGS Digital Elevation Model and should be evaluated on a relative (not an absolute) basis. Relative elevation information between sites of close proximity should be field verified. Sites with an elevation equal to or higher than the target property have been differentiated below from sites with an elevation lower than the target property.

Page numbers and map identification numbers refer to the EDR Radius Map report where detailed data on individual sites can be reviewed.

Sites listed in **bold italics** are in multiple databases.

Unmappable (orphan) sites are not considered in the foregoing analysis.

STANDARD ENVIRONMENTAL RECORDS

Federal RCRA generators list

RCRA-LQG: RCRAInfo is EPA's comprehensive information system, providing access to data supporting the Resource Conservation and Recovery Act (RCRA) of 1976 and the Hazardous and Solid Waste Amendments (HSWA) of 1984. The database includes selective information on sites which generate, transport, store, treat and/or dispose of hazardous waste as defined by the Resource Conservation and Recovery Act (RCRA). Large quantity

generators (LQGs) generate over 1,000 kilograms (kg) of hazardous waste, or over 1 kg of acutely hazardous waste per month.

A review of the RCRA-LQG list, as provided by EDR, and dated 03/25/2019 has revealed that there are 4 RCRA-LQG sites within approximately 0.5 miles of the target property.

Equal/Higher Elevation	Address	Direction / Distance	Map ID	Page
VONS STORE NO 2508 EPA ID:: CAR000000638	27320 ALICIA PKWY	N 1/8 - 1/4 (0.241 mi.)	N164	539
COSTCO WHOLESALE NO EPA ID:: CAR000113209	27220 HEATHER RIDGE	N 1/4 - 1/2 (0.296 mi.)	P173	639
Lower Elevation	Address	Direction / Distance	Map ID	Page
WALGREENS #6975 EPA ID:: CAL000323438	27982 LA PAZ RD	SE 1/8 - 1/4 (0.141 mi.)	E149	498
CVS PHARMACY #9924 EPA ID:: CAR000240358	27251 LA PAZ RD	NNE 1/4 - 1/2 (0.367 mi.)	Q191	683

RCRA-SQG: RCRAInfo is EPA's comprehensive information system, providing access to data supporting the Resource Conservation and Recovery Act (RCRA) of 1976 and the Hazardous and Solid Waste Amendments (HSWA) of 1984. The database includes selective information on sites which generate, transport, store, treat and/or dispose of hazardous waste as defined by the Resource Conservation and Recovery Act (RCRA). Small quantity generators (SQGs) generate between 100 kg and 1,000 kg of hazardous waste per month.

A review of the RCRA-SQG list, as provided by EDR, and dated 03/25/2019 has revealed that there are 10 RCRA-SQG sites within approximately 0.5 miles of the target property.

Equal/Higher Elevation	Address	Direction / Distance	Map ID	Page
WALMART #2206 EPA ID:: CAR000205617	27470 ALICIA PKWY	N 0 - 1/8 (0.102 mi.)	F72	250
JIFFY LUBE NO 1339 EPA ID:: CAR000020586	27832 ALISO CREEK RD	W 1/4 - 1/2 (0.449 mi.)	T206	807
ALISO HILL CLEANERS EPA ID:: CAD983647140	27792 ALISO CREEK RD	W 1/4 - 1/2 (0.468 mi.)	W215	845
ALISO VIEJO FOREIGN EPA ID:: CAD983645201	27802 ALISO CREEK RD	W 1/4 - 1/2 (0.497 mi.)	W228	878
ALISO VIEJO AUTO CTR EPA ID:: CAR000052365	27802 ALISO CREEK RD	W 1/4 - 1/2 (0.497 mi.)	W231	884
Lower Elevation	Address	Direction / Distance	Map ID	Page
ARCO FACILITY NO 059 EPA ID:: CAR000101691	27491 LA PAZ RD	NE 0 - 1/8 (0.091 mi.)	H55	161
HOME DEPOT USA INC H EPA ID:: CAR000167494	27401 LA PAZ RD	NE 0 - 1/8 (0.093 mi.)	H63	226
TAKE SIXTY ONE HOUR EPA ID:: CAD981628837	23952 ALISO CREEK RD	S 0 - 1/8 (0.111 mi.)	I117	399
VILLAGE ONE HOUR CLE	23984 ALISO CREEK RD	S 0 - 1/8 (0.111 mi.)	<i>I118</i>	401

EPA ID:: CAD982505166

OSO NIGUEL HEALTHCAR 27231 LA PAZ RD NNE 1/4 - 1/2 (0.386 mi.) Q194 693

EPA ID:: CAD983639790

Federal ERNS list

ERNS: The Emergency Response Notification System records and stores information on reported releases of oil and hazardous substances. The source of this database is the U.S. EPA.

A review of the ERNS list, as provided by EDR, and dated 03/25/2019 has revealed that there are 2 ERNS sites within approximately 0.25 miles of the target property.

Lower Elevation	Address	Direction / Distance	Map ID	Page
Not reported NRC Report #: 740048	27935 LAPAZ ROAD	SE 0 - 1/8 (0.120 mi.)	E126	411
Not reported NRC Report #: 1170196	28022 LAPAZ RD	SSE 1/8 - 1/4 (0.210 mi.)	M160	526

State- and tribal - equivalent CERCLIS

ENVIROSTOR: The Department of Toxic Substances Control's (DTSC's) Site Mitigation and Brownfields Reuse Program's (SMBRP's) EnviroStor database identifies sites that have known contamination or sites for which there may be reasons to investigate further. The database includes the following site types: Federal Superfund sites (National Priorities List (NPL)); State Response, including Military Facilities and State Superfund; Voluntary Cleanup; and School sites. EnviroStor provides similar information to the information that was available in CalSites, and provides additional site information, including, but not limited to, identification of formerly-contaminated properties that have been released for reuse, properties where environmental deed restrictions have been recorded to prevent inappropriate land uses, and risk characterization information that is used to assess potential impacts to public health and the environment at contaminated sites.

A review of the ENVIROSTOR list, as provided by EDR, and dated 04/29/2019 has revealed that there are 3 ENVIROSTOR sites within approximately 1.25 miles of the target property.

Equal/Higher Elevation	Address	Direction / Distance	Map ID	Page
HM FOR AGED PROTESTA Facility Id: 30830002 Status: No Action Required	3 PURSUIT	WSW 1/4 - 1/2 (0.423 mi.)	T200	755
LAGUNA NIGUEL ELEMEN Facility Id: 30020001 Status: Inactive - Needs Evaluation	MOULTON PARKWAY/ALIS	ENE 1/4 - 1/2 (0.456 mi.)	211	838
ELEMENTARY SCHOOL Facility Id: 30000001 Status: No Action Required	ALISO CREEK ROAD/NIG	ESE 1/2 - 1 (0.511 mi.)	V237	951

State and tribal leaking storage tank lists

LUST: Leaking Underground Storage Tank (LUST) Sites included in GeoTracker. GeoTracker is the Water Boards data management system for sites that impact, or have the potential to impact, water quality in California, with emphasis on groundwater.

A review of the LUST list, as provided by EDR, has revealed that there are 12 LUST sites within approximately 0.75 miles of the target property.

Equal/Higher Elevation	Address	Direction / Distance	Map ID	Page
LAGUNA NIGUEL REGION Database: LUST, Date of Government Status: Completed - Case Closed Global Id: T0605902365	28241 LA PAZ Version: 12/10/2018	SSE 1/4 - 1/2 (0.458 mi.)	S212	840
LAGUNA NIGUEL REGION Database: ORANGE CO. LUST, Date of Facility Id: 88UT116	28241 E LA PAZ RD of Government Version: 05/01/2019	SSE 1/4 - 1/2 (0.458 mi.)	S213	843
LAGUNA NIGUEL REGION Database: LUST REG 9, Date of Gover Closed Date: 10/23/90 Status: Case Closed Case Number: 9UT1168	28241 LA PAZ RD rnment Version: 03/01/2001	SSE 1/4 - 1/2 (0.458 mi.)	S214	844
UNOCAL STATION # 694 Database: LUST REG 9, Date of Gover Status: Preliminary site assessment wo Case Number: 9UT4041		NNE 1/2 - 1 (0.505 mi.)	X235	946
ALISO PLAZA 76 Database: ORANGE CO. LUST, Date of Database: LUST, Date of Government Status: Completed - Case Closed Facility Id: 00UT013 Global Id: T0605999237		NNE 1/2 - 1 (0.505 mi.)	X236	947
PEPSI COLA FACILITY Database: LUST REG 9, Date of Gover Closed Date: 12/17/99 Status: Case Closed Case Number: 9UT3772	27717 ALISO CREEK RD rnment Version: 03/01/2001	W 1/2 - 1 (0.606 mi.)	Y242	969
PEPSI COLA Database: ORANGE CO. LUST, Date of Database: LUST, Date of Government Status: Completed - Case Closed Facility Id: 98UT100 Global Id: T0605902566		W 1/2 - 1 (0.606 mi.)	Y243	969
Lower Elevation	Address	Direction / Distance	Map ID	Page
BIRTCHER NIGUEL FACI Database: LUST Date of Government	27611 LA PAZ RD	ENE 0 - 1/8 (0.106 mi.)	C93	308

Database: LUST, Date of Government Version: 12/10/2018 Database: LUST REG 9, Date of Government Version: 03/01/2001

Status: Completed - Case Closed

Closed Date: 7/23/96 Status: Case Closed

Global Id: T0605902518 Case Number: 9UT3160 **BIRTCHER NIGUEL CORP** ENE 0 - 1/8 (0.106 mi.) 27611 LA PAZ RD C96 312 Database: ORANGE CO. LUST, Date of Government Version: 05/01/2019 Facility Id: 96UT017 **MOBIL** 26996 LA PAZ NNE 1/2 - 1 (0.541 mi.) X238 954 Database: LUST, Date of Government Version: 12/10/2018 Status: Completed - Case Closed Global Id: T0605902427 MOBIL STATION #18-17 26996 LA PAZ RD NNE 1/2 - 1 (0.549 mi.) X239 955 Database: LUST REG 9, Date of Government Version: 03/01/2001 Closed Date: 5/11/90 Closed Date: 1/15/97 Closed Date: 4/26/99 Status: Case Closed Case Number: 9UT1751 Case Number: 9UT3172 Case Number: 9UT3635 MOBIL 26996 LA PAZ RD NNE 1/2 - 1 (0.549 mi.) X241 958 Database: ORANGE CO. LUST, Date of Government Version: 05/01/2019 Database: LUST, Date of Government Version: 12/10/2018 Status: Completed - Case Closed Facility Id: 96UT024 Facility Id: 98UT029

CPS-SLIC: Cleanup Program Sites (CPS; also known as Site Cleanups [SC] and formerly known as Spills, Leaks, Investigations, and Cleanups [SLIC] sites) included in GeoTracker. GeoTracker is the Water Boards data management system for sites that impact, or have the potential to impact, water quality in California, with emphasis on groundwater.

A review of the CPS-SLIC list, as provided by EDR, has revealed that there is 1 CPS-SLIC site within approximately 0.75 miles of the target property.

Equal/Higher Elevation	Address	Direction / Distance	Map ID	Page
LA PAZ CLEANERS	27261-C LA PAZ ROAD	NNE 1/4 - 1/2 (0.335 mi.)	Q175	649
Database: CDS SLIC Data of Covernme	nt \/oraion: 12/10/2019			

Facility Status: Completed - Case Closed

Global Id: T10000004748

Facility Id: 02UT011 Global Id: T0605902554 Global Id: T0605902519 Global Id: T0605989759

State and tribal registered storage tank lists

UST: The Underground Storage Tank database contains registered USTs. USTs are regulated under Subtitle I of the Resource Conservation and Recovery Act (RCRA). The data come from the State Water Resources Control Board's Hazardous Substance Storage Container Database.

A review of the UST list, as provided by EDR, has revealed that there are 9 UST sites within

approximately 0.5 miles of the target property.

Equal/Higher Elevation	Address	Direction / Distance	Map ID	Page
WAL MART # 2206 Database: UST, Date of Government \ Facility Id: 16576	27470 ALICIA PKWY Version: 06/10/2019	N 0 - 1/8 (0.102 mi.)	F70	250
CIRCLE K STORES INC. Database: ORANGE CO. UST, Date of Database: UST, Date of Government V Facility Id: FA0058804 Facility Id: 17612		NNW 1/8 - 1/4 (0.136 mi.)	K144	432
COSTCO WHOLESALE NO Database: ORANGE CO. UST, Date of Database: UST, Date of Government V Facility Id: FA0038448 Facility Id: FA0038448		N 1/4 - 1/2 (0.296 mi.)	P173	639
ALISO CREEK SHELL #1 Database: ORANGE CO. UST, Date of Database: UST, Date of Government \(\) Facility Id: FA0025079 Facility Id: 20014		WSW 1/4 - 1/2 (0.412 mi.)	T196	695
AT&T CALIFORNIA - LE Database: ORANGE CO. UST, Date of Database: UST, Date of Government \(^1\) Facility Id: FA0025180 Facility Id: 7074 Facility Id: 0025180		ESE 1/4 - 1/2 (0.445 mi.)	V203	769
LAGUNA NIGUEL REGION Database: UST, Date of Government \ Facility Id: 6088	28241 LA PAZ RD Version: 06/10/2019	SSE 1/4 - 1/2 (0.458 mi.)	S214	844
Lower Elevation	Address	Direction / Distance	Map ID	Page
UNIVISION Database: UST, Date of Government \ Facility Id: 10663	27632 EL LAZO Version: 06/10/2019	NE 0 - 1/8 (0.019 mi.)	C21	105
ARCO #5907 Database: ORANGE CO. UST, Date of Database: UST, Date of Government V Facility Id: FA0053641 Facility Id: FA0053641 Facility Id: 14985		NE 0 - 1/8 (0.091 mi.)	H54	160
BIRTCHER Database: UST, Date of Government V Facility Id: 11042	27611 LA PAZ RD Version: 06/10/2019	ENE 0 - 1/8 (0.106 mi.)	C99	314

AST: A listing of aboveground storage tank petroleum storage tank locations.

A review of the AST list, as provided by EDR, has revealed that there are 2 AST sites within approximately 0.5 miles of the target property.

Equal/Higher Elevation	Address	Direction / Distance	Map ID	Page
WALMART #2206	27470 ALICIA PKWY	N 0 - 1/8 (0.102 mi.)	F72	250
Database: AST, Date of Governme	ent Version: 07/06/2016			
JIFFY LUBE #1339	27832 ALISO CREEK RD	W 1/4 - 1/2 (0.449 mi.)	T207	823
Database: AST. Date of Governme	ent Version: 07/06/2016			

ADDITIONAL ENVIRONMENTAL RECORDS

Local Lists of Landfill / Solid Waste Disposal Sites

SWRCY: A listing of recycling facilities in California.

A review of the SWRCY list, as provided by EDR, and dated 03/11/2019 has revealed that there is 1 SWRCY site within approximately 0.75 miles of the target property.

Equal/Higher Elevation	Address	Direction / Distance	Map ID	Page
STATER BROS MARKETS Cert Id: RC177545.001	26892 LA PAZ RD	NNE 1/2 - 1 (0.629 mi.)	244	972

Local Lists of Hazardous waste / Contaminated Sites

SCH: This category contains proposed and existing school sites that are being evaluated by DTSC for possible hazardous materials contamination. In some cases, these properties may be listed in the CalSites category. depending on the level of threat to public health and safety or the. environment they pose.

A review of the SCH list, as provided by EDR, and dated 04/29/2019 has revealed that there is 1 SCH site within approximately 0.5 miles of the target property.

Equal/Higher Elevation	Address	Direction / Distance	Map ID	Page
LAGUNA NIGUEL ELEMEN Facility Id: 30020001 Status: Inactive - Needs Evaluation	MOULTON PARKWAY/ALIS	ENE 1/4 - 1/2 (0.456 mi.)	211	838

CERS HAZ WASTE: List of sites in the California Environmental Protection Agency (CalEPA) Regulated Site Portal which fall under the Hazardous Chemical Management, Hazardous Waste Onsite Treatment, Household Hazardous Waste Collection, Hazardous Waste Generator, and RCRA LQ HW Generator programs.

A review of the CERS HAZ WASTE list, as provided by EDR, and dated 04/09/2019 has revealed that there are 25 CERS HAZ WASTE sites within approximately 0.5 miles of the target property.

Equal/Higher Elevation	Address	Direction / Distance	Map ID	Page
WALMART #2206	27470 ALICIA PKWY	N 0 - 1/8 (0.102 mi.)	F72	250
CIRCLE K STORES INC.	27430 ALICIA PKWY	NNW 1/8 - 1/4 (0.136 mi.)	K147	435

Equal/Higher Elevation	Address	Direction / Distance	Map ID	Page
SCE NIGUEL SUBSTATIO	27450 ALICIA PKWY	N 1/8 - 1/4 (0.149 mi.)	K155	505
2508 VONS A SAFEWAY	27320 ALICIA PKWY	N 1/8 - 1/4 (0.241 mi.)	N167	544
COSTCO WHOLESALE #69	27220 HEATHER RIDGE	N 1/4 - 1/2 (0.296 mi.)	P172	570
HOBBY LOBBY	27200 ALICIA PKWY	N 1/4 - 1/2 (0.338 mi.)	N176	650
BATH & BODY WORKS #1	27150 ALICIA PKWY ST	N 1/4 - 1/2 (0.369 mi.)	R192	687
ALISO CREEK SHELL #1	27882 ALISO CREEK RD	WSW 1/4 - 1/2 (0.412 mi.)	T197	696
PARTY CITY #751 LAGU	27110 ALICIA PKWY	N 1/4 - 1/2 (0.440 mi.)	U202	758
AT&T CALIFORNIA - LE	24421 ALISO CREEK RD	ESE 1/4 - 1/2 (0.445 mi.)	V204	769
JIFFY LUBE NO 1339	27832 ALISO CREEK RD	W 1/4 - 1/2 (0.449 mi.)	T206	807
RENATO BENZ SERVICE	27822 ALISO CREEK RD	W 1/4 - 1/2 (0.449 mi.)	T210	825
LA PAZ SERVICE CENTE	27812 ALISO CREEK RD	W 1/4 - 1/2 (0.485 mi.)	T223	855
ULTA BEAUTY #1485 (L	27080 ALICIA PKWY ST	N 1/4 - 1/2 (0.487 mi.)	U224	873
YOUR AUTO SERVICE	27802 ALISO CREEK RD	W 1/4 - 1/2 (0.497 mi.)	W234	888
Lower Elevation	Address	Direction / Distance	Map ID	Page
INTERFACE ASSOCIATES	27722 EL LAZO	E 0 - 1/8 (0.039 mi.)	D24	109
ARCO LAGUNA NIGUEL C	27491 LA PAZ RD	NE 0 - 1/8 (0.091 mi.)	H59	166
HOME DEPOT USA INC H	27401 LA PAZ RD	NE 0 - 1/8 (0.093 mi.)	H63	226
SEA BREEZE CLEANERS	27901 LA PAZ RD STE	SE 0 - 1/8 (0.102 mi.)	E77	284
MRS GOOCH'S NATURAL	23932 ALISO CREEK RD	S 0 - 1/8 (0.111 mi.)	<i>I114</i>	388
WALGREENS #6975	27982 LA PAZ RD	SE 1/8 - 1/4 (0.141 mi.)	E148	493
ALISO NIGUEL HIGH SC	28000 WOLVERINE WAY	WNW 1/4 - 1/2 (0.274 mi.)	O170	557
SPROUTS FARMERS MARK	27271 LA PAZ RD	NNE 1/4 - 1/2 (0.348 mi.)	Q180	656
SALLY BEAUTY SUPPLY	27261 LA PAZ RD STE	NNE 1/4 - 1/2 (0.358 mi.)	Q184	669
CVS PHARMACY #9924	27251 LA PAZ RD	NNE 1/4 - 1/2 (0.367 mi.)	Q190	678

Local Lists of Registered Storage Tanks

SWEEPS UST: Statewide Environmental Evaluation and Planning System. This underground storage tank listing was updated and maintained by a company contacted by the SWRCB in the early 1990's. The listing is no longer updated or maintained. The local agency is the contact for more information on a site on the SWEEPS list.

A review of the SWEEPS UST list, as provided by EDR, and dated 06/01/1994 has revealed that there is 1 SWEEPS UST site within approximately 0.5 miles of the target property.

Lower Elevation	Address	Direction / Distance	Map ID	Page
BIRTCHER	27611 LA PAZ RD	ENE 0 - 1/8 (0.106 mi.)	C99	314
Status: A				
Tank Status: A				
Comp Number: 11042				

HIST UST: Historical UST Registered Database.

A review of the HIST UST list, as provided by EDR, and dated 10/15/1990 has revealed that there is 1 HIST UST site within approximately 0.5 miles of the target property.

Equal/Higher Elevation	Address	Direction / Distance	Map ID	Page
LAGUNA NIGUEL REGION	28241 LA PAZ RD	SSE 1/4 - 1/2 (0.458 mi.)	S214	844

Facility Id: 00000031619

CA FID UST: The Facility Inventory Database contains active and inactive underground storage tank locations. The source is the State Water Resource Control Board.

A review of the CA FID UST list, as provided by EDR, and dated 10/31/1994 has revealed that there is 1 CA FID UST site within approximately 0.5 miles of the target property.

Lower Elevation	Address	Direction / Distance	Map ID	Page
BIRTCHER Facility ld: 30016564	27611 LA PAZ RD	ENE 0 - 1/8 (0.106 mi.)	C100	315
Status: A				

CERS TANKS: List of sites in the California Environmental Protection Agency (CalEPA) Regulated Site Portal which fall under the Aboveground Petroleum Storage and Underground Storage Tank regulatory programs.

A review of the CERS TANKS list, as provided by EDR, and dated 04/09/2019 has revealed that there are 7 CERS TANKS sites within approximately 0.5 miles of the target property.

Equal/Higher Elevation	Address	Direction / Distance	Map ID	Page
WALMART #2206	27470 ALICIA PKWY	N 0 - 1/8 (0.102 mi.)	F72	250
CIRCLE K STORES INC.	27430 ALICIA PKWY	NNW 1/8 - 1/4 (0.136 mi.)	K147	435
COSTCO WHOLESALE #69	27220 HEATHER RIDGE	N 1/4 - 1/2 (0.296 mi.)	P172	570
ALISO CREEK SHELL #1	27882 ALISO CREEK RD	WSW 1/4 - 1/2 (0.412 mi.)	T197	696
AT&T CALIFORNIA - LE	24421 ALISO CREEK RD	ESE 1/4 - 1/2 (0.445 mi.)	V204	769
JIFFY LUBE NO 1339	27832 ALISO CREEK RD	W 1/4 - 1/2 (0.449 mi.)	T206	807
Lower Elevation	Address	Direction / Distance	Map ID	Page
ARCO LAGUNA NIGUEL C	27491 LA PAZ RD	NE 0 - 1/8 (0.091 mi.)	H59	166

Records of Emergency Release Reports

CHMIRS: The California Hazardous Material Incident Report System contains information on reported hazardous material incidents, i.e., accidental releases or spills. The source is the California Office of Emergency Services.

A review of the CHMIRS list, as provided by EDR, and dated 10/24/2018 has revealed that there are 9 CHMIRS sites within approximately 0.25 miles of the target property.

Equal/Higher Elevation	Address	Direction / Distance	Map ID	Page
Not reported OES Incident Number: 5-0903 OES Incident Number: 2-2303	27430 ALICIA PKWY	NNW 1/8 - 1/4 (0.136 mi.)	K138	424
Not reported OES Incident Number: 5-1388	27430 ALICIA PARKWAY	NNW 1/8 - 1/4 (0.136 mi.)	K145	433
Not reported OES Incident Number: 4-5852	27430 ALICIA PKWY (M	NNW 1/8 - 1/4 (0.136 mi.)	K146	434
CIRCLE K STORES INC.	27430 ALICIA PKWY	NNW 1/8 - 1/4 (0.136 mi.)	K147	435

OES Incident Number: 1-5336 OES Incident Number: 10-3575 OES Incident Number: 1-0339 OES Incident Number: 3-0467 OES Incident Number: 10-2179				
Not reported OES Incident Number: 4-4321	EXXON MOBILE, 27430	NNW 1/8 - 1/4 (0.170 mi.)	K158	522
2508 VONS A SAFEWAY OES Incident Number: 17-0808	27320 ALICIA PKWY	N 1/8 - 1/4 (0.241 mi.)	N167	544
Lower Elevation	Address	Direction / Distance	Map ID	Page
Not reported OES Incident Number: 4-5670	Address 27932 LA PAZ DR.	SE 0 - 1/8 (0.110 mi.)	Map ID E103	Page 317
Not reported				

Other Ascertainable Records

RCRA NonGen / NLR: RCRAInfo is EPA's comprehensive information system, providing access to data supporting the Resource Conservation and Recovery Act (RCRA) of 1976 and the Hazardous and Solid Waste Amendments (HSWA) of 1984. The database includes selective information on sites which generate, transport, store, treat and/or dispose of hazardous waste as defined by the Resource Conservation and Recovery Act (RCRA). Non-Generators do not presently generate hazardous waste.

A review of the RCRA NonGen / NLR list, as provided by EDR, and dated 03/25/2019 has revealed that there are 41 RCRA NonGen / NLR sites within approximately 0.5 miles of the target property.

Equal/Higher Elevation	Address	Direction / Distance	Map ID	Page
KOHL'S DEPARTMENT ST EPA ID:: CAL000356150	27380 HEATHER RIDGE	NNE 0 - 1/8 (0.081 mi.)	F46	150
ROHM BUILDING & DEVE EPA ID:: CAC002971080	27470 ALICIA PKWY	N 0 - 1/8 (0.102 mi.)	F75	281
ROHM BUILDING & DEVE EPA ID:: CAC002985036	27470 ALICIA PKWY.	N 0 - 1/8 (0.102 mi.)	F76	283
CIRCLE K STORE #2709 EPA ID:: CAL000369549	27430 ALICIA PKWY	NNW 1/8 - 1/4 (0.136 mi.)	K141	427
VISTA PAINT CORPORAT EPA ID:: CAL000345815	27450 ALICIA PKWY	N 1/8 - 1/4 (0.149 mi.)	K156	519
HOBBY LOBBY STORES I EPA ID:: CAL000416431	27200 ALICIA PKWY	N 1/4 - 1/2 (0.338 mi.)	N177	652
BATH & BODY WORKS #1 EPA ID:: CAL000427554	27150 ALICIA PKWY ST	N 1/4 - 1/2 (0.369 mi.)	R193	691
BOROWSKI, LINDA EPA ID:: CAC002967939	24192 MIMOSA DRIVE	SSE 1/4 - 1/2 (0.389 mi.)	S195	694
ALISO CREEK SHELL DB	27882 ALISO CREEK RD	WSW 1/4 - 1/2 (0.412 mi.)	T198	753

EDA ID.: CAL000413310				
EPA ID:: CAL000413210 OLD NAVY 5536 EPA ID:: CAL000443721	27130 ALICIA PKWY	N 1/4 - 1/2 (0.422 mi.)	R199	754
PARTY CITY CORPORATI EPA ID:: CAL000417929	27110 ALICIA PKWY	N 1/4 - 1/2 (0.440 mi.)	U201	757
JIFFY LUBE # 1339 EPA ID:: CAL000330147	27832 ALISO CREEK RD	W 1/4 - 1/2 (0.449 mi.)	T205	805
RENATO BENZ SERVICE, EPA ID:: CAL000220894	27822 ALISO CREEK RD	W 1/4 - 1/2 (0.449 mi.)	T209	824
AP ALISO VIEJO LLC EPA ID:: CAC002981131	27812 ALISO CREEK RO	W 1/4 - 1/2 (0.485 mi.)	T219	850
SOUTHLAND TIRE AND S EPA ID:: CAL000393955	27812 ALISO CREEK RD	W 1/4 - 1/2 (0.485 mi.)	T220	852
LA PAZ SERVICE CENTE EPA ID:: CAL000407786	27812 ALISO CREEK RD	W 1/4 - 1/2 (0.485 mi.)	T221	853
ELITE MOTORS OC EPA ID:: CAL000397418	27812 ALISO CREEK RD	W 1/4 - 1/2 (0.485 mi.)	T222	854
ULTA BEAUTY 1485 EPA ID:: CAL000443077	27080 ALICIA PKWY ST	N 1/4 - 1/2 (0.487 mi.)	U225	875
LI-PING CHUANG EPA ID:: CAC002974914	24322 WHITNEY CT	SE 1/4 - 1/2 (0.494 mi.)	226	876
BAW LLC DBA TRUSTED EPA ID:: CAL000443078	27802 ALISO CREEK RD	W 1/4 - 1/2 (0.497 mi.)	W227	877
MO INTERNATIONAL LLC EPA ID:: CAL000408280	27802 ALISO CREEK RD	W 1/4 - 1/2 (0.497 mi.)	W229	881
B & M AUTO SERVICES EPA ID:: CAL000298910	27802 ALISO CREEK RD	W 1/4 - 1/2 (0.497 mi.)	W230	882
ALISO VIEJO AUTO SER EPA ID:: CAL000320715	27802 ALISO CREEK RD	W 1/4 - 1/2 (0.497 mi.)	W232	886
ALISO FOREIGN CAR IN EPA ID:: CAL000310828	27802 ALISO CREEK RD	W 1/4 - 1/2 (0.497 mi.)	W233	887
Lower Elevation	Address	Direction / Distance	Map ID	Page
QPC FIBER OPTIC LLC EPA ID:: CAL000438311	27612 EL LAZO	NE 0 - 1/8 (0.016 mi.)	C20	104
INTERFACE CATHETER S EPA ID:: CAL000418716	27722 EL LAZO	E 0 - 1/8 (0.039 mi.)	D25	121
INTERFACE CATHETER S EPA ID:: CAL000363371	27722 EL LAZO RD.	E 0 - 1/8 (0.039 mi.)	D27	124
THE TORO CO EPA ID:: CAD982324527	27671 LA PAZ	ENE 0 - 1/8 (0.084 mi.)	G49	153
ARCO LAGUNA NIGUEL C EPA ID:: CAL000345961	27491 LA PAZ RD	NE 0 - 1/8 (0.091 mi.)	H58	165
PARTY CITY CORP DBA EPA ID:: CAC002979499	27871 LA PAZ ROAD	SE 0 - 1/8 (0.096 mi.)	E66	246
SEA BREEZE CLEANERS/	27901 LA PAZ RD STE	SE 0 - 1/8 (0.102 mi.)	E79	295

EPA ID:: CAL000300474				
LAGUNA NIGUEL DENTAL EPA ID:: CAL000412458	27901 LA PAZ RD STE	SE 0 - 1/8 (0.102 mi.)	E88	301
MRS GOOCH'S NATURAL EPA ID:: CAL000400003	23932 ALISO CREEK RD	S 0 - 1/8 (0.111 mi.)	I115	396
BROTHERS CLEANERS EPA ID:: CAL000402661	27932 LA PAZ RD STE	SE 0 - 1/8 (0.123 mi.)	J135	421
FRANK SARKEES EPA ID:: CAC002977486	28131 CAMELLIA COURT	SE 1/4 - 1/2 (0.266 mi.)	M169	556
CAPISTRANO USD/ALISO EPA ID:: CAL000116838	28000 WOLVERINE WAY	WNW 1/4 - 1/2 (0.274 mi.)	O171	569
PETCO STORE #5115 EPA ID:: CAL000388253	27281 LA PAZ RD STE	NNE 1/4 - 1/2 (0.338 mi.)	Q178	654
SPROUTS FARMERS MARK EPA ID:: CAL000424002	27271 LA PAZ RD	NNE 1/4 - 1/2 (0.348 mi.)	Q179	655
BANFIELD PET HOSPITA EPA ID:: CAL000432203	27261 LA PAZ RD #H	NNE 1/4 - 1/2 (0.358 mi.)	Q181	666
SALLY BEAUTY SUPPLIE EPA ID:: CAL000412043	27261 LA PAZ RD STE	NNE 1/4 - 1/2 (0.358 mi.)	Q183	668
SPARKLING CLEANERS EPA ID:: CAL000273575	27261 LA PAZ RD STE	NNE 1/4 - 1/2 (0.358 mi.)	Q186	675

FINDS: The Facility Index System contains both facility information and "pointers" to other sources of information that contain more detail. These include: RCRIS; Permit Compliance System (PCS); Aerometric Information Retrieval System (AIRS); FATES (FIFRA [Federal Insecticide Fungicide Rodenticide Act] and TSCA Enforcement System, FTTS [FIFRA/TSCA Tracking System]; CERCLIS; DOCKET (Enforcement Docket used to manage and track information on civil judicial enforcement cases for all environmental statutes); Federal Underground Injection Control (FURS); Federal Reporting Data System (FRDS); Surface Impoundments (SIA); TSCA Chemicals in Commerce Information System (CICS); PADS; RCRA-J (medical waste transporters/disposers); TRIS; and TSCA. The source of this database is the U.S. EPA/NTIS.

A review of the FINDS list, as provided by EDR, and dated 02/15/2019 has revealed that there are 30 FINDS sites within approximately 0.25 miles of the target property.

Equal/Higher Elevation	Address	Direction / Distance	Map ID	Page
KOHL'S DEPARTMENT ST Registry ID:: 110070475083	27380 HEATHER RIDGE	NNE 0 - 1/8 (0.081 mi.)	F47	151
WALMART #2206 Registry ID:: 110040518197	27470 ALICIA PKWY	N 0 - 1/8 (0.102 mi.)	F69	249
ROHM BUILDING & DEVE Registry ID:: 110070407073	27470 ALICIA PKWY.	N 0 - 1/8 (0.102 mi.)	F73	279
CIRCLE K STORES INC. Registry ID:: 110065049575	27430 ALICIA PKWY	NNW 1/8 - 1/4 (0.136 mi.)	K139	426
VISTA PAINT #49 Registry ID:: 110066772077	27450 ALICIA PKWY	N 1/8 - 1/4 (0.149 mi.)	K154	505
VONS STORE NO 2508 Registry ID:: 110055074841	27320 ALICIA PKWY	N 1/8 - 1/4 (0.241 mi.)	N164	539
2508 VONS A SAFEWAY	27320 ALICIA PKWY	N 1/8 - 1/4 (0.241 mi.)	N165	542

Registry ID:: 110066492897

Lower Elevation	Address	Direction / Distance	Map ID	Page
G S A LAGUNA NIGUEL Registry ID:: 110041450346	UNKNOWN	0 - 1/8 (0.000 mi.)	B17	102
QPC FIBER OPTIC LLC Registry ID:: 110070485399	27612 EL LAZO	NE 0 - 1/8 (0.016 mi.)	C19	103
INTERFACE CATHETER S Registry ID:: 110070422805	27722 EL LAZO	E 0 - 1/8 (0.039 mi.)	D28	125
INTERFACE CATHETER S Registry ID:: 110070476658	27722 EL LAZO RD.	E 0 - 1/8 (0.039 mi.)	D30	127
24-HOUR FITNESS/ CLU Registry ID:: 110065284132	27921 S LA PAZ RD	SSE 0 - 1/8 (0.047 mi.)	E33	131
ITOP LA MONTE ACADEM Registry ID:: 110011786914	27841 LA PAZ RD	ESE 0 - 1/8 (0.062 mi.)	D39	142
LAGUNA NIGUEL CITY - Registry ID:: 110066725477	27801 LA PAZ	ESE 0 - 1/8 (0.070 mi.)	D40	142
THE TORO CO Registry ID:: 110002794762	27671 LA PAZ	ENE 0 - 1/8 (0.084 mi.)	G49	153
ARCO FACILITY NO 059 Registry ID:: 110012202124	27491 LA PAZ RD	NE 0 - 1/8 (0.091 mi.)	H55	161
ARCO LAGUNA NIGUEL C Registry ID:: 110065059288	27491 LA PAZ RD	NE 0 - 1/8 (0.091 mi.)	H57	164
HOME DEPOT USA INC H Registry ID:: 110024247233	27401 LA PAZ RD	NE 0 - 1/8 (0.093 mi.)	H64	245
RALPHS GROCERY #34 Registry ID:: 110065035508	27871 LA PAZ ROAD	SE 0 - 1/8 (0.096 mi.)	E65	245
PARTY CITY CORP DBA Registry ID:: 110070436562	27871 LA PAZ ROAD	SE 0 - 1/8 (0.096 mi.)	E67	247
SEA BREEZE CLEANERS/ Registry ID:: 110070469791	27901 LA PAZ RD STE	SE 0 - 1/8 (0.102 mi.)	E78	295
LAGUNA NIGUEL DENTAL Registry ID:: 110070422661	27901 LA PAZ RD STE	SE 0 - 1/8 (0.102 mi.)	E87	301
BIRTCHER NIGUEL CORP Registry ID:: 110065083867	27611 LA PAZ	ENE 0 - 1/8 (0.106 mi.)	C102	316
MOULTON NIGUEL WD DR Registry ID:: 110070145138	27500 LA PAZ	NE 0 - 1/8 (0.110 mi.)	H105	333
MOULTON NIGUEL WATER Registry ID:: 110065011917	27500 LA PAZ	NE 0 - 1/8 (0.110 mi.)	H107	333
WHOLE FOODS MARKET # Registry ID:: 110065282839	23932 ALISO CREEK RO	S 0 - 1/8 (0.111 mi.)	I113	387
TAKE SIXTY ONE HOUR Registry ID:: 110006472370	23952 ALISO CREEK RD	S 0 - 1/8 (0.111 mi.)	I117	399
VILLAGE ONE HOUR CLE Registry ID:: 110002835567	23984 ALISO CREEK RD	S 0 - 1/8 (0.111 mi.)	I118	401
BROTHERS CLEANERS	27932 LA PAZ RD STE	SE 0 - 1/8 (0.123 mi.)	J131	419

Registry ID:: 110070418326

WALGREENS #6975 27982 LA PAZ RD SE 1/8 - 1/4 (0.141 mi.) E151 502

Registry ID:: 110062908652

ECHO: ECHO provides integrated compliance and enforcement information for about 800,000 regulated facilities nationwide.

A review of the ECHO list, as provided by EDR, and dated 04/07/2019 has revealed that there are 22 ECHO sites within approximately 0.25 miles of the target property.

Equal/Higher Elevation	Address	Direction / Distance	Map ID	Page
KOHL'S DEPARTMENT ST Registry ID: 110070475083	27380 HEATHER RIDGE	NNE 0 - 1/8 (0.081 mi.)	F47	151
WALMART #2206 Registry ID: 110040518197	27470 ALICIA PKWY	N 0 - 1/8 (0.102 mi.)	F69	249
ROHM BUILDING & DEVE Registry ID: 110070407073	27470 ALICIA PKWY.	N 0 - 1/8 (0.102 mi.)	F73	279
CIRCLE K STORES INC. Registry ID: 110065049575	27430 ALICIA PKWY	NNW 1/8 - 1/4 (0.136 mi.)	K139	426
VISTA PAINT #49 Registry ID: 110066772077	27450 ALICIA PKWY	N 1/8 - 1/4 (0.149 mi.)	K154	505
VONS STORE NO 2508 Registry ID: 110055074841	27320 ALICIA PKWY	N 1/8 - 1/4 (0.241 mi.)	N164	539
Lower Elevation	Address	Direction / Distance	Map ID	Page
QPC FIBER OPTIC LLC Registry ID: 110070485399	27612 EL LAZO	NE 0 - 1/8 (0.016 mi.)	C19	103
INTERFACE CATHETER S Registry ID: 110070422805	27722 EL LAZO	E 0 - 1/8 (0.039 mi.)	D28	125
INTERFACE CATHETER S Registry ID: 110070476658	27722 EL LAZO RD.	E 0 - 1/8 (0.039 mi.)	D30	127
THE TORO CO Registry ID: 110002794762	27671 LA PAZ	ENE 0 - 1/8 (0.084 mi.)	G49	153
ARCO FACILITY NO 059 Registry ID: 110012202124	27491 LA PAZ RD	NE 0 - 1/8 (0.091 mi.)	H55	161
ARCO LAGUNA NIGUEL C Registry ID: 110065059288	27491 LA PAZ RD	NE 0 - 1/8 (0.091 mi.)	H57	164
HOME DEPOT USA INC H Registry ID: 110024247233	27401 LA PAZ RD	NE 0 - 1/8 (0.093 mi.)	H64	245
PARTY CITY CORP DBA Registry ID: 110070436562	27871 LA PAZ ROAD	SE 0 - 1/8 (0.096 mi.)	E67	247
SEA BREEZE CLEANERS/ Registry ID: 110070469791	27901 LA PAZ RD STE	SE 0 - 1/8 (0.102 mi.)	E78	295
LAGUNA NIGUEL DENTAL Registry ID: 110070422661	27901 LA PAZ RD STE	SE 0 - 1/8 (0.102 mi.)	E87	301
MOULTON NIGUEL WD DR	27500 LA PAZ	NE 0 - 1/8 (0.110 mi.)	H105	333

Registry ID: 110070145138				
WHOLE FOODS MARKET # Registry ID: 110065282839	23932 ALISO CREEK RO	S 0 - 1/8 (0.111 mi.)	<i>l</i> 1113	387
TAKE SIXTY ONE HOUR Registry ID: 110006472370	23952 ALISO CREEK RD	S 0 - 1/8 (0.111 mi.)	l117	399
VILLAGE ONE HOUR CLE Registry ID: 110002835567	23984 ALISO CREEK RD	S 0 - 1/8 (0.111 mi.)	<i>l</i> 1118	401
BROTHERS CLEANERS Registry ID: 110070418326	27932 LA PAZ RD STE	SE 0 - 1/8 (0.123 mi.)	J131	419
WALGREENS #6975 Registry ID: 110062908652	27982 LA PAZ RD	SE 1/8 - 1/4 (0.141 mi.)	E151	502

DRYCLEANERS: A list of drycleaner related facilities that have EPA ID numbers. These are facilities with certain SIC codes: power laundries, family and commercial; garment pressing and cleaners' agents; linen supply; coin-operated laundries and cleaning; drycleaning plants except rugs; carpet and upholster cleaning; industrial launderers; laundry and garment services.

A review of the DRYCLEANERS list, as provided by EDR, has revealed that there are 25 DRYCLEANERS sites within approximately 0.5 miles of the target property.

Equal/Higher Elevation	Address	Direction / Distance	Map ID	Page
CALIFORNIA CLEANERS Database: DRYCLEAN SOUTH CO.	27832 ALISO CREEK RD AST, Date of Government Version: 0	` ,	T208	824
ALISO HILL CLEANERS Database: DRYCLEANERS, Date of EPA Id: CAD983647140	27792 ALISO CREEK RD f Government Version: 03/01/2019	W 1/4 - 1/2 (0.468 mi.)	W216	847
ALISO HILL CLEANERS Database: DRYCLEAN SOUTH CO.	27792 ALISO CREEK RD AST, Date of Government Version: 0	` '	W217	849
	27792 ALISO CREEK RD AST, Date of Government Version: 0	W 1/4 - 1/2 (0.468 mi.) 3/19/2019	W218	849
Lower Elevation	Address	Direction / Distance	Map ID	Page
CELEBRITY II CLEANER Database: DRYCLEAN SOUTH CO.	27901 LA PAZ RD SUIT AST, Date of Government Version: 0:	,	E80	296
LIDO CLEANERS, MICHA Database: DRYCLEAN SOUTH CO.	27901 LA PAZ RD SUIT AST, Date of Government Version: 0:	'	E82	298
•	27901 LA PAZ RD SUIT AST, Date of Government Version: 0	'	E83	299
, -	27901 LA PAZ RD STE AST, Date of Government Version: 0	SE 0 - 1/8 (0.102 mi.) 3/19/2019	E86	300
SEA BREEZE CLEANERS/ Database: DRYCLEANERS, Date of EPA Id: CAL000300474	27901 LA PAZ RD STE f Government Version: 03/01/2019	SE 0 - 1/8 (0.102 mi.)	E90	304
SEABREEZE CLEANERS Database: DRYCLEAN SOUTH CO.	27901 LA PAZ RD STE AST, Date of Government Version: 0	SE 0 - 1/8 (0.102 mi.) 3/19/2019	E91	306
LIDO CLEANERS Database: DRYCLEANERS, Date of	27901 LA PAZ RD STE f Government Version: 03/01/2019	SE 0 - 1/8 (0.102 mi.)	E92	307

EPA Id: CAL000253080 EPA Id: CAL000292112				
VILLAGE ONE HOUR CLE Database: DRYCLEANERS, Date of Gove EPA Id: CAL000285316 EPA Id: CAD982505166	23984 ALISO CREEK RD ernment Version: 03/01/2019	S 0 - 1/8 (0.111 mi.)	<i>1118</i>	401
VILLAGE CLEANERS Database: DRYCLEAN SOUTH COAST, I	23984 ALISO CREEK ST Date of Government Version: 03/	,	I119	406
VILLAGE 1-HOUR CLEAN Database: DRYCLEAN SOUTH COAST, I	23984 ALISO CREEK RD Date of Government Version: 03/	S 0 - 1/8 (0.111 mi.) 19/2019	I120	406
VILLAGE 1 HR CLEANER Database: DRYCLEAN SOUTH COAST, I	23984 ALISO CREEK RD Date of Government Version: 03/	S 0 - 1/8 (0.111 mi.) 19/2019	I121	407
VILLAGE 1 HR CLEANER Database: DRYCLEAN SOUTH COAST, I	23984 ALISO CREEK RD Date of Government Version: 03/	S 0 - 1/8 (0.111 mi.) 19/2019	I122	408
Y S CLEANERS Database: DRYCLEANERS, Date of Gove EPA Id: CAL000041199	27932 LA PAZ RD SUIT ernment Version: 03/01/2019	SE 0 - 1/8 (0.123 mi.)	J127	416
Y S CLEANERS Database: DRYCLEAN SOUTH COAST, I	27932 LA PAZ RD SUIT Date of Government Version: 03/	,	J129	418
BROTHERS' CLEANERS Database: DRYCLEAN SOUTH COAST, I	27932 LA PAZ RD SUIT Date of Government Version: 03/	,	J134	421
BROTHERS CLEANERS Database: DRYCLEANERS, Date of Gove EPA Id: CAL000402661	27932 LA PAZ RD STE ernment Version: 03/01/2019	SE 0 - 1/8 (0.123 mi.)	J136	422
Y S CLEANERS, SUNG W Database: DRYCLEAN SOUTH COAST, I	27932 LA PAZ RD STE Date of Government Version: 03/	SE 0 - 1/8 (0.123 mi.) 19/2019	J137	423
SPARKLING CLEANERS Database: DRYCLEAN SOUTH COAST, I	27261 LA PAZ RD #C Date of Government Version: 03/	NNE 1/4 - 1/2 (0.358 mi.) 19/2019	Q182	667
SPARKLING CLEANERS Database: DRYCLEANERS, Date of Gove EPA Id: CAL000271312 EPA Id: CAL000273575	27261 LA PAZ RD STE ernment Version: 03/01/2019	NNE 1/4 - 1/2 (0.358 mi.)	Q185	673
SPARKING CLEANERS, M Database: DRYCLEAN SOUTH COAST, I	27261 LA PAZ RD #C Date of Government Version: 03/	NNE 1/4 - 1/2 (0.358 mi.) 19/2019	Q187	676
SPARKLING CLEANERS Database: DRYCLEAN SOUTH COAST, I		NNE 1/4 - 1/2 (0.358 mi.) 19/2019	Q189	677

EMI: Toxics and criteria pollutant emissions data collected by the ARB and local air pollution agencies

A review of the EMI list, as provided by EDR, and dated 12/31/2017 has revealed that there are 3 EMI sites within approximately 0.25 miles of the target property.

Lower Elevation	Address	Direction / Distance	Map ID	Page
JAMES HARDIE IRRIGAT Facility ld: 75715	27671 LA PAZ RD	ENE 0 - 1/8 (0.084 mi.)	G51	156
VILLAGE 1-HOUR CLEAN	23984 ALISO CREEK RD	S 0 - 1/8 (0.111 mi.)	I123	408

Facility Id: 56333

Y S CLEANERS, SUNG W 27932 LA PAZ RD 'E' SE 0 - 1/8 (0.123 mi.) J130 418

Facility Id: 77668

ENF: A listing of Water Board Enforcement Actions. Formal is everything except Oral/Verbal Communication, Notice of Violation, Expedited Payment Letter, and Staff Enforcement Letter.

A review of the ENF list, as provided by EDR, and dated 11/01/2018 has revealed that there is 1 ENF site within approximately 0.25 miles of the target property.

Lower Elevation	Address	Direction / Distance	Map ID	Page
MOULTON NIGUEL WATER	27500 LA PAZ ROAD	NE 0 - 1/8 (0.110 mi.)	H108	334
Status: Historical				
Status: Withdrawn				
Status: Active				
Facility Id: 631585				

HAZNET: The data is extracted from the copies of hazardous waste manifests received each year by the DTSC. The annual volume of manifests is typically 700,000-1,000,000 annually, representing approximately 350,000-500,000 shipments. Data from non-California manifests & continuation sheets are not included at the present time. Data are from the manifests submitted without correction, and therefore many contain some invalid values for data elements such as generator ID, TSD ID, waste category, & disposal method. The source is the Department of Toxic Substance Control is the agency. This database begins with calendar year 1993.

A review of the HAZNET list, as provided by EDR, and dated 12/31/2017 has revealed that there are 49 HAZNET sites within approximately 0.25 miles of the target property.

Equal/Higher Elevation	Address	Direction / Distance	Map ID	Page
KOHL'S DEPARTMENT ST GEPAID: CAL000356150	27380 HEATHER RIDGE	NNE 0 - 1/8 (0.081 mi.)	F45	148
WALMART #2206 GEPAID: CAR000205617	27470 ALICIA PKWY	N 0 - 1/8 (0.102 mi.)	F72	250
WAL-MART STORE #2206 GEPAID: CAL000157016	27470 ALICIA PKWY	N 0 - 1/8 (0.102 mi.)	F74	280
EXXONMOBIL OIL CORP GEPAID: CAL000125658	27430 ALICIA PKWY	NNW 1/8 - 1/4 (0.136 mi.)	K142	429
CIRCLE K STORE #2709 GEPAID: CAL000369549	27430 ALICIA PKWY	NNW 1/8 - 1/4 (0.136 mi.)	K143	430
SCE NIGUEL SUBSTATIO GEPAID: CAL000345815	27450 ALICIA PKWY	N 1/8 - 1/4 (0.149 mi.)	K155	505
ALISO VIEJO ANIMAL H GEPAID: CAL000099172	24038 ALISO CREEK RD	SE 1/8 - 1/4 (0.215 mi.)	M162	535
VONS STORE #2508 GEPAID: CAL000353950	27320 ALICIA PKWY	N 1/8 - 1/4 (0.241 mi.)	N166	542
2508 VONS A SAFEWAY GEPAID: CAR000000638	27320 ALICIA PKWY	N 1/8 - 1/4 (0.241 mi.)	N167	544
Lower Elevation	Address	Direction / Distance	Map ID	Page
UNIVISION BIRTCHER B	27632 EL LAZO RD BLD	NE 0 - 1/8 (0.011 mi.)	C18	102

GEPAID: CAP982459174				
INTERFACE ASSOCIATES GEPAID: CAC002276769	27752 EL LAZO RD	E 0 - 1/8 (0.022 mi.)	D22	105
INTERFACE ASSOCIATES GEPAID: CAL000218752	27752 EL LAZO	E 0 - 1/8 (0.022 mi.)	D23	108
AMORPHOUS TECHNOGIES GEPAID: CAL000106906	27722 EL LAZO ROAD	E 0 - 1/8 (0.039 mi.)	D26	122
INTERFACE CATHETER S GEPAID: CAL000363371	27722 EL LAZO	E 0 - 1/8 (0.039 mi.)	D29	126
INTERFACE CATHETER S GEPAID: CAL000418716	27722 EL LAZO	E 0 - 1/8 (0.039 mi.)	D31	128
MINUTEMAN PRESS GEPAID: CAC002738673	24051 SHELLEY RD	ESE 0 - 1/8 (0.045 mi.)	D32	130
ORCHARD SUPPLY HARDW GEPAID: CAL000191243	27921 LA PAZ RD	SSE 0 - 1/8 (0.047 mi.)	E36	138
BIRTCHER NIGUEL GEPAID: CAC001039216	27841 LA PAZ RD	ESE 0 - 1/8 (0.062 mi.)	D37	140
BIRTCHER NIGUEL GEPAID: CAC001212480	27841 LA PAZ RD	ESE 0 - 1/8 (0.062 mi.)	D38	141
DELPHI COMPONENTS IN GEPAID: CAL000016670	27721 A LA PAZ ROAD	E 0 - 1/8 (0.072 mi.)	D43	146
THE TORO COMPANY GEPAID: CAD982324527	27671 LA PAZ	ENE 0 - 1/8 (0.084 mi.)	G48	152
CHAPLIN WALTERS INTE GEPAID: CAC002596711	27671 LA PAZ RD	ENE 0 - 1/8 (0.084 mi.)	G50	156
IMAGYN MEDICAL INC GEPAID: CAL000079475	27651 LA PAZ RD	NE 0 - 1/8 (0.087 mi.)	C52	157
BP WEST COAST PRODUC GEPAID: CAR000101691	27491 LA PAZ RD	NE 0 - 1/8 (0.091 mi.)	H53	159
ARCO PRODUCTS COMPAN GEPAID: CAL000083423	27491 LA PAZ	NE 0 - 1/8 (0.091 mi.)	H56	163
ARCO LAGUNA NIGUEL C GEPAID: CAL000345961	27491 LA PAZ RD	NE 0 - 1/8 (0.091 mi.)	H59	166
BP WEST COAST PRODUC GEPAID: CAL000244384	27491 LA PAZ RD	NE 0 - 1/8 (0.091 mi.)	H60	222
HOME DEPOT 1077 GEPAID: CAL000259944	27401 LAPAZ RD	NE 0 - 1/8 (0.093 mi.)	H61	223
HOMEBASE #83 GEPAID: CAL922792613	27401 LA PAZ	NE 0 - 1/8 (0.093 mi.)	H62	224
HOME DEPOT USA INC H GEPAID: CAR000167494	27401 LA PAZ RD	NE 0 - 1/8 (0.093 mi.)	H63	226
RALPHS GROCERY #34 GEPAID: CAL000320350	27871 LA PAZ RD	SE 0 - 1/8 (0.096 mi.)	E68	247
SEA BREEZE CLEANERS GEPAID: CAL000300474	27901 LA PAZ RD STE	SE 0 - 1/8 (0.102 mi.)	E77	284
CELEBRITY II CLEANER	27901 LA PAZ RD STE	SE 0 - 1/8 (0.102 mi.)	E81	297

GEPAID: CAL000253080				
LIDO CLEANERS GEPAID: CAL000292112	27901 LA PAZ RD STE	SE 0 - 1/8 (0.102 mi.)	E84	299
LAGUNA NIGUEL DENTAL GEPAID: CAL000223027	27901 LA PAZ RD STE	SE 0 - 1/8 (0.102 mi.)	E89	302
SEA BREEZE CLEANERS/ GEPAID: CAL000222089	27901 LA PAZ RD STE	SE 0 - 1/8 (0.102 mi.)	E90	304
INTERTEK TESTING SER GEPAID: CAC002368351	27611 LA PAZ RD STE	ENE 0 - 1/8 (0.106 mi.)	C95	311
INTERTEK TESTING SER GEPAID: CAC002605622	27611 LA PAZ RD STE	ENE 0 - 1/8 (0.106 mi.)	C98	314
LAGUNA NIGUEL DENTIS GEPAID: CAL000100745	23876 ALISO CREEK	S 0 - 1/8 (0.110 mi.)	I111	384
ALISO CREEK PRINTING GEPAID: CAL000082411	23862 ALISO CREEK RD	SSW 0 - 1/8 (0.110 mi.)	I112	386
MRS GOOCH'S NATURAL GEPAID: CAL000400003	23932 ALISO CREEK RD	S 0 - 1/8 (0.111 mi.)	I114	388
TAKE SIXTY ONE HOUR GEPAID: CAL000082271	23952 ALISO CREEK RD	S 0 - 1/8 (0.111 mi.)	I116	398
VILLAGE ONE HOUR CLE GEPAID: CAD982505166	23984 ALISO CREEK RD	S 0 - 1/8 (0.111 mi.)	I118	401
VILLAGE ONE HOUR CLE GEPAID: CAL000285316	23984 ALISO CREEK RD	S 0 - 1/8 (0.111 mi.)	l124	409
Y S CLEANERS GEPAID: CAL000041199	27932 LA PAZ RD SUIT	SE 0 - 1/8 (0.123 mi.)	J128	416
M SONIA TAPIA DDS GEPAID: CAL000100739	27932 LA PAZ ROAD SU	SE 0 - 1/8 (0.123 mi.)	J132	419
WALGREENS #6975 GEPAID: CAL000323438	27982 LA PAZ RD	SE 1/8 - 1/4 (0.141 mi.)	E148	493
SOUTHERN CALIFORNIA GEPAID: CAC002661431	27600 ALICIA PKWY	SW 1/8 - 1/4 (0.144 mi.)	153	504
THOMAS MARSHALL GEPAID: CAC002879444	28136 BLUEBELL DR	SE 1/8 - 1/4 (0.249 mi.)	M168	555

HIST CORTESE: The sites for the list are designated by the State Water Resource Control Board [LUST], the Integrated Waste Board [SWF/LS], and the Department of Toxic Substances Control [CALSITES]. This listing is no longer updated by the state agency.

A review of the HIST CORTESE list, as provided by EDR, and dated 04/01/2001 has revealed that there are 4 HIST CORTESE sites within approximately 0.75 miles of the target property.

Equal/Higher Elevation	Address	Direction / Distance	Map ID	Page
LAGUNA NIGUEL REGION Reg ld: 9UT1168	28241 LA PAZ	SSE 1/4 - 1/2 (0.458 mi.)	S212	840
PEPSI COLA Reg ld: 9UT3772	27717 ALISO CREEK RD	W 1/2 - 1 (0.606 mi.)	Y243	969
Lower Elevation	Address	Direction / Distance	Map ID	Page
BIRTCHER NIGUEL FACI	27611 LA PAZ RD	ENE 0 - 1/8 (0.106 mi.)	C93	308

Reg Id: 9UT3160

MOBIL STATION #18-17 26996 LA PAZ NNE 1/2 - 1 (0.549 mi.) X240 957

Reg Id: 9UT3172 Reg Id: 9UT3635 Reg Id: 9UT1751

NPDES: A listing of NPDES permits, including stormwater.

A review of the NPDES list, as provided by EDR, and dated 05/13/2019 has revealed that there are 2 NPDES sites within approximately 0.25 miles of the target property.

Lower Elevation	Address	Direction / Distance	Map ID	Page
LAGUNA NIGUEL CITY - Facility Status: Active	27801 LA PAZ ROAD	ESE 0 - 1/8 (0.070 mi.)	D41	142
MOULTON NIGUEL WD DR Facility Status: Historical Facility Status: Active	27500 LA PAZ ROAD	NE 0 - 1/8 (0.110 mi.)	H109	382

WDS: California Water Resources Control Board - Waste Discharge System.

A review of the WDS list, as provided by EDR, and dated 06/19/2007 has revealed that there are 3 WDS sites within approximately 0.25 miles of the target property.

Lower Elevation	Address	Direction / Distance	Map ID	Page
LAGUNA NIGUEL MS4 Facility Status: A Facility Id: 9 0000511S3	27821 LA PAZ RD	ESE 0 - 1/8 (0.072 mi.)	D42	145
MOULTON NIGUEL WATER Facility Status: A Facility Id: 9 000000775	27500 LA PAZ ROAD	NE 0 - 1/8 (0.110 mi.)	H108	334
MOULTON NIGUEL WD-HY Facility Status: A Facility Id: 9 000001038	27500 LA PAZ RD	NE 0 - 1/8 (0.110 mi.)	H110	383

CIWQS: The California Integrated Water Quality System (CIWQS) is a computer system used by the State and Regional Water Quality Control Boards to track information about places of environmental interest, manage permits and other orders, track inspections, and manage violations and enforcement activities.

A review of the CIWQS list, as provided by EDR, and dated 03/05/2019 has revealed that there are 5 CIWQS sites within approximately 0.25 miles of the target property.

Equal/Higher Elevation	Address	Direction / Distance	Map ID	Page
KOHLS DEPT STORES	27380 HEATHER RIDGE	NNE 0 - 1/8 (0.081 mi.)	F44	148
Lower Elevation	Address	Direction / Distance	Map ID	Page
LAGUNA NIGUEL CITY -	27801 LA PAZ ROAD	ESE 0 - 1/8 (0.070 mi.)	D41	142
MOULTON NIGUEL WATER	27500 LA PAZ ROAD	NE 0 - 1/8 (0.110 mi.)	H108	334
MOULTON NIGUEL WD DR	27500 LA PAZ ROAD	NE 0 - 1/8 (0.110 mi.)	H109	382

Lower Elevation	Address	Direction / Distance	Map ID	Page
WALGREEN STORN NO 69	27982 LA PAZ RD	SE 1/8 - 1/4 (0.141 mi.)	E150	501

CERS: The CalEPA Regulated Site Portal database combines data about environmentally regulated sites and facilities in California into a single database. It combines data from a variety of state and federal databases, and provides an overview of regulated activities across the spectrum of environmental programs for any given location in California. These activities include hazardous materials and waste, state and federal cleanups, impacted ground and surface waters, and toxic materials

A review of the CERS list, as provided by EDR, and dated 04/09/2019 has revealed that there are 20 CERS sites within approximately 0.25 miles of the target property.

Equal/Higher Elevation	Address	Direction / Distance	Map ID	Page	
WALMART #2206	27470 ALICIA PKWY	N 0 - 1/8 (0.102 mi.)	F72	250	
CIRCLE K STORES INC.	27430 ALICIA PKWY	NNW 1/8 - 1/4 (0.136 mi.)	K147	435	
SCE NIGUEL SUBSTATIO	27450 ALICIA PKWY	N 1/8 - 1/4 (0.149 mi.)	K155	505	
2508 VONS A SAFEWAY	27320 ALICIA PKWY	N 1/8 - 1/4 (0.241 mi.)	N167	544	
Lower Elevation	Address	Direction / Distance	Map ID	Page	
G S A LAGUNA NIGUEL	UNKNOWN	0 - 1/8 (0.000 mi.)	B16	102	
INTERFACE ASSOCIATES	27752 EL LAZO RD	E 0 - 1/8 (0.022 mi.)	D22	105	
INTERFACE ASSOCIATES	27722 EL LAZO	E 0 - 1/8 (0.039 mi.)	D24	109	
24-HOUR FITNESS/ CLU	27921 S LA PAZ RD	SSE 0 - 1/8 (0.047 mi.)	E34	132	
AVILA'S EL RANCHITO	27941 LA PAZ RD STE	SSE 0 - 1/8 (0.047 mi.)	E35	136	
ARCO LAGUNA NIGUEL C	27491 LA PAZ RD	NE 0 - 1/8 (0.091 mi.)	H59	166	
HOME DEPOT USA INC H	27401 LA PAZ RD	NE 0 - 1/8 (0.093 mi.)	H63	226	
SEA BREEZE CLEANERS	27901 LA PAZ RD STE	SE 0 - 1/8 (0.102 mi.)	E77	284	
BIRTCHER NIGUEL FACI	27611 LA PAZ RD	ENE 0 - 1/8 (0.106 mi.)	C93	308	
MOULTON NIGUEL WATER	27500 LA PAZ	NE 0 - 1/8 (0.110 mi.)	H104	318	
MOULTON NIGUEL WD DR	27500 LA PAZ	NE 0 - 1/8 (0.110 mi.)	H106	333	
MRS GOOCH'S NATURAL	23932 ALISO CREEK RD	S 0 - 1/8 (0.111 mi.)	<i>1114</i>	388	
ORANGE COUNTY FIRE A	24241 AVILA RD	ENE 1/8 - 1/4 (0.167 mi.)	H157	520	
MCDONALD'S #11563	27331 LA PAZ RD	NE 1/8 - 1/4 (0.203 mi.)	L159	523	
CARL'S JR. #1100766	28022 LA PAZ RD	SSE 1/8 - 1/4 (0.210 mi.)	M161	530	
PEI WEI ASIAN DINER,	27321 LA PAZ RD STE	NNE 1/8 - 1/4 (0.240 mi.)	L163	536	

EDR HIGH RISK HISTORICAL RECORDS

EDR Exclusive Records

EDR Hist Auto: EDR has searched selected national collections of business directories and has collected listings of potential gas station/filling station/service station sites that were available to EDR researchers. EDR's review was limited to those categories of sources that might, in EDR's opinion, include gas station/filling station/service station establishments. The categories reviewed included, but were not limited to gas, gas station, gasoline station, filling station, auto, automobile repair, auto service station, service station, etc. This database falls within a category of information EDR classifies as "High Risk Historical Records", or HRHR. EDR's HRHR effort presents unique and sometimes proprietary data about past sites and operations that typically create environmental concerns, but may not show up in current government records searches.

A review of the EDR Hist Auto list, as provided by EDR, has revealed that there are 3 EDR Hist Auto

sites within approximately 0.375 miles of the target property.

Equal/Higher Elevation	Address	Direction / Distance	Map ID	Page	
BP SOLAR	27470 ALICIA PKWY	N 0 - 1/8 (0.102 mi.)	F71	250	
MOBIL CORPORATION	27430 ALICIA PKWY	NNW 1/8 - 1/4 (0.136 mi.)	K140	427	
CORONA DELMAR SHELL	24 BELVEDERE	WSW 1/4 - 1/2 (0.300 mi.)	174	648	

EDR Hist Cleaner: EDR has searched selected national collections of business directories and has collected listings of potential dry cleaner sites that were available to EDR researchers. EDR's review was limited to those categories of sources that might, in EDR's opinion, include dry cleaning establishments. The categories reviewed included, but were not limited to dry cleaners, cleaners, laundry, laundromat, cleaning/laundry, wash & dry etc. This database falls within a category of information EDR classifies as "High Risk Historical Records", or HRHR. EDR's HRHR effort presents unique and sometimes proprietary data about past sites and operations that typically create environmental concerns, but may not show up in current government records searches.

A review of the EDR Hist Cleaner list, as provided by EDR, has revealed that there are 4 EDR Hist Cleaner sites within approximately 0.375 miles of the target property.

Lower Elevation	Address	Direction / Distance	Map ID	Page	
PARS CLEANERS	27901 LA PAZ RD	SE 0 - 1/8 (0.102 mi.)	E85	300	
VILLAGE 1-HR CLEANER	23984 ALISO CREEK RD	S 0 - 1/8 (0.111 mi.)	I125	411	
Y S CLEANERS	27932 LA PAZ RD	SE 0 - 1/8 (0.123 mi.)	J133	420	
SPARKLING CLEANERS	27261 LA PAZ RD	NNE 1/4 - 1/2 (0.358 mi.)	Q188	676	

EDR RECOVERED GOVERNMENT ARCHIVES

Exclusive Recovered Govt. Archives

RGA LUST: The EDR Recovered Government Archive Leaking Underground Storage Tank database provides a list of LUST incidents derived from historical databases and includes many records that no longer appear in current government lists. Compiled from Records formerly available from the State Water Resources Control Board in California.

A review of the RGA LUST list, as provided by EDR, has revealed that there are 3 RGA LUST sites within approximately 0.25 miles of the target property.

Lower Elevation	Address	Direction / Distance	Map ID	Page	
BIRTCHER NIGUEL CORP	27611 LA PAZ RD	ENE 0 - 1/8 (0.106 mi.)	C94	310	
BIRTCHER NIGUEL CORP	27611 LA PAZ	ENE 0 - 1/8 (0.106 mi.)	C97	313	
BIRTCHER NIGUEL FACI	27611 LA PAZ RD	ENE 0 - 1/8 (0.106 mi.)	C101	316	

Due to poor or inadequate address information, the following sites were not mapped. Count: 15 records.

Site Name	Database(s)
-----------	-------------

YE OLDE CLEANING ESTAB DRYCLEANERS
WILLOWTREE ONE HR CLEANERS
WILLOWTREE ONE HR CLEANERS SHIN KA
DRYCLEANERS
DRYCLEANERS

WILLOW TREE ONE HR CLEANERS SHIN KA DRYCLEANERS
WILLOW TREE CLEANERS DRYCLEANERS, HAZNET

SUNNY FRESH CLEANERS VII,GREG KEAR
BEASLEY'S LAGUNA HILLS CLEANERS, J
DRYCLEANERS
DRYCLEANERS

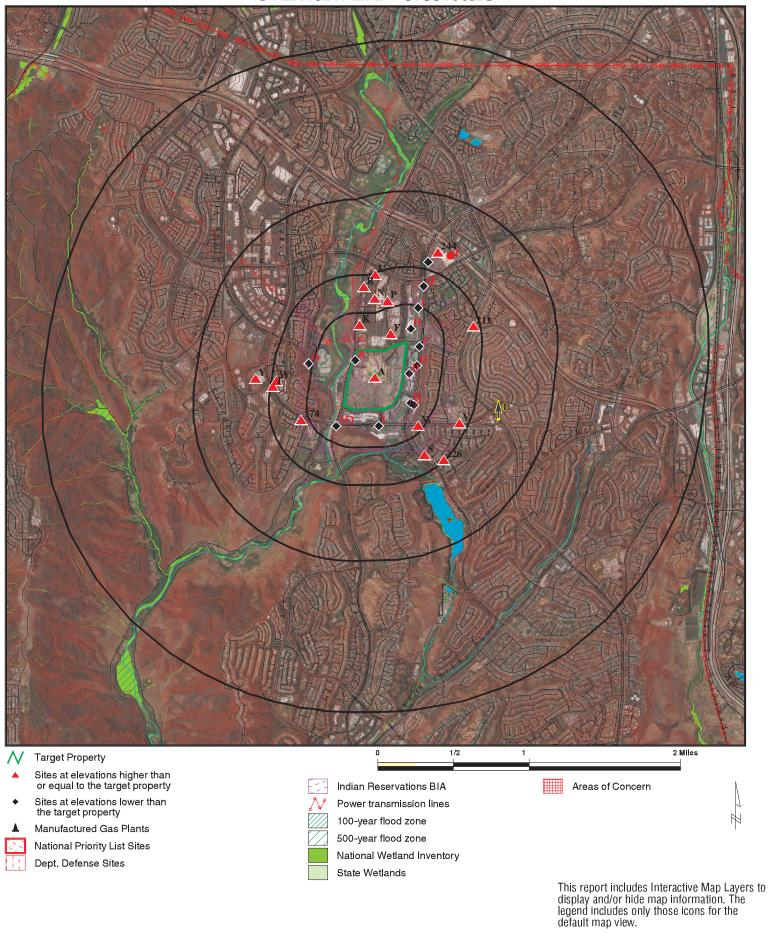
WILLOW TREE CLEANERS DRYCLEANERS
LAGUNA HILLS CLEANERS DRYCLEANERS

WILLOW TREE CLEANERS, YOUNG SOOK K DRYCLEANERS
POLO CLEANERS
DRYCLEANERS
DRYCLEANERS

RITZ CARLTON HOTEL CO DRYCLEANERS
RITZ CARLTON HOTEL DRYCLEANERS
LEISURE WORLD MAINTENANCE YARD LUST, EMI

MOBIL LUST
MOBIL LUST

OVERVIEW MAP - 5739100.2S



SITE NAME: Chet Hollifield Federal Building

24000 Avila Road ADDRESS:

Laguna Niguel CA 92677 33.560071 / 117.713357 LAT/LONG:

CLIENT: CONTACT: Potomac-Hudson Engineering,Inc

Christopher Rua INQUIRY#: 5739100.2s

August 05, 2019 8:17 am DATE:

DETAIL MAP - 5739100.2S



SITE NAME: Chet Hollifield Federal Building

24000 Avila Road ADDRESS:

Laguna Niguel CA 92677 33.560071 / 117.713357 LAT/LONG:

CLIENT: CONTACT: Potomac-Hudson Engineering,Inc

Christopher Rua INQUIRY#: 5739100.2s

August 05, 2019 8:20 am DATE:

Copyright © 2019 EDR, Inc. © 2015 TomTom Rel. 2015.

Database	Search Distance (Miles)	Target Property	< 1/8	1/8 - 1/4	1/4 - 1/2	1/2 - 1	> 1	Total Plotted
STANDARD ENVIRONMENT	TAL RECORDS							
Federal NPL site list								
NPL Proposed NPL NPL LIENS	1.250 1.250 1.250		0 0 0	0 0 0	0 0 0	0 0 0	0 0 0	0 0 0
Federal Delisted NPL sit	e list							
Delisted NPL	1.250		0	0	0	0	0	0
Federal CERCLIS list								
FEDERAL FACILITY SEMS	0.750 0.750		0 0	0 0	0 0	0 0	NR NR	0 0
Federal CERCLIS NFRA	P site list							
SEMS-ARCHIVE	0.750		0	0	0	0	NR	0
Federal RCRA CORRAC	TS facilities li	st						
CORRACTS	1.250		0	0	0	0	0	0
Federal RCRA non-COR	RACTS TSD fa	acilities list						
RCRA-TSDF	0.750		0	0	0	0	NR	0
Federal RCRA generator	rs list							
RCRA-LQG RCRA-SQG RCRA-CESQG	0.500 0.500 0.500	1	0 5 0	2 0 0	2 5 0	NR NR NR	NR NR NR	4 11 0
Federal institutional con engineering controls reg								
LUCIS US ENG CONTROLS US INST CONTROL	0.750 0.750 0.750		0 0 0	0 0 0	0 0 0	0 0 0	NR NR NR	0 0 0
Federal ERNS list								
ERNS	0.250		1	1	NR	NR	NR	2
State- and tribal - equiva	lent NPL							
RESPONSE	1.250		0	0	0	0	0	0
State- and tribal - equiva	lent CERCLIS	3						
ENVIROSTOR	1.250		0	0	2	1	0	3
State and tribal landfill a solid waste disposal site								
SWF/LF	0.750		0	0	0	0	NR	0
State and tribal leaking s	storage tank l	ists						
LUST	0.750	3	2	0	3	7	NR	15

Database	Search Distance (Miles)	Target Property	< 1/8	1/8 - 1/4	1/4 - 1/2	1/2 - 1	> 1	Total Plotted
INDIAN LUST CPS-SLIC	0.750 0.750		0	0 0	0 1	0 0	NR NR	0 1
State and tribal registere	d storage tar	nk lists						
FEMA UST UST AST INDIAN UST	0.500 0.500 0.500 0.500	1 2	0 4 1 0	0 1 0 0	0 4 1 0	NR NR NR NR	NR NR NR NR	0 10 4 0
State and tribal voluntary	cleanup site	es						
INDIAN VCP VCP	0.750 0.750		0	0 0	0 0	0 0	NR NR	0 0
State and tribal Brownfie	lds sites							
BROWNFIELDS	0.750		0	0	0	0	NR	0
ADDITIONAL ENVIRONMEN	TAL RECORDS	<u>s</u>						
Local Brownfield lists								
US BROWNFIELDS	0.750		0	0	0	0	NR	0
Local Lists of Landfill / S Waste Disposal Sites	olid							
WMUDS/SWAT SWRCY HAULERS INDIAN ODI DEBRIS REGION 9 ODI IHS OPEN DUMPS	0.750 0.750 0.250 0.750 0.750 0.750 0.750		0 0 0 0 0	0 0 0 0 0 0	0 0 NR 0 0 0	0 1 NR 0 0 0	NR NR NR NR NR NR	0 1 0 0 0 0
Local Lists of Hazardous Contaminated Sites	waste /							
US HIST CDL HIST Cal-Sites SCH CDL Toxic Pits CERS HAZ WASTE US CDL PFAS	0.250 1.250 0.500 0.250 1.250 0.500 0.250 0.750	1	0 0 0 0 0 6 0	0 0 0 0 0 4 0	NR 0 1 NR 0 15 NR 0	NR 0 NR NR 0 NR NR 0	NR 0 NR NR 0 NR NR	0 0 1 0 0 26 0
Local Lists of Registered	Storage Tar	iks						
SWEEPS UST HIST UST CA FID UST CERS TANKS	0.500 0.500 0.500 0.500	1 2 1 1	1 0 1 2	0 0 0 1	0 1 0 4	NR NR NR NR	NR NR NR NR	2 3 2 8
Local Land Records								
LIENS	0.250		0	0	NR	NR	NR	0

Database	Search Distance (Miles)	Target Property	< 1/8	1/8 - 1/4	1/4 - 1/2	1/2 - 1	> 1	Total Plotted
LIENS 2 DEED	0.250 0.750		0	0	NR 0	NR 0	NR NR	0
Records of Emergency Re	elease Repo	rts						
HMIRS CHMIRS LDS MCS Orange Co. Industrial Site SPILLS 90	0.250 0.250 0.250 0.250 0.250 0.250		0 1 0 0 0	0 8 0 0 0	NR NR NR NR NR	NR NR NR NR NR	NR NR NR NR NR	0 9 0 0 0
Other Ascertainable Reco	rds							
RCRA NonGen / NLR FUDS DOD SCRD DRYCLEANERS US FIN ASSUR EPA WATCH LIST 2020 COR ACTION TSCA TRIS SSTS ROD RMP RAATS PRP PADS ICIS FTTS MLTS COAL ASH DOE COAL ASH EPA PCB TRANSFORMER RADINFO HIST FTTS DOT OPS CONSENT INDIAN RESERV FUSRAP UMTRA LEAD SMELTERS US AIRS US MINES ABANDONED MINES FINDS DOCKET HWC ECHO UXO	0.500 1.250 1.250 0.750 0.250	2	13 0 0 0 0 0 0 0 0 0 0 0 0 0 0 0 0 0 0 0	200000000000000000000000000000000000000	26 0 0 0 RR O RR O R RR RR RR RR O RR RR O O O O O RR O O RR RR	NOOORRARA ORRARA SANA ORRARA ORRANA OOOORRA KAAAAAAAAAAAAAAAAAAAAAAAAAAAAA	N O O R R R R R R R R R R R R R R R R R	41 0 0 0 0 0 0 0 0 0 0 0 0 0 0 0 0 0 0 0
FUELS PROGRAM CA BOND EXP. PLAN Cortese	0.500 1.250 0.750		0 0 0	0 0 0	0 0 0	NR 0 0	NR 0 NR	0 0 0

Database	Search Distance (Miles)	Target Property	< 1/8	1/8 - 1/4	1/4 - 1/2	1/2 - 1	> 1	Total Plotted
CUPA Listings DRYCLEANERS EMI ENF Financial Assurance HAZNET HIST CORTESE HWP HWT MINES MWMP NPDES PEST LIC PROC Notify 65 UIC UIC GEO WASTEWATER PITS WDS WIP MILITARY PRIV SITES PROJECT WDR CIWQS CERS NON-CASE INFO OTHER OIL GAS PROD WATER PONDS SAMPLING POINT WELL STIM PROJ	0.500 0.500 0.250 0.250 0.250 0.250 0.750 1.250 0.500 0.250	1 7 1	0 17 3 1 0 40 1 0 0 0 0 0 0 0 0 0 0 0 0 0 0 0	0 0 0 0 0 0 0 0 0 0 0 0 0 0 0 0 0 0 0	0 8 RR NR R 1 0 0 0 0 0 RR 0 0 RR 0 R 0 R R R R	NR NR NR 2 O R R R R R O O R R O R R R R R R R	NR R R R O R R R R R R R R R R R R R R R	0 25 4 1 0 56 5 0 0 0 0 0 0 0 0 0 0 0 0 0 0 0 0
EDR HIGH RISK HISTORICA	L RECORDS							
EDR Exclusive Records EDR MGP EDR Hist Auto EDR Hist Cleaner EDR RECOVERED GOVERN	1.250 0.375 0.375	/ES	0 1 3	0 1 0	0 1 1	0 NR NR	0 NR NR	0 3 4
Exclusive Recovered Go	vt. Archives							
RGA LF RGA LUST	0.250 0.250	2	0 3	0 0	NR NR	NR NR	NR NR	0 5
- Totals		28	171	46	76	11	0	332

NOTES:

TP = Target Property

NR = Not Requested at this Search Distance

Sites may be listed in more than one database

Map ID MAP FINDINGS

Direction Distance

Distance EDR ID Number
Elevation Site EDR ID Number

A1 ONE SOURCE ENERGY HAZNET S112914661
Target 24000 AVILA RD N/A

Property LAGUNA NIGUEL, CA 92656

Site 1 of 15 in cluster A

Actual: 194 ft.

HAZNET:

Name: ONE SOURCE ENERGY

Address: 24000 AVILA RD

City, State, Zip: LAGUNA NIGUEL, CA 926560000

Year: 2005

GEPAID: CAC002350975

Contact: TOM COBOS/PROJ MGR

Telephone: 7145243999
Mailing Name: Not reported
Mailing Address: 24000 AVILA RD

Mailing City, St, Zip: LAGUNA NIGUEL, CA 926560000

Gen County: Orange
TSD EPA ID: CAT080033681
TSD County: Los Angeles
Tons: 0.025

CA Waste Code: 352-Other organic solids Method: D80-Disposal, Land Fill

Facility County: Orange

Name: ONE SOURCE ENERGY

Address: 24000 AVILA RD

City, State, Zip: LAGUNA NIGUEL, CA 926560000

Year: 2005

GEPAID: CAC002350975

Contact: TOM COBOS/PROJ MGR

Telephone: 7145243999
Mailing Name: Not reported
Mailing Address: 24000 AVILA RD

Mailing City, St, Zip: LAGUNA NIGUEL, CA 926560000

Gen County: Orange
TSD EPA ID: AZD009015389

TSD County: 99 Tons: 0.19

CA Waste Code: 221-Waste oil and mixed oil

Method: R01-Recycler Facility County: Orange

Name: ONE SOURCE ENERGY

Address: 24000 AVILA RD

City, State, Zip: LAGUNA NIGUEL, CA 926560000

Year: 2005

GEPAID: CAC002350975

Contact: TOM COBOS/PROJ MGR

Telephone: 7145243999
Mailing Name: Not reported
Mailing Address: 24000 AVILA RD

Mailing City, St, Zip: LAGUNA NIGUEL, CA 926560000

Gen County: Orange
TSD EPA ID: AZD009015389

TSD County: 99 Tons: 0.19

CA Waste Code: 221-Waste oil and mixed oil

Method: R01-Recycler

Map ID MAP FINDINGS

Direction Distance

EDR ID Number Elevation Site Database(s) **EPA ID Number**

ONE SOURCE ENERGY (Continued)

S112914661

Facility County: Orange

ONE SOURCE ENERGY Name: 24000 AVILA RD Address:

City, State, Zip: LAGUNA NIGUEL, CA 926560000

Year: 2005

GEPAID: CAC002350975

Contact: TOM COBOS/PROJ MGR

Telephone: 7145243999 Mailing Name: Not reported Mailing Address: 24000 AVILA RD

Mailing City, St, Zip: LAGUNA NIGUEL, CA 926560000

Gen County: Orange TSD EPA ID: CAT080033681 TSD County: Los Angeles Tons: 0.025

CA Waste Code: 352-Other organic solids Method: D80-Disposal, Land Fill

Facility County: Orange

Name: ONE SOURCE ENERGY

Address: 24000 AVILA RD

City, State, Zip: LAGUNA NIGUEL, CA 926560000

Year: 2003

GEPAID: CAC002350975

Contact: TOM COBOS/PROJ MGR

Telephone: 7145243999 Mailing Name: Not reported Mailing Address: 24000 AVILA RD

Mailing City, St, Zip: LAGUNA NIGUEL, CA 926560000

Gen County: Orange TSD EPA ID: IND000646943

TSD County: 99 Tons: 0.306

CA Waste Code: 214-Unspecified solvent mixture

Method: R01-Recycler Facility County: Orange

> Click this hyperlink while viewing on your computer to access 27 additional CA_HAZNET: record(s) in the EDR Site Report.

CHET HOLIFIELD BUILDING

24000 AVILA RD Target Property LAGUNA NIGUEL, CA RGA LUST S114595147 N/A

Site 2 of 15 in cluster A

RGA LUST: Actual:

A2

194 ft. Name: CHET HOLIFIELD BUILDING

> Address: 24000 AVILA RD City: LAGUNA NIGUEL State: LAGUNA NIGUEL

2003 CHET HOLIFIELD BUILDING 24000 AVILA RD

Name: CHET HOLIFIELD BUILDING

Address: 24000 AVILA RD City: LAGUNA NIGUEL LAGUNA NIGUEL State:

2002 CHET HOLIFIELD BUILDING 24000 AVILA RD

Map ID MAP FINDINGS

Direction Distance

EDR ID Number Elevation Site **EPA ID Number** Database(s)

CHET HOLIFIELD BUILDING (Continued)

S114595147

Name: CHET HOLIFIELD BUILDING

Address: 24000 AVILA RD City: LAGUNA NIGUEL State: LAGUNA NIGUEL

CHET HOLIFIELD BUILDING 24000 AVILA RD

Name: CHET HOLIFIELD BUILDING

Address: 24000 AVILA RD LAGUNA NIGUEL City: State: LAGUNA NIGUEL

> 2000 CHET HOLIFIELD BUILDING 24000 AVILA RD

Name: CHET HOLIFIELD BUILDING

Address: 24000 AVILA RD City: LAGUNA NIGUEL State: LAGUNA NIGUEL

> CHET HOLIFIELD BUILDING 24000 AVILA RD

Name: CHET HOLIFIELD BUILDING

Address: 24000 AVILA RD City: LAGUNA NIGUEL State: LAGUNA NIGUEL

> CHET HOLIFIELD BUILDING 24000 AVILA RD

CHET HOLIFIELD BUILDING Name:

Address: 24000 AVILA RD Citv: LAGUNA NIGUEL State: LAGUNA NIGUEL

> 1996 CHET HOLIFIELD BUILDING 24000 AVILA RD

Name: CHET HOLIFIELD BUILDING

Address: 24000 AVILA RD City: LAGUNA NIGUEL State: LAGUNA NIGUEL

1995 CHET HOLIFIELD BUILDING 24000 AVILA RD

CHET HOLIFIELD BUILDING Name:

Address: 24000 AVILA RD LAGUNA NIGUEL City: State: LAGUNA NIGUEL

CHET HOLIFIELD BUILDING 24000 AVILA RD

CHET HOLIFIELD BUILDING Name:

Address: 24000 AVILA RD City: LAGUNA NIGUEL State: LAGUNA NIGUEL

> CHET HOLIFIELD BUILDING 24000 AVILA RD

CHET HOLIFIELD FEDERAL BUILDING

Target 24000 AVILA RD STE 4100 **Property** LAGUNA NIGUEL, CA 92677 HAZNET \$112836601 N/A

Site 3 of 15 in cluster A

HAZNET: Actual:

A3

194 ft. Name: CHET HOLIFIELD FEDERAL BUILDING

24000 AVILA RD STE 4100 Address: City, State, Zip: LAGUNA NIGUEL, CA 926770000

Year: 2017

GEPAID: CA7470090203

Contact: SAMANTHA SHINTAKU

Telephone: 9493602033 Mailing Name: Not reported

24000 AVILA RD STE 4100 Mailing Address: LAGUNA NIGUEL, CA 926773422 Mailing City, St, Zip:

Map ID MAP FINDINGS

Direction Distance

Elevation Site Database(s) EPA ID Number

CHET HOLIFIELD FEDERAL BUILDING (Continued)

S112836601

EDR ID Number

Gen County: Orange

TSD EPA ID: CAD009007626
TSD County: Los Angeles
Tons: 32.89

CA Waste Code: 151-Asbestos containing waste

Method: H132-Landfill Or Surface Impoundment That Will Be Closed As Landfill(

To Include On-Site Treatment And/Or Stabilization)

Facility County: Orange

Name: CHET HOLIFIELD FEDERAL BUILDING

Address: 24000 AVILA RD STE 4100 City,State,Zip: LAGUNA NIGUEL, CA 926770000

Year: 2017

GEPAID: CA7470090203

Contact: SAMANTHA SHINTAKU

Telephone: 9493602033 Mailing Name: Not reported

Mailing Address: 24000 AVILA RD STE 4100
Mailing City,St,Zip: LAGUNA NIGUEL, CA 926773422

Gen County: Orange

TSD EPA ID: CAT080013352 TSD County: Los Angeles

Tons: 0.924

CA Waste Code: 134-Aqueous solution with total organic residues less than 10 percent Method: H039-Other Recovery Of Reclamation For Reuse Including Acid

Regeneration, Organics Recovery Ect

Facility County: Orange

Name: CHET HOLIFIELD FEDERAL BUILDING

Address: 24000 AVILA RD STE 4100 City,State,Zip: LAGUNA NIGUEL, CA 926770000

Year: 2017

GEPAID: CA7470090203 Contact: SAMANTHA SHINTAKU

Telephone: 9493602033 Mailing Name: Not reported

Mailing Address: 24000 AVILA RD STE 4100
Mailing City, St, Zip: LAGUNA NIGUEL, CA 926773422

Gen County: Orange
TSD EPA ID: CAT080013352
TSD County: Los Angeles
Tons: 0.924

CA Waste Code: 134-Aqueous solution with total organic residues less than 10 percent Method: H039-Other Recovery Of Reclamation For Reuse Including Acid

Regeneration, Organics Recovery Ect

Facility County: Orange

Name: CHET HOLIFIELD FEDERAL BUILDING

Address: 24000 AVILA RD STE 4100 City,State,Zip: LAGUNA NIGUEL, CA 926770000

Year: 2017

GEPAID: CA7470090203

Contact: SAMANTHA SHINTAKU

Telephone: 9493602033 Mailing Name: Not reported

Mailing Address: 24000 AVILA RD STE 4100
Mailing City,St,Zip: LAGUNA NIGUEL, CA 926773422

MAP FINDINGS Map ID

Direction Distance

EDR ID Number Elevation Site Database(s) **EPA ID Number**

CHET HOLIFIELD FEDERAL BUILDING (Continued)

S112836601

Gen County: Orange

TSD EPA ID: CAL000190080 TSD County: San Joaquin

2.07 Tons:

CA Waste Code: 151-Asbestos containing waste

H132-Landfill Or Surface Impoundment That Will Be Closed As Landfill(Method:

To Include On-Site Treatment And/Or Stabilization)

Facility County: Orange

Name: CHET HOLIFIELD FEDERAL BUILDING

Address: 24000 AVILA RD STE 4100 City,State,Zip: LAGUNA NIGUEL, CA 926770000

Year: 2017

GEPAID: CA7470090203

Contact: SAMANTHA SHINTAKU

Telephone: 9493602033 Mailing Name: Not reported

Mailing Address: 24000 AVILA RD STE 4100 Mailing City, St, Zip: LAGUNA NIGUEL, CA 926773422

Gen County: Orange

TSD EPA ID: CAL000190080 TSD County: San Joaquin

2.07 Tons:

CA Waste Code: 151-Asbestos containing waste

Method: H132-Landfill Or Surface Impoundment That Will Be Closed As Landfill(

To Include On-Site Treatment And/Or Stabilization)

Facility County: Orange

> Click this hyperlink while viewing on your computer to access 90 additional CA_HAZNET: record(s) in the EDR Site Report.

CHET HOLIFIELD BUILDING Α4

24000 AVILA **Target**

LAGUNA NIGUEL, CA 92677 **Property**

Site 4 of 15 in cluster A

FINDS: Actual:

194 ft.

110065434159 Registry ID:

Environmental Interest/Information System

STATE MASTER

Click this hyperlink while viewing on your computer to access additional FINDS: detail in the EDR Site Report.

TC5739100.2s Page 12

FINDS

1023254500

N/A

Direction Distance

Distance Elevation Site EDR ID Number

EDR ID Number

EPA ID Number

A5 CHET HOLIFIELD BUILDING LUST \$113473535

Target 24000 AVILA RD N/A

Property LAGUNA NIGUEL, CA 92677

Site 5 of 15 in cluster A

Actual: ORANGE CO. LUST:

194 ft. Name: CHET HOLIFIELD BUILDING

Address: 24000 AVILA RD

City, State, Zip: LAGUNA NIGUEL, CA 92677

Region: ORANGE Facility Id: 93UT009

Released Substance: Diesel fuel oil and additives, Nos.1-D, 2-D, 2-4; Gasoline-Automotive

(motor gasoline and additives), leaded & unleaded

Date Closed: 02/09/1995
Record ID: RO0002001

A6 ISS ENERGY SERVICES, INC. Target 24000 AVILA RD

Property LAGUNA NIGUEL, CA 92656

Site 6 of 15 in cluster A

Actual: HAZNET: 194 ft. Name: ISS E

Name: ISS ENERGY SERVICES, INC.

Address: 24000 AVILA RD

City, State, Zip: LAGUNA NIGUEL, CA 926560000

Year: 1998

GEPAID: CAC001084400

Contact: MELISSA COLVIN/OFF MGR

Telephone: 7146431027
Mailing Name: Not reported
Mailing Address: 24000 AVILA RD

Mailing City, St, Zip: LAGUNA NIGUEL, CA 926560000

Gen County: Orange

TSD EPA ID: CAT080013352
TSD County: Los Angeles

Tons: 1.9

CA Waste Code: 221-Waste oil and mixed oil

Method: R01-Recycler Facility County: Orange

Name: ISS ENERGY SERVICES, INC.

Address: 24000 AVILA RD

City, State, Zip: LAGUNA NIGUEL, CA 926560000

Year: 1998

GEPAID: CAC001084400

Contact: MELISSA COLVIN/OFF MGR

Telephone: 7146431027
Mailing Name: Not reported
Mailing Address: 24000 AVILA RD

Mailing City,St,Zip: LAGUNA NIGUEL, CA 926560000

Gen County: Orange
TSD EPA ID: CAT080013352
TSD County: Los Angeles

Tons: 1.9

CA Waste Code: 221-Waste oil and mixed oil

Method: R01-Recycler Facility County: Orange

S112866064

N/A

HAZNET

Direction Distance

Distance Elevation Site EDR ID Number

EDR ID Number

EPA ID Number

A7 GENERAL SERVICES ADMINISTRATION HAZNET S112872331

Target 2400 AVILA RD

Property LAGUNA NIGUEL, CA 92677

Site 7 of 15 in cluster A

Actual: HAZNET: 194 ft. Name:

Name: GENERAL SERVICES ADMINISTRATION

Address: 2400 AVILA RD

City, State, Zip: LAGUNA NIGUEL, CA 926770000

Year: 1999

GEPAID: CAC001179896

Contact: US GENERAL SERV ADMINISTRATION

Telephone: 9496431027 Mailing Name: Not reported Mailing Address: 2400 AVILA RD

Mailing City, St, Zip: LAGUNA NIGUEL, CA 926770000

Gen County: Orange
TSD EPA ID: CAD982444481
TSD County: San Bernardino

Tons: 0.924

CA Waste Code: 331-Off-specification, aged or surplus organics

Method: R01-Recycler Facility County: Orange

A8 CHET HOLIFIELD FEDERAL BLDG

Target 24000 AVILA RD

Property LAGUNA NIGUEL, CA 92677

Site 8 of 15 in cluster A

Actual: UST:

194 ft. Name: CHET HOLIFIELD FEDERAL BLDG

Address: 24000 AVILA RD

City, State, Zip: LAGUNA NIGUEL, CA 92677

Facility ID: 10237
Permitting Agency: ORANGE COUNTY
Latitude: 33.5612216
Longitude: -117.7120254

Name: CHET HOLIFIELD FEDERAL BUILDING

Address: 24000 AVILA RD

City,State,Zip: LAGUNA NIGUEL, CA 92677

Facility ID: FA0023992

Permitting Agency: Orange County Environmental Health

Latitude: 33.56244 Longitude: -117.71193

ORANGE CO. UST:

Name: CHET HOLIFIELD FEDERAL BLDG
Address: 24000 AVILA RD STE 4100
City,State,Zip: LAGUNA NIGUEL, CA 92677

Facility ID: FA0023992

N/A

UST U003432848

N/A

Direction Distance

Elevation Site Database(s) EPA ID Number

A9 AST A100150476
Target 24000 AVILA RD STE 4100 N/A

Target 24000 AVILA RD STE 4100 Property LAGUNA NIGUEL, CA

Site 9 of 15 in cluster A

Actual: AST: 194 ft. Na

Name: Not reported

Address: 24000 AVILA RD STE 4100

City/Zip: LAGUNA NIGUEL,

Certified Unified Program Agencies: Orange

Owner: CHET HOLIFIELD FEDERAL BLDG

Total Gallons: 1,320 Not reported CERSID: Facility ID: Not reported Business Name: Not reported Phone: Not reported Fax: Not reported Mailing Address: Not reported Not reported Mailing Address City: Mailing Address State: Not reported Mailing Address Zip Code: Not reported Operator Name: Not reported Not reported Operator Phone: Owner Phone: Not reported Owner Mail Address: Not reported Owner State: Not reported Owner Zip Code: Not reported Owner Country: Not reported Property Owner Name: Not reported Property Owner Phone: Not reported Property Owner Mailing Address: Not reported Property Owner City: Not reported Property Owner Stat: Not reported Property Owner Zip Code: Not reported Property Owner Country: Not reported

Not reported

A10 ABM INDUSTRIES INC
Target 24000 AVILA RD
Property LAGUNA NIGUEL, CA 92677

EPAID:

Site 10 of 15 in cluster A

Actual: HAZNET:

194 ft. Name: ABM INDUSTRIES INC Address: 24000 AVILA RD

City,State,Zip: LAGUNA NIGUEL, CA 926773400

Year: 2015

GEPAID: CAL000344383
Contact: ART ZANDI
Telephone: 9496431027
Mailing Name: Not reported
Mailing Address: 24000 AVILA RD

Mailing City,St,Zip: LAGUNA NIGUEL, CA 926773400

Gen County: Orange
TSD EPA ID: CAT080013352
TSD County: Los Angeles
Tons: 0.0462

CA Waste Code: 134-Aqueous solution with total organic residues less than 10 percent

HAZNET S113156483

N/A

EDR ID Number

Direction Distance

EDR ID Number Elevation Site **EPA ID Number** Database(s)

ABM INDUSTRIES INC (Continued)

S113156483

Method: H039-Other Recovery Of Reclamation For Reuse Including Acid

Regeneration, Organics Recovery Ect

Orange Facility County:

Name: ABM INDUSTRIES INC Address: 24000 AVILA RD

City, State, Zip: LAGUNA NIGUEL, CA 926773400

2015 Year:

GEPAID: CAL000344383 Contact: ART ZANDI 9496431027 Telephone: Not reported Mailing Name: Mailing Address: 24000 AVILA RD

Mailing City, St, Zip: LAGUNA NIGUEL, CA 926773400

Gen County: Orange TSD EPA ID: CAT080013352 TSD County: Los Angeles 0.0462 Tons:

CA Waste Code: 134-Aqueous solution with total organic residues less than 10 percent Method: H039-Other Recovery Of Reclamation For Reuse Including Acid

Regeneration, Organics Recovery Ect

Facility County: Orange

Name: ABM INDUSTRIES INC Address: 24000 AVILA RD

LAGUNA NIGUEL, CA 926773400 City,State,Zip:

Year 2014

GEPAID: CAL000344383 Contact: ART ZANDI 9496431027 Telephone: Mailing Name: Not reported Mailing Address: 24000 AVILA RD

LAGUNA NIGUEL, CA 926773400 Mailing City, St, Zip:

Gen County: Orange TSD EPA ID: CAT080013352 TSD County: Los Angeles Tons: 0.966

CA Waste Code: 134-Aqueous solution with total organic residues less than 10 percent Method: H039-Other Recovery Of Reclamation For Reuse Including Acid

Regeneration, Organics Recovery Ect

Facility County: Orange

Name: ABM INDUSTRIES INC 24000 AVILA RD Address:

LAGUNA NIGUEL, CA 926773400 City, State, Zip:

Year: 2014

GEPAID: CAL000344383 Contact: ART ZANDI Telephone: 9496431027 Mailing Name: Not reported Mailing Address: 24000 AVILA RD

Mailing City, St, Zip: LAGUNA NIGUEL, CA 926773400

Gen County: Orange TSD EPA ID: CAT080013352 TSD County: Los Angeles Tons: 0.966

CA Waste Code: 134-Aqueous solution with total organic residues less than 10 percent

MAP FINDINGS Map ID

Direction Distance

EDR ID Number Elevation Site Database(s) **EPA ID Number**

ABM INDUSTRIES INC (Continued)

S113156483

Method: H039-Other Recovery Of Reclamation For Reuse Including Acid

Regeneration, Organics Recovery Ect

Facility County: Orange

ABM INDUSTRIES INC Name: Address: 24000 AVILA RD

City,State,Zip: LAGUNA NIGUEL, CA 926773400

Year: 2013

GEPAID: CAL000344383 Contact: ART ZANDI 9496431027 Telephone: Mailing Name: Not reported Mailing Address: 24000 AVILA RD

Mailing City, St, Zip: LAGUNA NIGUEL, CA 926773400

Gen County: Orange TSD EPA ID: CAT080013352 TSD County: Los Angeles 0.0168 Tons:

CA Waste Code: 134-Aqueous solution with total organic residues less than 10 percent H039-Other Recovery Of Reclamation For Reuse Including Acid Method:

Regeneration, Organics Recovery Ect

Facility County: Orange

> Click this hyperlink while viewing on your computer to access 17 additional CA_HAZNET: record(s) in the EDR Site Report.

CHET HOLLIFIELD FEDERAL BLDG A11

SWEEPS UST \$106924278

N/A

24000 AVILA RD 4100 **Target LAGUNA NIGUEL, CA 92677 Property**

Site 11 of 15 in cluster A

SWEEPS UST: Actual:

194 ft.

Status:

CHET HOLLIFIELD FEDERAL BLDG Name:

Active

Address: 24000 AVILA RD 4100 LAGUNA NIGUEL City:

10237 Comp Number: Number: 9 Board Of Equalization: 44-016820 Referral Date: 09-30-92 Action Date: 09-15-92 Created Date: 02-29-88 Owner Tank Id: Not reported

SWRCB Tank Id: 30-000-010237-000001

Tank Status: 4000 Capacity: Active Date: Not reported M.V. FUEL Tank Use: STG: Content: DIESEL

Number Of Tanks:

CHET HOLLIFIELD FEDERAL BLDG Name:

Address: 24000 AVILA RD 4100 City: LAGUNA NIGUEL

Active Status: Comp Number: 10237

Direction Distance

Elevation Site Database(s) EPA ID Number

CHET HOLLIFIELD FEDERAL BLDG (Continued)

S106924278

EDR ID Number

Number: 9

Board Of Equalization: 44-016820
Referral Date: 09-30-92
Action Date: 09-15-92
Created Date: 02-29-88
Owner Tank Id: Not reported

SWRCB Tank Id: 30-000-010237-000002

Tank Status: A
Capacity: 10000
Active Date: Not reported
Tank Use: M.V. FUEL
STG: P

Content: DIESEL
Number Of Tanks: Not reported

Name: CHET HOLLIFIELD FEDERAL BLDG

Address: 24000 AVILA RD 4100 City: LAGUNA NIGUEL

Status: Active
Comp Number: 10237
Number: 9

Board Of Equalization: 44-016820
Referral Date: 09-30-92
Action Date: 09-15-92
Created Date: 02-29-88
Owner Tank Id: Not reported

SWRCB Tank Id: 30-000-010237-000003

Tank Status: A
Capacity: 10000
Active Date: Not reported
Tank Use: M.V. FUEL

STG: P
Content: DIESEL
Number Of Tanks: Not reported

Name: CHET HOLLIFIELD FEDERAL BLDG

Address: 24000 AVILA RD 4100 City: LAGUNA NIGUEL

Status: Active Comp Number: 10237 Number: 9

Board Of Equalization: 44-016820
Referral Date: 09-30-92
Action Date: 09-15-92
Created Date: 02-29-88
Owner Tank Id: Not reported

SWRCB Tank ld: 30-000-010237-000004

Tank Status:

Capacity: 10000
Active Date: Not reported
Tank Use: M.V. FUEL

STG: P

Content: REG UNLEADED Number Of Tanks: Not reported

Name: CHET HOLLIFIELD FEDERAL BLDG

Address: 24000 AVILA RD 4100

Direction Distance

Elevation Site Database(s) EPA ID Number

CHET HOLLIFIELD FEDERAL BLDG (Continued)

City: LAGUNA NIGUEL

 Status:
 Active

 Comp Number:
 10237

 Number:
 9

 Board Of Equalization:
 44-016820

 Referral Date:
 09-30-92

 Action Date:
 09-15-92

Created Date:

Status:

Owner Tank Id: Not reported SWRCB Tank Id: 30-000-010237-000005

02-29-88

Tank Status: A
Capacity: 10000
Active Date: Not reported
Tank Use: M.V. FUEL

STG: P
Content: LEADED
Number Of Tanks: Not reported

Name: CHET HOLLIFIELD FEDERAL BLDG

Address: 24000 AVILA RD 4100 City: LAGUNA NIGUEL

Active

 Comp Number:
 10237

 Number:
 9

 Board Of Equalization:
 44-016820

 Referral Date:
 09-30-92

 Action Date:
 09-15-92

 Created Date:
 02-29-88

Owner Tank Id: Not reported SWRCB Tank Id: 30-000-010237-000006

Tank Status: A Capacity: 500

Active Date: Not reported Tank Use: PETROLEUM

STG: P

Content: Not reported Number Of Tanks: Not reported

Name: CHET HOLLIFIELD FEDERAL BLDG

Address: 24000 AVILA RD 4100 City: LAGUNA NIGUEL

Status: Active Comp Number: 10237 Number: 9

 Board Of Equalization:
 44-016820

 Referral Date:
 09-30-92

 Action Date:
 09-15-92

 Created Date:
 02-29-88

 Owner Tank Id:
 Not reported

SWRCB Tank Id: 30-000-010237-000007

Tank Status: A
Capacity: 500
Active Date: Not reported
Tank Use: M.V. FUEL

STG: P
Content: DIESEL
Number Of Tanks: Not reported

S106924278

EDR ID Number

Direction Distance

EDR ID Number Elevation Site **EPA ID Number** Database(s)

CHET HOLLIFIELD FEDERAL BLDG (Continued)

CHET HOLLIFIELD FEDERAL BLDG

S106924278

RGA LUST S114595148

N/A

24000 AVILA RD 4100 Address:

LAGUNA NIGUEL City: Status: Active Comp Number: 10237

Number: 9 Board Of Equalization: 44-016820 Referral Date: 09-30-92 Action Date: 09-15-92 Created Date: 02-29-88 Owner Tank Id: Not reported

30-000-010237-000008 SWRCB Tank Id:

Tank Status: Α Capacity: 500 Not reported Active Date: Tank Use: M.V. FUEL STG:

Content: DIESEL Number Of Tanks: Not reported

A12 **CHET HOLIFIELD BUILDING**

Name:

Target 24000 AVILA LAGUNA NIGUEL, CA **Property**

Site 12 of 15 in cluster A

Actual: RGA LUST:

194 ft. Name: CHET HOLIFIELD BUILDING

> Address: 24000 AVILA City: LAGUNA NIGUEL State: LAGUNA NIGUEL

> > 2012 CHET HOLIFIELD BUILDING 24000 AVILA

CHET HOLIFIELD BUILDING Name:

Address: 24000 AVILA City: LAGUNA NIGUEL State: LAGUNA NIGUEL

CHET HOLIFIELD BUILDING 24000 AVILA

Name: CHET HOLIFIELD BUILDING

24000 AVILA Address: LAGUNA NIGUEL City: State: LAGUNA NIGUEL

2010 CHET HOLIFIELD BUILDING 24000 AVILA

Name: CHET HOLIFIELD BUILDING

24000 AVILA Address: LAGUNA NIGUEL City: State: LAGUNA NIGUEL

> CHET HOLIFIELD BUILDING 24000 AVILA 2009

CHET HOLIFIELD BUILDING Name:

Address: 24000 AVILA City: LAGUNA NIGUEL State: LAGUNA NIGUEL

CHET HOLIFIELD BUILDING 2008 24000 AVILA

Name: CHET HOLIFIELD BUILDING

Address: 24000 AVILA City: LAGUNA NIGUEL State: LAGUNA NIGUEL

2007 CHET HOLIFIELD BUILDING 24000 AVILA

Name: CHET HOLIFIELD BUILDING

Direction Distance

Elevation Site Database(s) EPA ID Number

CHET HOLIFIELD BUILDING (Continued)

S114595148

EDR ID Number

Address: 24000 AVILA
City: LAGUNA NIGUEL
State: LAGUNA NIGUEL

2006 CHET HOLIFIELD BUILDING 24000 AVILA

Name: CHET HOLIFIELD BUILDING

Address: 24000 AVILA
City: LAGUNA NIGUEL
State: LAGUNA NIGUEL

2005 CHET HOLIFIELD BUILDING 24000 AVILA

A13 USGSA CHET HOLIFIELD FEDERAL BLDG

Target 24000 AVILA RD

Property LAGUNA NIGUEL, CA 92677

RCRA-SQG 1000392262 LUST CA7470090203 HIST UST

CA FID UST FINDS ECHO EMI

Site 13 of 15 in cluster A

Actual: 194 ft.

RCRA-SQG:

Date form received by agency:07/11/1986

Facility name: USGSA CHET HOLIFIELD FEDERAL BLDG

Facility address: 24000 AVILA RD

LAGUNA NIGUEL, CA 92677

EPA ID: CA7470090203 Mailing address: PO BOX 12310

SANTA ANA. CA 92712

Contact: ENVIRONMENTAL MANAGER

Contact address: 24000 AVILA RD

LAGUNA NIGUEL, CA 92677

Contact country: US

Contact telephone: 714-836-2632 Contact email: Not reported

EPA Region: 09

Classification: Small Small Quantity Generator

Description: Handler: generates more than 100 and less than 1000 kg of hazardous

waste during any calendar month and accumulates less than 6000 kg of hazardous waste at any time; or generates 100 kg or less of hazardous waste during any calendar month, and accumulates more than 1000 kg of

hazardous waste at any time

Owner/Operator Summary:

Owner/operator name: US GOVERNMENT Owner/operator address: NOT REQUIRED

NOT REQUIRED, ME 99999

Owner/operator country: Not reported Owner/operator telephone: 415-555-1212 Owner/operator email: Not reported Owner/operator fax: Not reported Owner/operator extension: Not reported Legal status: Federal Owner/Operator Type: Owner Owner/Op start date: Not reported Owner/Op end date: Not reported

Owner/operator name: NOT REQUIRED Owner/operator address: NOT REQUIRED

NOT REQUIRED, ME 99999

Direction Distance Elevation

Site Database(s) EPA ID Number

USGSA CHET HOLIFIELD FEDERAL BLDG (Continued)

1000392262

EDR ID Number

Owner/operator country: Not reported 415-555-1212 Owner/operator telephone: Owner/operator email: Not reported Not reported Owner/operator fax: Owner/operator extension: Not reported Legal status: Federal Owner/Operator Type: Operator Owner/Op start date: Not reported Owner/Op end date: Not reported

Handler Activities Summary:

U.S. importer of hazardous waste: No Mixed waste (haz. and radioactive): No Recycler of hazardous waste: No Transporter of hazardous waste: No Treater, storer or disposer of HW: No Underground injection activity: No On-site burner exemption: No Furnace exemption: No Used oil fuel burner: No Used oil processor: Nο User oil refiner: No Used oil fuel marketer to burner: No Used oil Specification marketer: No Used oil transfer facility: No Used oil transporter: No

Violation Status: No violations found

Case Closed

LUST REG 9:

Status:

Region: 9

Case Number: 9UT2386 Local Case: 93UT9 Gasoline Substance: Qty Leaked: Not reported Not reported Abate Method: Local Agency: Orange How Found: Not reported How Stopped: Not reported Source: Not reported Not reported Cause: Lead Agency: Local Agency Case Type: Soil only Date Found: / / Date Stopped: / / Confirm Date: / /

Submit Workplan: Not reported

Prelim Assess: / /

Desc Pollution: Not reported 02/22/1993 Remed Plan: Remed Action: Not reported Began Monitor: Not reported Release Date: 02/11/1993 Enforce Date: Not reported 2/2/95 Closed Date: Enforce Type: Not reported

Direction Distance

Elevation Site Database(s) EPA ID Number

USGSA CHET HOLIFIELD FEDERAL BLDG (Continued)

1000392262

EDR ID Number

Pilot Program: LOP
Basin Number: 901.13
GW Depth: 15'

Beneficial Use: Municipal groundwater use

NPDES Number: Not reported Priority: Not reported

File Dispn: File discarded, case closed Interim Remedial Actions: No

Cleanup and Abatement order Number: Not reported Waste Discharge Requirement Number: Not reported

HIST UST:

Name: CHET HOLLIFIELD FEDERAL BUILDI

Address: 24000 AVILA RD

City, State, Zip: LAGUNA NIGUEL, CA 92677

File Number: Not reported URL: Not reported Region: STATE Facility ID: 0000060652 Facility Type: Other

Other Type: GOVERNMENT
Contact Name: JOE GOSNELL
Telephone: 7148314260

Owner Name: G.S.A. US GOVERNMENT
Owner Address: 24000 AVILA ROAD

Owner City,St,Zip: LAGUNA NIGUEL, CA 92667

Total Tanks: 0007

 Tank Num:
 001

 Container Num:
 7

 Year Installed:
 1969

 Tank Capacity:
 00129000

 Tank Used for:
 PRODUCT

 Type of Fuel:
 Not reported

Container Construction Thickness: 12 Leak Detection: Visual

Tank Num: 002 Container Num: 3 Year Installed: 1969 Tank Capacity: 00000550 Tank Used for: WASTE Type of Fuel: WASTE OIL Container Construction Thickness: Not reported Leak Detection: None

Tank Num: 003
Container Num: 1
Year Installed: 1969
Tank Capacity: 00010000
Tank Used for: PRODUCT
Type of Fuel: UNLEADED
Container Construction Thickness: Not reported
Leak Detection: None

Tank Num: 004 Container Num: 6

Direction Distance

Elevation Site Database(s) EPA ID Number

USGSA CHET HOLIFIELD FEDERAL BLDG (Continued)

1000392262

EDR ID Number

Year Installed: 1969
Tank Capacity: 00010000
Tank Used for: PRODUCT
Type of Fuel: DIESEL
Container Construction Thickness: 1/4

Leak Detection: Visual, Stock Inventor

Tank Num: 005
Container Num: 5
Year Installed: 1969
Tank Capacity: 00010000
Tank Used for: PRODUCT
Type of Fuel: DIESEL
Container Construction Thickness: 1/4

Leak Detection: Visual, Stock Inventor

Tank Num: 006
Container Num: 4
Year Installed: 1969
Tank Capacity: 00000350
Tank Used for: PRODUCT
Type of Fuel: DIESEL
Container Construction Thickness: 12

Container Construction Thickness. 12

Leak Detection: Stock Inventor

Tank Num: 007
Container Num: 2
Year Installed: 1969
Tank Capacity: 00010000
Tank Used for: PRODUCT
Type of Fuel: REGULAR
Container Construction Thickness: Not reported

Leak Detection: Visual, Stock Inventor

CA FID UST:

30001477 Facility ID: Regulated By: **UTNKA** Regulated ID: Not reported Not reported Cortese Code: SIC Code: Not reported Facility Phone: 7146434260 Mail To: Not reported Mailing Address: 24000 AVILA RD Not reported Mailing Address 2:

Mailing City, St, Zip: LAGUNA NIGUEL 92677

Contact: Not reported
Contact Phone: Not reported
DUNs Number: Not reported
NPDES Number: Not reported
EPA ID: Not reported
Comments: Not reported
Status: Active

FINDS:

Registry ID: 110002625730

MAP FINDINGS Map ID

Direction Distance

EDR ID Number Elevation Site **EPA ID Number** Database(s)

USGSA CHET HOLIFIELD FEDERAL BLDG (Continued)

1000392262

Environmental Interest/Information System

California Hazardous Waste Tracking System - Datamart (HWTS-DATAMART) provides California with information on hazardous waste shipments for generators, transporters, and treatment, storage, and disposal facilities.

RCRAInfo is a national information system that supports the Resource Conservation and Recovery Act (RCRA) program through the tracking of events and activities related to facilities that generate, transport, and treat, store, or dispose of hazardous waste. RCRAInfo allows RCRA program staff to track the notification, permit, compliance, and corrective action activities required under RCRA.

Click this hyperlink while viewing on your computer to access additional FINDS: detail in the EDR Site Report.

ECHO:

Envid: 1000392262 Registry ID: 110002625730

DFR URL: http://echo.epa.gov/detailed-facility-report?fid=110002625730

EMI:

Name: CHET HOLIFIELD FEDERAL BUILDIN

Address: 24000 AVILA RD

City,State,Zip: LAGUNA NIGUEL, CA 92677

Year: 1990 County Code: 30 Air Basin: SC Facility ID: 36756 Air District Name: SC SIC Code:

Air District Name: SOUTH COAST AQMD

Community Health Air Pollution Info System: Not reported Consolidated Emission Reporting Rule: Not reported

Total Organic Hydrocarbon Gases Tons/Yr: Reactive Organic Gases Tons/Yr: 0 0 Carbon Monoxide Emissions Tons/Yr: 0 NOX - Oxides of Nitrogen Tons/Yr: SOX - Oxides of Sulphur Tons/Yr: 0 Particulate Matter Tons/Yr: 0 Part. Matter 10 Micrometers and Smllr Tons/Yr0

CHET HOLIFIELD FEDERAL BUILDING

Target

Property

LUST S103971161 **24000 AVILA RD AST** N/A **CERS HAZ WASTE** LAGUNA NIGUEL, CA 92677

HIST UST CERS TANKS HAZNET HIST CORTESE

CERS

Site 14 of 15 in cluster A

LUST:

A14

Actual:

194 ft.

Name: CHET HOLIFIELD BUILDING

Address: 24000 AVILA

City,State,Zip: LAGUNA NIGUEL, CA 92677 Lead Agency: ORANGE COUNTY LOP

MAP FINDINGS Map ID

Direction Distance

EDR ID Number Elevation Site Database(s) **EPA ID Number**

CHET HOLIFIELD FEDERAL BUILDING (Continued)

S103971161

Case Type: LUST Cleanup Site

Geo Track: http://geotracker.waterboards.ca.gov/profile_report.asp?global_id=T0605902473

Global Id: T0605902473 Latitude: 33.5633057 Longitude: -117.7101558

Completed - Case Closed Status:

Status Date: 02/09/1995 Case Worker: KL RB Case Number: 9UT2386

Local Agency: ORANGE COUNTY LOP

File Location: Local Agency Local Case Number: 93UT009 Potential Media Affect: Soil

Potential Contaminants of Concern: Diesel, Gasoline Site History: Not reported

LUST:

Global Id: T0605902473

Contact Type: Local Agency Caseworker JAMES STROZIER Contact Name: ORANGE COUNTY LOP Organization Name:

Address: 1241 E. DYER ROAD SUITE 120

City: SANTA ANA Email: jstrozier@ochca.com

Phone Number: 7144336273

Global Id: T0605902473 Contact Type:

Local Agency Caseworker Contact Name: **KEVIN LAMBERT** ORANGE COUNTY LOP Organization Name: Address: 1241 E DYER ROAD SUITE 120

City: SANTA ANA Email: klambert@ochca.com

7144336261 Phone Number:

LUST:

Global Id: T0605902473 Action Type: Other 01/29/1993 Date: Action: Leak Discovery

Global Id: T0605902473 Action Type: Other 01/29/1993 Date: Action: Leak Reported

Global Id: T0605902473 Action Type: **ENFORCEMENT** 02/09/1995 Date:

Action: Closure/No Further Action Letter

LUST:

Global Id: T0605902473

Status: Completed - Case Closed

02/09/1995 Status Date:

Global Id: T0605902473

Direction Distance

Elevation Site Database(s) EPA ID Number

CHET HOLIFIELD FEDERAL BUILDING (Continued)

S103971161

EDR ID Number

Status: Open - Case Begin Date

Status Date: 01/29/1993

AST:

Name: CHET HOLIFIELD FEDERAL BUILDING

 Address:
 24000 AVILA RD

 City/Zip:
 LAGUNA NIGUEL.92677

Certified Unified Program Agencies: Not reported

Owner: US General Services Administration

Total Gallons: Not reported CERSID: 10482076 Facility ID: Not reported

Business Name: US General Services Administration Region 9

Phone: 949-643-1027
Fax: Not reported
Mailing Address: 24000 Avila Road
Mailing Address City: Laguna Niguel

Mailing Address State: CA
Mailing Address Zip Code: 92677

Operator Name: ABM Facility Services
Operator Phone: 949-643-1027
Owner Phone: (949) 468-8613

Owner Mail Address: 24000 Avila Road Room 4100

Owner State: CA
Owner Zip Code: 92677
Owner Country: United States

Property Owner Name: US General Services Administration

Property Owner Phone: (949) 468-8613

Property Owner Mailing Address: 24000 Avila Road Room 4100

Property Owner City:
Property Owner Stat:
CA
Property Owner Zip Code:
Property Owner Country:
United States

EPAID: CA7470090203

CERS HAZ WASTE:

Site ID: 104733 CERS ID: 10482076

CERS Description: Hazardous Waste Generator

Violations:

Site ID: 104733

Site Name: Chet Holifield Federal Building

Violation Date: 04-29-2017

Citation: 23 CCR 16 2715(i) - California Code of Regulations, Title 23, Chapter

16, Section(s) 2715(i)

Violation Description: Failure to have a properly qualified service technician test leak

detection equipment as required every 12 months (vapor, pressure, hydrostatic (VPH) system, sensors, line-leak detectors (LLD),

automatic tank gauge (ATG), etc.).

Violation Notes: Returned to compliance on 05/11/2017. The monitor certification was

due on or before 4/29/2016. Remember to schedule all future monitor certs within the allowable legal times. The violation was abated at

the time of inspection.

Violation Division: Orange County Environmental Health

Violation Program: UST

Distance
Elevation Site

levation Site Database(s) EPA ID Number

CHET HOLIFIELD FEDERAL BUILDING (Continued)

S103971161

EDR ID Number

Violation Source: CERS

Site ID: 104733

Site Name: Chet Holifield Federal Building

Violation Date: 06-22-2015

Citation: HSC 6.95 25508(d) - California Health and Safety Code, Chapter 6.95,

Section(s) 25508(d)

Violation Description: Failure to complete and/or electronically submit a business plan when

storing/handling a hazardous material at or above reportable

quantities

Violation Notes: Returned to compliance on 07/22/2015.
Violation Division: Orange County Environmental Health

Violation Program: HMRRP
Violation Source: CERS

Site ID: 104733

Site Name: Chet Holifield Federal Building

Violation Date: 04-29-2016

Citation: HSC 6.7 25284 - California Health and Safety Code, Chapter 6.7,

Section(s) 25284

Violation Description: Failure to obtain and maintain a valid operation permit from the CUPA.

Violation Notes: Returned to compliance on 12/13/2016. Facility is currently operating

the underground storage tank (UST) without a permit. The UST submittal

the underground storage tank (USI) without a permit. The USI submit

(via CERS) has been declined the last four times. Refer to the

inspector comments (on the submittal that was not accepted on 10-1-15) and modify the forms accordingly. Re submit after modifications have

been performed.

Violation Division: Orange County Environmental Health

Violation Program: UST Violation Source: CERS

Site ID: 104733

Site Name: Chet Holifield Federal Building

Violation Date: 06-22-2015

Citation: HSC 6.7 25286(a) - California Health and Safety Code, Chapter 6.7,

Section(s) 25286(a)

Violation Description: Failure to submit an complete and accurate application for a permit to

operate an underground storage tank, or for renewal of the permit.

Violation Notes: Returned to compliance on 12/13/2016. CUPA UST forms need to be

submitted electronically. Spoke with the contact listed on the

business owner/operator identification form (Samantha). Explained what

forms need to be submitted.

Violation Division: Orange County Environmental Health

Violation Program: UST Violation Source: CERS

Site ID: 104733

Site Name: Chet Holifield Federal Building

Violation Date: 05-02-2014

Citation: HSC 6.67 25270.4.5(a) - California Health and Safety Code, Chapter

6.67, Section(s) 25270.4.5(a)

Violation Description: Failure to schedule and conduct spill prevention briefings at least

once a year.

Violation Notes: Documentation for discharge prevention training not available for

review. Training needs to be provided to "oil handling personnel" as per the plan (or at least annually). Schedule and provide this training. Document/log this training and keep records available for

Direction Distance

Elevation Site Database(s) EPA ID Number

CHET HOLIFIELD FEDERAL BUILDING (Continued)

S103971161

EDR ID Number

review

Violation Division: Orange County Environmental Health

Violation Program: APSA Violation Source: CERS

Site ID: 104733

Site Name: Chet Holifield Federal Building

Violation Date: 05-07-2017

Citation: 23 CCR 16 2637 - California Code of Regulations, Title 23, Chapter 16,

Section(s) 2637

Violation Description: Failure to conduct secondary containment testing, or one or more of

the following requirements: Perform the test within six months of installation and every 36 months thereafter. Use a procedure that demonstrates the system works as well as at installation. Use applicable manufacturer guidelines, industry codes, engineering standard, or professional engineer approval. Performed by a certified

service technician or a licensed tank tester.

Violation Notes: Returned to compliance on 05/11/2017. The SB989 testing was due by

5/7/2017, it was performed this date. The violation was abated at the time of inspection. Please remember to schedule testing on or prior to

the required dates.

Violation Division: Orange County Environmental Health

Violation Program: UST Violation Source: CERS

Site ID: 104733

Site Name: Chet Holifield Federal Building

Violation Date: 06-22-2015

Citation: HSC 6.67 Multiple - California Health and Safety Code, Chapter 6.67,

Section(s) Multiple

Violation Description: APSA Program - Administration/Documentation - General

Violation Notes: Returned to compliance on 07/22/2015. Documentation for discharge

prevention training not available for review. Training needs to be provided to "oil handling personnel" as per the plan (or at least annually). Schedule and provide this training. Document/log this

training and keep records available for review.

Violation Division: Orange County Environmental Health

Violation Program: APSA Violation Source: CERS

Site ID: 104733

Site Name: Chet Holifield Federal Building

Violation Date: 04-28-2014

Citation: 23 CCR 16 2637 - California Code of Regulations, Title 23, Chapter 16,

Section(s) 2637

Violation Description: Failure to comply with one or more of the following: conduct secondary

containment testing, within six months of installation and every 36 months thereafter, conducted in accordance with proper practices,

protocols, or test methods.

Violation Notes: Returned to compliance on 05/07/2014. SB-14 testing performed and

passed on 8-12-10. * Triennial testing was due again on 8-12-13. Provide current testing results/report to Health Care Agency. If testing has not been performed within the past 36 months, immediately schedule the testing and provide results/report to health Care Agency

within 30 days.

Violation Division: Orange County Environmental Health

Violation Program: UST

Direction Distance

Elevation Site Database(s) EPA ID Number

CHET HOLIFIELD FEDERAL BUILDING (Continued)

S103971161

EDR ID Number

Violation Source:

Evaluation:

Eval General Type: Compliance Evaluation Inspection

CERS

Eval Date: 04-10-2018

Violations Found: No

Eval Type: Routine done by local agency

Eval Notes: Monitoring system certification was conducted at this time. Tester

name Frank Newsom, Cal Haz performed the monitor cert. Ensure submittal of monitor cert test results within 30 days. Tester provided the following certifications: ICC Tech 5256798 exp 3/27/2019

Veeder-Root tech #b35635 exp 2/6/2020 Number of UST?s -1 Sensor types -301/208 The Veeder-Root monitoring panel showed all functions normal. Sensors and sumps in good order this date. emailed inspection to Art

Zandi, Jennifer Kim and Lisa Sharp this date

Eval Division: Orange County Environmental Health

Eval Program: UST Eval Source: CERS

Eval General Type: Other/Unknown Eval Date: 04-20-2016

Violations Found: No

Eval Type: Other, not routine, done by local agency

Eval Notes: Monitor cert notification

Eval Division: Orange County Environmental Health

Eval Program: UST Eval Source: CERS

Eval General Type: Other/Unknown Eval Date: 04-28-2014

Violations Found: No

Eval Type: Other, not routine, done by local agency

Eval Notes: Contacts not available

Eval Division: Orange County Environmental Health

Eval Program: HW
Eval Source: CERS

Eval General Type: Other/Unknown Eval Date: 04-29-2015

Violations Found: No

Eval Type: Other, not routine, done by local agency
Eval Notes: Accepted APST submittal in CERS.
Eval Division: Orange County Environmental Health

Eval Program: APSA Eval Source: CERS

Eval General Type: Compliance Evaluation Inspection

Eval Date: 04-29-2016

Violations Found: No

Eval Type: Routine done by local agency

Eval Notes: On site for a routine inspection. Tier I qualified facility SPCC plan

kept on site and available for review (signed and dated 5-5-12). Facility has a 3000 gallon diesel AST within secondary containment. Tank inspections performed weekly. Inspection log kept on site and available for review. A section for rain water management is included on the log. * Documentation for discharge prevention training still not available for review. Training needs to be provided to "oil

Direction
Distance
Elevation

vation Site Database(s) EPA ID Number

CHET HOLIFIELD FEDERAL BUILDING (Continued)

S103971161

EDR ID Number

handling personnel" as per the plan (or at least annually). Schedule and provide this training. Document/log this training and keep records

available for review. Violation I309 status remains open.

Orange County Environmental Health

Eval Program: APSA Eval Source: CERS

Eval Division:

Eval General Type: Compliance Evaluation Inspection

Eval Date: 04-29-2016 Violations Found: Yes

Eval Type: Routine done by local agency

Eval Notes: On site for a routine compliance inspection. Brian Halfwassen of Cal

Haz currently performing a UST system monitoring certification. Current ICC and Veeder-Root certifications provided. Facility consists of one 4000 gallon diesel tank leading to a day tank in the generator room. Both sumps were free of liquid. Sensors (208s) were located at the low areas of both sumps. Tank annular is liquid filled. Sensor is a "single" 301 which appears to be properly located. Facility is exempt from certification of financial responsibility. SB 989 testing valid through 5-7-17. Reviewed monthly designated operator inspection reports. One fuel alarm documented during the past 12 months. Documentation for corrective action available for review. Employee training by the designated operator provided to six employees on

11-13-15.

Eval Division: Orange County Environmental Health

Eval Program: UST Eval Source: CERS

Eval General Type: Other/Unknown Eval Date: 04-16-2014

Violations Found: No

Eval Type: Other, not routine, done by local agency
Eval Notes: Tank and Line testing notification
Eval Division: Orange County Environmental Health

Eval Program: UST Eval Source: CERS

Eval General Type: Other/Unknown
Eval Date: 04-28-2014
Violations Found: No

Eval Type: Other, not routine, done by local agency

Eval Notes: Contacts not available

Eval Division: Orange County Environmental Health

Eval Program: APSA Eval Source: CERS

Eval General Type: Compliance Evaluation Inspection

Eval Date: 04-28-2014

Violations Found: Yes

Eval Type: Routine done by local agency

Eval Notes: On site for a routine compliance inspection. Brian Halfwassen of Cal

Haz currently performing a UST system monitoring certification. Current ICC and Veeder-Root certifications provided. Primary tank and product line integrity testing also to be performed today. Tank testing license provided. Facility consists of one 4000 gallon diesel tank leading to a day tank in the generator room. Both sumps were free of liquid. Sensors (208s) were located at the low areas of both sumps.

Distance EDR ID Number Elevation Site EDR ID Number Database(s) EPA ID Number

CHET HOLIFIELD FEDERAL BUILDING (Continued)

S103971161

Tank annular is liquid filled. Sensor is a "single" 301 which appears to be properly located. CUPA forms submitted and available for review in the binder kept on site. Facility is exempt from certification of financial responsibility. Reviewed monthly designated operator inspection reports. No alarms documented during the past 12 months. Five employees provided UST training by the designated operator on

11-8-13.

Eval Division: Orange County Environmental Health

Eval Program: UST Eval Source: CERS

Eval General Type: Compliance Evaluation Inspection

Eval Date: 04-29-2016

Violations Found: No

Eval Type: Routine done by local agency

Eval Notes: On site for hazardous materials and business emergency plan

inspection. Observed the facility and inspected hazardous materials storage. The following hazardous materials were observed in amounts that exceed the required disclosure quantities: - One 4000 gallon UST (diesel) - One 3000 gallon AST (diesel) - One 55 gallon drum of waste oil - Various paint waste - Propane compressed gas cylinders Facility has submitted the business activity and owner operator forms in CERS.

This report serves as notice that this facility has still not

submitted the complete/required documents. - Business Emergency Plan -

Hazardous Materials Chemical Inventory - Site Map The facility is responsible for identifying all hazardous materials, to include hazardous wastes, which are above the disclosure thresholds. If there are additional chemicals that are maintained on site, please add to

the inventory. Violation I292 status remains open.

Eval Division: Orange County Environmental Health

Eval Program: HMRRP Eval Source: CERS

Eval General Type: Other/Unknown Eval Date: 04-30-2018

Violations Found: No

Eval Type: Other, not routine, done by local agency

Eval Notes: Received and reviewed monitoring certification from testing done

1/10/2018. All systems and spill bucket testing passed at that time.

Eval Division: Orange County Environmental Health

Eval Program: UST Eval Source: CERS

Eval General Type: Other/Unknown Eval Date: 05-01-2017

Violations Found: No

Eval Type: Other, not routine, done by local agency

Eval Notes: Review of file in regards to possible failure to perform monitoring

certification as required every 12 months. Called ABM Facility
Services Ard Zandie, and left message requesting information on if the
monitoring certification has been done as required, and if it has not
been done, is it scheduled in the near future as I am required to be

onsite for the inspection at that time.
Orange County Environmental Health

Eval Program: UST Eval Source: CERS

Eval Division:

Direction Distance

Elevation Site Database(s) EPA ID Number

CHET HOLIFIELD FEDERAL BUILDING (Continued)

S103971161

EDR ID Number

Eval General Type: Other/Unknown Eval Date: 05-02-2014

Violations Found: No

Eval Type: Other, not routine, done by local agency

Eval Notes: Chet Holifield Federal Bldg 24000 Avila Rd # 4100 Laguna Niguel, CA

92677 FA0023992 On site for initial hazardous materials and business emergency plan audit. Observed the facility and inspected hazardous materials storage. The following hazardous materials were observed in amounts that exceed the required disclosure quantities: - One 4000 gallon UST - One 3000 gallon AST - One 55 gallon drum of waste oil - Various paint waste - Propane compressed gas cylinders - Argon/CO2 compressed gas cylinders This report serves as notice that the facility must submit the following documents electronically within 30 days of this report: - Business Emergency Plan - Hazardous Materials Chemical Inventory - Site Map The facility is responsible for

chemical Inventory - Site Map The facility is responsible for identifying all hazardous materials, to include hazardous wastes, which are above the disclosure thresholds. If there is a change in the type or amount of chemicals that are maintained on site, please submit

[Truncated]

Eval Division: Orange County Environmental Health

Eval Program: HMRRP Eval Source: CERS

Eval General Type: Other/Unknown Eval Date: 05-04-2017

Violations Found: No

Eval Type: Other, not routine, done by local agency

Eval Notes: Change permit status to Do Not Issue (03) per email from B. Dewey on

5/1/17.

Eval Division: Orange County Environmental Health

Eval Program: UST Eval Source: CERS

Eval General Type: Other/Unknown Eval Date: 05-10-2016

Violations Found: No

Eval Type: Other, not routine, done by local agency
Eval Notes: conference call w Art & Samantha
Eval Division: Orange County Environmental Health

Eval Program: UST Eval Source: CERS

Eval General Type: Other/Unknown Eval Date: 06-10-2015

Violations Found: No

Eval Type: Other, not routine, done by local agency
Eval Notes: CERS review and call to facility contact.
Eval Division: Orange County Environmental Health

Eval Program: HMRRP Eval Source: CERS

Eval General Type: Other/Unknown Eval Date: 06-10-2015

Violations Found: No

Eval Type: Other, not routine, done by local agency

Eval Notes: Reviewed and declined submittal in CERS. Please address the following:

Applicant certification is blank on the application page. Several

Direction Distance

Elevation Site Database(s) EPA ID Number

CHET HOLIFIELD FEDERAL BUILDING (Continued)

S103971161

EDR ID Number

items are missing on the tank page including information regarding overfill, piping and sump secondary construction and vent/vapor/riser information. Most of the required information on the monitoring plan is missing. Leak response plan, plot plan and designated operator forms were not submitted. * Resubmit after the above items have been

added.

Eval Division: Orange County Environmental Health

Eval Program: UST Eval Source: CERS

Eval General Type: Compliance Evaluation Inspection

Eval Date: 06-22-2015 Violations Found: No

Eval Type: Routine done by local agency

Eval Notes: Inspected perimeter of facility including the dumpster area.

Permission to inspect and take necessary photos granted by Art Zandi. Hazardous waste properly identified. Documentation for hazardous waste pickup and universal waste handling reviewed on site. No hazardous waste pickup since 1-6-14. Approximately 20 gallons of waste oil, 5 gallons of sump test water and 2 pounds of debris w/diesel currently stored on site. Hazardous waste emergency response sticker completed

and posted on site. No violations noted at this time.

Eval Division: Orange County Environmental Health

Eval Program: HW
Eval Source: CERS

Eval General Type: Other/Unknown Eval Date: 09-07-2016

Violations Found: No

Eval Type: Other, not routine, done by local agency

Eval Notes: On site with Art Zandi and Samantha Shintaku to assess current

compliance status and help complete forms in the CERS portal.

Eval Division: Orange County Environmental Health

Eval Program: UST Eval Source: CERS

Eval General Type: Other/Unknown
Eval Date: 10-08-2015

Violations Found: No

Eval Type: Other, not routine, done by local agency

Eval Notes: NOV issued for operating without a permit, due to non-compliance. NOV

mailed October 1, 2015.

Eval Division: Orange County Environmental Health

Eval Program: UST Eval Source: CERS

Eval General Type: Other/Unknown Eval Date: 10-27-2014

Violations Found: No

Eval Type: Other, not routine, done by local agency

Eval Notes: Sent the following email to Art Zandi: Hi Art, I never received the

employee training records regarding the aboveground storage tank inspection performed on 4-28-14. I also did not receive the testing results for the SB 989 testing (I believe this got scheduled sometime after my visit). Please provide both of these to Health Care Agency

Immediately . Lance

Eval Division: Orange County Environmental Health

Distance

Elevation Site Database(s) EPA ID Number

CHET HOLIFIELD FEDERAL BUILDING (Continued)

S103971161

EDR ID Number

Eval Program: APSA Eval Source: CERS

Eval General Type: Other/Unknown Eval Date: 12-13-2016

Violations Found: No

Eval Type: Other, not routine, done by local agency

Eval Notes: Reviewed CERS submittal resubmitted 12/8/2016. Accepted UST

information for Facility and UST this date. The facility is ready for permit, has no further violations this date. Submitted permit request

to permitting staff this date.

Eval Division: Orange County Environmental Health

Eval Program: UST Eval Source: CERS

Eval General Type: Other/Unknown Eval Date: 04-30-2014

Violations Found: No

Eval Type: Other, not routine, done by local agency

Eval Notes: SB989 Notification

Eval Division: Orange County Environmental Health

Eval Program: UST Eval Source: CERS

Eval General Type: Compliance Evaluation Inspection

Eval Date: 05-02-2014

Violations Found: Yes

Eval Type: Routine done by local agency

Eval Notes: On site for a routine inspection. Tier I qualified facility SPCC plan kept on site and available for review (signed and dated 5-5-12).

Facility has a 3000 gallon diesel AST within secondary containment.

Tank inspections performed weekly. Inspection log reviewed. A section

for rain water management is included on the log.

Eval Division: Orange County Environmental Health

Eval Program: APSA Eval Source: CERS

Eval General Type: Other/Unknown
Eval Date: 05-02-2017
Violations Found: No

Eval Type: Other, not routine, done by local agency
Eval Notes: Monitor cert notification for 5-11
Eval Division: Orange County Environmental Health

Eval Program: UST Eval Source: CERS

Eval General Type: Other/Unknown Eval Date: 05-10-2016

Violations Found: No

Eval Type: Other, not routine, done by local agency
Eval Notes: conference call w Art & Samantha
Eval Division: Orange County Environmental Health

Eval Program: HMRRP Eval Source: CERS

Eval General Type: Compliance Evaluation Inspection

Eval Date: 05-11-2017

Distance

Elevation Site Database(s) EPA ID Number

CHET HOLIFIELD FEDERAL BUILDING (Continued)

S103971161

EDR ID Number

Violations Found: Yes

Eval Type: Routine done by local agency

Eval Notes: Routine inspection conducted this date in regards to underground storage tank, consent to enter, inspect and take photographs was given

by ?Ardeshir Zandi Monitoring system certification was conducted at this time. Brian Halfwassen, Cal Haz performed the monitor cert. Ensure submittal of monitor cert test results within 30 days. Tester provided the following certifications: ICC Tech exp 7/16/17,

Veeder-Root tech exp 6/4/17 Number of UST?s -1 Sensor types -209 and 301 The Veeder-Root monitoring panel showed all functions normal. Sensors and sumps in good order this date. The following documents were available for review: CUPA Business Activities form, CUPA Business Owner / Operator Identification form CUPA UST Facility

Information form, CUPA UST Tank Information forms, CUPA UST monitoring

plan, CUPA UST response plan, Monitoring site map are available on-site. SB989 test results dated 5/7/2014 Monitor Cert test results

dated 4/29/16 DO [Truncated]

Eval Division: Orange County Environmental Health

Eval Program: UST Eval Source: CERS

Eval General Type: Other/Unknown Eval Date: 06-16-2015

Violations Found: No

Eval Type: Other, not routine, done by local agency

Eval Notes: Monitor cert notification

Eval Division: Orange County Environmental Health

Eval Program: UST Eval Source: CERS

Eval General Type: Compliance Evaluation Inspection

Eval Date: 06-22-2015 Violations Found: Yes

Eval Type: Routine done by local agency

Eval Notes: On site for a routine compliance inspection. Brian Halfwassen of Cal

Haz currently performing a UST system monitoring certification. Current ICC and Veeder-Root certifications provided. Facility consists of one 4000 gallon diesel tank leading to a day tank in the generator room. Both sumps were free of liquid. Sensors (208s) were located at the low areas of both sumps. Tank annular is liquid filled. Sensor is a "single" 301 which appears to be properly located. Facility is exempt from certification of financial responsibility. SB 989 testing valid through 5-7-17. > Declined CERS submittal on 6-10-15. Need to resubmit completely filled out UST facility page, tank and monitoring pages, leak response plan, plot plan and designated operator forms. * A permit to operate will not be renewed on 7-1-15 unless these are submitted and complete. Reviewed monthly designated operator inspection reports. One fuel alarm documented during the past 12

months (4-12-15). [Truncated]

Eval Division: Orange County Environmental Health

Eval Program: UST Eval Source: CERS

Eval General Type: Other/Unknown Eval Date: 07-09-2015

Violations Found: No

Eval Type: Other, not routine, done by local agency

Direction Distance

EDR ID Number Elevation Site **EPA ID Number** Database(s)

CHET HOLIFIELD FEDERAL BUILDING (Continued)

S103971161

Eval Notes: Reviewed and declined submittal in CERS. The UST tank and monitoring

> page were basically blank. Fill out the information that is requested on the forms. Also the actual UST response plan and designated operator forms need to be filled out. We cannot accept copies of old/previous forms. Please complete these forms and re submit.

Eval Division: Orange County Environmental Health

Eval Program: UST Eval Source: **CERS**

Eval General Type: Other/Unknown 09-07-2016 Eval Date:

Violations Found: No

Eval Type: Other, not routine, done by local agency

Eval Notes: On site with Art Zandi and Samantha Shintaku to assess current

compliance status and help complete forms in the CERS portal.

Eval Division: Orange County Environmental Health

APSA **Eval Program: CERS** Eval Source:

Eval General Type: Other/Unknown Eval Date: 09-07-2016

Violations Found: No

Eval Type: Other, not routine, done by local agency

Eval Notes: On site with Art Zandi and Samantha Shintaku to assess current

compliance status and help complete forms in the CERS portal.

Eval Division: Orange County Environmental Health

Eval Program: HW Eval Source: **CERS**

Other/Unknown Eval General Type: Eval Date: 10-29-2014

Violations Found: No

Other, not routine, done by local agency Eval Type:

Eval Notes: Received SB 989 testing results. All five tested components passed on

5-7-14 (liquid filled annular). Deleted violation TF02. No violations

noted at this time.

Eval Division: Orange County Environmental Health

Eval Program: UST Eval Source: **CERS**

Eval General Type: Other/Unknown Eval Date: 10-31-2016 Violations Found: No

Other, not routine, done by local agency Eval Type:

Eval Notes: Declined in CERS this date. The submittal was declined, make the

following changes and resubmit within 30 days, please note, you are operating without a permit at this time. When you have submitted, email me and I will go in and review the info. Go to the Monitoring Plan, Under UST tank info/monitoring plan section change the

following; 1. Under tank monitoring, -make secondary containment "wet" not dry -make monitoring panel Veeder Root TLS300c -make leak sensor manufacturer= veeder root -make the leak sensor model=301 2. Under Pipe monitoring -make the pipe secondary "dry" -make monitoring panel Veeder Root TLS300c -make leak sensor manufacturer= veeder root -make the leak sensor model=208 3. Under Failure/disconnect triggers pump shutdown make this "no" 4. in the section for UST Site Plan, take all of the documents you uploaded off. This is the area to add an exact

Direction Distance

EDR ID Number Elevation Site **EPA ID Number** Database(s)

CHET HOLIFIELD FEDERAL BUILDING (Continued)

S103971161

map of the UST system, include the tank, lines, monitor, emergency

shutoffs, sensors (I would use [Truncated] Orange County Environmental Health

Eval Division: Eval Program: UST **Eval Source: CERS**

Other/Unknown Eval General Type: Eval Date: 01-04-2016

Violations Found:

Eval Type: Other, not routine, done by local agency

Eval Notes: File and CERS review. No CERS submittal since the NOV sent out on

Eval Division: Orange County Environmental Health

Eval Program: UST Eval Source: **CERS**

Other/Unknown Eval General Type: Eval Date: 04-29-2015 Violations Found: No

Eval Type: Other, not routine, done by local agency

Eval Notes: Reviewed and declined UST submittal in CERS. UST facility page is

missing the applicant certification. Tank page and monitoring page are missing required information. Many boxes were left blank. Still need to submit leak response plan, plot plan and designated operator information pages. * Resubmit after modifications and additions have

been performed.

Eval Division: Orange County Environmental Health

Eval Program: UST Eval Source: **CERS**

Eval General Type: Compliance Evaluation Inspection

Eval Date: 05-02-2014

Violations Found: No

Eval Type: Routine done by local agency

Inspected perimeter of facility including the dumpster area. **Eval Notes:**

permission to inspect and take necessary photos granted by Art Zandi. Hazardous waste and universal waste properly identified. Documentation for hazardous waste pickup and universal waste handling reviewed on site. Hazardous waste emergency response sticker completed and posted

on site. No violations noted at this time.

Eval Division: Orange County Environmental Health

Eval Program: HW Eval Source: **CERS**

Other/Unknown Eval General Type: Eval Date: 05-30-2017

Violations Found: Nο

Eval Type: Other, not routine, done by local agency

Eval Notes: Received and reviewed monitoring certification results from testing on

5/11/2017. All components passed at that time. Received and reviewed SB989 testing from testing done on 5/11/17. Sumps and lines passed at

that time.

Eval Division: Orange County Environmental Health

Eval Program: UST Eval Source: **CERS**

Eval General Type: Other/Unknown

Direction Distance

Elevation Site Database(s) EPA ID Number

CHET HOLIFIELD FEDERAL BUILDING (Continued)

S103971161

EDR ID Number

Eval Date: 06-10-2015

Violations Found: No

Eval Type: Other, not routine, done by local agency
Eval Notes: Reviewed and accepted submittal in CERS.
Eval Division: Orange County Environmental Health

Eval Program: APSA Eval Source: CERS

Eval General Type: Compliance Evaluation Inspection

Eval Date: 06-22-2015 Violations Found: Yes

Eval Type: Routine done by local agency

Eval Notes: On site for hazardous materials and business emergency plan follow up

visit. Observed the facility and inspected hazardous materials

storage. The following hazardous materials were observed in amounts that exceed the required disclosure quantities: - One 4000 gallon UST (diesel) - One 3000 gallon AST (diesel) - One 55 gallon drum of waste oil - Various paint waste - Propane compressed gas cylinders Facility has submitted the business activity and owner operator forms in CERS.

This report serves as notice that this facility has still not

submitted the complete/required documents. - Business Emergency Plan -

Hazardous Materials Chemical Inventory - Site Map The facility is responsible for identifying all hazardous materials, to include

hazardous wastes, which are above the disclosure thresholds. If there are additional chemicals that are maintained on site, please add to

the inventory.

Eval Division: Orange County Environmental Health

Eval Program: HMRRP Eval Source: CERS

Eval General Type: Other/Unknown Eval Date: 06-29-2015

Violations Found: No

Eval Type: Other, not routine, done by local agency

Eval Notes: Change UST status to NOT get a permit, per Malis.

Eval Division: Orange County Environmental Health

Eval Program: UST Eval Source: CERS

Eval General Type: Other/Unknown Eval Date: 09-07-2016

Violations Found: No

Eval Type: Other, not routine, done by local agency

Eval Notes: On site with Art Zandi and Samantha Shintaku to assess current

compliance status and help complete forms in the CERS portal.

Eval Division: Orange County Environmental Health

Eval Program: HMRRP Eval Source: CERS

Eval General Type: Other/Unknown Eval Date: 10-27-2014

Violations Found: No

Eval Type: Other, not routine, done by local agency

Eval Notes: Sent the following email to Art Zandi: Hi Art, I never received the

employee training records regarding the aboveground storage tank inspection performed on 4-28-14. I also did not receive the testing results for the SB 989 testing (I believe this got scheduled sometime

MAP FINDINGS Map ID Direction

Distance

Elevation Site **EPA ID Number** Database(s)

CHET HOLIFIELD FEDERAL BUILDING (Continued)

S103971161

EDR ID Number

after my visit). Please provide both of these to Health Care Agency

Immediately . Lance

Eval Division: Orange County Environmental Health

Eval Program: UST **Eval Source: CERS**

Other/Unknown Eval General Type: Eval Date: 12-08-2016

Violations Found: No

Eval Type: Other, not routine, done by local agency

Eval Notes: assisted samantha shintaku with cers submission. From: Dong, Alvin

Sent: Thursday, December 8, 2016 8:16 AM To:

'samantha.shintaku@gsa.gov' <samantha.shintaku@gsa.gov> Subject: Emailing: chetHolifieeldUST9.30 Hello Samantha, Here is the form. Thanks, Alvin Dong Hazardous Waste Specialist Environmental Health

Division 714 640-9358 voice 714 754 1768 fax

Eval Division: Orange County Environmental Health

Eval Program: UST Eval Source: **CERS**

Eval General Type: Other/Unknown Eval Date: 12-12-2016

Violations Found: No

Eval Type: Other, not routine, done by local agency

Eval Notes: Not reported

Eval Division: Orange County Environmental Health

Eval Program: UST Eval Source: **CERS**

Eval General Type: Other/Unknown Eval Date: 04-13-2015

Violations Found: No

Eval Type: Other, not routine, done by local agency

Eval Notes: Changed status to not receive a permit because of unpaid balance from

last invoice.

Eval Division: Orange County Environmental Health

Eval Program: UST Eval Source: **CERS**

Other/Unknown Eval General Type: Eval Date: 04-29-2015

Violations Found:

Eval Type: Other, not routine, done by local agency

Eval Notes: Reviewed and declined facility activity disclosure in CERS. "Yes"

instead of "no" needs to be indicated for the top box on the business activity page (hazardous material). An on site inspection on 5-2-14 confirmed that are hazardous materials stored that meet disclosure threshold. These materials will need to be disclosed. Spoke with

Samantha regarding requirements.

Eval Division: Orange County Environmental Health

Eval Program: HMRRP Eval Source: CERS

Eval General Type: Compliance Evaluation Inspection

Eval Date: 04-29-2016

Violations Found: No

Eval Type: Routine done by local agency

Distance

Elevation Site Database(s) EPA ID Number

CHET HOLIFIELD FEDERAL BUILDING (Continued)

S103971161

EDR ID Number

Eval Notes: Inspected perimeter of facility including the dumpster area.

Permission to inspect and take necessary photos granted by Art Zandi. Hazardous waste properly identified. Documentation for hazardous waste pickup and universal waste handling reviewed on site. No hazardous waste pickup since 1-6-14. Facility does not appear to have generated any additional hazardous waste since the 6-22-15 on site inspection [20 gallons of waste oil, 5 gallons of sump test water and 2 pounds of debris w/diesel currently stored on site]. Hazardous waste emergency response sticker completed and posted on site. No violations noted at

this time.

Eval Division: Orange County Environmental Health

Eval Program: HW
Eval Source: CERS

Eval General Type: Other/Unknown
Eval Date: 05-08-2017
Violations Found: No

Eval Type: Other, not routine, done by local agency

Eval Notes: Change permit status to Issue Permit (01) per conversation with Bri

Dewey on 5/5/17

Eval Division: Orange County Environmental Health

Eval Program: UST Eval Source: CERS

Eval General Type: Other/Unknown Eval Date: 05-19-2014

Violations Found: No

Eval Type: Other, not routine, done by local agency

Eval Notes: Received reports for the following: > Monitoring system certification

performed on 4-28-14. All monitoring equipment operational per manufacturer's specifications. > Primary tank and and product line integrity testing performed on 4-28-14. Both components passed. > Secondary containment testing performed on 5-7-14. All tested

components passed.

Eval Division: Orange County Environmental Health

Eval Program: UST Eval Source: CERS

Eval General Type: Other/Unknown Eval Date: 06-02-2016

Violations Found: No

Eval Type: Other, not routine, done by local agency

Eval Notes: Received report for a UST system monitoring certification performed on

4-29-16. All monitoring equipment operational per manufacturer's

specifications.

Eval Division: Orange County Environmental Health

Eval Program: UST Eval Source: CERS

Eval General Type: Compliance Evaluation Inspection

Eval Date: 06-22-2015 Violations Found: Yes

Eval Type: Routine done by local agency

Eval Notes: On site for a routine inspection. Tier I qualified facility SPCC plan

kept on site and available for review (signed and dated 5-5-12). Facility has a 3000 gallon diesel AST within secondary containment. Tank inspections performed weekly. Inspection log reviewed. A section

Direction

Elevation Site Database(s) EPA ID Number

CHET HOLIFIELD FEDERAL BUILDING (Continued)

S103971161

EDR ID Number

for rain water management is included on the log.

Eval Division: Orange County Environmental Health

Eval Program: APSA Eval Source: CERS

Eval General Type: Other/Unknown Eval Date: 07-20-2015

Violations Found: No

Eval Type: Other, not routine, done by local agency

Eval Notes: Received results for a UST monitoring certification performed on

6-22-15. All monitoring equipment operational per manufacturer's

specifications.

Eval Division: Orange County Environmental Health

Eval Program: UST Eval Source: CERS

Eval General Type: Other/Unknown Eval Date: 10-01-2015

Violations Found: No
Eval Type: Other, not routine,

Eval Type: Other, not routine, done by local agency
Eval Notes: Reviewed and declined submittal in CERS. The UST Tank

Information/Monitoring Plan needs to be modified. There are a few blank or incorrect fields filled out on the tank information page. Specifically, No overfill protection or protection corrosion is listed. Construction information for the piping secondary, piping containment sump and riser is blank. UDC construction type is listed as single wall. There is no UDC. leave this blank. The monitoring procedure must be completed in the user defined fields (cannot accept

a copy of a "hand filled out" monitoring form). Re submit after

modifications have been performed.

Eval Division: Orange County Environmental Health

Eval Program: UST Eval Source: CERS

Eval General Type: Other/Unknown Eval Date: 10-31-2016

Violations Found: No

Eval Type: Other, not routine, done by local agency

Eval Notes: HMBEP submittal in CERS review and accepted This submittal is

"accepted" in accordance with Unified Program Guidance Letter 14-07. The submittal has not been reviewed for completeness by the UPA as there is no requirement in law to review and to validate this data. Neither the UPA nor the Cal EPA attests to the completeness or validity of the information. The chemical inventory submission does not relieve the facility from emergency planning efforts with police, fire, hospitals, emergency service providers and local emergency

responders or agencies.

Eval Division: Orange County Environmental Health

Eval Program: HMRRP
Eval Source: CERS

Coordinates:

Site ID: 104733

Facility Name: Chet Holifield Federal Building

Env Int Type Code: HWG
Program ID: 10482076
Coord Name: Not reported

Distance

Elevation Site Database(s) EPA ID Number

CHET HOLIFIELD FEDERAL BUILDING (Continued)

S103971161

EDR ID Number

Ref Point Type Desc: Center of a facility or station.

Latitude: 33.562440 Longitude: -117.711930

Affiliation:

Affiliation Type Desc: CUPA District

Entity Name: Orange County Env Health

Entity Title: Not reported

Affiliation Address: 1241 East Dyer RoadSuite 120

Affiliation City: Santa Ana Affiliation State: CA

Affiliation Country: Not reported
Affiliation Zip: 92705-5611
Affiliation Phone: (714) 433-6000

Affiliation Type Desc: Environmental Contact

Entity Name: Lisa Sharp Entity Title: Not reported

Affiliation Address: 50 United Nations Plaza

Affiliation City: San Francisco

Affiliation State: CA

Affiliation Country:

Affiliation Zip:

Affiliation Phone:

Not reported

Not reported

Affiliation Type Desc: Facility Mailing Address

Entity Name: Mailing Address
Entity Title: Not reported
Affiliation Address: 24000 Avila Road
Affiliation City: Laguna Niguel

Affiliation State: CA

Affiliation Country: Not reported
Affiliation Zip: 92677
Affiliation Phone: Not reported

Affiliation Type Desc: Legal Owner

Entity Name: US GENERAL SERVICES ADMINISTRATION

Entity Title: Not reported

Affiliation Address: 24000 Avila Road Room 4100

Affiliation City: Laguna Niguel

Affiliation State: CA

Affiliation Country: United States
Affiliation Zip: 92677

Affiliation Phone: (949) 468-8613

Affiliation Type Desc: Property Owner

Entity Name: US General Services Administration

Entity Title: Not reported

Affiliation Address: 24000 Avila Road Room 4100

Affiliation City: Laguna Niguel

Affiliation State: CA

Affiliation Country: United States
Affiliation Zip: 92677

Affiliation Phone: (949) 468-8613

Affiliation Type Desc: UST Tank Owner

Entity Name: US GENERAL SERVICES ADMINISTRATION

MAP FINDINGS Map ID

Direction Distance

EDR ID Number Elevation Site Database(s) **EPA ID Number**

CHET HOLIFIELD FEDERAL BUILDING (Continued)

Affiliation Address: 24000 Avila Road Room 4100

Not reported

Affiliation City: Laguna Niguel

Affiliation State: CA

Entity Title:

Affiliation Country: **United States** Affiliation Zip: 92677 Affiliation Phone:

(949) 468-8613

Affiliation Type Desc: **UST Property Owner Name**

Entity Name: US General Services Administration

Entity Title: Not reported

Affiliation Address: 24000 Avila Road Room 4100

Affiliation City: Laguna Niguel

Affiliation State: CA

Affiliation Country: **United States** Affiliation Zip: 92677

Affiliation Phone: (949) 468-8613

Affiliation Type Desc: **UST Tank Operator ABM Facility Services Entity Name:**

Entity Title: Not reported

Affiliation Address: 24000 Avila Road Room 4100

Affiliation City: Laguna Niguel

Affiliation State: CA

United States Affiliation Country: Affiliation Zip: 92677 Affiliation Phone: (949) 643-1027

Affiliation Type Desc: **Document Preparer**

Entity Name: Lisa Sharp Entity Title: Not reported Affiliation Address: Not reported Affiliation City: Not reported Affiliation State: Not reported Not reported Affiliation Country: Not reported Affiliation Zip: Affiliation Phone: Not reported

Affiliation Type Desc: Identification Signer Samantha Shintaku **Entity Name: Entity Title: Building Manager** Affiliation Address: Not reported Affiliation City: Not reported Not reported Affiliation State: Not reported Affiliation Country: Affiliation Zip: Not reported Affiliation Phone: Not reported

Affiliation Type Desc: Operator

Entity Name: **ABM Facility Services**

Entity Title: Not reported Affiliation Address: Not reported Affiliation City: Not reported Affiliation State: Not reported Affiliation Country: Not reported Not reported Affiliation Zip: Affiliation Phone: (949) 643-1027

S103971161

MAP FINDINGS Map ID

Direction Distance

EDR ID Number Elevation Site Database(s) **EPA ID Number**

CHET HOLIFIELD FEDERAL BUILDING (Continued)

S103971161

Affiliation Type Desc: Parent Corporation

US General Services Administration Region 9 **Entity Name:**

Entity Title: Not reported Affiliation Address: Not reported Affiliation City: Not reported Affiliation State: Not reported Affiliation Country: Not reported Affiliation Zip: Not reported Affiliation Phone: Not reported

Affiliation Type Desc: **UST Permit Applicant** Entity Name: Samantha Shintaku Entity Title: Bldg Manager Affiliation Address: Not reported Affiliation City: Not reported Affiliation State: Not reported Affiliation Country: Not reported Affiliation Zip: Not reported Affiliation Phone: (949) 360-2033

HIST UST:

Name: CHET HOLLIFIELD FEDERAL BUILDI

Address: 24000 AVILA ROAD

City, State, Zip: LAGUNA NIGUEL, CA 92677

File Number: 0002E934

URL: http://geotracker.waterboards.ca.gov/ustpdfs/pdf/0002E934.pdf

Region: Not reported Facility ID: Not reported Facility Type: Not reported Other Type: Not reported Contact Name: Not reported Telephone: Not reported Owner Name: Not reported Owner Address: Not reported Owner City, St, Zip: Not reported Total Tanks: Not reported

Not reported Tank Num: Container Num: Not reported Year Installed: Not reported Tank Capacity: Not reported Tank Used for: Not reported Type of Fuel: Not reported Not reported Container Construction Thickness: Leak Detection: Not reported

Click here for Geo Tracker PDF:

CERS TANKS:

Name: CHET HOLIFIELD FEDERAL BUILDING

Address: 24000 AVILA RD

City, State, Zip: LAGUNA NIGUEL, CA 92677

Site ID: 104733 CERS ID: 10482076

CERS Description: Underground Storage Tank

Direction Distance Elevation

on Site Database(s) EPA ID Number

CHET HOLIFIELD FEDERAL BUILDING (Continued)

S103971161

EDR ID Number

Violations:

Site ID: 104733

Site Name: Chet Holifield Federal Building

Violation Date: 04-29-2017

Citation: 23 CCR 16 2715(i) - California Code of Regulations, Title 23, Chapter

16, Section(s) 2715(i)

Violation Description: Failure to have a properly qualified service technician test leak

detection equipment as required every 12 months (vapor, pressure, hydrostatic (VPH) system, sensors, line-leak detectors (LLD),

automatic tank gauge (ATG), etc.).

Violation Notes: Returned to compliance on 05/11/2017. The monitor certification was

due on or before 4/29/2016. Remember to schedule all future monitor certs within the allowable legal times. The violation was abated at

the time of inspection.

Violation Division: Orange County Environmental Health

Violation Program: UST Violation Source: CERS

Site ID: 104733

Site Name: Chet Holifield Federal Building

Violation Date: 06-22-2015

Citation: HSC 6.95 25508(d) - California Health and Safety Code, Chapter 6.95,

Section(s) 25508(d)

Violation Description: Failure to complete and/or electronically submit a business plan when

storing/handling a hazardous material at or above reportable

quantities.

Violation Notes: Returned to compliance on 07/22/2015.

Violation Division: Orange County Environmental Health

Violation Program: HMRRP
Violation Source: CERS

Site ID: 104733

Site Name: Chet Holifield Federal Building

Violation Date: 04-29-2016

Citation: HSC 6.7 25284 - California Health and Safety Code, Chapter 6.7,

Section(s) 25284

Violation Description: Failure to obtain and maintain a valid operation permit from the CUPA.

Violation Notes: Returned to compliance on 12/13/2016. Facility is currently operating

Returned to compliance on 12/13/2016. Facility is currently operating the underground storage tank (UST) without a permit. The UST submittal

(via CERS) has been declined the last four times. Refer to the

inspector comments (on the submittal that was not accepted on 10-1-15) and modify the forms accordingly. Re submit after modifications have

been performed.

Violation Division: Orange County Environmental Health

Violation Program: UST Violation Source: CERS

Site ID: 104733

Violation Notes:

Site Name: Chet Holifield Federal Building

Violation Date: 06-22-2015

Citation: HSC 6.7 25286(a) - California Health and Safety Code, Chapter 6.7,

Section(s) 25286(a)

Violation Description: Failure to submit an complete and accurate application for a permit to

operate an underground storage tank, or for renewal of the permit. Returned to compliance on 12/13/2016. CUPA UST forms need to be

submitted electronically. Spoke with the contact listed on the

business owner/operator identification form (Samantha). Explained what

Distance EDR ID Number Elevation Site EDR ID Number Database(s) EPA ID Number

CHET HOLIFIELD FEDERAL BUILDING (Continued)

S103971161

forms need to be submitted.

Violation Division: Orange County Environmental Health

Violation Program: UST Violation Source: CERS

Site ID: 104733

Site Name: Chet Holifield Federal Building

Violation Date: 05-02-2014

Citation: HSC 6.67 25270.4.5(a) - California Health and Safety Code, Chapter

6.67, Section(s) 25270.4.5(a)

Violation Description: Failure to schedule and conduct spill prevention briefings at least

once a year.

Violation Notes: Documentation for discharge prevention training not available for

review. Training needs to be provided to "oil handling personnel" as per the plan (or at least annually). Schedule and provide this training. Document/log this training and keep records available for

review

Violation Division: Orange County Environmental Health

Violation Program: APSA Violation Source: CERS

Site ID: 104733

Site Name: Chet Holifield Federal Building

Violation Date: 05-07-2017

Citation: 23 CCR 16 2637 - California Code of Regulations, Title 23, Chapter 16,

Section(s) 2637

Violation Description: Failure to conduct secondary containment testing, or one or more of

the following requirements: Perform the test within six months of installation and every 36 months thereafter. Use a procedure that demonstrates the system works as well as at installation. Use applicable manufacturer guidelines, industry codes, engineering standard, or professional engineer approval. Performed by a certified

service technician or a licensed tank tester.

Violation Notes: Returned to compliance on 05/11/2017. The SB989 testing was due by

5/7/2017, it was performed this date. The violation was abated at the time of inspection. Please remember to schedule testing on or prior to

the required dates.

Violation Division: Orange County Environmental Health

Violation Program: UST Violation Source: CERS

Site ID: 104733

Site Name: Chet Holifield Federal Building

Violation Date: 06-22-2015

Citation: HSC 6.67 Multiple - California Health and Safety Code, Chapter 6.67,

Section(s) Multiple

Violation Description: APSA Program - Administration/Documentation - General

Violation Notes: Returned to compliance on 07/22/2015. Documentation for discharge

prevention training not available for review. Training needs to be provided to "oil handling personnel" as per the plan (or at least annually). Schedule and provide this training. Document/log this

training and keep records available for review.

Violation Division: Orange County Environmental Health

Violation Program: APSA Violation Source: CERS

Site ID: 104733

Distance **EDR ID Number** Elevation Site **EPA ID Number** Database(s)

CHET HOLIFIELD FEDERAL BUILDING (Continued)

S103971161

Site Name: Chet Holifield Federal Building

Violation Date: 04-28-2014

23 CCR 16 2637 - California Code of Regulations, Title 23, Chapter 16, Citation:

Section(s) 2637

Violation Description: Failure to comply with one or more of the following: conduct secondary

> containment testing, within six months of installation and every 36 months thereafter, conducted in accordance with proper practices,

protocols, or test methods.

Returned to compliance on 05/07/2014. SB-14 testing performed and Violation Notes:

> passed on 8-12-10. * Triennial testing was due again on 8-12-13. Provide current testing results/report to Health Care Agency. If testing has not been performed within the past 36 months, immediately schedule the testing and provide results/report to health Care Agency

within 30 days.

Violation Division: Orange County Environmental Health

Violation Program: UST Violation Source: **CERS**

Evaluation:

Eval General Type: Compliance Evaluation Inspection

04-10-2018 Eval Date:

Violations Found: No

Eval Type: Routine done by local agency

Eval Notes: Monitoring system certification was conducted at this time. Tester

name Frank Newsom, Cal Haz performed the monitor cert. Ensure submittal of monitor cert test results within 30 days. Tester provided the following certifications: ICC Tech 5256798 exp 3/27/2019

Veeder-Root tech #b35635 exp 2/6/2020 Number of UST?s -1 Sensor types -301/208 The Veeder-Root monitoring panel showed all functions normal. Sensors and sumps in good order this date. emailed inspection to Art

Zandi, Jennifer Kim and Lisa Sharp this date

Eval Division: Orange County Environmental Health

Eval Program: UST Eval Source: **CERS**

Eval General Type: Other/Unknown Eval Date: 04-20-2016

Violations Found: No

Eval Type: Other, not routine, done by local agency

Eval Notes: Monitor cert notification

Eval Division: Orange County Environmental Health

Eval Program: UST Eval Source: **CERS**

Eval General Type: Other/Unknown Eval Date: 04-28-2014

Violations Found: No

Other, not routine, done by local agency Eval Type:

Eval Notes: Contacts not available

Eval Division: Orange County Environmental Health

Eval Program: HW Eval Source: **CERS**

Other/Unknown Eval General Type: Eval Date: 04-29-2015

Violations Found:

Eval Type: Other, not routine, done by local agency

Direction
Distance

Elevation Site Database(s) EPA ID Number

CHET HOLIFIELD FEDERAL BUILDING (Continued)

S103971161

EDR ID Number

Eval Notes: Accepted APST submittal in CERS.
Eval Division: Orange County Environmental Health

Eval Program: APSA Eval Source: CERS

Eval General Type: Compliance Evaluation Inspection

Eval Date: 04-29-2016

Violations Found: No

Eval Type: Routine done by local agency

Eval Notes: On site for a routine inspection. Tier I qualified facility SPCC plan

kept on site and available for review (signed and dated 5-5-12). Facility has a 3000 gallon diesel AST within secondary containment. Tank inspections performed weekly. Inspection log kept on site and available for review. A section for rain water management is included on the log. * Documentation for discharge prevention training still not available for review. Training needs to be provided to "oil handling personnel" as per the plan (or at least annually). Schedule and provide this training. Document/log this training and keep records

available for review. Violation I309 status remains open.

Eval Division: Orange County Environmental Health

Eval Program: APSA Eval Source: CERS

Eval General Type: Compliance Evaluation Inspection

Eval Date: 04-29-2016

Violations Found: Yes

Eval Type: Routine done by local agency

Eval Notes: On site for a routine compliance inspection. Brian Halfwassen of Cal

Haz currently performing a UST system monitoring certification. Current ICC and Veeder-Root certifications provided. Facility consists of one 4000 gallon diesel tank leading to a day tank in the generator room. Both sumps were free of liquid. Sensors (208s) were located at the low areas of both sumps. Tank annular is liquid filled. Sensor is a "single" 301 which appears to be properly located. Facility is exempt from certification of financial responsibility. SB 989 testing valid through 5-7-17. Reviewed monthly designated operator inspection reports. One fuel alarm documented during the past 12 months. Documentation for corrective action available for review. Employee

training by the designated operator provided to six employees on

11-13-15.

Eval Division: Orange County Environmental Health

Eval Program: UST Eval Source: CERS

Eval General Type: Other/Unknown Eval Date: 04-16-2014

Violations Found: No

Eval Type: Other, not routine, done by local agency
Eval Notes: Tank and Line testing notification
Eval Division: Orange County Environmental Health

Eval Program: UST Eval Source: CERS

Eval General Type: Other/Unknown Eval Date: 04-28-2014

Violations Found: No

Eval Type: Other, not routine, done by local agency

Direction Distance

Elevation Site Database(s) EPA ID Number

CHET HOLIFIELD FEDERAL BUILDING (Continued)

S103971161

EDR ID Number

Eval Notes: Contacts not available

Eval Division: Orange County Environmental Health

Eval Program: APSA Eval Source: CERS

Eval General Type: Compliance Evaluation Inspection

Eval Date: 04-28-2014 Violations Found: Yes

Eval Type: Routine done by local agency

Eval Notes: On site for a routine compliance inspection. Brian Halfwassen of Cal

Haz currently performing a UST system monitoring certification. Current ICC and Veeder-Root certifications provided. Primary tank and product line integrity testing also to be performed today. Tank testing license provided. Facility consists of one 4000 gallon diesel tank leading to a day tank in the generator room. Both sumps were free of liquid. Sensors (208s) were located at the low areas of both sumps. Tank annular is liquid filled. Sensor is a "single" 301 which appears to be properly located. CUPA forms submitted and available for review in the binder kept on site. Facility is exempt from certification of financial responsibility. Reviewed monthly designated operator inspection reports. No alarms documented during the past 12 months.

Five employees provided UST training by the designated operator on

11-8-13.

Eval Division: Orange County Environmental Health

Eval Program: UST Eval Source: CERS

Eval General Type: Compliance Evaluation Inspection

Eval Date: 04-29-2016 Violations Found: No

Eval Type: Routine done by local agency

Eval Notes: On site for hazardous materials and business emergency plan

inspection. Observed the facility and inspected hazardous materials storage. The following hazardous materials were observed in amounts that exceed the required disclosure quantities: - One 4000 gallon UST (diesel) - One 3000 gallon AST (diesel) - One 55 gallon drum of waste oil - Various paint waste - Propane compressed gas cylinders Facility has submitted the business activity and owner operator forms in CERS.

This report serves as notice that this facility has still not

submitted the complete/required documents. - Business Emergency Plan -

Hazardous Materials Chemical Inventory - Site Map The facility is responsible for identifying all hazardous materials, to include hazardous wastes, which are above the disclosure thresholds. If there are additional chemicals that are maintained on site, please add to

the inventory. Violation I292 status remains open.

Eval Division: Orange County Environmental Health

Eval Program: HMRRP Eval Source: CERS

Eval General Type: Other/Unknown
Eval Date: 04-30-2018

Violations Found: No

Eval Type: Other, not routine, done by local agency

Eval Notes: Received and reviewed monitoring certification from testing done

1/10/2018. All systems and spill bucket testing passed at that time.

Eval Division: Orange County Environmental Health

Eval Program: UST

Distance

Elevation Site Database(s) EPA ID Number

CHET HOLIFIELD FEDERAL BUILDING (Continued)

S103971161

EDR ID Number

Eval Source: CERS

Eval General Type: Other/Unknown Eval Date: 05-01-2017

Violations Found: No

Eval Type: Other, not routine, done by local agency

Eval Notes: Review of file in regards to possible failure to perform monitoring certification as required every 12 months. Called ABM Facility

Services Ard Zandie, and left message requesting information on if the

monitoring certification has been done as required, and if it has not been done, is it scheduled in the near future as I am required to be

onsite for the inspection at that time.
Orange County Environmental Health

Eval Program: UST Eval Source: CERS

Eval Division:

Eval General Type: Other/Unknown
Eval Date: 05-02-2014
Violations Found: No

Eval Type: Other, not routine, done by local agency

Eval Notes: Chet Holifield Federal Bldg 24000 Avila Rd # 4100 Laguna Niguel, CA

92677 FA0023992 On site for initial hazardous materials and business emergency plan audit. Observed the facility and inspected hazardous materials storage. The following hazardous materials were observed in amounts that exceed the required disclosure quantities: - One 4000 gallon UST - One 3000 gallon AST - One 55 gallon drum of waste oil - Various paint waste - Propane compressed gas cylinders - Argon/CO2 compressed gas cylinders This report serves as notice that the facility must submit the following documents electronically within 30 days of this report: - Business Emergency Plan - Hazardous Materials Chemical Inventory - Site Map The facility is possible for identifying all hazardous materials. To include hazardous wastes

identifying all hazardous materials, to include hazardous wastes, which are above the disclosure thresholds. If there is a change in the type or amount of chemicals that are maintained on site, please submit

[Truncated]

Eval Division: Orange County Environmental Health

Eval Program: HMRRP Eval Source: CERS

Eval General Type: Other/Unknown Eval Date: 05-04-2017 Violations Found: No

Eval Type: Other, not routine, done by local agency

Eval Notes: Change permit status to Do Not Issue (03) per email from B. Dewey on

5/1/17.

Eval Division: Orange County Environmental Health

Eval Program: UST Eval Source: CERS

Eval General Type: Other/Unknown Eval Date: 05-10-2016

Violations Found: No

Eval Type: Other, not routine, done by local agency
Eval Notes: conference call w Art & Samantha
Eval Division: Orange County Environmental Health

Eval Program: UST
Eval Source: CERS

Direction Distance

Elevation Site Database(s) EPA ID Number

CHET HOLIFIELD FEDERAL BUILDING (Continued)

S103971161

EDR ID Number

Eval General Type: Other/Unknown Eval Date: 06-10-2015

Violations Found: No

Eval Type: Other, not routine, done by local agency
Eval Notes: CERS review and call to facility contact.
Eval Division: Orange County Environmental Health

Eval Program: HMRRP Eval Source: CERS

Eval General Type: Other/Unknown Eval Date: 06-10-2015

Violations Found: No

Eval Type: Other, not routine, done by local agency

Eval Notes: Reviewed and declined submittal in CERS. Please address the following:

Applicant certification is blank on the application page. Several items are missing on the tank page including information regarding overfill, piping and sump secondary construction and vent/vapor/riser information. Most of the required information on the monitoring plan is missing. Leak response plan, plot plan and designated operator forms were not submitted. * Resubmit after the above items have been

added.

Eval Division: Orange County Environmental Health

Eval Program: UST Eval Source: CERS

Eval General Type: Compliance Evaluation Inspection

Eval Date: 06-22-2015

Violations Found: No

Eval Type: Routine done by local agency

Eval Notes: Inspected perimeter of facility including the dumpster area.

Permission to inspect and take necessary photos granted by Art Zandi. Hazardous waste properly identified. Documentation for hazardous waste pickup and universal waste handling reviewed on site. No hazardous waste pickup since 1-6-14. Approximately 20 gallons of waste oil, 5 gallons of sump test water and 2 pounds of debris w/diesel currently stored on site. Hazardous waste emergency response sticker completed

and posted on site. No violations noted at this time.

Eval Division: Orange County Environmental Health

Eval Program: HW
Eval Source: CERS

Eval General Type: Other/Unknown Eval Date: 09-07-2016

Violations Found: No

Eval Type: Other, not routine, done by local agency

Eval Notes: On site with Art Zandi and Samantha Shintaku to assess current

compliance status and help complete forms in the CERS portal.

Eval Division: Orange County Environmental Health

Eval Program: UST Eval Source: CERS

Eval General Type: Other/Unknown Eval Date: 10-08-2015

Violations Found: No

Eval Type: Other, not routine, done by local agency

Eval Notes: NOV issued for operating without a permit, due to non-compliance. NOV

mailed October 1, 2015.

Direction Distance

Elevation Site Database(s) EPA ID Number

CHET HOLIFIELD FEDERAL BUILDING (Continued)

S103971161

EDR ID Number

Eval Division: Orange County Environmental Health

Eval Program: UST Eval Source: CERS

Eval General Type: Other/Unknown
Eval Date: 10-27-2014
Violations Found: No

Eval Type: Other, not routine, done by local agency

Eval Notes: Sent the following email to Art Zandi: Hi Art, I never received the

employee training records regarding the aboveground storage tank inspection performed on 4-28-14. I also did not receive the testing results for the SB 989 testing (I believe this got scheduled sometime after my visit). Please provide both of these to Health Care Agency

Immediately . Lance

Eval Division: Orange County Environmental Health

Eval Program: APSA Eval Source: CERS

Eval General Type: Other/Unknown Eval Date: 12-13-2016

Violations Found: No

Eval Type: Other, not routine, done by local agency

Eval Notes: Reviewed CERS submittal resubmitted 12/8/2016. Accepted UST

information for Facility and UST this date. The facility is ready for permit, has no further violations this date. Submitted permit request

to permitting staff this date.

Eval Division: Orange County Environmental Health

Eval Program: UST Eval Source: CERS

Eval General Type: Other/Unknown Eval Date: 04-30-2014

Violations Found: No

Eval Type: Other, not routine, done by local agency

Eval Notes: SB989 Notification

Eval Division: Orange County Environmental Health

Eval Program: UST Eval Source: CERS

Eval General Type: Compliance Evaluation Inspection

Eval Date: 05-02-2014 Violations Found: Yes

Eval Type: Routine done by local agency

Eval Notes: On site for a routine inspection. Tier I qualified facility SPCC plan

kept on site and available for review (signed and dated 5-5-12).

Facility has a 3000 gallon diesel AST within secondary containment.

Tank inspections performed weekly. Inspection log reviewed. A section

for rain water management is included on the log.

Eval Division: Orange County Environmental Health

Eval Program: APSA Eval Source: CERS

Eval General Type: Other/Unknown
Eval Date: 05-02-2017
Violations Found: No

Eval Type: Other, not routine, done by local agency Eval Notes: Monitor cert notification for 5-11

Direction Distance

Elevation Site Database(s) EPA ID Number

CHET HOLIFIELD FEDERAL BUILDING (Continued)

S103971161

EDR ID Number

Eval Division: Orange County Environmental Health

Eval Program: UST Eval Source: CERS

Eval General Type: Other/Unknown
Eval Date: 05-10-2016
Violations Found: No

Eval Type: Other, not routine, done by local agency
Eval Notes: conference call w Art & Samantha
Eval Division: Orange County Environmental Health

Eval Program: HMRRP Eval Source: CERS

Eval General Type: Compliance Evaluation Inspection

Eval Date: 05-11-2017 Violations Found: Yes

Eval Type: Routine done by local agency

Eval Notes: Routine inspection conducted this date in regards to underground

storage tank, consent to enter, inspect and take photographs was given by ?Ardeshir Zandi Monitoring system certification was conducted at this time. Brian Halfwassen, Cal Haz performed the monitor cert. Ensure submittal of monitor cert test results within 30 days. Tester

provided the following certifications: ICC Tech exp 7/16/17,

Veeder-Root tech exp 6/4/17 Number of UST?s -1 Sensor types -209 and 301 The Veeder-Root monitoring panel showed all functions normal. Sensors and sumps in good order this date. The following documents were available for review: CUPA Business Activities form, CUPA Business Owner / Operator Identification form CUPA UST Facility

Information form, CUPA UST Tank Information forms, CUPA UST monitoring

plan, CUPA UST response plan, Monitoring site map are available on-site. SB989 test results dated 5/7/2014 Monitor Cert test results

dated 4/29/16 DO [Truncated]

Eval Division: Orange County Environmental Health

Eval Program: UST Eval Source: CERS

Eval General Type: Other/Unknown Eval Date: 06-16-2015

Violations Found: No

Eval Type: Other, not routine, done by local agency

Eval Notes: Monitor cert notification

Eval Division: Orange County Environmental Health

Eval Program: UST Eval Source: CERS

Eval General Type: Compliance Evaluation Inspection

Eval Date: 06-22-2015

Violations Found: Yes

Eval Type: Routine done by local agency

Eval Notes: On site for a routine compliance inspection. Brian Halfwassen of Cal

Haz currently performing a UST system monitoring certification. Current ICC and Veeder-Root certifications provided. Facility consists of one 4000 gallon diesel tank leading to a day tank in the generator room. Both sumps were free of liquid. Sensors (208s) were located at the low areas of both sumps. Tank annular is liquid filled. Sensor is a "single" 301 which appears to be properly located. Facility is exempt from certification of financial responsibility. SB 989 testing

Direction Distance

Elevation Site Database(s) EPA ID Number

CHET HOLIFIELD FEDERAL BUILDING (Continued)

S103971161

EDR ID Number

valid through 5-7-17. > Declined CERS submittal on 6-10-15. Need to resubmit completely filled out UST facility page, tank and monitoring pages, leak response plan, plot plan and designated operator forms. * A permit to operate will not be renewed on 7-1-15 unless these are submitted and complete. Reviewed monthly designated operator inspection reports. One fuel alarm documented during the past 12

months (4-12-15). [Truncated]

Eval Division: Orange County Environmental Health

Eval Program: UST Eval Source: CERS

Eval General Type: Other/Unknown Eval Date: 07-09-2015

Violations Found: No

Eval Type: Other, not routine, done by local agency

Eval Notes: Reviewed and declined submittal in CERS. The UST tank and monitoring

page were basically blank. Fill out the information that is requested on the forms. Also the actual UST response plan and designated operator forms need to be filled out. We cannot accept copies of old/previous forms. Please complete these forms and re submit.

Eval Division: Orange County Environmental Health

Eval Program: UST Eval Source: CERS

Eval General Type: Other/Unknown Eval Date: 09-07-2016

Violations Found: No

Eval Type: Other, not routine, done by local agency

Eval Notes: On site with Art Zandi and Samantha Shintaku to assess current

compliance status and help complete forms in the CERS portal.

Eval Division: Orange County Environmental Health

Eval Program: APSA Eval Source: CERS

Eval General Type: Other/Unknown
Eval Date: 09-07-2016
Violations Found: No

Eval Type: Other, not routine, done by local agency

Eval Notes: On site with Art Zandi and Samantha Shintaku to assess current

compliance status and help complete forms in the CERS portal.

Eval Division: Orange County Environmental Health

Eval Program: HW
Eval Source: CERS

Eval General Type: Other/Unknown Eval Date: 10-29-2014

Violations Found: No

Eval Type: Other, not routine, done by local agency

Eval Notes: Received SB 989 testing results. All five tested components passed on

5-7-14 (liquid filled annular). Deleted violation TF02. No violations

noted at this time.

Eval Division: Orange County Environmental Health

Eval Program: UST Eval Source: CERS

Eval General Type: Other/Unknown Eval Date: 01-31-2016

Distance EDR ID Number Elevation Site EDR ID Number Database(s) EPA ID Number

CHET HOLIFIELD FEDERAL BUILDING (Continued)

S103971161

Violations Found: No

Eval Type: Other, not routine, done by local agency

Eval Notes: Declined in CERS this date. The submittal was declined, make the following changes and resubmit within 30 days, please note, you are

operating without a permit at this time. When you have submitted, email me and I will go in and review the info. Go to the Monitoring Plan, Under UST tank info/monitoring plan section change the following; 1. Under tank monitoring, -make secondary containment "wet"

not dry -make monitoring panel Veeder Root TLS300c -make leak sensor manufacturer= veeder root -make the leak sensor model=301 2. Under Pipe monitoring -make the pipe secondary "dry" -make monitoring panel Veeder Root TLS300c -make leak sensor manufacturer= veeder root -make the leak sensor model=208 3. Under Failure/disconnect triggers pump shutdown make this "no" 4. in the section for UST Site Plan, take all of the documents you uploaded off. This is the area to add an exact map of the UST system, include the tank, lines, monitor, emergency

shutoffs, sensors (I would use [Truncated]
Orange County Environmental Health

Eval Program: UST Eval Source: CERS

Eval Division:

Eval General Type: Other/Unknown Eval Date: 01-04-2016

Violations Found: No

Eval Type: Other, not routine, done by local agency

Eval Notes: File and CERS review. No CERS submittal since the NOV sent out on

10-1-15.

Eval Division: Orange County Environmental Health

Eval Program: UST Eval Source: CERS

Eval General Type: Other/Unknown
Eval Date: 04-29-2015
Violations Found: No

Eval Type: Other, not routine, done by local agency

Eval Notes: Reviewed and declined UST submittal in CERS. UST facility page is

missing the applicant certification. Tank page and monitoring page are missing required information. Many boxes were left blank. Still need to submit leak response plan, plot plan and designated operator information pages. * Resubmit after modifications and additions have

been performed.

Eval Division: Orange County Environmental Health

Eval Program: UST Eval Source: CERS

Eval General Type: Compliance Evaluation Inspection

Eval Date: 05-02-2014

Violations Found: No

Eval Type: Routine done by local agency

Eval Notes: Inspected perimeter of facility including the dumpster area.

permission to inspect and take necessary photos granted by Art Zandi. Hazardous waste and universal waste properly identified. Documentation for hazardous waste pickup and universal waste handling reviewed on site. Hazardous waste emergency response sticker completed and posted

on site. No violations noted at this time.

Eval Division: Orange County Environmental Health

Eval Program: HW

Direction Distance

Elevation Site Database(s) EPA ID Number

CHET HOLIFIELD FEDERAL BUILDING (Continued)

S103971161

EDR ID Number

Eval Source: CERS

Eval General Type: Other/Unknown Eval Date: 05-30-2017

Violations Found: No

Eval Type: Other, not routine, done by local agency

Eval Notes: Received and reviewed monitoring certification results from testing on

5/11/2017. All components passed at that time. Received and reviewed SB989 testing from testing done on 5/11/17. Sumps and lines passed at

that time

Eval Division: Orange County Environmental Health

Eval Program: UST Eval Source: CERS

Eval General Type: Other/Unknown Eval Date: 06-10-2015

Violations Found: No

Eval Type: Other, not routine, done by local agency
Eval Notes: Reviewed and accepted submittal in CERS.
Eval Division: Orange County Environmental Health

Eval Program: APSA Eval Source: CERS

Eval General Type: Compliance Evaluation Inspection

Eval Date: 06-22-2015

Violations Found: Yes

Eval Type: Routine done by local agency

Eval Notes: On site for hazardous materials and business emergency plan follow up

visit. Observed the facility and inspected hazardous materials

storage. The following hazardous materials were observed in amounts that exceed the required disclosure quantities: - One 4000 gallon UST (diesel) - One 3000 gallon AST (diesel) - One 55 gallon drum of waste oil - Various paint waste - Propane compressed gas cylinders Facility has submitted the business activity and owner operator forms in CERS.

This report serves as notice that this facility has still not

submitted the complete/required documents. - Business Emergency Plan -

Hazardous Materials Chemical Inventory - Site Map The facility is responsible for identifying all hazardous materials, to include hazardous wastes, which are above the disclosure thresholds. If there are additional chemicals that are maintained on site, please add to

the inventory.

Eval Division: Orange County Environmental Health

Eval Program: HMRRP Eval Source: CERS

Eval General Type: Other/Unknown Eval Date: 06-29-2015

Violations Found: N

Eval Type: Other, not routine, done by local agency

Eval Notes: Change UST status to NOT get a permit, per Malis.

Eval Division: Orange County Environmental Health

Eval Program: UST Eval Source: CERS

Eval General Type: Other/Unknown Eval Date: 09-07-2016

Violations Found: No

Direction Distance

Elevation Site Database(s) EPA ID Number

CHET HOLIFIELD FEDERAL BUILDING (Continued)

S103971161

EDR ID Number

Eval Type: Other, not routine, done by local agency

Eval Notes: On site with Art Zandi and Samantha Shintaku to assess current

compliance status and help complete forms in the CERS portal.

Eval Division: Orange County Environmental Health

Eval Program: HMRRP Eval Source: CERS

Eval General Type: Other/Unknown Eval Date: 10-27-2014

Violations Found: No

Eval Type: Other, not routine, done by local agency

Eval Notes: Sent the following email to Art Zandi: Hi Art, I never received the

employee training records regarding the aboveground storage tank inspection performed on 4-28-14. I also did not receive the testing results for the SB 989 testing (I believe this got scheduled sometime after my visit). Please provide both of these to Health Care Agency

Immediately Lance

Eval Division: Orange County Environmental Health

Eval Program: UST Eval Source: CERS

Eval General Type: Other/Unknown Eval Date: 12-08-2016

Violations Found: No

Eval Type: Other, not routine, done by local agency

Eval Notes: assisted samantha shintaku with cers submission. From: Dong, Alvin

Sent: Thursday, December 8, 2016 8:16 AM To:

'samantha.shintaku@gsa.gov' <samantha.shintaku@gsa.gov> Subject: Emailing: chetHolifieeldUST9.30 Hello Samantha, Here is the form. Thanks, Alvin Dong Hazardous Waste Specialist Environmental Health

Division 714 640-9358 voice 714 754 1768 fax

Eval Division: Orange County Environmental Health

Eval Program: UST Eval Source: CERS

Eval General Type: Other/Unknown Eval Date: 12-12-2016

Violations Found: No

Eval Type: Other, not routine, done by local agency

Eval Notes: Not reported

Eval Division: Orange County Environmental Health

Eval Program: UST Eval Source: CERS

Eval General Type: Other/Unknown Eval Date: 04-13-2015

Violations Found: No

Eval Type: Other, not routine, done by local agency

Eval Notes: Changed status to not receive a permit because of unpaid balance from

last invoice.

Eval Division: Orange County Environmental Health

Eval Program: UST Eval Source: CERS

Eval General Type: Other/Unknown Eval Date: 04-29-2015

Violations Found: No

Direction Distance

Elevation Site Database(s) EPA ID Number

CHET HOLIFIELD FEDERAL BUILDING (Continued)

S103971161

EDR ID Number

Eval Type: Other, not routine, done by local agency

Eval Notes: Reviewed and declined facility activity disclosure in CERS. "Yes"

instead of "no" needs to be indicated for the top box on the business activity page (hazardous material). An on site inspection on 5-2-14 confirmed that are hazardous materials stored that meet disclosure threshold. These materials will need to be disclosed. Spoke with

Samantha regarding requirements.

Eval Division: Orange County Environmental Health

Eval Program: HMRRP Eval Source: CERS

Eval General Type: Compliance Evaluation Inspection

Eval Date: 04-29-2016

Violations Found: No

Eval Type: Routine done by local agency

Eval Notes: Inspected perimeter of facility including the dumpster area.

Permission to inspect and take necessary photos granted by Art Zandi. Hazardous waste properly identified. Documentation for hazardous waste pickup and universal waste handling reviewed on site. No hazardous waste pickup since 1-6-14. Facility does not appear to have generated any additional hazardous waste since the 6-22-15 on site inspection [20 gallons of waste oil, 5 gallons of sump test water and 2 pounds of debris w/diesel currently stored on site]. Hazardous waste emergency response sticker completed and posted on site. No violations noted at

this time.

Eval Division: Orange County Environmental Health

Eval Program: HW
Eval Source: CERS

Eval General Type: Other/Unknown
Eval Date: 05-08-2017
Violations Found: No

Eval Type: Other, not routine, done by local agency

Eval Notes: Change permit status to Issue Permit (01) per conversation with Bri

Dewey on 5/5/17

Eval Division: Orange County Environmental Health

Eval Program: UST Eval Source: CERS

Eval General Type: Other/Unknown
Eval Date: 05-19-2014
Violations Found: No

Eval Type: Other, not routine, done by local agency

Eval Notes: Received reports for the following: > Monitoring system certification

performed on 4-28-14. All monitoring equipment operational per manufacturer's specifications. > Primary tank and and product line integrity testing performed on 4-28-14. Both components passed. > Secondary containment testing performed on 5-7-14. All tested

components passed.

Eval Division: Orange County Environmental Health

Eval Program: UST Eval Source: CERS

Eval General Type: Other/Unknown Eval Date: 06-02-2016

Violations Found: No

Eval Type: Other, not routine, done by local agency

Direction Distance

EDR ID Number Elevation Site **EPA ID Number** Database(s)

CHET HOLIFIELD FEDERAL BUILDING (Continued)

S103971161

Eval Notes: Received report for a UST system monitoring certification performed on

4-29-16. All monitoring equipment operational per manufacturer's

specifications.

Eval Division: Orange County Environmental Health

Eval Program: UST Eval Source: CERS

Eval General Type: Compliance Evaluation Inspection

06-22-2015 Eval Date: Violations Found: Yes

Eval Type: Routine done by local agency

Eval Notes: On site for a routine inspection. Tier I qualified facility SPCC plan

> kept on site and available for review (signed and dated 5-5-12). Facility has a 3000 gallon diesel AST within secondary containment. Tank inspections performed weekly. Inspection log reviewed. A section

for rain water management is included on the log.

Orange County Environmental Health **Eval Division:**

Eval Program: APSA Eval Source: **CERS**

Eval General Type: Other/Unknown Eval Date: 07-20-2015

Violations Found:

Eval Type: Other, not routine, done by local agency

Eval Notes: Received results for a UST monitoring certification performed on

6-22-15. All monitoring equipment operational per manufacturer's

specifications.

Eval Division: Orange County Environmental Health

Eval Program: UST Eval Source: **CERS**

Eval General Type: Other/Unknown Eval Date: 10-01-2015 Violations Found: No

Eval Type: Other, not routine, done by local agency

Reviewed and declined submittal in CERS. The UST Tank **Eval Notes:**

Information/Monitoring Plan needs to be modified. There are a few blank or incorrect fields filled out on the tank information page. Specifically, No overfill protection or protection corrosion is listed. Construction information for the piping secondary, piping containment sump and riser is blank. UDC construction type is listed as single wall. There is no UDC. leave this blank. The monitoring procedure must be completed in the user defined fields (cannot accept

a copy of a "hand filled out" monitoring form). Re submit after

modifications have been performed.

Eval Division: Orange County Environmental Health

Eval Program: UST Eval Source: **CERS**

Other/Unknown Eval General Type: Eval Date: 10-31-2016

Violations Found:

Eval Type: Other, not routine, done by local agency

Eval Notes: HMBEP submittal in CERS review and accepted This submittal is

"accepted" in accordance with Unified Program Guidance Letter 14-07. The submittal has not been reviewed for completeness by the UPA as there is no requirement in law to review and to validate this data.

Distance

Elevation Site Database(s) EPA ID Number

CHET HOLIFIELD FEDERAL BUILDING (Continued)

S103971161

EDR ID Number

Neither the UPA nor the Cal EPA attests to the completeness or validity of the information. The chemical inventory submission does not relieve the facility from emergency planning efforts with police, fire, hospitals, emergency service providers and local emergency

responders or agencies.

Eval Division: Orange County Environmental Health

Eval Program: HMRRP Eval Source: CERS

Coordinates:

Site ID: 104733

Facility Name: Chet Holifield Federal Building

Env Int Type Code: HWG
Program ID: 10482076
Coord Name: Not reported

Ref Point Type Desc: Center of a facility or station.

Latitude: 33.562440 Longitude: -117.711930

Affiliation:

Affiliation Type Desc: CUPA District

Entity Name: Orange County Env Health

Entity Title: Not reported

Affiliation Address: 1241 East Dyer RoadSuite 120

Affiliation City: Santa Ana Affiliation State: CA

Affiliation Country: Not reported
Affiliation Zip: 92705-5611
Affiliation Phone: (714) 433-6000

Affiliation Type Desc: Environmental Contact

Entity Name: Lisa Sharp
Entity Title: Not reported

Affiliation Address: 50 United Nations Plaza

Affiliation City: San Francisco

Affiliation State: CA

Affiliation Country: Not reported
Affiliation Zip: 94102
Affiliation Phone: Not reported

Affiliation Type Desc: Facility Mailing Address
Entity Name: Mailing Address

Entity Title: Not reported
Affiliation Address: 24000 Avila Road
Affiliation City: Laguna Niguel

Affiliation State: CA

Affiliation Country: Not reported
Affiliation Zip: 92677
Affiliation Phone: Not reported

Affiliation Type Desc: Legal Owner

Entity Name: US GENERAL SERVICES ADMINISTRATION

Entity Title: Not reported

Affiliation Address: 24000 Avila Road Room 4100

Affiliation City: Laguna Niguel

Affiliation State: CA

MAP FINDINGS Map ID

Direction Distance

EDR ID Number Elevation Site Database(s) **EPA ID Number**

CHET HOLIFIELD FEDERAL BUILDING (Continued)

S103971161

Affiliation Country: **United States** Affiliation Zip: 92677 Affiliation Phone: (949) 468-8613

Affiliation Type Desc: Property Owner

Entity Name: **US General Services Administration**

Entity Title: Not reported

Affiliation Address: 24000 Avila Road Room 4100

Affiliation City: Laguna Niguel

Affiliation State: CA

United States Affiliation Country: Affiliation Zip: 92677 (949) 468-8613 Affiliation Phone:

Affiliation Type Desc: **UST Tank Owner**

US GENERAL SERVICES ADMINISTRATION **Entity Name:**

Entity Title: Not reported

Affiliation Address: 24000 Avila Road Room 4100

Affiliation City: Laguna Niguel

Affiliation State: CA

Affiliation Country: **United States**

Affiliation Zip: 92677

Affiliation Phone: (949) 468-8613

Affiliation Type Desc: **UST Property Owner Name**

US General Services Administration Entity Name:

Entity Title: Not reported

Affiliation Address: 24000 Avila Road Room 4100

Affiliation City: Laguna Niguel

Affiliation State: CA

Affiliation Country: **United States** Affiliation Zip: 92677

Affiliation Phone: (949) 468-8613

Affiliation Type Desc: **UST Tank Operator** Entity Name: **ABM Facility Services**

Entity Title: Not reported

Affiliation Address: 24000 Avila Road Room 4100

Affiliation City: Laguna Niguel

Affiliation State: CA

Affiliation Country: **United States** Affiliation Zip: 92677

Affiliation Phone: (949) 643-1027

Document Preparer Affiliation Type Desc:

Entity Name: Lisa Sharp Entity Title: Not reported Affiliation Address: Not reported Affiliation City: Not reported Affiliation State: Not reported Affiliation Country: Not reported Affiliation Zip: Not reported Affiliation Phone: Not reported

Affiliation Type Desc: Identification Signer Entity Name: Samantha Shintaku Entity Title: **Building Manager**

Direction Distance Elevation

stance EDR ID Number evation Site Database(s) EPA ID Number

CHET HOLIFIELD FEDERAL BUILDING (Continued)

S103971161

Affiliation Address: Not reported
Affiliation City: Not reported
Affiliation State: Not reported
Affiliation Country: Not reported
Affiliation Zip: Not reported
Affiliation Phone: Not reported

Affiliation Type Desc: Operator

Entity Name: ABM Facility Services

Entity Title: Not reported
Affiliation Address: Not reported
Affiliation City: Not reported
Affiliation State: Not reported
Affiliation Country: Not reported
Affiliation Zip: Not reported
Affiliation Phone: (949) 643-1027

Affiliation Type Desc: Parent Corporation

Entity Name: US General Services Administration Region 9

Entity Title: Not reported
Affiliation Address: Not reported
Affiliation City: Not reported
Affiliation State: Not reported
Affiliation Country: Not reported
Affiliation Zip: Not reported
Affiliation Phone: Not reported

Affiliation Type Desc: **UST Permit Applicant Entity Name:** Samantha Shintaku Entity Title: Bldg Manager Affiliation Address: Not reported Affiliation City: Not reported Affiliation State: Not reported Not reported Affiliation Country: Not reported Affiliation Zip: Affiliation Phone: (949) 360-2033

Name: CHET HOLIFIELD FEDERAL BUILDING

Address: 24000 AVILA RD

City,State,Zip: LAGUNA NIGUEL, CA 92677

 Site ID:
 104733

 CERS ID:
 10482076

CERS Description: Aboveground Petroleum Storage

Violations:

Site ID: 104733

Site Name: Chet Holifield Federal Building

Violation Date: 04-29-2017

Citation: 23 CCR 16 2715(i) - California Code of Regulations, Title 23, Chapter

16, Section(s) 2715(i)

Violation Description: Failure to have a properly qualified service technician test leak

detection equipment as required every 12 months (vapor, pressure, hydrostatic (VPH) system, sensors, line-leak detectors (LLD),

automatic tank gauge (ATG), etc.).

Violation Notes: Returned to compliance on 05/11/2017. The monitor certification was

due on or before 4/29/2016. Remember to schedule all future monitor certs within the allowable legal times. The violation was abated at

Distance Elevation

Site **EPA ID Number** Database(s)

CHET HOLIFIELD FEDERAL BUILDING (Continued)

S103971161

EDR ID Number

the time of inspection.

Orange County Environmental Health Violation Division:

Violation Program: UST Violation Source: **CERS**

Site ID: 104733

Chet Holifield Federal Building Site Name:

Violation Date: 06-22-2015

Citation: HSC 6.95 25508(d) - California Health and Safety Code, Chapter 6.95,

Section(s) 25508(d)

Violation Description: Failure to complete and/or electronically submit a business plan when

storing/handling a hazardous material at or above reportable

quantities.

Violation Notes: Returned to compliance on 07/22/2015. Violation Division: Orange County Environmental Health

HMRRP Violation Program: Violation Source: **CERS**

Site ID: 104733

Site Name: Chet Holifield Federal Building

Violation Date: 04-29-2016

Citation: HSC 6.7 25284 - California Health and Safety Code, Chapter 6.7,

Section(s) 25284

Violation Description: Failure to obtain and maintain a valid operation permit from the CUPA.

Violation Notes: Returned to compliance on 12/13/2016. Facility is currently operating the underground storage tank (UST) without a permit. The UST submittal

(via CERS) has been declined the last four times. Refer to the

inspector comments (on the submittal that was not accepted on 10-1-15) and modify the forms accordingly. Re submit after modifications have

been performed.

Violation Division: Orange County Environmental Health

Violation Program: UST Violation Source: **CERS**

Site ID: 104733

Chet Holifield Federal Building Site Name:

Violation Date: 06-22-2015

Citation: HSC 6.7 25286(a) - California Health and Safety Code, Chapter 6.7,

Section(s) 25286(a)

Violation Description: Failure to submit an complete and accurate application for a permit to

> operate an underground storage tank, or for renewal of the permit. Returned to compliance on 12/13/2016. CUPA UST forms need to be

Violation Notes: submitted electronically. Spoke with the contact listed on the

business owner/operator identification form (Samantha). Explained what

forms need to be submitted.

Violation Division: Orange County Environmental Health Violation Program: UST

Violation Source: **CERS** 104733 Site ID:

Site Name: Chet Holifield Federal Building

Violation Date:

HSC 6.67 25270.4.5(a) - California Health and Safety Code, Chapter Citation:

6.67, Section(s) 25270.4.5(a)

Violation Description: Failure to schedule and conduct spill prevention briefings at least

once a vear.

Violation Notes: Documentation for discharge prevention training not available for

Distance

Elevation Site Database(s) EPA ID Number

CHET HOLIFIELD FEDERAL BUILDING (Continued)

S103971161

EDR ID Number

review. Training needs to be provided to "oil handling personnel" as per the plan (or at least annually). Schedule and provide this training. Document/log this training and keep records available for

review

Violation Division: Orange County Environmental Health

Violation Program: APSA Violation Source: CERS

Site ID: 104733

Site Name: Chet Holifield Federal Building

Violation Date: 05-07-2017

Citation: 23 CCR 16 2637 - California Code of Regulations, Title 23, Chapter 16,

Section(s) 2637

Violation Description: Failure to conduct secondary containment testing, or one or more of

the following requirements: Perform the test within six months of installation and every 36 months thereafter. Use a procedure that demonstrates the system works as well as at installation. Use applicable manufacturer guidelines, industry codes, engineering standard, or professional engineer approval. Performed by a certified

service technician or a licensed tank tester.

Violation Notes: Returned to compliance on 05/11/2017. The SB989 testing was due by

5/7/2017, it was performed this date. The violation was abated at the time of inspection. Please remember to schedule testing on or prior to

the required dates.

Violation Division: Orange County Environmental Health

Violation Program: UST Violation Source: CERS

Site ID: 104733

Site Name: Chet Holifield Federal Building

Violation Date: 06-22-2015

Citation: HSC 6.67 Multiple - California Health and Safety Code, Chapter 6.67,

Section(s) Multiple

Violation Description: APSA Program - Administration/Documentation - General

Violation Notes: Returned to compliance on 07/22/2015. Documentation for discharge

prevention training not available for review. Training needs to be provided to "oil handling personnel" as per the plan (or at least annually). Schedule and provide this training. Document/log this

training and keep records available for review.

Violation Division: Orange County Environmental Health

Violation Program: APSA Violation Source: CERS

Site ID: 104733

Site Name: Chet Holifield Federal Building

Violation Date: 04-28-2014

Citation: 23 CCR 16 2637 - California Code of Regulations, Title 23, Chapter 16,

Section(s) 2637

Violation Description: Failure to comply with one or more of the following: conduct secondary

containment testing, within six months of installation and every 36 months thereafter, conducted in accordance with proper practices,

protocols, or test methods.

Violation Notes: Returned to compliance on 05/07/2014. SB-14 testing performed and

passed on 8-12-10. * Triennial testing was due again on 8-12-13. Provide current testing results/report to Health Care Agency. If testing has not been performed within the past 36 months, immediately schedule the testing and provide results/report to health Care Agency

Direction Distance

Elevation Site Database(s) EPA ID Number

CHET HOLIFIELD FEDERAL BUILDING (Continued)

S103971161

EDR ID Number

within 30 days.

Violation Division: Orange County Environmental Health

Violation Program: UST Violation Source: CERS

Evaluation:

Eval General Type: Compliance Evaluation Inspection

Eval Date: 04-10-2018

Violations Found: No

Eval Type: Routine done by local agency

Eval Notes: Monitoring system certification was conducted at this time. Tester

name Frank Newsom, Cal Haz performed the monitor cert. Ensure submittal of monitor cert test results within 30 days. Tester provided the following certifications: ICC Tech 5256798 exp 3/27/2019

Veeder-Root tech #b35635 exp 2/6/2020 Number of UST?s -1 Sensor types -301/208 The Veeder-Root monitoring panel showed all functions normal. Sensors and sumps in good order this date. emailed inspection to Art

Zandi, Jennifer Kim and Lisa Sharp this date

Eval Division: Orange County Environmental Health

Eval Program: UST Eval Source: CERS

Eval General Type: Other/Unknown Eval Date: 04-20-2016

Violations Found: No

Eval Type: Other, not routine, done by local agency

Eval Notes: Monitor cert notification

Eval Division: Orange County Environmental Health

Eval Program: UST Eval Source: CERS

Eval General Type: Other/Unknown Eval Date: 04-28-2014

Violations Found: No

Eval Type: Other, not routine, done by local agency

Eval Notes: Contacts not available

Eval Division: Orange County Environmental Health

Eval Program: HW
Eval Source: CERS

Eval General Type: Other/Unknown Eval Date: 04-29-2015

Violations Found: No

Eval Type: Other, not routine, done by local agency
Eval Notes: Accepted APST submittal in CERS.
Eval Division: Orange County Environmental Health

Eval Program: APSA Eval Source: CERS

Eval General Type: Compliance Evaluation Inspection

Eval Date: 04-29-2016 Violations Found: No

Eval Type: Routine done by local agency

Eval Notes: On site for a routine inspection. Tier I qualified facility SPCC plan

kept on site and available for review (signed and dated 5-5-12). Facility has a 3000 gallon diesel AST within secondary containment. Tank inspections performed weekly. Inspection log kept on site and

Direction Distance

Elevation Site Database(s) EPA ID Number

CHET HOLIFIELD FEDERAL BUILDING (Continued)

S103971161

EDR ID Number

available for review. A section for rain water management is included on the log. * Documentation for discharge prevention training still not available for review. Training needs to be provided to "oil handling personnel" as per the plan (or at least annually). Schedule and provide this training. Document/log this training and keep records

available for review. Violation 1309 status remains open.

Eval Division: Orange County Environmental Health

Eval Program: APSA Eval Source: CERS

Eval General Type: Compliance Evaluation Inspection

Eval Date: 04-29-2016 Violations Found: Yes

Eval Type: Routine done by local agency

Eval Notes: On site for a routine compliance inspection. Brian Halfwassen of Cal

Haz currently performing a UST system monitoring certification. Current ICC and Veeder-Root certifications provided. Facility consists of one 4000 gallon diesel tank leading to a day tank in the generator room. Both sumps were free of liquid. Sensors (208s) were located at the low areas of both sumps. Tank annular is liquid filled. Sensor is a "single" 301 which appears to be properly located. Facility is exempt from certification of financial responsibility. SB 989 testing valid through 5-7-17. Reviewed monthly designated operator inspection reports. One fuel alarm documented during the past 12 months. Documentation for corrective action available for review. Employee training by the designated operator provided to six employees on

11-13-15.

Eval Division: Orange County Environmental Health

Eval Program: UST Eval Source: CERS

Eval General Type: Other/Unknown Eval Date: 04-16-2014

Violations Found: No

Eval Type: Other, not routine, done by local agency
Eval Notes: Tank and Line testing notification
Eval Division: Orange County Environmental Health

Eval Program: UST Eval Source: CERS

Eval General Type: Other/Unknown Eval Date: 04-28-2014

Violations Found: No

Eval Type: Other, not routine, done by local agency

Eval Notes: Contacts not available

Eval Division: Orange County Environmental Health

Eval Program: APSA Eval Source: CERS

Eval General Type: Compliance Evaluation Inspection

Eval Date: 04-28-2014 Violations Found: Yes

Eval Type: Routine done by local agency

Eval Notes: On site for a routine compliance inspection. Brian Halfwassen of Cal

Haz currently performing a UST system monitoring certification. Current ICC and Veeder-Root certifications provided. Primary tank and

product line integrity testing also to be performed today. Tank

Distance EDR ID Number Elevation Site EDR ID Number Database(s) EPA ID Number

CHET HOLIFIELD FEDERAL BUILDING (Continued)

S103971161

testing license provided. Facility consists of one 4000 gallon diesel tank leading to a day tank in the generator room. Both sumps were free of liquid. Sensors (208s) were located at the low areas of both sumps. Tank annular is liquid filled. Sensor is a "single" 301 which appears to be properly located. CUPA forms submitted and available for review in the binder kept on site. Facility is exempt from certification of financial responsibility. Reviewed monthly designated operator inspection reports. No alarms documented during the past 12 months. Five employees provided UST training by the designated operator on

11-8-13.

Eval Division: Orange County Environmental Health

Eval Program: UST Eval Source: CERS

Eval General Type: Compliance Evaluation Inspection

Eval Date: 04-29-2016 Violations Found: No

Eval Type: Routine done by local agency

Eval Notes: On site for hazardous materials and business emergency plan

inspection. Observed the facility and inspected hazardous materials storage. The following hazardous materials were observed in amounts that exceed the required disclosure quantities: - One 4000 gallon UST (diesel) - One 3000 gallon AST (diesel) - One 55 gallon drum of waste oil - Various paint waste - Propane compressed gas cylinders Facility has submitted the business activity and owner operator forms in CERS.

This report serves as notice that this facility has still not

submitted the complete/required documents. - Business Emergency Plan -

Hazardous Materials Chemical Inventory - Site Map The facility is responsible for identifying all hazardous materials, to include hazardous wastes, which are above the disclosure thresholds. If there are additional chemicals that are maintained on site, please add to

the inventory. Violation I292 status remains open.

Eval Division: Orange County Environmental Health

Eval Program: HMRRP Eval Source: CERS

Eval General Type: Other/Unknown Eval Date: 04-30-2018
Violations Found: No

Eval Type: Other, not routine, done by local agency

Eval Notes: Received and reviewed monitoring certification from testing done

1/10/2018. All systems and spill bucket testing passed at that time.

Eval Division: Orange County Environmental Health

Eval Program: UST Eval Source: CERS

Eval General Type: Other/Unknown Eval Date: 05-01-2017

Violations Found: No

Eval Division:

Eval Type: Other, not routine, done by local agency

Eval Notes: Review of file in regards to possible failure to perform monitoring

certification as required every 12 months. Called ABM Facility Services Ard Zandie, and left message requesting information on if the monitoring certification has been done as required, and if it has not been done, is it scheduled in the near future as I am required to be

onsite for the inspection at that time.
Orange County Environmental Health

Direction Distance

Elevation Site Database(s) EPA ID Number

CHET HOLIFIELD FEDERAL BUILDING (Continued)

S103971161

EDR ID Number

Eval Program: UST Eval Source: CERS

Eval General Type: Other/Unknown
Eval Date: 05-02-2014

Violations Found: No

Eval Type: Other, not routine, done by local agency

Eval Notes: Chet Holifield Federal Bldg 24000 Avila Rd # 4100 Laguna Niguel, CA

92677 FA0023992 On site for initial hazardous materials and business emergency plan audit. Observed the facility and inspected hazardous materials storage. The following hazardous materials were observed in amounts that exceed the required disclosure quantities: - One 4000 gallon UST - One 3000 gallon AST - One 55 gallon drum of waste oil - Various paint waste - Propane compressed gas cylinders - Argon/CO2 compressed gas cylinders This report serves as notice that the facility must submit the following documents electronically within 30 days of this report: - Business Emergency Plan - Hazardous Materials

Chemical Inventory - Site Map The facility is responsible for identifying all hazardous materials, to include hazardous wastes, which are above the disclosure thresholds. If there is a change in the type or amount of chemicals that are maintained on site, please submit

[Truncated]

Eval Division: Orange County Environmental Health

Eval Program: HMRRP Eval Source: CERS

Eval General Type: Other/Unknown Eval Date: 05-04-2017

Violations Found: No

Eval Type: Other, not routine, done by local agency

Eval Notes: Change permit status to Do Not Issue (03) per email from B. Dewey on

5/1/17.

Eval Division: Orange County Environmental Health

Eval Program: UST Eval Source: CERS

Eval General Type: Other/Unknown Eval Date: 05-10-2016

Violations Found: No

Eval Type: Other, not routine, done by local agency
Eval Notes: conference call w Art & Samantha
Eval Division: Orange County Environmental Health

Eval Program: UST Eval Source: CERS

Eval General Type: Other/Unknown Eval Date: 06-10-2015

Violations Found:

Eval Type: Other, not routine, done by local agency
Eval Notes: CERS review and call to facility contact.
Eval Division: Orange County Environmental Health

Eval Program: HMRRP Eval Source: CERS

Eval General Type: Other/Unknown Eval Date: 06-10-2015

Violations Found: No

Direction Distance

EDR ID Number Elevation Site **EPA ID Number** Database(s)

CHET HOLIFIELD FEDERAL BUILDING (Continued)

S103971161

Eval Type: Other, not routine, done by local agency

Reviewed and declined submittal in CERS. Please address the following: **Eval Notes:**

Applicant certification is blank on the application page. Several items are missing on the tank page including information regarding overfill, piping and sump secondary construction and vent/vapor/riser information. Most of the required information on the monitoring plan is missing. Leak response plan, plot plan and designated operator forms were not submitted. * Resubmit after the above items have been

Eval Division: Orange County Environmental Health

UST **Eval Program:** Eval Source: **CERS**

Eval General Type: Compliance Evaluation Inspection

Eval Date: 06-22-2015 Violations Found: No

Eval Type: Routine done by local agency

Eval Notes: Inspected perimeter of facility including the dumpster area.

> Permission to inspect and take necessary photos granted by Art Zandi. Hazardous waste properly identified. Documentation for hazardous waste pickup and universal waste handling reviewed on site. No hazardous waste pickup since 1-6-14. Approximately 20 gallons of waste oil, 5 gallons of sump test water and 2 pounds of debris w/diesel currently stored on site. Hazardous waste emergency response sticker completed

and posted on site. No violations noted at this time.

Eval Division: Orange County Environmental Health

Eval Program: HW Eval Source: **CERS**

Eval General Type: Other/Unknown 09-07-2016 Eval Date:

Violations Found: No

Other, not routine, done by local agency Eval Type:

Eval Notes: On site with Art Zandi and Samantha Shintaku to assess current

compliance status and help complete forms in the CERS portal.

Eval Division: Orange County Environmental Health

UST **Eval Program:** Eval Source: **CERS**

Eval General Type: Other/Unknown Eval Date: 10-08-2015

Violations Found:

Eval Type: Other, not routine, done by local agency

Eval Notes: NOV issued for operating without a permit, due to non-compliance. NOV

mailed October 1, 2015.

Eval Division: Orange County Environmental Health

Eval Program: UST Eval Source: **CERS**

Other/Unknown Eval General Type: Eval Date: 10-27-2014

Violations Found:

Eval Type: Other, not routine, done by local agency

Eval Notes: Sent the following email to Art Zandi: Hi Art, I never received the

employee training records regarding the aboveground storage tank inspection performed on 4-28-14. I also did not receive the testing results for the SB 989 testing (I believe this got scheduled sometime

Direction Distance

Elevation Site Database(s) EPA ID Number

CHET HOLIFIELD FEDERAL BUILDING (Continued)

S103971161

EDR ID Number

after my visit). Please provide both of these to Health Care Agency

Immediately . Lance

Eval Division: Orange County Environmental Health

Eval Program: APSA Eval Source: CERS

Eval General Type: Other/Unknown Eval Date: 12-13-2016

Violations Found: No

Eval Type: Other, not routine, done by local agency

Eval Notes: Reviewed CERS submittal resubmitted 12/8/2016. Accepted UST

information for Facility and UST this date. The facility is ready for permit, has no further violations this date. Submitted permit request

to permitting staff this date.

Eval Division: Orange County Environmental Health

Eval Program: UST Eval Source: CERS

Eval General Type: Other/Unknown Eval Date: 04-30-2014

Violations Found: No

Eval Type: Other, not routine, done by local agency

Eval Notes: SB989 Notification

Eval Division: Orange County Environmental Health

Eval Program: UST Eval Source: CERS

Eval General Type: Compliance Evaluation Inspection

Eval Date: 05-02-2014 Violations Found: Yes

Eval Type: Routine done by local agency

Eval Notes: On site for a routine inspection. Tier I qualified facility SPCC plan

kept on site and available for review (signed and dated 5-5-12). Facility has a 3000 gallon diesel AST within secondary containment. Tank inspections performed weekly. Inspection log reviewed. A section

for rain water management is included on the log.

Eval Division: Orange County Environmental Health

Eval Program: APSA Eval Source: CERS

Eval General Type: Other/Unknown Eval Date: 05-02-2017

Violations Found: No

Eval Type: Other, not routine, done by local agency
Eval Notes: Monitor cert notification for 5-11
Eval Division: Orange County Environmental Health

Eval Program: UST Eval Source: CERS

Eval General Type: Other/Unknown Eval Date: 05-10-2016

Violations Found: No

Eval Type: Other, not routine, done by local agency
Eval Notes: conference call w Art & Samantha
Eval Division: Orange County Environmental Health

Eval Program: HMRRP Eval Source: CERS

Direction
Distance

Elevation Site Database(s) EPA ID Number

CHET HOLIFIELD FEDERAL BUILDING (Continued)

S103971161

EDR ID Number

Eval General Type: Compliance Evaluation Inspection

Eval Date: 05-11-2017

Violations Found: Yes

Eval Type: Routine done by local agency

Eval Notes:

Routine inspection conducted this date in regards to underground storage tank, consent to enter, inspect and take photographs was given by ?Ardeshir Zandi Monitoring system certification was conducted at

this time. Brian Halfwassen, Cal Haz performed the monitor cert. Ensure submittal of monitor cert test results within 30 days. Tester provided the following certifications: ICC Tech exp 7/16/17,

Veeder-Root tech exp 6/4/17 Number of UST?s -1 Sensor types -209 and 301 The Veeder-Root monitoring panel showed all functions normal. Sensors and sumps in good order this date. The following documents were available for review: CUPA Business Activities form, CUPA Business Owner / Operator Identification form CUPA UST Facility

Information form, CUPA UST Tank Information forms, CUPA UST monitoring

plan, CUPA UST response plan, Monitoring site map are available on-site. SB989 test results dated 5/7/2014 Monitor Cert test results

dated 4/29/16 DO [Truncated]

Eval Division: Orange County Environmental Health

Eval Program: UST Eval Source: CERS

Eval General Type: Other/Unknown Eval Date: 06-16-2015

Violations Found: No

Eval Type: Other, not routine, done by local agency

Eval Notes: Monitor cert notification

Eval Division: Orange County Environmental Health

Eval Program: UST Eval Source: CERS

Eval General Type: Compliance Evaluation Inspection

Eval Date: 06-22-2015 Violations Found: Yes

Eval Type: Routine done by local agency

Eval Notes: On site for a routine compliance inspection. Brian Halfwassen of Cal

Haz currently performing a UST system monitoring certification. Current ICC and Veeder-Root certifications provided. Facility consists of one 4000 gallon diesel tank leading to a day tank in the generator room. Both sumps were free of liquid. Sensors (208s) were located at the low areas of both sumps. Tank annular is liquid filled. Sensor is a "single" 301 which appears to be properly located. Facility is exempt from certification of financial responsibility. SB 989 testing valid through 5-7-17. > Declined CERS submittal on 6-10-15. Need to resubmit completely filled out UST facility page, tank and monitoring pages, leak response plan, plot plan and designated operator forms. * A permit to operate will not be renewed on 7-1-15 unless these are submitted and complete. Reviewed monthly designated operator inspection reports. One fuel alarm documented during the past 12

months (4-12-15). [Truncated]

Eval Division: Orange County Environmental Health

Eval Program: UST Eval Source: CERS

Eval General Type: Other/Unknown Eval Date: 07-09-2015

Direction Distance

EDR ID Number Elevation Site **EPA ID Number** Database(s)

CHET HOLIFIELD FEDERAL BUILDING (Continued)

S103971161

Violations Found: No

Eval Type: Other, not routine, done by local agency

Reviewed and declined submittal in CERS. The UST tank and monitoring **Eval Notes:**

page were basically blank. Fill out the information that is requested on the forms. Also the actual UST response plan and designated operator forms need to be filled out. We cannot accept copies of old/previous forms. Please complete these forms and re submit.

Eval Division: Orange County Environmental Health

Eval Program: UST Eval Source: **CERS**

Other/Unknown Eval General Type: Eval Date: 09-07-2016

Violations Found: Nο

Eval Type: Other, not routine, done by local agency

Eval Notes: On site with Art Zandi and Samantha Shintaku to assess current

compliance status and help complete forms in the CERS portal.

Eval Division: Orange County Environmental Health

Eval Program: **APSA CERS** Eval Source:

Eval General Type: Other/Unknown Eval Date: 09-07-2016

Violations Found: No

Eval Type: Other, not routine, done by local agency

Eval Notes: On site with Art Zandi and Samantha Shintaku to assess current

compliance status and help complete forms in the CERS portal.

Eval Division: Orange County Environmental Health

Eval Program: HW Eval Source: **CERS**

Eval General Type: Other/Unknown 10-29-2014 Eval Date:

Violations Found: No

Eval Type: Other, not routine, done by local agency

Eval Notes: Received SB 989 testing results. All five tested components passed on

5-7-14 (liquid filled annular). Deleted violation TF02. No violations

noted at this time.

Eval Division: Orange County Environmental Health

Eval Program: UST Eval Source: **CERS**

Eval General Type: Other/Unknown Eval Date: 10-31-2016

Violations Found: No

Eval Type: Other, not routine, done by local agency

Eval Notes: Declined in CERS this date. The submittal was declined, make the

following changes and resubmit within 30 days, please note, you are operating without a permit at this time. When you have submitted, email me and I will go in and review the info. Go to the Monitoring Plan, Under UST tank info/monitoring plan section change the

following; 1. Under tank monitoring, -make secondary containment "wet" not dry -make monitoring panel Veeder Root TLS300c -make leak sensor manufacturer= veeder root -make the leak sensor model=301 2. Under Pipe monitoring -make the pipe secondary "dry" -make monitoring panel Veeder Root TLS300c -make leak sensor manufacturer= veeder root -make the leak sensor model=208 3. Under Failure/disconnect triggers pump

Direction Distance

Elevation Site **EPA ID Number** Database(s)

CHET HOLIFIELD FEDERAL BUILDING (Continued)

S103971161

EDR ID Number

shutdown make this "no" 4. in the section for UST Site Plan, take all of the documents you uploaded off. This is the area to add an exact map of the UST system, include the tank, lines, monitor, emergency

shutoffs, sensors (I would use [Truncated] Orange County Environmental Health

Eval Program: UST Eval Source: **CERS**

Eval Division:

Eval General Type: Other/Unknown Eval Date: 01-04-2016

Violations Found: Nο

Eval Type: Other, not routine, done by local agency

File and CERS review. No CERS submittal since the NOV sent out on **Eval Notes:**

Eval Division: Orange County Environmental Health

Eval Program: UST Eval Source: **CERS**

Eval General Type: Other/Unknown Eval Date: 04-29-2015 Violations Found: No

Eval Type:

Other, not routine, done by local agency **Eval Notes:** Reviewed and declined UST submittal in CERS. UST facility page is

> missing the applicant certification. Tank page and monitoring page are missing required information. Many boxes were left blank. Still need to submit leak response plan, plot plan and designated operator information pages. * Resubmit after modifications and additions have

been performed.

Eval Division: Orange County Environmental Health

Eval Program: UST **CERS** Eval Source:

Eval General Type: Compliance Evaluation Inspection

Eval Date: 05-02-2014 Violations Found: No

Eval Type: Routine done by local agency

Inspected perimeter of facility including the dumpster area. **Eval Notes:**

> permission to inspect and take necessary photos granted by Art Zandi. Hazardous waste and universal waste properly identified. Documentation for hazardous waste pickup and universal waste handling reviewed on site. Hazardous waste emergency response sticker completed and posted

on site. No violations noted at this time. Orange County Environmental Health

Eval Program: HW

Eval Division:

Eval Source: **CERS**

Eval General Type: Other/Unknown Eval Date: 05-30-2017 Violations Found: No

Eval Type: Other, not routine, done by local agency

Eval Notes: Received and reviewed monitoring certification results from testing on

5/11/2017. All components passed at that time. Received and reviewed SB989 testing from testing done on 5/11/17. Sumps and lines passed at

that time.

Eval Division: Orange County Environmental Health

Eval Program: UST Eval Source: **CERS**

Direction Distance

EDR ID Number Elevation Site **EPA ID Number** Database(s)

CHET HOLIFIELD FEDERAL BUILDING (Continued)

S103971161

Eval General Type: Other/Unknown 06-10-2015 Eval Date:

Violations Found: Nο

Eval Type: Other, not routine, done by local agency **Eval Notes:** Reviewed and accepted submittal in CERS. **Eval Division:** Orange County Environmental Health

Eval Program: **APSA** Eval Source: **CERS**

Eval General Type: Compliance Evaluation Inspection

06-22-2015 Eval Date: Violations Found: Yes

Eval Type: Routine done by local agency

Eval Notes: On site for hazardous materials and business emergency plan follow up

visit. Observed the facility and inspected hazardous materials

storage. The following hazardous materials were observed in amounts that exceed the required disclosure quantities: - One 4000 gallon UST (diesel) - One 3000 gallon AST (diesel) - One 55 gallon drum of waste oil - Various paint waste - Propane compressed gas cylinders Facility has submitted the business activity and owner operator forms in CERS.

This report serves as notice that this facility has still not

submitted the complete/required documents. - Business Emergency Plan -

Hazardous Materials Chemical Inventory - Site Map The facility is responsible for identifying all hazardous materials, to include hazardous wastes, which are above the disclosure thresholds. If there are additional chemicals that are maintained on site, please add to

the inventory.

Eval Division: Orange County Environmental Health

Eval Program: HMRRP Eval Source: **CERS**

Eval General Type: Other/Unknown Eval Date: 06-29-2015

Violations Found:

Eval Type: Other, not routine, done by local agency

Eval Notes: Change UST status to NOT get a permit, per Malis.

Eval Division: Orange County Environmental Health

Eval Program: UST Eval Source: **CERS**

Eval General Type: Other/Unknown Eval Date: 09-07-2016

Violations Found: No

Eval Type: Other, not routine, done by local agency

Eval Notes: On site with Art Zandi and Samantha Shintaku to assess current

compliance status and help complete forms in the CERS portal.

Eval Division: Orange County Environmental Health

Eval Program: **HMRRP** Eval Source: **CERS**

Eval General Type: Other/Unknown Eval Date: 10-27-2014

Violations Found: No

Eval Type: Other, not routine, done by local agency

Eval Notes: Sent the following email to Art Zandi: Hi Art, I never received the

employee training records regarding the aboveground storage tank inspection performed on 4-28-14. I also did not receive the testing

Distance

Elevation Site Database(s) EPA ID Number

CHET HOLIFIELD FEDERAL BUILDING (Continued)

S103971161

EDR ID Number

results for the SB 989 testing (I believe this got scheduled sometime after my visit). Please provide both of these to Health Care Agency

Immediately . Lance

Eval Division: Orange County Environmental Health

Eval Program: UST Eval Source: CERS

Eval General Type: Other/Unknown Eval Date: 12-08-2016

Violations Found: No

Eval Type: Other, not routine, done by local agency

Eval Notes: assisted samantha shintaku with cers submission. From: Dong, Alvin

Sent: Thursday, December 8, 2016 8:16 AM To:

'samantha.shintaku@gsa.gov' <samantha.shintaku@gsa.gov> Subject: Emailing: chetHolifieeldUST9.30 Hello Samantha, Here is the form. Thanks, Alvin Dong Hazardous Waste Specialist Environmental Health

Division 714 640-9358 voice 714 754 1768 fax

Eval Division: Orange County Environmental Health

Eval Program: UST Eval Source: CERS

Eval General Type: Other/Unknown Eval Date: 12-12-2016

Violations Found: No

Eval Type: Other, not routine, done by local agency

Eval Notes: Not reported

Eval Division: Orange County Environmental Health

Eval Program: UST Eval Source: CERS

Eval General Type: Other/Unknown Eval Date: 04-13-2015

Violations Found: No

Eval Type: Other, not routine, done by local agency

Eval Notes: Changed status to not receive a permit because of unpaid balance from

last invoice.

Eval Division: Orange County Environmental Health

Eval Program: UST Eval Source: CERS

Eval General Type: Other/Unknown
Eval Date: 04-29-2015
Violations Found: No

Eval Type: Other, not routine, done by local agency

Eval Notes: Reviewed and declined facility activity disclosure in CERS. "Yes"

instead of "no" needs to be indicated for the top box on the business activity page (hazardous material). An on site inspection on 5-2-14 confirmed that are hazardous materials stored that meet disclosure threshold. These materials will need to be disclosed. Spoke with

Samantha regarding requirements.

Orange County Environmental Health

Eval Division: Orange County Environment HMRRP

Eval Source: HMRRP

CERS

Eval General Type: Compliance Evaluation Inspection

Eval Date: 04-29-2016

Violations Found: No

Direction Distance

Elevation Site Database(s) EPA ID Number

CHET HOLIFIELD FEDERAL BUILDING (Continued)

S103971161

EDR ID Number

Eval Type: Routine done by local agency

Eval Notes: Inspected perimeter of facility including the dumpster area.

Permission to inspect and take necessary photos granted by Art Zandi. Hazardous waste properly identified. Documentation for hazardous waste pickup and universal waste handling reviewed on site. No hazardous waste pickup since 1-6-14. Facility does not appear to have generated any additional hazardous waste since the 6-22-15 on site inspection [20 gallons of waste oil, 5 gallons of sump test water and 2 pounds of debris w/diesel currently stored on site]. Hazardous waste emergency response sticker completed and posted on site. No violations noted at

this time.

Eval Division: Orange County Environmental Health

Eval Program: HW
Eval Source: CERS

Eval General Type: Other/Unknown Eval Date: 05-08-2017

Violations Found: No

Eval Type: Other, not routine, done by local agency

Eval Notes: Change permit status to Issue Permit (01) per conversation with Bri

Dewey on 5/5/17

Eval Division: Orange County Environmental Health

Eval Program: UST Eval Source: CERS

Eval General Type: Other/Unknown Eval Date: 05-19-2014

Violations Found: No

Eval Type: Other, not routine, done by local agency

Eval Notes: Received reports for the following: > Monitoring system certification

performed on 4-28-14. All monitoring equipment operational per manufacturer's specifications. > Primary tank and and product line integrity testing performed on 4-28-14. Both components passed. > Secondary containment testing performed on 5-7-14. All tested

components passed.

Eval Division: Orange County Environmental Health

Eval Program: UST Eval Source: CERS

Eval General Type: Other/Unknown Eval Date: 06-02-2016

Violations Found: No

Eval Type: Other, not routine, done by local agency

Eval Notes: Received report for a UST system monitoring certification performed on

4-29-16. All monitoring equipment operational per manufacturer's

specifications.

Eval Division: Orange County Environmental Health

Eval Program: UST Eval Source: CERS

Eval General Type: Compliance Evaluation Inspection

Eval Date: 06-22-2015 Violations Found: Yes

Eval Type: Routine done by local agency

Eval Notes: On site for a routine inspection. Tier I qualified facility SPCC plan

kept on site and available for review (signed and dated 5-5-12).

Facility has a 3000 gallon diesel AST within secondary containment.

Distance

Elevation Site Database(s) EPA ID Number

CHET HOLIFIELD FEDERAL BUILDING (Continued)

S103971161

EDR ID Number

Tank inspections performed weekly. Inspection log reviewed. A section

for rain water management is included on the log.

Eval Division: Orange County Environmental Health

Eval Program: APSA Eval Source: CERS

Eval General Type: Other/Unknown Eval Date: 07-20-2015

Violations Found: No

Eval Type: Other, not routine, done by local agency

Eval Notes: Received results for a UST monitoring certification performed on

6-22-15. All monitoring equipment operational per manufacturer's

specifications.

Eval Division: Orange County Environmental Health

Eval Program: UST Eval Source: CERS

Eval General Type: Other/Unknown Eval Date: 01-01-2015

Violations Found: No

Eval Type: Other, not routine, done by local agency

Eval Notes: Reviewed and declined submittal in CERS. The UST Tank

Information/Monitoring Plan needs to be modified. There are a few blank or incorrect fields filled out on the tank information page. Specifically, No overfill protection or protection corrosion is listed. Construction information for the piping secondary, piping containment sump and riser is blank. UDC construction type is listed as single wall. There is no UDC. leave this blank. The monitoring procedure must be completed in the user defined fields (cannot accept

a copy of a "hand filled out" monitoring form). Re submit after

modifications have been performed.

Orange County Environmental Health

Eval Division: Orange County Environmental

Eval Program: UST Eval Source: CERS

Eval General Type: Other/Unknown
Eval Date: 10-31-2016
Violations Found: No

Eval Type: Other, not routine, done by local agency

Eval Notes: HMBEP submittal in CERS review and accepted This submittal is

"accepted" in accordance with Unified Program Guidance Letter 14-07. The submittal has not been reviewed for completeness by the UPA as there is no requirement in law to review and to validate this data. Neither the UPA nor the Cal EPA attests to the completeness or validity of the information. The chemical inventory submission does not relieve the facility from emergency planning efforts with police, fire, hospitals, emergency service providers and local emergency

responders or agencies.

Eval Division: Orange County Environmental Health

Eval Program: HMRRP Eval Source: CERS

Coordinates:

Site ID: 104733

Facility Name: Chet Holifield Federal Building

Env Int Type Code: HWG Program ID: 10482076

Distance

Elevation Site Database(s) EPA ID Number

CHET HOLIFIELD FEDERAL BUILDING (Continued)

S103971161

EDR ID Number

Coord Name: Not reported

Ref Point Type Desc: Center of a facility or station.

Latitude: 33.562440 Longitude: -117.711930

Affiliation:

Affiliation Type Desc: CUPA District

Entity Name: Orange County Env Health

Entity Title: Not reported

Affiliation Address: 1241 East Dyer RoadSuite 120

Affiliation City: Santa Ana
Affiliation State: CA

Affiliation Country: Not reported
Affiliation Zip: 92705-5611
Affiliation Phone: (714) 433-6000

Affiliation Type Desc: Environmental Contact

Entity Name: Lisa Sharp Entity Title: Not reported

Affiliation Address: 50 United Nations Plaza

Affiliation City: San Francisco

Affiliation State: CA

Affiliation Country: Not reported
Affiliation Zip: 94102
Affiliation Phone: Not reported

Affiliation Type Desc: Facility Mailing Address
Entity Name: Mailing Address
Entity Title: Not reported

Entity Title: Not reported
Affiliation Address: 24000 Avila Road
Affiliation City: Laguna Niguel

Affiliation State: CA

Affiliation Country: Not reported
Affiliation Zip: 92677
Affiliation Phone: Not reported

Affiliation Type Desc: Legal Owner

Entity Name: US GENERAL SERVICES ADMINISTRATION

Entity Title: Not reported

Affiliation Address: 24000 Avila Road Room 4100

Affiliation City: Laguna Niguel

Affiliation State: CA

Affiliation Country: United States
Affiliation Zip: 92677

Affiliation Phone: (949) 468-8613

Affiliation Type Desc: Property Owner

Entity Name: US General Services Administration

Entity Title: Not reported

Affiliation Address: 24000 Avila Road Room 4100

Affiliation City: Laguna Niguel

Affiliation State: CA

Affiliation Country: United States
Affiliation Zip: 92677

Affiliation Phone: (949) 468-8613

Affiliation Type Desc: UST Tank Owner

MAP FINDINGS Map ID

Direction Distance

Elevation Site Database(s) **EPA ID Number**

CHET HOLIFIELD FEDERAL BUILDING (Continued)

S103971161

EDR ID Number

US GENERAL SERVICES ADMINISTRATION **Entity Name:**

Entity Title: Not reported

Affiliation Address: 24000 Avila Road Room 4100

Affiliation City: Laguna Niguel

Affiliation State: CA

Affiliation Country: **United States** Affiliation Zip: 92677 Affiliation Phone: (949) 468-8613

Affiliation Type Desc: **UST Property Owner Name Entity Name: US General Services Administration**

Not reported

Entity Title:

Affiliation Address: 24000 Avila Road Room 4100

Affiliation City: Laguna Niguel

Affiliation State: CA

Affiliation Country: **United States** Affiliation Zip: 92677

(949) 468-8613 Affiliation Phone:

Affiliation Type Desc: **UST Tank Operator Entity Name: ABM Facility Services**

Entity Title: Not reported

Affiliation Address: 24000 Avila Road Room 4100

Affiliation City: Laguna Niguel

Affiliation State: CA

Affiliation Country: **United States** Affiliation Zip: 92677

Affiliation Phone: (949) 643-1027

Affiliation Type Desc: **Document Preparer**

Entity Name: Lisa Sharp Entity Title: Not reported Affiliation Address: Not reported Affiliation City: Not reported Not reported Affiliation State: Affiliation Country: Not reported Not reported Affiliation Zip: Affiliation Phone: Not reported

Affiliation Type Desc: Identification Signer Entity Name: Samantha Shintaku Entity Title: **Building Manager** Affiliation Address: Not reported Not reported Affiliation City: Affiliation State: Not reported Affiliation Country: Not reported Affiliation Zip: Not reported Affiliation Phone: Not reported

Affiliation Type Desc: Operator

Entity Name: ABM Facility Services

Entity Title: Not reported Affiliation Address: Not reported Affiliation City: Not reported Affiliation State: Not reported Affiliation Country: Not reported Affiliation Zip: Not reported

Direction Distance

Elevation Site Database(s) EPA ID Number

CHET HOLIFIELD FEDERAL BUILDING (Continued)

S103971161

EDR ID Number

Affiliation Phone: (949) 643-1027

Affiliation Type Desc: Parent Corporation

Entity Name: US General Services Administration Region 9

Entity Title: Not reported
Affiliation Address: Not reported
Affiliation City: Not reported
Affiliation State: Not reported
Affiliation Country: Not reported
Affiliation Zip: Not reported
Affiliation Phone: Not reported

Affiliation Type Desc: **UST Permit Applicant Entity Name:** Samantha Shintaku Entity Title: Bldg Manager Affiliation Address: Not reported Affiliation City: Not reported Affiliation State: Not reported Affiliation Country: Not reported Affiliation Zip: Not reported Affiliation Phone: (949) 360-2033

HAZNET:

Name: CHET HOLIFIELD FEDERAL BUILDING

Address: 24000 AVILA RD

City, State, Zip: LAGUNA NIGUEL, CA 926773401

Year: 2013

GEPAID: CAC002723700
Contact: DENIS DOFOUR
Telephone: 9516751263
Mailing Name: Not reported
Mailing Address: 24000 AVILA RD

Mailing City, St, Zip: LAGUNA NIGUEL, CA 926773401

Gen County: Orange

TSD EPA ID: CAT080013352
TSD County: Los Angeles
Tons: 2.2935

CA Waste Code: 223-Unspecified oil-containing waste

Method: H039-Other Recovery Of Reclamation For Reuse Including Acid

Regeneration, Organics Recovery Ect

Facility County: Orange

Name: CHET HOLIFIELD FEDERAL BUILDING

Address: 24000 AVILA RD

City,State,Zip: LAGUNA NIGUEL, CA 926773401

Year: 2013

GEPAID: CAC002723700
Contact: DENIS DOFOUR
Telephone: 9516751263
Mailing Name: Not reported
Mailing Address: 24000 AVILA RD

Mailing City, St, Zip: LAGUNA NIGUEL, CA 926773401

Gen County: Orange
TSD EPA ID: CAT080013352
TSD County: Los Angeles
Tons: 2.2935

Direction Distance

Elevation Site Database(s) EPA ID Number

CHET HOLIFIELD FEDERAL BUILDING (Continued)

S103971161

EDR ID Number

CA Waste Code: 223-Unspecified oil-containing waste

Method: H039-Other Recovery Of Reclamation For Reuse Including Acid

Regeneration, Organics Recovery Ect

Facility County: Orange

HIST CORTESE:

edr fname: CHET HOLIFIELD BUILDING

edr fadd1: 24000 AVILA

City, State, Zip: LAGUNA NIGUEL, CA

Region: CORTESE
Facility County Code: 30
Reg By: LTNKA
Reg Id: 9UT2386

CERS:

Name: CHET HOLIFIELD FEDERAL BUILDING

Address: 24000 AVILA RD

City, State, Zip: LAGUNA NIGUEL, CA 92677

Site ID: 104733 CERS ID: 10482076

CERS Description: Chemical Storage Facilities

Violations:

Site ID: 104733

Site Name: Chet Holifield Federal Building

Violation Date: 04-29-2017

Citation: 23 CCR 16 2715(i) - California Code of Regulations, Title 23, Chapter

16, Section(s) 2715(i)

Violation Description: Failure to have a properly qualified service technician test leak

detection equipment as required every 12 months (vapor, pressure, hydrostatic (VPH) system, sensors, line-leak detectors (LLD),

automatic tank gauge (ATG), etc.).

Violation Notes: Returned to compliance on 05/11/2017. The monitor certification was

due on or before 4/29/2016. Remember to schedule all future monitor certs within the allowable legal times. The violation was abated at

the time of inspection.

Violation Division: Orange County Environmental Health

Violation Program: UST Violation Source: CERS

Site ID: 104733

Site Name: Chet Holifield Federal Building

Violation Date: 06-22-2015

Citation: HSC 6.95 25508(d) - California Health and Safety Code, Chapter 6.95,

Section(s) 25508(d)

Violation Description: Failure to complete and/or electronically submit a business plan when

storing/handling a hazardous material at or above reportable

quantities.

Violation Notes: Returned to compliance on 07/22/2015.
Violation Division: Orange County Environmental Health

Violation Program: HMRRP Violation Source: CERS

Site ID: 104733

Site Name: Chet Holifield Federal Building

Violation Date: 04-29-2016

Citation: HSC 6.7 25284 - California Health and Safety Code, Chapter 6.7,

Distance Elevation

ion Site Database(s) EPA ID Number

CHET HOLIFIELD FEDERAL BUILDING (Continued)

S103971161

EDR ID Number

Section(s) 25284

Violation Description: Failure to obtain and maintain a valid operation permit from the CUPA. Violation Notes: Returned to compliance on 12/13/2016. Facility is currently operating

the underground storage tank (UST) without a permit. The UST submittal

(via CERS) has been declined the last four times. Refer to the

inspector comments (on the submittal that was not accepted on 10-1-15) and modify the forms accordingly. Re submit after modifications have

been performed.

Violation Division: Orange County Environmental Health

Violation Program: UST Violation Source: CERS

Site ID: 104733

Site Name: Chet Holifield Federal Building

Violation Date: 06-22-2015

Citation: HSC 6.7 25286(a) - California Health and Safety Code, Chapter 6.7,

Section(s) 25286(a)

Violation Description: Failure to submit an complete and accurate application for a permit to

operate an underground storage tank, or for renewal of the permit.

Violation Notes: Returned to compliance on 12/13/2016. CUPA UST forms need to be

submitted electronically. Spoke with the contact listed on the

business owner/operator identification form (Samantha). Explained what

forms need to be submitted.

Violation Division: Orange County Environmental Health

Violation Program: UST Violation Source: CERS

Site ID: 104733

Site Name: Chet Holifield Federal Building

Violation Date: 05-02-2014

Citation: HSC 6.67 25270.4.5(a) - California Health and Safety Code, Chapter

6.67, Section(s) 25270.4.5(a)

Violation Description: Failure to schedule and conduct spill prevention briefings at least

once a year.

Violation Notes: Documentation for discharge prevention training not available for

review. Training needs to be provided to "oil handling personnel" as per the plan (or at least annually). Schedule and provide this training. Document/log this training and keep records available for

review

Violation Division: Orange County Environmental Health

Violation Program: APSA Violation Source: CERS

Site ID: 104733

Site Name: Chet Holifield Federal Building

Violation Date: 05-07-2017

Citation: 23 CCR 16 2637 - California Code of Regulations, Title 23, Chapter 16,

Section(s) 2637

Violation Description: Failure to conduct secondary containment testing, or one or more of

the following requirements: Perform the test within six months of installation and every 36 months thereafter. Use a procedure that demonstrates the system works as well as at installation. Use applicable manufacturer guidelines, industry codes, engineering standard, or professional engineer approval. Performed by a certified

service technician or a licensed tank tester.

Violation Notes: Returned to compliance on 05/11/2017. The SB989 testing was due by

5/7/2017, it was performed this date. The violation was abated at the

Distance EDR ID Number Elevation Site EDR ID Number Database(s) EPA ID Number

CHET HOLIFIELD FEDERAL BUILDING (Continued)

S103971161

time of inspection. Please remember to schedule testing on or prior to

the required dates.

Violation Division: Orange County Environmental Health

Violation Program: UST Violation Source: CERS

Site ID: 104733

Site Name: Chet Holifield Federal Building

Violation Date: 06-22-2015

Citation: HSC 6.67 Multiple - California Health and Safety Code, Chapter 6.67,

Section(s) Multiple

Violation Description: APSA Program - Administration/Documentation - General

Violation Notes: Returned to compliance on 07/22/2015. Documentation for discharge

prevention training not available for review. Training needs to be provided to "oil handling personnel" as per the plan (or at least annually). Schedule and provide this training. Document/log this

training and keep records available for review.

Violation Division: Orange County Environmental Health

Violation Program: APSA Violation Source: CERS

Site ID: 104733

Site Name: Chet Holifield Federal Building

Violation Date: 04-28-2014

Citation: 23 CCR 16 2637 - California Code of Regulations, Title 23, Chapter 16,

Section(s) 2637

Violation Description: Failure to comply with one or more of the following: conduct secondary

containment testing, within six months of installation and every 36 months thereafter, conducted in accordance with proper practices,

protocols, or test methods.

Violation Notes: Returned to compliance on 05/07/2014. SB-14 testing performed and

passed on 8-12-10. * Triennial testing was due again on 8-12-13. Provide current testing results/report to Health Care Agency. If testing has not been performed within the past 36 months, immediately schedule the testing and provide results/report to health Care Agency

within 30 days.

Violation Division: Orange County Environmental Health

Violation Program: UST Violation Source: CERS

Evaluation:

Eval General Type: Compliance Evaluation Inspection

Eval Date: 04-10-2018 Violations Found: No

Eval Type: Routine done by local agency

Eval Notes: Monitoring system certification was conducted at this time. Tester

name Frank Newsom, Cal Haz performed the monitor cert. Ensure submittal of monitor cert test results within 30 days. Tester provided the following certifications: ICC Tech 5256798 exp 3/27/2019

Veeder-Root tech #b35635 exp 2/6/2020 Number of UST?s -1 Sensor types -301/208 The Veeder-Root monitoring panel showed all functions normal. Sensors and sumps in good order this date. emailed inspection to Art

Zandi, Jennifer Kim and Lisa Sharp this date

Eval Division: Orange County Environmental Health

Eval Program: UST Eval Source: CERS

Direction Distance

Elevation Site Database(s) EPA ID Number

CHET HOLIFIELD FEDERAL BUILDING (Continued)

S103971161

EDR ID Number

Eval General Type: Other/Unknown Eval Date: 04-20-2016

Violations Found: No

Eval Type: Other, not routine, done by local agency

Eval Notes: Monitor cert notification

Eval Division: Orange County Environmental Health

Eval Program: UST Eval Source: CERS

Eval General Type: Other/Unknown Eval Date: 04-28-2014

Violations Found: No

Eval Type: Other, not routine, done by local agency

Eval Notes: Contacts not available

Eval Division: Orange County Environmental Health

Eval Program: HW
Eval Source: CERS

Eval General Type: Other/Unknown Eval Date: 04-29-2015

Violations Found: No

Eval Type: Other, not routine, done by local agency
Eval Notes: Accepted APST submittal in CERS.
Eval Division: Orange County Environmental Health

Eval Program: APSA Eval Source: CERS

Eval General Type: Compliance Evaluation Inspection

Eval Date: 04-29-2016 Violations Found: No

Eval Type: Routine done by local agency

Eval Notes: On site for a routine inspection. Tier I qualified facility SPCC plan

kept on site and available for review (signed and dated 5-5-12). Facility has a 3000 gallon diesel AST within secondary containment. Tank inspections performed weekly. Inspection log kept on site and available for review. A section for rain water management is included on the log. * Documentation for discharge prevention training still not available for review. Training needs to be provided to "oil handling personnel" as per the plan (or at least annually). Schedule and provide this training. Document/log this training and keep records

available for review. Violation I309 status remains open.

Eval Division: Orange County Environmental Health

Eval Program: APSA Eval Source: CERS

Eval General Type: Compliance Evaluation Inspection

Eval Date: 04-29-2016

Violations Found: Yes

Eval Type: Routine done by local agency

Eval Notes: On site for a routine compliance inspection. Brian Halfwassen of Cal

Haz currently performing a UST system monitoring certification. Current ICC and Veeder-Root certifications provided. Facility consists of one 4000 gallon diesel tank leading to a day tank in the generator room. Both sumps were free of liquid. Sensors (208s) were located at the low areas of both sumps. Tank annular is liquid filled. Sensor is a "single" 301 which appears to be properly located. Facility is exempt from certification of financial responsibility. SB 989 testing

Distance

Elevation Site **EPA ID Number** Database(s)

CHET HOLIFIELD FEDERAL BUILDING (Continued)

S103971161

EDR ID Number

valid through 5-7-17. Reviewed monthly designated operator inspection reports. One fuel alarm documented during the past 12 months. Documentation for corrective action available for review. Employee training by the designated operator provided to six employees on

11-13-15.

Orange County Environmental Health **Eval Division:**

Eval Program: UST Eval Source: **CERS**

Eval General Type: Other/Unknown Eval Date: 04-16-2014

Violations Found: No

Eval Type: Other, not routine, done by local agency **Eval Notes:** Tank and Line testing notification **Eval Division:** Orange County Environmental Health

Eval Program: UST **CERS** Eval Source:

Eval General Type: Other/Unknown Eval Date: 04-28-2014

Violations Found: No

Eval Type: Other, not routine, done by local agency

Eval Notes: Contacts not available

Eval Division: Orange County Environmental Health

Eval Program: **APSA** Eval Source: **CERS**

Eval General Type: Compliance Evaluation Inspection

Eval Date: 04-28-2014 Violations Found: Yes

Eval Type: Routine done by local agency

Eval Notes:

On site for a routine compliance inspection. Brian Halfwassen of Cal Haz currently performing a UST system monitoring certification. Current ICC and Veeder-Root certifications provided. Primary tank and product line integrity testing also to be performed today. Tank testing license provided. Facility consists of one 4000 gallon diesel tank leading to a day tank in the generator room. Both sumps were free of liquid. Sensors (208s) were located at the low areas of both sumps. Tank annular is liquid filled. Sensor is a "single" 301 which appears to be properly located. CUPA forms submitted and available for review in the binder kept on site. Facility is exempt from certification of financial responsibility. Reviewed monthly designated operator inspection reports. No alarms documented during the past 12 months. Five employees provided UST training by the designated operator on

11-8-13.

Eval Division: Orange County Environmental Health

Eval Program: UST Eval Source: **CERS**

Eval General Type: Compliance Evaluation Inspection

Eval Date: 04-29-2016

Violations Found:

Eval Type: Routine done by local agency

Eval Notes: On site for hazardous materials and business emergency plan

inspection. Observed the facility and inspected hazardous materials storage. The following hazardous materials were observed in amounts that exceed the required disclosure quantities: - One 4000 gallon UST

Distance

Elevation Site Database(s) EPA ID Number

CHET HOLIFIELD FEDERAL BUILDING (Continued)

S103971161

EDR ID Number

(diesel) - One 3000 gallon AST (diesel) - One 55 gallon drum of waste oil - Various paint waste - Propane compressed gas cylinders Facility has submitted the business activity and owner operator forms in CERS.

This report serves as notice that this facility has still not

submitted the complete/required documents. - Business Emergency Plan -

Hazardous Materials Chemical Inventory - Site Map The facility is responsible for identifying all hazardous materials, to include hazardous wastes, which are above the disclosure thresholds. If there are additional chemicals that are maintained on site, please add to

the inventory. Violation I292 status remains open.

Eval Division: Orange County Environmental Health

Eval Program: HMRRP
Eval Source: CERS

Eval General Type: Other/Unknown
Eval Date: 04-30-2018
Violations Found: No

Eval Type: Other, not routine, done by local agency

Eval Notes: Received and reviewed monitoring certification from testing done

1/10/2018. All systems and spill bucket testing passed at that time.

Eval Division: Orange County Environmental Health

Eval Program: UST Eval Source: CERS

Eval General Type: Other/Unknown Eval Date: 05-01-2017

Violations Found: No

Eval Type: Other, not routine, done by local agency

Eval Notes: Review of file in regards to possible failure to perform monitoring

certification as required every 12 months. Called ABM Facility Services Ard Zandie, and left message requesting information on if the monitoring certification has been done as required, and if it has not been done, is it scheduled in the near future as I am required to be

onsite for the inspection at that time.

Eval Division: Orange County Environmental Health

Eval Program: UST Eval Source: CERS

Eval General Type: Other/Unknown
Eval Date: 05-02-2014
Violations Found: No

Eval Type: Other, not routine, done by local agency

Eval Notes: Chet Holifield Federal Bldg 24000 Avila Rd # 4100 Laguna Niguel, CA

92677 FA0023992 On site for initial hazardous materials and business emergency plan audit. Observed the facility and inspected hazardous materials storage. The following hazardous materials were observed in amounts that exceed the required disclosure quantities: - One 4000 gallon UST - One 3000 gallon AST - One 55 gallon drum of waste oil - Various paint waste - Propane compressed gas cylinders - Argon/CO2 compressed gas cylinders This report serves as notice that the facility must submit the following documents electronically within 30 days of this report: - Business Emergency Plan - Hazardous Materials Chemical Inventory - Site Map The facility is responsible for identifying all hazardous materials, to include hazardous wastes, which are above the disclosure thresholds. If there is a change in the type or amount of chemicals that are maintained on site, please submit

[Truncated]

Direction Distance

EDR ID Number Elevation Site **EPA ID Number** Database(s)

CHET HOLIFIELD FEDERAL BUILDING (Continued)

S103971161

Orange County Environmental Health **Eval Division:**

HMRRP Eval Program: Eval Source: **CERS**

Eval General Type: Other/Unknown Eval Date: 05-04-2017

Violations Found: No

Other, not routine, done by local agency Eval Type:

Eval Notes: Change permit status to Do Not Issue (03) per email from B. Dewey on

Eval Division: Orange County Environmental Health

Eval Program: UST Eval Source: **CERS**

Eval General Type: Other/Unknown Eval Date: 05-10-2016 Violations Found: Nο

Eval Type: Other, not routine, done by local agency **Eval Notes:** conference call w Art & Samantha

Eval Division: Orange County Environmental Health Eval Program: UST

Eval Source: **CERS**

Eval General Type: Other/Unknown Eval Date: 06-10-2015

Violations Found: No

Eval Type: Other, not routine, done by local agency **Eval Notes:** CERS review and call to facility contact. **Eval Division:** Orange County Environmental Health

HMRRP Eval Program: Eval Source: **CERS**

Eval General Type: Other/Unknown Eval Date: 06-10-2015

Violations Found: No

Eval Type: Other, not routine, done by local agency

Reviewed and declined submittal in CERS. Please address the following: **Eval Notes:**

> Applicant certification is blank on the application page. Several items are missing on the tank page including information regarding overfill, piping and sump secondary construction and vent/vapor/riser information. Most of the required information on the monitoring plan is missing. Leak response plan, plot plan and designated operator forms were not submitted. * Resubmit after the above items have been

added

Eval Division: Orange County Environmental Health

Eval Program: UST Eval Source: **CERS**

Eval General Type: Compliance Evaluation Inspection

06-22-2015 Eval Date:

Violations Found: No

Eval Type: Routine done by local agency

Eval Notes: Inspected perimeter of facility including the dumpster area.

> Permission to inspect and take necessary photos granted by Art Zandi. Hazardous waste properly identified. Documentation for hazardous waste pickup and universal waste handling reviewed on site. No hazardous waste pickup since 1-6-14. Approximately 20 gallons of waste oil, 5

MAP FINDINGS Map ID

Direction Distance

EDR ID Number Elevation Site **EPA ID Number** Database(s)

CHET HOLIFIELD FEDERAL BUILDING (Continued)

S103971161

gallons of sump test water and 2 pounds of debris w/diesel currently stored on site. Hazardous waste emergency response sticker completed

and posted on site. No violations noted at this time.

Eval Division: Orange County Environmental Health

Eval Program: HW **Eval Source: CERS**

Eval General Type: Other/Unknown Eval Date: 09-07-2016

Violations Found: No

Eval Type: Other, not routine, done by local agency

Eval Notes: On site with Art Zandi and Samantha Shintaku to assess current

compliance status and help complete forms in the CERS portal.

Eval Division: Orange County Environmental Health

Eval Program: UST Eval Source: **CERS**

Other/Unknown Eval General Type: Eval Date: 10-08-2015

Violations Found: No

Eval Type: Other, not routine, done by local agency

Eval Notes: NOV issued for operating without a permit, due to non-compliance. NOV

mailed October 1, 2015.

Eval Division: Orange County Environmental Health

Eval Program: UST Eval Source: **CERS**

Eval General Type: Other/Unknown Eval Date: 10-27-2014

Violations Found: No

Eval Type: Other, not routine, done by local agency

Eval Notes: Sent the following email to Art Zandi: Hi Art, I never received the

employee training records regarding the aboveground storage tank inspection performed on 4-28-14. I also did not receive the testing results for the SB 989 testing (I believe this got scheduled sometime after my visit). Please provide both of these to Health Care Agency

Immediately . Lance

Eval Division: Orange County Environmental Health

Eval Program: APSA Eval Source: **CERS**

Eval General Type: Other/Unknown Eval Date: 12-13-2016

Violations Found: Nο

Eval Type: Other, not routine, done by local agency

Eval Notes: Reviewed CERS submittal resubmitted 12/8/2016. Accepted UST

information for Facility and UST this date. The facility is ready for permit, has no further violations this date. Submitted permit request

to permitting staff this date.

Orange County Environmental Health **Eval Division:**

Eval Program: UST Eval Source: **CERS**

Eval General Type: Other/Unknown Eval Date: 04-30-2014

Violations Found: No

Other, not routine, done by local agency Eval Type:

Direction Distance

EDR ID Number Elevation Site **EPA ID Number** Database(s)

CHET HOLIFIELD FEDERAL BUILDING (Continued)

S103971161

Eval Notes: SB989 Notification

Eval Division: Orange County Environmental Health

Eval Program: UST Eval Source: **CERS**

Eval General Type: Compliance Evaluation Inspection

Eval Date: 05-02-2014 Violations Found: Yes

Eval Type: Routine done by local agency

Eval Notes: On site for a routine inspection. Tier I qualified facility SPCC plan

> kept on site and available for review (signed and dated 5-5-12). Facility has a 3000 gallon diesel AST within secondary containment. Tank inspections performed weekly. Inspection log reviewed. A section

for rain water management is included on the log.

Eval Division: Orange County Environmental Health

Eval Program: APSA Eval Source: **CERS**

Eval General Type: Other/Unknown Eval Date: 05-02-2017

Violations Found: No

Eval Type: Other, not routine, done by local agency Monitor cert notification for 5-11 **Eval Notes: Eval Division:** Orange County Environmental Health

Eval Program: UST Eval Source: **CERS**

Eval General Type: Other/Unknown Eval Date: 05-10-2016

Violations Found: No Eval Type: Other, not routine, done by local agency

Eval Notes: conference call w Art & Samantha **Eval Division:** Orange County Environmental Health

Eval Program: HMRRP Eval Source: CERS

Eval General Type: Compliance Evaluation Inspection

Eval Date: 05-11-2017 Violations Found: Yes

Eval Type: Routine done by local agency

Eval Notes: Routine inspection conducted this date in regards to underground

storage tank, consent to enter, inspect and take photographs was given by ?Ardeshir Zandi Monitoring system certification was conducted at this time. Brian Halfwassen, Cal Haz performed the monitor cert. Ensure submittal of monitor cert test results within 30 days. Tester

provided the following certifications: ICC Tech exp 7/16/17,

Veeder-Root tech exp 6/4/17 Number of UST?s -1 Sensor types -209 and 301 The Veeder-Root monitoring panel showed all functions normal. Sensors and sumps in good order this date. The following documents were available for review: CUPA Business Activities form, CUPA Business Owner / Operator Identification form CUPA UST Facility

Information form, CUPA UST Tank Information forms, CUPA UST monitoring

plan, CUPA UST response plan, Monitoring site map are available on-site. SB989 test results dated 5/7/2014 Monitor Cert test results

dated 4/29/16 DO [Truncated]

Eval Division: Orange County Environmental Health

Eval Program: UST

Distance

EDR ID Number Elevation Site **EPA ID Number** Database(s)

CHET HOLIFIELD FEDERAL BUILDING (Continued)

S103971161

Eval Source: CERS

Other/Unknown Eval General Type: Eval Date: 06-16-2015

Violations Found: No

Eval Type: Other, not routine, done by local agency

Eval Notes: Monitor cert notification

Eval Division: Orange County Environmental Health

Eval Program: UST Eval Source: **CERS**

Compliance Evaluation Inspection Eval General Type:

Eval Date: 06-22-2015 Violations Found: Yes

Eval Type: Routine done by local agency

Eval Notes: On site for a routine compliance inspection. Brian Halfwassen of Cal

Haz currently performing a UST system monitoring certification. Current ICC and Veeder-Root certifications provided. Facility consists of one 4000 gallon diesel tank leading to a day tank in the generator room. Both sumps were free of liquid. Sensors (208s) were located at the low areas of both sumps. Tank annular is liquid filled. Sensor is a "single" 301 which appears to be properly located. Facility is exempt from certification of financial responsibility. SB 989 testing valid through 5-7-17. > Declined CERS submittal on 6-10-15. Need to resubmit completely filled out UST facility page, tank and monitoring pages, leak response plan, plot plan and designated operator forms. * A permit to operate will not be renewed on 7-1-15 unless these are submitted and complete. Reviewed monthly designated operator inspection reports. One fuel alarm documented during the past 12

months (4-12-15). [Truncated]

Eval Division: Orange County Environmental Health

Eval Program: UST Eval Source: **CERS**

Eval General Type: Other/Unknown 07-09-2015 Eval Date:

Violations Found: No

Eval Type: Other, not routine, done by local agency

Reviewed and declined submittal in CERS. The UST tank and monitoring **Eval Notes:**

page were basically blank. Fill out the information that is requested on the forms. Also the actual UST response plan and designated operator forms need to be filled out. We cannot accept copies of old/previous forms. Please complete these forms and re submit.

Eval Division: Orange County Environmental Health

Eval Program: UST **CERS** Eval Source:

Eval General Type: Other/Unknown Eval Date: 09-07-2016 Violations Found: Nο

Eval Type: Other, not routine, done by local agency

Eval Notes: On site with Art Zandi and Samantha Shintaku to assess current

compliance status and help complete forms in the CERS portal.

Eval Division: Orange County Environmental Health

Eval Program: **APSA** Eval Source: **CERS**

Direction Distance

Elevation Site Database(s) EPA ID Number

CHET HOLIFIELD FEDERAL BUILDING (Continued)

S103971161

EDR ID Number

Eval General Type: Other/Unknown Eval Date: 09-07-2016

Violations Found: No

Eval Type: Other, not routine, done by local agency

Eval Notes: On site with Art Zandi and Samantha Shintaku to assess current

compliance status and help complete forms in the CERS portal.

Eval Division: Orange County Environmental Health

Eval Program: HW Eval Source: CERS

Eval General Type: Other/Unknown
Eval Date: 10-29-2014
Violations Found: No

Eval Type: Other, not routine, done by local agency

Eval Notes: Received SB 989 testing results. All five tested components passed on

5-7-14 (liquid filled annular). Deleted violation TF02. No violations

noted at this time.

Eval Division: Orange County Environmental Health

Eval Program: UST Eval Source: CERS

Eval General Type: Other/Unknown Eval Date: 01-31-2016

Violations Found: No

Eval Type: Other, not routine, done by local agency

Eval Notes: Declined in CERS this date. The submittal was declined, make the

following changes and resubmit within 30 days, please note, you are operating without a permit at this time. When you have submitted, email me and I will go in and review the info. Go to the Monitoring Plan, Under UST tank info/monitoring plan section change the

following; 1. Under tank monitoring, -make secondary containment "wet" not dry -make monitoring panel Veeder Root TLS300c -make leak sensor manufacturer= veeder root -make the leak sensor model=301 2. Under Pipe monitoring -make the pipe secondary "dry" -make monitoring panel Veeder Root TLS300c -make leak sensor manufacturer= veeder root -make the leak sensor model=208 3. Under Failure/disconnect triggers pump shutdown make this "no" 4. in the section for UST Site Plan, take all of the documents you uploaded off. This is the area to add an exact map of the UST system, include the tank, lines, monitor, emergency

shutoffs, sensors (I would use [Truncated]
Orange County Environmental Health

Eval Division: Orang
Eval Program: UST

Eval Source: CERS

Eval General Type: Other/Unknown Eval Date: 01-04-2016

Violations Found: No

Eval Type: Other, not routine, done by local agency

Eval Notes: File and CERS review. No CERS submittal since the NOV sent out on

10-1-15.

Eval Division: Orange County Environmental Health

Eval Program: UST Eval Source: CERS

Eval General Type: Other/Unknown Eval Date: 04-29-2015

Violations Found: No

Distance

Elevation Site Database(s) EPA ID Number

CHET HOLIFIELD FEDERAL BUILDING (Continued)

S103971161

EDR ID Number

Eval Type: Other, not routine, done by local agency

Eval Notes: Reviewed and declined UST submittal in CERS. UST facility page is

missing the applicant certification. Tank page and monitoring page are missing required information. Many boxes were left blank. Still need to submit leak response plan, plot plan and designated operator information pages. * Resubmit after modifications and additions have

been performed.

Eval Division: Orange County Environmental Health

Eval Program: UST Eval Source: CERS

Eval General Type: Compliance Evaluation Inspection

Eval Date: 05-02-2014

Violations Found: No

Eval Type: Routine done by local agency

Eval Notes: Inspected perimeter of facility including the dumpster area.

permission to inspect and take necessary photos granted by Art Zandi. Hazardous waste and universal waste properly identified. Documentation for hazardous waste pickup and universal waste handling reviewed on site. Hazardous waste emergency response sticker completed and posted

on site. No violations noted at this time.

Eval Division: Orange County Environmental Health

Eval Program: HW Eval Source: CERS

Eval General Type: Other/Unknown Eval Date: 05-30-2017

Violations Found: No

Eval Type: Other, not routine, done by local agency

Eval Notes: Received and reviewed monitoring certification results from testing on

5/11/2017. All components passed at that time. Received and reviewed SB989 testing from testing done on 5/11/17. Sumps and lines passed at

that time.

Eval Division: Orange County Environmental Health

Eval Program: UST Eval Source: CERS

Eval General Type: Other/Unknown
Eval Date: 06-10-2015
Violations Found: No

Eval Type: Other, not routine, done by local agency
Eval Notes: Reviewed and accepted submittal in CERS.
Eval Division: Orange County Environmental Health

Eval Program: APSA Eval Source: CERS

Eval General Type: Compliance Evaluation Inspection

Eval Date: 06-22-2015

Violations Found: Yes

Eval Type: Routine done by local agency

Eval Notes: On site for hazardous materials and business emergency plan follow up

visit. Observed the facility and inspected hazardous materials

storage. The following hazardous materials were observed in amounts that exceed the required disclosure quantities: - One 4000 gallon UST (diesel) - One 3000 gallon AST (diesel) - One 55 gallon drum of waste oil - Various paint waste - Propane compressed gas cylinders Facility has submitted the business activity and owner operator forms in CERS.

Direction Distance

EDR ID Number Elevation Site **EPA ID Number** Database(s)

CHET HOLIFIELD FEDERAL BUILDING (Continued)

S103971161

This report serves as notice that this facility has still not

submitted the complete/required documents. - Business Emergency Plan -

Hazardous Materials Chemical Inventory - Site Map The facility is responsible for identifying all hazardous materials, to include hazardous wastes, which are above the disclosure thresholds. If there are additional chemicals that are maintained on site, please add to

the inventory.

Eval Division: Orange County Environmental Health

HMRRP Eval Program: Eval Source: **CERS**

Eval General Type: Other/Unknown Eval Date: 06-29-2015

Violations Found: Nο

Eval Type: Other, not routine, done by local agency

Eval Notes: Change UST status to NOT get a permit, per Malis.

Eval Division: Orange County Environmental Health

Eval Program: UST Eval Source: **CERS**

Eval General Type: Other/Unknown Eval Date: 09-07-2016

Violations Found:

Eval Type: Other, not routine, done by local agency

Eval Notes: On site with Art Zandi and Samantha Shintaku to assess current compliance status and help complete forms in the CERS portal.

Eval Division: Orange County Environmental Health

Eval Program: HMRRP Eval Source: **CERS**

Other/Unknown Eval General Type: Eval Date: 10-27-2014

Violations Found: Nο

Eval Type: Other, not routine, done by local agency

Eval Notes: Sent the following email to Art Zandi: Hi Art, I never received the

employee training records regarding the aboveground storage tank inspection performed on 4-28-14. I also did not receive the testing results for the SB 989 testing (I believe this got scheduled sometime after my visit). Please provide both of these to Health Care Agency

Immediately . Lance

Eval Division: Orange County Environmental Health

Eval Program: UST Eval Source: **CERS**

Other/Unknown Eval General Type: Eval Date: 12-08-2016

Violations Found:

Eval Type: Other, not routine, done by local agency

Eval Notes: assisted samantha shintaku with cers submission. From: Dong, Alvin

Sent: Thursday, December 8, 2016 8:16 AM To:

'samantha.shintaku@gsa.gov' <samantha.shintaku@gsa.gov> Subject: Emailing: chetHolifieeldUST9.30 Hello Samantha, Here is the form. Thanks, Alvin Dong Hazardous Waste Specialist Environmental Health

Division 714 640-9358 voice 714 754 1768 fax

Eval Division: Orange County Environmental Health

Eval Program: UST Eval Source: **CERS**

Direction Distance

Elevation Site Database(s) EPA ID Number

CHET HOLIFIELD FEDERAL BUILDING (Continued)

S103971161

EDR ID Number

Eval General Type: Other/Unknown Eval Date: 12-12-2016

Violations Found: No

Eval Type: Other, not routine, done by local agency

Eval Notes: Not reported

Eval Division: Orange County Environmental Health

Eval Program: UST Eval Source: CERS

Eval General Type: Other/Unknown Eval Date: 04-13-2015

Violations Found: No

Eval Type: Other, not routine, done by local agency

Eval Notes: Changed status to not receive a permit because of unpaid balance from

last invoice.

Eval Division: Orange County Environmental Health

Eval Program: UST Eval Source: CERS

Eval General Type: Other/Unknown Eval Date: 04-29-2015

Violations Found: No

Eval Type: Other, not routine, done by local agency

Eval Notes: Reviewed and declined facility activity disclosure in CERS. "Yes"

instead of "no" needs to be indicated for the top box on the business activity page (hazardous material). An on site inspection on 5-2-14 confirmed that are hazardous materials stored that meet disclosure threshold. These materials will need to be disclosed. Spoke with

Samantha regarding requirements.

Orange County Environmental Health

Eval Division: Orange
Eval Program: HMRRP
Eval Source: CERS

Eval General Type: Compliance Evaluation Inspection

Eval Date: 04-29-2016 Violations Found: No

Eval Type: Routine done by local agency

Eval Notes: Inspected perimeter of facility including the dumpster area.

Permission to inspect and take necessary photos granted by Art Zandi. Hazardous waste properly identified. Documentation for hazardous waste pickup and universal waste handling reviewed on site. No hazardous waste pickup since 1-6-14. Facility does not appear to have generated any additional hazardous waste since the 6-22-15 on site inspection [20 gallons of waste oil, 5 gallons of sump test water and 2 pounds of debris w/diesel currently stored on site]. Hazardous waste emergency response sticker completed and posted on site. No violations noted at

this time.

Eval Division: Orange County Environmental Health

Eval Program: HW
Eval Source: CERS

Eval General Type: Other/Unknown Eval Date: 05-08-2017

Violations Found: No

Eval Type: Other, not routine, done by local agency

Eval Notes: Change permit status to Issue Permit (01) per conversation with Bri

Dewey on 5/5/17

Direction Distance

Elevation Site Database(s) EPA ID Number

CHET HOLIFIELD FEDERAL BUILDING (Continued)

S103971161

EDR ID Number

Eval Division: Orange County Environmental Health

Eval Program: UST Eval Source: CERS

Eval General Type: Other/Unknown
Eval Date: 05-19-2014
Violations Found: No

Eval Type: Other, not routine, done by local agency

Eval Notes: Received reports for the following: > Monitoring system certification

performed on 4-28-14. All monitoring equipment operational per manufacturer's specifications. > Primary tank and and product line integrity testing performed on 4-28-14. Both components passed. > Secondary containment testing performed on 5-7-14. All tested

components passed.

Eval Division: Orange County Environmental Health

Eval Program: UST Eval Source: CERS

Eval General Type: Other/Unknown Eval Date: 06-02-2016

Violations Found: No

Eval Type: Other, not routine, done by local agency

Eval Notes: Received report for a UST system monitoring certification performed on

4-29-16. All monitoring equipment operational per manufacturer's

specifications.

Eval Division: Orange County Environmental Health

Eval Program: UST Eval Source: CERS

Eval General Type: Compliance Evaluation Inspection

Eval Date: 06-22-2015 Violations Found: Yes

Eval Type: Routine done by local agency

Eval Notes: On site for a routine inspection. Tier I qualified facility SPCC plan

kept on site and available for review (signed and dated 5-5-12). Facility has a 3000 gallon diesel AST within secondary containment. Tank inspections performed weekly. Inspection log reviewed. A section

for rain water management is included on the log.

Eval Division: Orange County Environmental Health

Eval Program: APSA Eval Source: CERS

Eval General Type: Other/Unknown Eval Date: 07-20-2015

Violations Found: No

Eval Type: Other, not routine, done by local agency

Eval Notes: Received results for a UST monitoring certification performed on

6-22-15. All monitoring equipment operational per manufacturer's

specifications.

Eval Division: Orange County Environmental Health

Eval Program: UST Eval Source: CERS

Eval General Type: Other/Unknown
Eval Date: 10-01-2015

Violations Found: No

Eval Type: Other, not routine, done by local agency

Distance EDR ID Number
Elevation Site EDR ID Number
Database(s) EPA ID Number

CHET HOLIFIELD FEDERAL BUILDING (Continued)

S103971161

Eval Notes: Reviewed and declined submittal in CERS. The UST Tank

Information/Monitoring Plan needs to be modified. There are a few blank or incorrect fields filled out on the tank information page. Specifically, No overfill protection or protection corrosion is listed. Construction information for the piping secondary, piping containment sump and riser is blank. UDC construction type is listed as single wall. There is no UDC. leave this blank. The monitoring procedure must be completed in the user defined fields (cannot accept

a copy of a "hand filled out" monitoring form). Re submit after

modifications have been performed.

Eval Division: Orange County Environmental Health

Eval Program: UST Eval Source: CERS

Eval General Type: Other/Unknown
Eval Date: 10-31-2016
Violations Found: No

Eval Type: Other, not routine, done by local agency

Eval Notes: HMBEP submittal in CERS review and accepted This submittal is

"accepted" in accordance with Unified Program Guidance Letter 14-07. The submittal has not been reviewed for completeness by the UPA as there is no requirement in law to review and to validate this data. Neither the UPA nor the Cal EPA attests to the completeness or validity of the information. The chemical inventory submission does not relieve the facility from emergency planning efforts with police, fire, hospitals, emergency service providers and local emergency

responders or agencies.

Eval Division: Orange County Environmental Health

Eval Program: HMRRP Eval Source: CERS

Coordinates:

Site ID: 104733

Facility Name: Chet Holifield Federal Building

Env Int Type Code: HWG
Program ID: 10482076
Coord Name: Not reported

Ref Point Type Desc: Center of a facility or station.

Latitude: 33.562440 Longitude: -117.711930

Affiliation:

Affiliation Type Desc: CUPA District

Entity Name: Orange County Env Health

Entity Title: Not reported

Affiliation Address: 1241 East Dyer RoadSuite 120

Affiliation City: Santa Ana Affiliation State: CA

Affiliation Country: Not reported
Affiliation Zip: 92705-5611
Affiliation Phone: (714) 433-6000

Affiliation Type Desc: Environmental Contact

Entity Name: Lisa Sharp
Entity Title: Not reported

Affiliation Address: 50 United Nations Plaza

Direction Distance

Elevation Site Database(s) EPA ID Number

CHET HOLIFIELD FEDERAL BUILDING (Continued)

S103971161

EDR ID Number

Affiliation City: San Francisco

Affiliation State: CA

Affiliation Country: Not reported Affiliation Zip: 94102
Affiliation Phone: Not reported

Affiliation Type Desc: Facility Mailing Address
Entity Name: Mailing Address
Entity Title: Not reported
Affiliation Address: 24000 Avila Road
Affiliation City: Laguna Niguel

Affiliation State: CA

Affiliation Country: Not reported Affiliation Zip: 92677
Affiliation Phone: Not reported

Affiliation Type Desc: Legal Owner

Entity Name: US GENERAL SERVICES ADMINISTRATION

Entity Title: Not reported

Affiliation Address: 24000 Avila Road Room 4100

Affiliation City:
Affiliation State:
CA
Affiliation Country:
United States
Affiliation Zip:
92677
Affiliation Phone:
(949) 468-8613

Affiliation Type Desc: Property Owner

Entity Name: US General Services Administration

Entity Title: Not reported

Affiliation Address: 24000 Avila Road Room 4100

Affiliation City: Laguna Niguel

Affiliation State: CA

Affiliation Country: United States
Affiliation Zip: 92677
Affiliation Phone: (949) 468-8613

Affiliation Type Desc: UST Tank Owner

Entity Name: US GENERAL SERVICES ADMINISTRATION

Entity Title: Not reported

Affiliation Address: 24000 Avila Road Room 4100

Affiliation City: Laguna Niguel

Affiliation State: CA

Affiliation Country: United States
Affiliation Zip: 92677

Affiliation Phone: (949) 468-8613

Affiliation Type Desc: UST Property Owner Name

Entity Name: US General Services Administration

Entity Title: Not reported

Affiliation Address: 24000 Avila Road Room 4100

Affiliation City: Laguna Niguel

Affiliation State: CA

Affiliation Country: United States
Affiliation Zip: 92677
Affiliation Phone: (949) 468-8613

Affiliation Type Desc: UST Tank Operator

MAP FINDINGS Map ID

Direction Distance

EDR ID Number Elevation Site Database(s) **EPA ID Number**

CHET HOLIFIELD FEDERAL BUILDING (Continued)

S103971161

Entity Name: ABM Facility Services

Not reported Entity Title:

Affiliation Address: 24000 Avila Road Room 4100

Affiliation City: Laguna Niguel

Affiliation State: CA

Affiliation Country: **United States** Affiliation Zip: 92677 Affiliation Phone: (949) 643-1027

Affiliation Type Desc: **Document Preparer**

Entity Name: Lisa Sharp Entity Title: Not reported Not reported Affiliation Address: Affiliation City: Not reported Affiliation State: Not reported Affiliation Country: Not reported Affiliation Zip: Not reported Affiliation Phone: Not reported

Affiliation Type Desc: Identification Signer **Entity Name:** Samantha Shintaku Entity Title: **Building Manager** Affiliation Address: Not reported Affiliation City: Not reported Not reported Affiliation State: Affiliation Country: Not reported Affiliation Zip: Not reported Affiliation Phone: Not reported

Affiliation Type Desc: Operator

Entity Name: **ABM Facility Services**

Entity Title: Not reported Affiliation Address: Not reported Affiliation City: Not reported Not reported Affiliation State: Affiliation Country: Not reported Not reported Affiliation Zip: Affiliation Phone: (949) 643-1027

Affiliation Type Desc: **Parent Corporation**

Entity Name: US General Services Administration Region 9

Entity Title: Not reported Affiliation Address: Not reported Not reported Affiliation City: Affiliation State: Not reported Affiliation Country: Not reported Affiliation Zip: Not reported Affiliation Phone: Not reported

Affiliation Type Desc: **UST Permit Applicant** Samantha Shintaku **Entity Name: Entity Title:** Bldg Manager Affiliation Address: Not reported Affiliation City: Not reported Affiliation State: Not reported Affiliation Country: Not reported Affiliation Zip: Not reported

MAP FINDINGS Map ID

Direction Distance

EDR ID Number Elevation Site Database(s) **EPA ID Number**

CHET HOLIFIELD FEDERAL BUILDING (Continued)

S103971161

Affiliation Phone: (949) 360-2033

CHET HOLIFIELD BUILDING Name:

Address: 24000 AVILA

City, State, Zip: LAGUNA NIGUEL, CA 92677

Site ID: 202003 CERS ID: T0605902473

CERS Description: Leaking Underground Storage Tank Cleanup Site

Affiliation:

Affiliation Type Desc: Local Agency Caseworker

Entity Name: JAMES STROZIER - ORANGE COUNTY LOP

Entity Title: Not reported

1241 E. DYER ROAD SUITE 120 Affiliation Address:

Affiliation City: SANTA ANA

Affiliation State: CA

Affiliation Country: Not reported Affiliation Zip: Not reported Affiliation Phone: 7144336273

Affiliation Type Desc: Local Agency Caseworker

KEVIN LAMBERT - ORANGE COUNTY LOP **Entity Name:**

Entity Title: Not reported

Affiliation Address: 1241 E DYER ROAD SUITE 120

Affiliation City: SANTA ANA

Affiliation State: CA

Affiliation Country: Not reported Affiliation Zip: Not reported Affiliation Phone: 7144336261

A15 INTERNAL REVENUE SERVICE 24000 AVILA RD, WAREHOUSE **Target** Property LAGUNA NIGUEL, CA 92656

HAZNET S112841702 N/A

Site 15 of 15 in cluster A

Actual: HAZNET: 194 ft.

Name: INTERNAL REVENUE SERVICE 24000 AVILA RD, WAREHOUSE Address: City, State, Zip: LAGUNA NIGUEL, CA 926560000

Year: 1994

GEPAID: CAC000738496 JAMIE ALLEN Contact: Telephone: 7146434176 Mailing Name: Not reported

Mailing Address: 24000 AVILA RD, RM:FM:FS Mailing City, St, Zip: LAGUNA NIGUEL, CA 926560000

Gen County: Orange TSD EPA ID: CAT080011059 Los Angeles TSD County: 1.8105 Tons:

CA Waste Code: 331-Off-specification, aged or surplus organics

Method: R01-Recycler Facility County: Orange

INTERNAL REVENUE SERVICE Name:

Direction Distance

Elevation Site Database(s) EPA ID Number

INTERNAL REVENUE SERVICE (Continued)

S112841702

EDR ID Number

Address: 24000 AVILA RD, WAREHOUSE City,State,Zip: LAGUNA NIGUEL, CA 926560000

Year: 1994

GEPAID: CAC000738496
Contact: JAMIE ALLEN
Telephone: 7146434176
Mailing Name: Not reported

Mailing Address: 24000 AVILA RD, RM:FM:FS
Mailing City,St,Zip: LAGUNA NIGUEL, CA 926560000

Gen County: Orange
TSD EPA ID: CAT080011059
TSD County: Los Angeles

Tons: 0.11

CA Waste Code: 331-Off-specification, aged or surplus organics

Method: D99-Disposal, Other

Facility County: Orange

Name: INTERNAL REVENUE SERVICE Address: 24000 AVILA RD, WAREHOUSE City,State,Zip: LAGUNA NIGUEL, CA 926560000

Year: 1994

GEPAID: CAC000738496
Contact: JAMIE ALLEN
Telephone: 7146434176
Mailing Name: Not reported

Mailing Address: 24000 AVILA RD, RM:FM:FS
Mailing City,St,Zip: LAGUNA NIGUEL, CA 926560000

Gen County: Orange
TSD EPA ID: CAT080011059
TSD County: Los Angeles
Tons: 1.8105

CA Waste Code: 331-Off-specification, aged or surplus organics

Method: R01-Recycler Facility County: Orange

Name: INTERNAL REVENUE SERVICE Address: 24000 AVILA RD, WAREHOUSE City,State,Zip: LAGUNA NIGUEL, CA 926560000

Year: 1994

GEPAID: CAC000738496
Contact: JAMIE ALLEN
Telephone: 7146434176
Mailing Name: Not reported

Mailing Address: 24000 AVILA RD, RM:FM:FS
Mailing City,St,Zip: LAGUNA NIGUEL, CA 926560000

Gen County: Orange

TSD EPA ID: CAT080011059
TSD County: Los Angeles

Tons: 0.11

CA Waste Code: 331-Off-specification, aged or surplus organics

Method: D99-Disposal, Other

Facility County: Orange

Direction Distance

EDR ID Number Elevation Site Database(s) **EPA ID Number**

B16 G S A LAGUNA NIGUEL G/L HELISTOP CERS S123525854 N/A

UNKNOWN

SOUTH LAGUNA BEACH, CA 00000 < 1/8

1 ft.

Site 1 of 2 in cluster B

CERS: Relative:

Lower Name: G S A LAGUNA NIGUEL G/L HELISTOP

Address: **UNKNOWN** Actual:

City,State,Zip: SOUTH LAGUNA BEACH, CA 00000 184 ft.

Site ID: 469311 CERS ID: 110041450346

CERS Description: US EPA Air Emission Inventory System (EIS)

B17 G S A LAGUNA NIGUEL G/L HELISTOP

UNKNOWN

< 1/8 SOUTH LAGUNA BEACH, CA 00000

1 ft.

Site 2 of 2 in cluster B

FINDS: Relative:

Lower

Registry ID: 110041450346 Actual:

184 ft.

Environmental Interest/Information System

AIR MINOR

Click this hyperlink while viewing on your computer to access

additional FINDS: detail in the EDR Site Report.

C18 **HAZNET S123769363 UNIVISION BIRTCHER BUSINESS CT**

NE **27632 EL LAZO RD BLDG 2** < 1/8 LAGUNA NIGUEL, CA 92677

0.011 mi.

56 ft. Site 1 of 15 in cluster C

HAZNET: Relative:

Lower UNIVISION BIRTCHER BUSINESS CT Name:

Address: 27632 EL LAZO RD BLDG 2 Actual: City,State,Zip: LAGUNA NIGUEL, CA 926773913 163 ft.

> Year: 1991

GEPAID: CAP982459174

Contact: Telephone:

Mailing Name: Not reported

Mailing Address: Mailing City,St,Zip: --, 99 000000000

Gen County: 0

CAT080010101 TSD EPA ID: TSD County: San Diego Tons:

CA Waste Code: 212-Oxygenated solvents (acetone, butanol, ethyl acetate, etc.)

Method: 14-Facility County: Orange

Name: UNIVISION BIRTCHER BUSINESS CT

Address: 27632 EL LAZO RD BLDG 2 **FINDS**

1014679068

N/A

N/A

MAP FINDINGS Map ID

Direction Distance

EDR ID Number Elevation Site Database(s) **EPA ID Number**

UNIVISION BIRTCHER BUSINESS CT (Continued)

City, State, Zip: LAGUNA NIGUEL, CA 926773913

Year: 1991

GEPAID: CAP982459174

Contact: Telephone:

Mailing Name: Not reported

Mailing Address:

Mailing City,St,Zip: --, 99 000000000

Gen County:

TSD EPA ID: CAT080010101 San Diego TSD County: Tons: 0.022

CA Waste Code: 331-Off-specification, aged or surplus organics

Method: Facility County: Orange

UNIVISION BIRTCHER BUSINESS CT Name:

Address: 27632 EL LAZO RD BLDG 2 City,State,Zip: LAGUNA NIGUEL, CA 926773913

Year: 1991

GEPAID: CAP982459174

Contact: Telephone:

Mailing Name: Not reported

Mailing Address:

Mailing City, St, Zip: --, 99 000000000

Gen County:

TSD EPA ID: CAT080010101 TSD County: San Diego Tons: 0.07

CA Waste Code: 221-Waste oil and mixed oil

Method: 14-Facility County: Orange

C19 **QPC FIBER OPTIC LLC**

NE 27612 EL LAZO

LAGUNA NIGUEL, CA 92677 < 1/8

0.016 mi.

84 ft. Site 2 of 15 in cluster C

Relative: FINDS:

Lower

Registry ID: 110070485399 Actual:

162 ft.

Environmental Interest/Information System

RCRAInfo is a national information system that supports the Resource Conservation and Recovery Act (RCRA) program through the tracking of events and activities related to facilities that generate, transport,

and treat, store, or dispose of hazardous waste. RCRAInfo allows RCRA

program staff to track the notification, permit, compliance, and

corrective action activities required under RCRA.

Click this hyperlink while viewing on your computer to access

additional FINDS: detail in the EDR Site Report.

ECHO:

FINDS

ECHO

1024697005

N/A

S123769363

MAP FINDINGS Map ID

Direction Distance

EDR ID Number Elevation Site Database(s) **EPA ID Number**

QPC FIBER OPTIC LLC (Continued)

1024697005

Envid: 1024697005 Registry ID: 110070485399

DFR URL: http://echo.epa.gov/detailed-facility-report?fid=110070485399

C20 **QPC FIBER OPTIC LLC** RCRA NonGen / NLR 1024869692 CAL000438311

ΝE 27612 EL LAZO **LAGUNA NIGUEL, CA 92677** < 1/8

0.016 mi.

Site 3 of 15 in cluster C 84 ft. Relative: RCRA NonGen / NLR:

Lower Date form received by agency:08/13/2018

Facility name: QPC FIBER OPTIC LLC Actual:

Facility address: 27612 EL LAZO 162 ft.

LAGUNA NIGUEL, CA 92677

EPA ID: CAL000438311 **BOB MICHAEL** Contact: Contact address: 27612 EL LAZO

LAGUNA NIGUEL, CA 92677

Contact country: Not reported Contact telephone: 949-361-8855

Contact email: KELLY.CASTRON@QPCFIBER.COM

EPA Region:

Classification: Non-Generator

Description: Handler: Non-Generators do not presently generate hazardous waste

Owner/Operator Summary:

STEVEN WILKES Owner/operator name: Owner/operator address: 27612 EL LAZO

LAGUNA NIGUEL, CA 92677

Owner/operator country: Not reported Owner/operator telephone: 949-361-8855 Owner/operator email: Not reported Owner/operator fax: Not reported Owner/operator extension: Not reported Legal status: Other Owner/Operator Type: Owner Owner/Op start date: Not reported Owner/Op end date: Not reported

Owner/operator name: **BOB MICHAEL** Owner/operator address: 27612 EL LAZO

LAGUNA NIGUEL, CA 92677

Owner/operator country: Not reported Owner/operator telephone: 949-361-8855 Owner/operator email: Not reported Owner/operator fax: Not reported Not reported Owner/operator extension: Legal status: Other Owner/Operator Type: Operator Owner/Op start date: Not reported Owner/Op end date: Not reported

Handler Activities Summary:

U.S. importer of hazardous waste: No Mixed waste (haz. and radioactive): No Recycler of hazardous waste: No

Direction Distance

Distance Elevation Site EDR ID Number

Database(s) EPA ID Number

QPC FIBER OPTIC LLC (Continued) 1024869692

Transporter of hazardous waste: Yes Treater, storer or disposer of HW: No Underground injection activity: No On-site burner exemption: No Furnace exemption: No Used oil fuel burner: No Used oil processor: No User oil refiner: Nο Used oil fuel marketer to burner: No Used oil Specification marketer: No Used oil transfer facility: No Used oil transporter: No

Violation Status: No violations found

C21 UNIVISION UST U003880046

NE 27632 EL LAZO N/A

< 1/8 LAGUNA NIGUEL, CA 92677

0.019 mi.

101 ft. Site 4 of 15 in cluster C

 Relative:
 UST:

 Lower
 Name:
 UNIVISION

 Actual:
 Address:
 27632 EL LAZO

162 ft. City,State,Zip: LAGUNA NIGUEL, CA 92677

Facility ID: 10663

Permitting Agency: ORANGE COUNTY

Latitude: 33.5637 Longitude: -117.707968

 D22
 INTERFACE ASSOCIATES INC
 HAZNET
 \$112908730

 East
 27752 EL LAZO RD
 CERS
 N/A

East 27752 EL LAZO RD < 1/8 LAGUNA NIGUEL, CA 92677

0.022 mi.

114 ft. Site 1 of 18 in cluster D

Relative: HAZNET:

LowerName:INTERFACE ASSOCIATESActual:Address:27752 EL LAZO RD

155 ft. City, State, Zip: LAGUNA NIGUEL, CA 926770000

Year: 2000

GEPAID: CAC002276769
Contact: DAVID SACUNDO
Telephone: 9494487056
Mailing Name: Not reported
Mailing Address: 27752 EL LAZO RD

Mailing City, St, Zip: LAGUNA NIGUEL, CA 926770000

Gen County: Orange
TSD EPA ID: CAD099452708
TSD County: Los Angeles
Tons: 0.2293

CA Waste Code: 223-Unspecified oil-containing waste

Method: R01-Recycler Facility County: Orange

CERS:

Name: INTERFACE ASSOCIATES INC

Direction Distance

Elevation Site Database(s) EPA ID Number

INTERFACE ASSOCIATES INC (Continued)

S112908730

EDR ID Number

Address: 27752 EL LAZO RD

City, State, Zip: LAGUNA NIGUEL, CA 92677

 Site ID:
 378026

 CERS ID:
 10582177

CERS Description: Chemical Storage Facilities

Evaluation:

Eval General Type: Other/Unknown Eval Date: 01-13-2017

Violations Found: No

Eval Type: Other, not routine, done by local agency

Eval Notes: Review of CERS submittal. Declined in CERS requested HM/Map and BEP.

The envision program is closed, an onsite inspection will be done.

Eval Division: Orange County Environmental Health

Eval Program: HMRRP Eval Source: CERS

Eval General Type: Other/Unknown Eval Date: 10-23-2014

Violations Found: No

Eval Type: Other, not routine, done by local agency

Eval Notes: On site for inspection. Did not observe any chemicals/materials/wastes

above disclosure threshold (less than 1000 cubic feet of compressed

nitrogen).

Eval Division: Orange County Environmental Health

Eval Program: HMRRP Eval Source: CERS

Affiliation:

Affiliation Type Desc: Facility Mailing Address
Entity Name: Mailing Address
Entity Title: Not reported
Affiliation Address: 27721 La Paz Road

Affiliation City: Laguna Niguel

Affiliation State: CA

Affiliation Country: Not reported
Affiliation Zip: 92677
Affiliation Phone: Not reported

Affiliation Type Desc: Identification Signer Entity Name: Kevin Ragsdale

Entity Title: Operations Manager, Machine Shop

Affiliation Address:

Affiliation City:

Affiliation State:

Affiliation Country:

Affiliation Zip:

Affiliation Phone:

Not reported

Not reported

Not reported

Not reported

Not reported

Affiliation Type Desc: Operator **Entity Name:** Don Freeman **Entity Title:** Not reported Affiliation Address: Not reported Affiliation City: Not reported Affiliation State: Not reported Affiliation Country: Not reported Affiliation Zip: Not reported

Distance

Elevation Site Database(s) EPA ID Number

INTERFACE ASSOCIATES INC (Continued)

S112908730

EDR ID Number

Affiliation Phone: (949) 448-7056

Affiliation Type Desc: Parent Corporation

Entity Name: INTERFACE ASSOCIATES INC

Entity Title: Not reported
Affiliation Address: Not reported
Affiliation City: Not reported
Affiliation State: Not reported
Affiliation Country: Not reported
Affiliation Zip: Not reported
Affiliation Phone: Not reported

Affiliation Type Desc: **Document Preparer Entity Name:** Kevin Ragsdale Entity Title: Not reported Affiliation Address: Not reported Affiliation City: Not reported Affiliation State: Not reported Affiliation Country: Not reported Affiliation Zip: Not reported Affiliation Phone: Not reported

Affiliation Type Desc: Environmental Contact

Entity Name: Kevin Ragsdale
Entity Title: Not reported
Affiliation Address: 27721 La Paz Road
Affiliation City: Laguna Niguel

Affiliation State: CA

Affiliation Country: Not reported Affiliation Zip: 92677
Affiliation Phone: Not reported

Affiliation Type Desc: CUPA District

Entity Name: Orange County Env Health

Entity Title: Not reported

Affiliation Address: 1241 East Dyer RoadSuite 120

Affiliation City: Santa Ana Affiliation State: CA

Affiliation Country: Not reported
Affiliation Zip: 92705-5611
Affiliation Phone: (714) 433-6000

Affiliation Type Desc: Legal Owner

Entity Name: Confluent Medical Technologies

Entity Title: Not reported
Affiliation Address: 27721 La Paz Road
Affiliation City: Laguna Niguel
Affiliation State: CA

Affiliation Country: United States
Affiliation Zip: 92677
Affiliation Phone: (949) 448-7056

Direction Distance

Elevation Site Database(s) EPA ID Number

D23 INTERFACE ASSOCIATES INC HAZNET S113110157

East 27752 EL LAZO

< 1/8 LAGUNA NIGUEL, CA 92677

0.022 mi.

114 ft. Site 2 of 18 in cluster D

Relative: HAZNET:

Lower Name: INTERFACE ASSOCIATES INC

Actual: Address: 27752 EL LAZO

155 ft. City, State, Zip: LAGUNA NIGUEL, CA 926773914

Year: 2012 GEPAID: CALO

GEPAID: CAL000218752
Contact: KEVIN RAGSDALE
Telephone: 9494487056
Mailing Name: Not reported

Mailing Address: 27721 LA PAZ ROAD STE A
Mailing City,St,Zip: LAGUNA NIGUEL, CA 926770000

Gen County: Orange TSD EPA ID: TXD077603371

TSD County: 99 Tons: 0.05

CA Waste Code: 352-Other organic solids

Method: H141-Storage, Bulking, And/Or Transfer Off Site--No Treatment/Reovery

(H010-H129) Or (H131-H135)

Facility County: Orange

Name: INTERFACE ASSOCIATES INC

Address: 27752 EL LAZO

City, State, Zip: LAGUNA NIGUEL, CA 926773914

Year: 2012

GEPAID: CAL000218752
Contact: KEVIN RAGSDALE
Telephone: 9494487056
Mailing Name: Not reported

Mailing Address: 27721 LA PAZ ROAD STE A
Mailing City,St,Zip: LAGUNA NIGUEL, CA 926770000

Gen County: Orange TSD EPA ID: TXD077603371

TSD County: 99 Tons: 0.05

CA Waste Code: 352-Other organic solids

Method: H141-Storage, Bulking, And/Or Transfer Off Site--No Treatment/Reovery

(H010-H129) Or (H131-H135)

Facility County: Orange

Name: INTERFACE ASSOCIATES INC

Address: 27752 EL LAZO

City, State, Zip: LAGUNA NIGUEL, CA 926773914

Year: 2012

GEPAID: CAL000218752
Contact: KEVIN RAGSDALE
Telephone: 9494487056
Mailing Name: Not reported

Mailing Address: 27721 LA PAZ ROAD STE A
Mailing City,St,Zip: LAGUNA NIGUEL, CA 926770000

Gen County: Orange
TSD EPA ID: CAT000613893
TSD County: Los Angeles

Tons: 0.5

EDR ID Number

N/A

Direction Distance

Elevation Site **EPA ID Number** Database(s)

INTERFACE ASSOCIATES INC (Continued)

S113110157

EDR ID Number

CA Waste Code: 223-Unspecified oil-containing waste

H141-Storage, Bulking, And/Or Transfer Off Site--No Treatment/Reovery Method:

(H010-H129) Or (H131-H135)

Facility County: Orange

INTERFACE ASSOCIATES INC Name:

Address: 27752 EL LAZO

City,State,Zip: LAGUNA NIGUEL, CA 926773914

Year: 2012

GEPAID: CAL000218752 Contact: **KEVIN RAGSDALE** 9494487056 Telephone: Mailing Name: Not reported

Mailing Address: 27721 LA PAZ ROAD STE A Mailing City, St, Zip: LAGUNA NIGUEL, CA 926770000

Gen County: Orange TSD EPA ID: CAT000613893 TSD County: Los Angeles

Tons:

CA Waste Code: 223-Unspecified oil-containing waste

H141-Storage, Bulking, And/Or Transfer Off Site--No Treatment/Reovery Method:

(H010-H129) Or (H131-H135)

Facility County: Orange

Name: INTERFACE ASSOCIATES INC

27752 EL LAZO Address:

City, State, Zip: LAGUNA NIGUEL, CA 926773914

Year: 2011

GEPAID: CAL000218752 KEVIN RAGSDALE Contact: Telephone: 9494487056 Mailing Name: Not reported

Mailing Address: 27721 LA PAZ ROAD STE A Mailing City, St, Zip: LAGUNA NIGUEL, CA 926770000

Gen County: Orange TSD EPA ID: CAT000613893 TSD County: Los Angeles

Tons:

223-Unspecified oil-containing waste CA Waste Code:

H141-Storage, Bulking, And/Or Transfer Off Site--No Treatment/Reovery Method:

(H010-H129) Or (H131-H135)

Facility County: Orange

> Click this hyperlink while viewing on your computer to access 42 additional CA HAZNET: record(s) in the EDR Site Report.

CERS HAZ WASTE D24 **INTERFACE ASSOCIATES INC** S123514570 **CERS** N/A

27722 EL LAZO East

< 1/8 LAGUNA NIGUEL, CA 92677

0.039 mi.

207 ft. Site 3 of 18 in cluster D CERS HAZ WASTE: Relative:

Lower Site ID: 376258 CERS ID: 10572409 Actual:

CERS Description: Hazardous Waste Generator 158 ft.

Evaluation:

Distance

Elevation Site Database(s) EPA ID Number

INTERFACE ASSOCIATES INC (Continued)

S123514570

EDR ID Number

Eval General Type: Other/Unknown Eval Date: 02-23-2015

Violations Found: No

Eval Type: Other, not routine, done by local agency

Eval Notes: esubmit and CERS review

Eval Division: Orange County Environmental Health

Eval Program: HMRRP Eval Source: CERS

Eval General Type: Other/Unknown Eval Date: 03-25-2017

Violations Found: No

Eval Type: Other, not routine, done by local agency
Eval Notes: Review of CERS accepted for 2017
Eval Division: Orange County Environmental Health

Eval Program: HMRRP Eval Source: CERS

Eval General Type: Other/Unknown Eval Date: 07-11-2016

Violations Found: No

Eval Type: Other, not routine, done by local agency

Eval Notes: File review. Spoke with Lucy Polk and Doug Ellincott regarding

name/owner change and haz mat disclosure

Eval Division: Orange County Environmental Health

Eval Program: HMRRP Eval Source: CERS

Eval General Type: Compliance Evaluation Inspection

Eval Date: 07-11-2016 Violations Found: No

Eval Type: Routine done by local agency

Eval Notes: Confluent Medical Technologies 27722 El Lazo Laguna Niguel, CA 92677

On site for initial hazardous materials and business emergency plan inspection. Observed the facility and inspected hazardous materials storage. The following hazardous materials were observed in amounts that exceed the required disclosure quantities: - 18 large nitrogen compressed gas cylinders (approximately 5400 cubic feet) - Approximately 200 gallons of new cutting coolant in the cutting machine reservoirs - Three 55 gallon drums of used cutting coolant This report serves as notice that the facility must submit the following documents electronically within 30 days of this report: - Business Emergency Plan - Hazardous Materials Chemical Inventory - Site Map The facility is respons ble for identifying all hazardous

materials, to include hazardous wastes, which are above the disclosure thresholds. If there is a change in the type or amount of chemicals

that are maintained on site, [Truncated]
Orange County Environmental Health

Eval Division: Orange Co Eval Program: HMRRP Eval Source: CERS

Eval General Type: Other/Unknown
Eval Date: 08-18-2016

Violations Found: No

Eval Type: Other, not routine, done by local agency

Eval Notes: Reviewed and declined submittal. Please address the following: Hazardous material inventory should be approximately 5400 cubic feet

Direction Distance Elevation

ation Site Database(s) EPA ID Number

INTERFACE ASSOCIATES INC (Continued)

S123514570

EDR ID Number

of compressed nitrogen gas, 200 gallons of new cutting coolant (reservoirs) and 165 gallons of waste coolant (55 gallon drums. Facility site map is missing site orientation (north arrow) and locations for emergency shut offs (electrical, water & natural gas), hazardous material/waste handling areas, employee evacuation/staging area, sewer/storm drains and spill kit/absorbent. * Also, if symbols are used for these locations, include a legend/key for the map.

Resubmit after modifications have been performed.

Eval Division: Orange County Environmental Health

Eval Program: HMRRP Eval Source: CERS

Eval General Type: Compliance Evaluation Inspection

Eval Date: 09-26-2013 Violations Found: No

Eval Type: Routine done by local agency

Eval Notes: Inspected perimeter of facility including the dumpster area.

Permission to inspect and take necessary photos granted by Lucy Polk.

Hazardous waste properly stored and identified. Manifests for

hazardous waste pickup reviewed on site. Hazardous waste emergency response sticker completed and posted on site. No violations noted at

this time.

Eval Division: Orange County Environmental Health

Eval Program: HW
Eval Source: CERS

Eval General Type: Compliance Evaluation Inspection

Eval Date: 09-26-2013

Violations Found: No

Eval Type: Routine done by local agency

Eval Notes: Interface Associates 27722 El Lazo Laguna Niguel, CA 92677 On site for

initial hazardous materials and business emergency plan inspection. Consent to enter, inspect, and take photographs was granted by Lucy Po k. Observed the facility and inspected hazardous materials storage. The following hazardous materials were observed in amounts that exceed

the required disclosure quantities: - Four 55 gallon drums of used cutting coolant - Eighteen 4' compressed gas cylinders of nitrogen This report serves as notice that the facility must submit the following documents electronically within 30 days of this report: - Business Emergency Plan - Hazardous Materials Chemical Inventory - Site Map The facility is respons ble for identifying all hazardous materials, to include hazardous wastes, which are above the disclosure thresholds. If there is a change in the type or amount of chemicals that are maintained on site, please submit revised documents

[Truncated]

Eval Division: Orange County Environmental Health

Eval Program: HMRRP Eval Source: CERS

Eval General Type: Compliance Evaluation Inspection

Eval Date: 10-23-2014

Violations Found: No

Eval Type: Routine done by local agency

Eval Notes: Inspected perimeter of facility including the dumpster area.

Permission to inspect granted by Lucy Polk. Hazardous waste properly stored, labeled and dated. Manifests for hazardous waste pickup reviewed on site. Hazardous waste emergency response plan completed

Distance

Elevation Site Database(s) EPA ID Number

INTERFACE ASSOCIATES INC (Continued)

S123514570

EDR ID Number

and posted on site. No violations noted at this time.

Eval Division: Orange County Environmental Health

Eval Program: HW
Eval Source: CERS

Eval General Type: Other/Unknown
Eval Date: 10-23-2014

Violations Found: No

Eval Type: Other, not routine, done by local agency

Eval Notes: On site for initial hazardous materials and business emergency plan

inspection. Observed the facility and inspected hazardous materials storage. The following hazardous materials were observed in amounts that exceed the required disclosure quantities: - Three 55 gallons drum of used cutting coolant. According to manifests, up to 275 gallons may be stored on site. - Approximately 25 nitrogen compressed gas cylinders This report serves as notice that the facility must submit the following documents electronically within 30 days of this report: - Business Emergency Plan - Hazardous Materials Chemical Inventory - Site Map The facility is respons ble for identifying all hazardous materials, to include hazardous wastes, which are above the

hazardous materials, to include hazardous wastes, which are above the disclosure thresholds. If there is a change in the type or amount of chemicals that are maintained on site, please submit revised documents (electronically) within 30 days of the change. The E-Submit portal for

submittal [Truncated]

Eval Division: Orange County Environmental Health

Eval Program: HMRRP Eval Source: CERS

Eval General Type: Other/Unknown
Eval Date: 03-04-2017

Violations Found: No

Eval Type: Other, not routine, done by local agency

Eval Notes: Review in CERS not accepted To change the name to Confluent, go to the

facility info and section and click edit, then go to the business

owner operator page and edit the name of the facility. It won't change on the file until you submit it and I approve it, so be aware it might

still look like Interface.

Eval Division: Orange County Environmental Health

Eval Program: HMRRP Eval Source: CERS

Eval General Type: Compliance Evaluation Inspection

Eval Date: 07-11-2016 Violations Found: No

Eval Type: Routine done by local agency

Eval Notes: Confluent Medical Technologies 27722 El Lazo Laguna Niguel, CA 92677

Inspected perimeter of facility including the dumpster area.

Permission to inspect granted by Lucy Polk (human resources director). Hazardous waste properly stored, labeled and dated. Documentation for hazardous waste pickup reviewed on site. Manifests available during the past three years. Hazardous waste contingency plan completed and

posted on site. No violations noted at this time.

Eval Division: Orange County Environmental Health

Eval Program: HW
Eval Source: CERS

Eval General Type: Other/Unknown

Direction Distance Elevation

on Site Database(s) EPA ID Number

INTERFACE ASSOCIATES INC (Continued)

S123514570

EDR ID Number

Eval Date: 09-19-2013

Violations Found: No

Eval Type: Other, not routine, done by local agency

Eval Notes: Contacts not available

Eval Division: Orange County Environmental Health

Eval Program: HW Eval Source: CERS

Eval General Type: Other/Unknown
Eval Date: 10-15-2016
Violations Found: No

Eval Type: Other, not routine, done by local agency

Eval Notes: CERS submittal declined. Review of submittal this date declined, make

the following changes and resubmit within 30 days; Previous info from Lance Malis indicates that the following needs to be disclosed. 5400 cubic feet of compressed nitrogen gas, 200 gallons of new cutting coolant (reservoirs) and 165 gallons of waste coolant (55 gallon drums). 1. on the Cimcool material, change the storage temperature to ambient 2. you have disclosed nitrogen twice, remove one of them. 3. on the Nitrogen you still have make the following changes; -complete all sections of the inventory location -pressure is above ambient -max daily from the inspection is 5400 cubic feet 4. Add the Cimcool waste, review of reports show you have 165 gallons of coolant waste. Ensure that the hazardous materials type is shown as "waste" and that the state waste code is 214 5. Facility site map is missing The following info; -site orientation (north arrow) and -locations for emergency

[Truncated]

Eval Division: Orange County Environmental Health

Eval Program: HMRRP Eval Source: CERS

Eval General Type: Other/Unknown
Eval Date: 11-12-2016
Violations Found: No

Eval Type: Other, not routine, done by local agency

Eval Notes: Review of CERS submittal. Accepted facility info (requested use of DBA

on identification name to avoid confusion) The submittal was declined this date, make the following changes and resubmit within 30 days; 1. on the Cimcool waste, -remove the reference to the reservoirs, the material in the machines is a mixture/material not a waste -make the chemical location the area in your building that the waste is stored, not your address 2. on the Nitrogen you still have make the following changes; -complete all sections of the inventory (trade secret, location, average daily amount, largest container, days onsite, 3. Add

the Cimcool material (in addition to the waste as a separate

disclosure), inspection showed that you have as much as 200 gallons of

new coolant in the machines.

Eval Division: Orange County Environmental Health

Eval Program: HMRRP Eval Source: CERS

Coordinates:

Site ID: 376258

Facility Name: INTERFACE ASSOCIATES INC

Env Int Type Code: HMBP
Program ID: 10572409
Coord Name: Not reported

Distance

Elevation Site Database(s) EPA ID Number

INTERFACE ASSOCIATES INC (Continued)

S123514570

EDR ID Number

Ref Point Type Desc: Center of a facility or station.

Latitude: 33.560420 Longitude: -117.709430

Affiliation:

Affiliation Type Desc: CUPA District

Entity Name: Orange County Env Health

Entity Title: Not reported

Affiliation Address: 1241 East Dyer RoadSuite 120

Affiliation City: Santa Ana Affiliation State: CA

Affiliation Country: Not reported
Affiliation Zip: 92705-5611
Affiliation Phone: (714) 433-6000

Affiliation Type Desc: Facility Mailing Address
Entity Name: Mailing Address
Entity Title: Not reported
Affiliation Address: 27721 La Paz Road
Affiliation City: Laguna Niguel

Affiliation State: CA

Affiliation Country:

Affiliation Zip:

Affiliation Phone:

Not reported

Not reported

Affiliation Type Desc: Legal Owner

Entity Name: DBA Confulent Medical

Entity Title: Not reported

Affiliation Address: 47533 Westinghouse Dr.

Affiliation City: Fremont
Affiliation State: CA

Affiliation Country: United States
Affiliation Zip: 94539

Affiliation Phone: (510) 683-2000

Affiliation Type Desc: Parent Corporation

Entity Name: INTERFACE ASSOCIATES INC

Entity Title: Not reported
Affiliation Address: Not reported
Affiliation City: Not reported
Affiliation State: Not reported
Affiliation Country: Not reported
Affiliation Zip: Not reported
Affiliation Phone: Not reported

Document Preparer Affiliation Type Desc: Entity Name: Kevin Ragsdale Entity Title: Not reported Affiliation Address: Not reported Affiliation City: Not reported Affiliation State: Not reported Affiliation Country: Not reported Not reported Affiliation Zip: Affiliation Phone: Not reported

Affiliation Type Desc: Operator

Entity Name: Confluent Medical Technologies

Direction Distance Elevation

on Site Database(s) EPA ID Number

INTERFACE ASSOCIATES INC (Continued)

S123514570

EDR ID Number

Entity Title: Not reported
Affiliation Address: Not reported
Affiliation City: Not reported
Affiliation State: Not reported
Affiliation Country: Not reported
Affiliation Zip: Not reported
Affiliation Phone: (949) 448-7056

Affiliation Type Desc: Environmental Contact
Entity Name: Kevin Ragsdale
Entity Title: Not reported
Affiliation Address: 27722 EL LAZO
Affiliation City: LAGUNA NIGUEL

Affiliation State: CA

Affiliation Country: Not reported
Affiliation Zip: 92677
Affiliation Phone: Not reported

Affiliation Type Desc: Identification Signer Entity Name: Kevin Ragsdale

Entity Title: Operations Manager Machine Shop

Affiliation Address:
Affiliation City:
Affiliation State:
Affiliation Country:
Affiliation Zip:
Affiliation Phone:
Not reported
Not reported
Not reported
Not reported

CERS:

Name: INTERFACE ASSOCIATES INC

Address: 27722 EL LAZO

City, State, Zip: LAGUNA NIGUEL, CA 92677

Site ID: 376258 CERS ID: 10572409

CERS Description: Chemical Storage Facilities

Evaluation:

Eval General Type: Other/Unknown Eval Date: 02-23-2015

Violations Found: No

Eval Type: Other, not routine, done by local agency

Eval Notes: esubmit and CERS review

Eval Division: Orange County Environmental Health

Eval Program: HMRRP Eval Source: CERS

Eval General Type: Other/Unknown Eval Date: 03-25-2017

Violations Found: No

Eval Type: Other, not routine, done by local agency
Eval Notes: Review of CERS accepted for 2017
Eval Division: Orange County Environmental Health

Eval Program: HMRRP Eval Source: CERS

Eval General Type: Other/Unknown

Direction Distance Elevation

tance EDR ID Number vation Site Database(s) EPA ID Number

INTERFACE ASSOCIATES INC (Continued)

S123514570

Eval Date: 07-11-2016

Violations Found: No

Eval Type: Other, not routine, done by local agency

Eval Notes: File review. Spoke with Lucy Polk and Doug Ellincott regarding

name/owner change and haz mat disclosure

Eval Division: Orange County Environmental Health

Eval Program: HMRRP Eval Source: CERS

Eval General Type: Compliance Evaluation Inspection

Eval Date: 07-11-2016

Violations Found: No

Eval Type: Routine done by local agency

Eval Notes: Confluent Medical Technologies 27722 El Lazo Laguna Niguel, CA 92677

On site for initial hazardous materials and business emergency plan inspection. Observed the facility and inspected hazardous materials storage. The following hazardous materials were observed in amounts that exceed the required disclosure quantities: - 18 large nitrogen compressed gas cylinders (approximately 5400 cubic feet) - Approximately 200 gallons of new cutting coolant in the cutting machine reservoirs - Three 55 gallon drums of used cutting coolant This report serves as notice that the facility must submit the following documents electronically within 30 days of this report: - Business Emergency Plan - Hazardous Materials Chemical Inventory - Site Map The facility is respons ble for identifying all hazardous materials, to include hazardous wastes, which are above the disclosure

thresholds. If there is a change in the type or amount of chemicals that are maintained on site, [Truncated]

Orange County Environmental Health

Eval Division: Orange (
Eval Program: HMRRP
Eval Source: CERS

Eval General Type: Other/Unknown
Eval Date: 08-18-2016

Violations Found: No

Eval Type: Other, not routine, done by local agency

Eval Notes: Reviewed and declined submittal. Please address the following:

Hazardous material inventory should be approximately 5400 cubic feet of compressed nitrogen gas, 200 gallons of new cutting coolant (reservoirs) and 165 gallons of waste coolant (55 gallon drums. Facility site map is missing site orientation (north arrow) and locations for emergency shut offs (electrical, water & natural gas), hazardous material/waste handling areas, employee evacuation/staging area, sewer/storm drains and spill kit/absorbent. * Also, if symbols are used for these locations, include a legend/key for the map.

Resubmit after modifications have been performed.

Eval Division: Orange County Environmental Health

Eval Program: HMRRP Eval Source: CERS

Eval General Type: Compliance Evaluation Inspection

Eval Date: 09-26-2013

Violations Found: No

Eval Type: Routine done by local agency

Eval Notes: Inspected perimeter of facility including the dumpster area.

Permission to inspect and take necessary photos granted by Lucy Polk.

Hazardous waste properly stored and identified. Manifests for

Distance

Elevation Site Database(s) EPA ID Number

INTERFACE ASSOCIATES INC (Continued)

S123514570

EDR ID Number

hazardous waste pickup reviewed on site. Hazardous waste emergency response sticker completed and posted on site. No violations noted at

this time.

Eval Division: Orange County Environmental Health

Eval Program: HW
Eval Source: CERS

Eval General Type: Compliance Evaluation Inspection

Eval Date: 09-26-2013

Violations Found: No

Eval Type: Routine done by local agency

Eval Notes: Interface Associates 27722 El Lazo Laguna Niguel, CA 92677 On site for

initial hazardous materials and business emergency plan inspection. Consent to enter, inspect, and take photographs was granted by Lucy Po k. Observed the facility and inspected hazardous materials storage. The following hazardous materials were observed in amounts that exceed

the required disclosure quantities: - Four 55 gallon drums of used cutting coolant - Eighteen 4' compressed gas cylinders of nitrogen This report serves as notice that the facility must submit the following documents electronically within 30 days of this report: - Business Emergency Plan - Hazardous Materials Chemical Inventory - Site Map The facility is respons ble for identifying all hazardous

materials, to include hazardous wastes, which are above the disclosure thresholds. If there is a change in the type or amount of chemicals that are maintained on site, please submit revised documents

[Truncated]

Eval Division: Orange County Environmental Health

Eval Program: HMRRP Eval Source: CERS

Eval General Type: Compliance Evaluation Inspection

Eval Date: 10-23-2014

Violations Found: No

Eval Type: Routine done by local agency

Eval Notes: Inspected perimeter of facility including the dumpster area.

Permission to inspect granted by Lucy Polk. Hazardous waste properly stored, labeled and dated. Manifests for hazardous waste pickup reviewed on site. Hazardous waste emergency response plan completed

and posted on site. No violations noted at this time.

Eval Division: Orange County Environmental Health

Eval Program: HW
Eval Source: CERS

Eval General Type: Other/Unknown Eval Date: 10-23-2014

Violations Found: No

Eval Type: Other, not routine, done by local agency

Eval Notes: On site for initial hazardous materials and business emergency plan

inspection. Observed the facility and inspected hazardous materials storage. The following hazardous materials were observed in amounts that exceed the required disclosure quantities: - Three 55 gallons drum of used cutting coolant. According to manifests, up to 275 gallons may be stored on site. - Approximately 25 nitrogen compressed gas cylinders This report serves as notice that the facility must submit the following documents electronically within 30 days of this report: - Business Emergency Plan - Hazardous Materials Chemical Inventory - Site Map The facility is respons ble for identifying all

Direction Distance

EDR ID Number Elevation Site **EPA ID Number** Database(s)

INTERFACE ASSOCIATES INC (Continued)

S123514570

hazardous materials, to include hazardous wastes, which are above the disclosure thresholds. If there is a change in the type or amount of chemicals that are maintained on site, please submit revised documents (electronically) within 30 days of the change. The E-Submit portal for

submittal [Truncated]

Eval Division: Orange County Environmental Health

HMRRP Eval Program: Eval Source: **CERS**

Eval General Type: Other/Unknown Eval Date: 03-04-2017

Violations Found: No

Eval Type: Other, not routine, done by local agency

Eval Notes: Review in CERS not accepted To change the name to Confluent, go to the

> facility info and section and click edit, then go to the business owner operator page and edit the name of the facility. It won't change on the file until you submit it and I approve it, so be aware it might

still look like Interface.

Eval Division: Orange County Environmental Health

Eval Program: **HMRRP** Eval Source: **CERS**

Eval General Type: Compliance Evaluation Inspection

Eval Date: 07-11-2016

Violations Found: No

Eval Type: Routine done by local agency

Eval Notes: Confluent Medical Technologies 27722 El Lazo Laguna Niguel, CA 92677

Inspected perimeter of facility including the dumpster area.

Permission to inspect granted by Lucy Polk (human resources director). Hazardous waste properly stored, labeled and dated. Documentation for hazardous waste pickup reviewed on site. Manifests available during the past three years. Hazardous waste contingency plan completed and

posted on site. No violations noted at this time.

Eval Division: Orange County Environmental Health

HW Eval Program: Eval Source: **CERS**

Eval General Type: Other/Unknown Eval Date: 09-19-2013 Violations Found: No

Eval Type: Other, not routine, done by local agency

Eval Notes: Contacts not available

Eval Division: Orange County Environmental Health

Eval Program: HW Eval Source: **CERS**

Eval General Type: Other/Unknown Eval Date: 10-15-2016

Violations Found: No

Eval Type: Other, not routine, done by local agency

Eval Notes: CERS submittal declined. Review of submittal this date declined, make

the following changes and resubmit within 30 days; Previous info from Lance Malis indicates that the following needs to be disclosed. 5400 cubic feet of compressed nitrogen gas, 200 gallons of new cutting coolant (reservoirs) and 165 gallons of waste coolant (55 gallon drums). 1. on the Cimcool material, change the storage temperature to ambient 2. you have disclosed nitrogen twice, remove one of them. 3.

Distance Elevation

Site Database(s) EPA ID Number

INTERFACE ASSOCIATES INC (Continued)

S123514570

EDR ID Number

on the Nitrogen you still have make the following changes; -complete all sections of the inventory location -pressure is above ambient -max daily from the inspection is 5400 cubic feet 4. Add the Cimcool waste, review of reports show you have 165 gallons of coolant waste. Ensure that the hazardous materials type is shown as "waste" and that the state waste code is 214 5. Facility site map is missing The following info; -site orientation (north arrow) and -locations for emergency

[Truncated]

Eval Division: Orange County Environmental Health

Eval Program: HMRRP Eval Source: CERS

Eval General Type: Other/Unknown
Eval Date: 11-12-2016
Violations Found: No.

Violations Found: No

Eval Type: Other, not routine, done by local agency

Eval Notes: Review of CERS submittal. Accepted facility info (requested use of DBA on identification name to avoid confusion) The submittal was declined

on the Cimcool waste, -remove the reference to the reservoirs, the material in the machines is a mixture/material not a waste -make the chemical location the area in your building that the waste is stored, not your address 2. on the Nitrogen you still have make the following changes; -complete all sections of the inventory (trade secret, location, average daily amount, largest container, days onsite, 3. Add the Cimcool material (in addition to the waste as a separate

disclosure), inspection showed that you have as much as 200 gallons of

new coolant in the machines.

Eval Division: Orange County Environmental Health

Eval Program: HMRRP Eval Source: CERS

Coordinates:

Site ID: 376258

Facility Name: INTERFACE ASSOCIATES INC

Env Int Type Code: HMBP
Program ID: 10572409
Coord Name: Not reported

Ref Point Type Desc: Center of a facility or station.

Latitude: 33.560420 Longitude: -117.709430

Affiliation:

Affiliation Type Desc: CUPA District

Entity Name: Orange County Env Health

Entity Title: Not reported

Affiliation Address: 1241 East Dyer RoadSuite 120

Affiliation City: Santa Ana Affiliation State: CA

Affiliation Country: Not reported
Affiliation Zip: 92705-5611
Affiliation Phone: (714) 433-6000

Affiliation Type Desc: Facility Mailing Address
Entity Name: Mailing Address
Entity Title: Not reported

Direction Distance Elevation

vation Site Database(s) EPA ID Number

INTERFACE ASSOCIATES INC (Continued)

S123514570

EDR ID Number

Affiliation Address: 27721 La Paz Road Affiliation City: Laguna Niguel

Affiliation State: CA

Affiliation Country: Not reported
Affiliation Zip: 92677
Affiliation Phone: Not reported

Affiliation Type Desc: Legal Owner

Entity Name: DBA Confulent Medical

Entity Title: Not reported

Affiliation Address: 47533 Westinghouse Dr.

Affiliation City: Fremont Affiliation State: CA

Affiliation Country: United States
Affiliation Zip: 94539

Affiliation Phone: (510) 683-2000

Affiliation Type Desc: Parent Corporation

Entity Name: INTERFACE ASSOCIATES INC

Entity Title:

Affiliation Address:

Affiliation City:

Affiliation State:

Affiliation Country:

Affiliation Country:

Affiliation Zip:

Affiliation Phone:

Not reported

Not reported

Not reported

Not reported

Not reported

Affiliation Type Desc: **Document Preparer Entity Name:** Kevin Ragsdale Entity Title: Not reported Affiliation Address: Not reported Affiliation City: Not reported Affiliation State: Not reported Affiliation Country: Not reported Not reported Affiliation Zip: Affiliation Phone: Not reported

Affiliation Type Desc: Operator

Entity Name: Confluent Medical Technologies

Entity Title: Not reported
Affiliation Address: Not reported
Affiliation City: Not reported
Affiliation State: Not reported
Affiliation Country: Not reported
Affiliation Zip: Not reported
Affiliation Phone: (949) 448-7056

Affiliation Type Desc: Environmental Contact

Entity Name: Kevin Ragsdale
Entity Title: Not reported
Affiliation Address: 27722 EL LAZO
Affiliation City: LAGUNA NIGUEL

Affiliation State: CA

Affiliation Country: Not reported Affiliation Zip: 92677
Affiliation Phone: Not reported

Direction Distance

Elevation Site Database(s) **EPA ID Number**

INTERFACE ASSOCIATES INC (Continued)

S123514570

EDR ID Number

Affiliation Type Desc: Identification Signer **Entity Name:** Kevin Ragsdale

Entity Title: Operations Manager Machine Shop

Affiliation Address: Not reported Affiliation City: Not reported Not reported Affiliation State: Affiliation Country: Not reported Affiliation Zip: Not reported Affiliation Phone: Not reported

D25 INTERFACE CATHETER SOLUTIONS DBA CONFLUENT MEDICAL RCRA NonGen / NLR 1024855701 CAL000418716

East 27722 EL LAZO

< 1/8 LAGUNA NIGUEL, CA 92677

0.039 mi.

Site 4 of 18 in cluster D 207 ft. Relative: RCRA NonGen / NLR:

Lower Date form received by agency:07/07/2016

INTERFACE CATHETER SOLUTIONS DBA CONFLUENT MEDICAL TECHNOLOGIES Facility name: Actual:

27722 EL LAZO Facility address: 158 ft.

LAGUNA NIGUEL, CA 92677-3914

EPA ID: CAL000418716 27721 LA PAZ RD Mailing address:

LAGUNA NIGUEL, CA 92677

Contact: KEVIN RAGSDALE Contact address: 27721 LA PAZ RD

LAGUNA NIGUEL, CA 92677

Contact country: Not reported 949-448-7056 Contact telephone:

Contact email: KEVIN.RAGSDALE@CONFLUENTMEDICAL.COM

EPA Region: 09

Classification: Non-Generator

Description: Handler: Non-Generators do not presently generate hazardous waste

Owner/Operator Summary:

NITINOL DEVICES AND COMPONENTS INC Owner/operator name:

Owner/operator address: 47533 WESTINGHOUSE DR

FREMONT, CA 94539

Owner/operator country: Not reported Owner/operator telephone: 510-683-2000 Owner/operator email: Not reported Not reported Owner/operator fax: Not reported Owner/operator extension: Legal status: Other Owner/Operator Type: Owner Owner/Op start date: Not reported Owner/Op end date: Not reported

Owner/operator name: KEVIN RAGSDALE Owner/operator address: 27721 LA PAZ RD

LAGUNA NIGUEL, CA 92677

Owner/operator country: Not reported Owner/operator telephone: 949-448-7056 Owner/operator email: Not reported Owner/operator fax: Not reported Not reported Owner/operator extension:

Direction Distance

Distance Elevation Site EDR ID Number

Database(s) EPA ID Number

INTERFACE CATHETER SOLUTIONS DBA CONFLUENT MEDICAL TECHNOLOG (Continued)

1024855701

HAZNET

S123618269

N/A

Legal status: Other
Owner/Operator Type: Operator
Owner/Op start date: Not reported
Owner/Op end date: Not reported

Handler Activities Summary:

U.S. importer of hazardous waste: Mixed waste (haz. and radioactive): No Recycler of hazardous waste: No Transporter of hazardous waste: Yes Treater, storer or disposer of HW: No Underground injection activity: Nο On-site burner exemption: No Furnace exemption: No Used oil fuel burner: No Used oil processor: No User oil refiner: No Used oil fuel marketer to burner: No Used oil Specification marketer: No Used oil transfer facility: No Used oil transporter: Nο

Violation Status: No violations found

D26 AMORPHOUS TECHNOGIES INT'L

East 27722 EL LAZO ROAD < 1/8 LAGUNA NIGUEL, CA 92656

0.039 mi.

207 ft. Site 5 of 18 in cluster D

Relative: HAZNET: Lower Name:

Lower Name: AMORPHOUS TECHNOGIES INT'L

Actual: Address: 27722 EL LAZO ROAD

158 ft. City, State, Zip: LAGUNA NIGUEL, CA 926560000

Year: 2001

GEPAID: CAL000106906 Contact: GERALD CROOPNICK

Telephone: 9496431700
Mailing Name: Not reported
Mailing Address: 27722 EL LAZO

Mailing City, St, Zip: LAGUNA NIGUEL, CA 926770000

Gen County: Orange
TSD EPA ID: CAD008364432
TSD County: Los Angeles
Tons: 0.0033

CA Waste Code: 331-Off-specification, aged or surplus organics

Method: D81-Disposal, Land Application

Facility County: Orange

Name: AMORPHOUS TECHNOGIES INT'L

Address: 27722 EL LAZO ROAD

City, State, Zip: LAGUNA NIGUEL, CA 926560000

Year: 2001

GEPAID: CAL000106906 Contact: GERALD CROOPNICK

Telephone: 9496431700
Mailing Name: Not reported
Mailing Address: 27722 EL LAZO

Direction
Distance

Elevation Site Database(s) EPA ID Number

AMORPHOUS TECHNOGIES INT'L (Continued)

Mailing City, St, Zip: LAGUNA NIGUEL, CA 926770000

Gen County: Orange
TSD EPA ID: CAD008364432
TSD County: Los Angeles
Tons: 0.0075

CA Waste Code: 181-Other inorganic solid waste Method: D81-Disposal, Land Application

Facility County: Orange

Name: AMORPHOUS TECHNOGIES INT'L

Address: 27722 EL LAZO ROAD

City, State, Zip: LAGUNA NIGUEL, CA 926560000

Year: 2001

GEPAID: CAL000106906 Contact: GERALD CROOPNICK

Telephone: 9496431700
Mailing Name: Not reported
Mailing Address: 27722 EL LAZO

Mailing City,St,Zip: LAGUNA NIGUEL, CA 926770000

 Gen County:
 Orange

 TSD EPA ID:
 CAD008364432

 TSD County:
 Los Angeles

 Tons:
 0.0025

CA Waste Code: 181-Other inorganic solid waste

Method: -Facility County: Orange

Name: AMORPHOUS TECHNOGIES INT'L

Address: 27722 EL LAZO ROAD

City, State, Zip: LAGUNA NIGUEL, CA 926560000

Year: 2001

GEPAID: CAL000106906
Contact: GERALD CROOPNICK

Telephone: 9496431700
Mailing Name: Not reported
Mailing Address: 27722 EL LAZO

Mailing City,St,Zip: LAGUNA NIGUEL, CA 926770000

Gen County: Orange
TSD EPA ID: CAD008364432
TSD County: Los Angeles
Tons: 0.0033

CA Waste Code: 331-Off-specification, aged or surplus organics

Method: D81-Disposal, Land Application

Facility County: Orange

Name: AMORPHOUS TECHNOGIES INT'L

Address: 27722 EL LAZO ROAD

City, State, Zip: LAGUNA NIGUEL, CA 926560000

Year: 2001

GEPAID: CAL000106906
Contact: GERALD CROOPNICK

Telephone: 9496431700
Mailing Name: Not reported
Mailing Address: 27722 EL LAZO

Mailing City, St, Zip: LAGUNA NIGUEL, CA 926770000

Gen County: Orange
TSD EPA ID: CAD008364432

TC5739100.2s Page 123

EDR ID Number

S123618269

Direction Distance

EDR ID Number Elevation Site Database(s) **EPA ID Number**

AMORPHOUS TECHNOGIES INT'L (Continued)

S123618269

TSD County: Los Angeles 0.0075 Tons:

CA Waste Code: 181-Other inorganic solid waste Method: D81-Disposal, Land Application

Facility County:

Click this hyperlink while viewing on your computer to access 7 additional CA HAZNET: record(s) in the EDR Site Report.

INTERFACE CATHETER SOLUTIONS **D27**

East 27722 EL LAZO RD. RCRA NonGen / NLR 1024829694

CAL000363371

< 1/8 **LAGUNA NIGUEL, CA 92677**

0.039 mi.

Relative:

207 ft. Site 6 of 18 in cluster D

Lower Date form received by agency:04/28/2011

RCRA NonGen / NLR:

Facility name: INTERFACE CATHETER SOLUTIONS Actual:

158 ft. Facility address: 27722 EL LAZO RD.

LAGUNA NIGUEL, CA 92677-3914

EPA ID: CAL000363371

Mailing address: 27721 LA PAZ RD STE A

LAGUNA NIGUEL, CA 92677-3949

KEVIN RAGSDALE Contact: Contact address: 27721 LA PAZ ROAD

LAGUNA NIGUEL. CA 92677

Contact country: Not reported Contact telephone: 949-448-7056

KEVIN.RAGSDALE@CONFLUENTMEDICAL.COM Contact email:

EPA Region: 09

Classification: Non-Generator

Description: Handler: Non-Generators do not presently generate hazardous waste

Owner/Operator Summary:

Owner/operator name: NITINOL DEVICES AND COMPONENTS INC.

Owner/operator address: 47533 WESTINGHOUSE DR.

FREMONT, CA 94539

Owner/operator country: Not reported 510-683-2000 Owner/operator telephone: Owner/operator email: Not reported Owner/operator fax: Not reported Owner/operator extension: Not reported Legal status: Other

Owner/Operator Type: Owner Owner/Op start date: Not reported Owner/Op end date: Not reported

KEVIN RAGSDALE Owner/operator name: Owner/operator address: 27721 LA PAZ ROAD LAGUNA NIGUEL, CA 92677

Owner/operator country: Not reported Owner/operator telephone: 949-448-7056 Owner/operator email: Not reported Owner/operator fax: Not reported Owner/operator extension: Not reported Legal status: Other Owner/Operator Type: Operator

Direction Distance

EDR ID Number Elevation Site Database(s) **EPA ID Number**

INTERFACE CATHETER SOLUTIONS (Continued)

1024829694

FINDS

ECHO

1024634418

N/A

Owner/Op start date: Not reported Owner/Op end date: Not reported

Handler Activities Summary:

U.S. importer of hazardous waste: Mixed waste (haz. and radioactive): No Recycler of hazardous waste: No Transporter of hazardous waste: Yes Treater, storer or disposer of HW: No Underground injection activity: No On-site burner exemption: No Furnace exemption: Nο Used oil fuel burner: No Used oil processor: No User oil refiner: No Used oil fuel marketer to burner: No Used oil Specification marketer: No Used oil transfer facility: No Used oil transporter: No

Violation Status: No violations found

INTERFACE CATHETER SOLUTIONS DBA CONFLUENT MEDICAL D28

27722 EL LAZO **East**

LAGUNA NIGUEL, CA 92677 < 1/8

0.039 mi.

207 ft. Site 7 of 18 in cluster D

Relative: FINDS:

Lower

Registry ID: 110070422805 Actual:

158 ft.

Environmental Interest/Information System

RCRAInfo is a national information system that supports the Resource Conservation and Recovery Act (RCRA) program through the tracking of events and activities related to facilities that generate, transport, and treat, store, or dispose of hazardous waste. RCRAInfo allows RCRA program staff to track the notification, permit, compliance, and

corrective action activities required under RCRA.

additional FINDS: detail in the EDR Site Report.

Click this hyperlink while viewing on your computer to access

ECHO:

Envid: 1024634418 Registry ID: 110070422805

DFR URL: http://echo.epa.gov/detailed-facility-report?fid=110070422805

Direction Distance

Elevation Site **EPA ID Number** Database(s)

D29 INTERFACE CATHETER SOLUTIONS HAZNET S123627916 N/A

East 27722 EL LAZO

LAGUNA NIGUEL, CA 92677 < 1/8

0.039 mi.

207 ft. Site 8 of 18 in cluster D

Relative: HAZNET:

Lower INTERFACE CATHETER SOLUTIONS Name:

Address: 27722 EL LAZO RD. Actual:

City,State,Zip: LAGUNA NIGUEL, CA 926773914 158 ft.

Year: 2016

> GEPAID: CAL000363371 Contact: **KEVIN RAGSDALE** Telephone: 9494487056 Mailing Name: Not reported

Mailing Address: 27721 LA PAZ RD STE A Mailing City, St, Zip: LAGUNA NIGUEL, CA 926773949

Gen County: Orange TSD EPA ID: CAD044429835 TSD County: Los Angeles Tons: 0.95

CA Waste Code: 222-Oil/water separation sludge

H141-Storage, Bulking, And/Or Transfer Off Site--No Treatment/Reovery Method:

(H010-H129) Or (H131-H135)

Facility County: Orange

INTERFACE CATHETER SOLUTIONS Name:

27722 EL LAZO RD. Address:

City, State, Zip: LAGUNA NIGUEL, CA 926773914

Year: 2016

GEPAID: CAL000363371 KEVIN RAGSDALE Contact: Telephone: 9494487056 Mailing Name: Not reported

Mailing Address: 27721 LA PAZ RD STE A Mailing City, St, Zip: LAGUNA NIGUEL, CA 926773949

Gen County: Orange TSD EPA ID: CAD044429835 TSD County: Los Angeles

Tons: 0.35

CA Waste Code: 352-Other organic solids

Method: H141-Storage, Bulking, And/Or Transfer Off Site--No Treatment/Reovery

(H010-H129) Or (H131-H135)

Facility County: Orange

Name: INTERFACE CATHETER SOLUTIONS

27722 EL LAZO RD. Address:

City, State, Zip: LAGUNA NIGUEL, CA 926773914

2016 Year:

GEPAID: CAL000363371 Contact: KEVIN RAGSDALE 9494487056 Telephone: Mailing Name: Not reported

Mailing Address: 27721 LA PAZ RD STE A Mailing City, St, Zip: LAGUNA NIGUEL, CA 926773949

Gen County: Orange TSD EPA ID: CAD044429835 Los Angeles TSD County:

Tons: 0.35 **EDR ID Number**

Direction Distance

EDR ID Number Elevation Site **EPA ID Number** Database(s)

INTERFACE CATHETER SOLUTIONS (Continued)

CA Waste Code: 352-Other organic solids

H141-Storage, Bulking, And/Or Transfer Off Site--No Treatment/Reovery Method:

(H010-H129) Or (H131-H135)

Facility County: Orange

INTERFACE CATHETER SOLUTIONS Name:

27722 EL LAZO RD. Address:

City,State,Zip: LAGUNA NIGUEL, CA 926773914

Year: 2016

GEPAID: CAL000363371 **KEVIN RAGSDALE** Contact: Telephone: 9494487056 Mailing Name: Not reported

Mailing Address: 27721 LA PAZ RD STE A Mailing City, St, Zip: LAGUNA NIGUEL, CA 926773949

Gen County: Orange TSD EPA ID: CAD044429835 TSD County: Los Angeles

Tons: 0.95

CA Waste Code: 222-Oil/water separation sludge

H141-Storage, Bulking, And/Or Transfer Off Site--No Treatment/Reovery Method:

(H010-H129) Or (H131-H135)

Facility County: Orange

Name: INTERFACE CATHETER SOLUTIONS

27722 EL LAZO RD. Address:

City, State, Zip: LAGUNA NIGUEL, CA 926773914

Year: 2015

GEPAID: CAL000363371

LUCY POLK, DIRECTOR HR Contact:

Telephone: 9494487056 Mailing Name: Not reported

Mailing Address: 27721 LA PAZ RD STE A Mailing City, St, Zip: LAGUNA NIGUEL, CA 926773949

Gen County: Orange TSD EPA ID: CAD044429835 Los Angeles TSD County:

Tons: 0.45

CA Waste Code: 352-Other organic solids

Method: H141-Storage, Bulking, And/Or Transfer Off Site--No Treatment/Reovery

(H010-H129) Or (H131-H135)

Facility County: Orange

> Click this hyperlink while viewing on your computer to access 43 additional CA HAZNET: record(s) in the EDR Site Report.

D30 INTERFACE CATHETER SOLUTIONS **East** 27722 EL LAZO RD.

< 1/8 LAGUNA NIGUEL, CA 92677

0.039 mi.

Site 9 of 18 in cluster D 207 ft.

FINDS: Relative:

Lower

Registry ID: 110070476658 Actual:

158 ft.

Environmental Interest/Information System

RCRAInfo is a national information system that supports the Resource

1024688264

N/A

FINDS

ECHO

S123627916

Direction Distance

Distance EDR ID Number Elevation Site EDR ID Number Database(s) EPA ID Number

INTERFACE CATHETER SOLUTIONS (Continued)

1024688264

Conservation and Recovery Act (RCRA) program through the tracking of events and activities related to facilities that generate, transport, and treat, store, or dispose of hazardous waste. RCRAInfo allows RCRA program staff to track the notification, permit, compliance, and corrective action activities required under RCRA.

<u>Click this hyperlink</u> while viewing on your computer to access additional FINDS: detail in the EDR Site Report.

ECHO:

Envid: 1024688264 Registry ID: 110070476658

DFR URL: http://echo.epa.gov/detailed-facility-report?fid=110070476658

D31 INTERFACE CATHETER SOLUTIONS DBA CONFLUENT MEDICAL HAZNET S121020536
East 27722 EL LAZO N/A

East 27722 EL LAZO < 1/8 LAGUNA NIGUEL, CA 92677

0.039 mi.

207 ft. Site 10 of 18 in cluster D

Relative: HAZNET:

Lower Name: INTERFACE CATHETER SOLUTIONS DBA CONFLUENT MEDICAL TECHNOLOGIES

Actual: Address: 27722 EL LAZO

158 ft. City, State, Zip: LAGUNA NIGUEL, CA 926773914

Year: 2017

GEPAID: CAL000418716
Contact: KEVIN RAGSDALE
Telephone: 9494487056
Mailing Name: Not reported
Mailing Address: 27721 LA PAZ RD

Mailing City, St, Zip: LAGUNA NIGUEL, CA 92677

Gen County: Orange TSD EPA ID: CAD980675276

TSD County: Kern Tons: 0.1

CA Waste Code: 352-Other organic solids

Method: H132-Landfill Or Surface Impoundment That Will Be Closed As Landfill(

To Include On-Site Treatment And/Or Stabilization)

Facility County: Orange

Name: INTERFACE CATHETER SOLUTIONS DBA CONFLUENT MEDICAL TECHNOLOGIES

Address: 27722 EL LAZO

City, State, Zip: LAGUNA NIGUEL, CA 926773914

Year: 2017

GEPAID: CAL000418716
Contact: KEVIN RAGSDALE
Telephone: 9494487056
Mailing Name: Not reported
Mailing Address: 27721 LA PAZ RD

Mailing City, St, Zip: LAGUNA NIGUEL, CA 92677

Gen County: Orange
TSD EPA ID: CAD044429835
TSD County: Los Angeles

Tons: 0.3

CA Waste Code: 222-Oil/water separation sludge

Method: H141-Storage, Bulking, And/Or Transfer Off Site--No Treatment/Reovery

Direction Distance

EDR ID Number Elevation Site **EPA ID Number** Database(s)

INTERFACE CATHETER SOLUTIONS DBA CONFLUENT MEDICAL TECHNOLOG (Continued) S121020536

(H010-H129) Or (H131-H135)

Facility County: Orange

INTERFACE CATHETER SOLUTIONS DBA CONFLUENT MEDICAL TECHNOLOGIES Name:

Address: 27722 EL LAZO

City, State, Zip: LAGUNA NIGUEL, CA 926773914

Year: 2017

GEPAID: CAL000418716 **KEVIN RAGSDALE** Contact: Telephone: 9494487056 Mailing Name: Not reported Mailing Address: 27721 LA PAZ RD

Mailing City,St,Zip: LAGUNA NIGUEL, CA 92677

Gen County: Orange TSD EPA ID: CAD980675276

TSD County: Kern Tons: 0.7

CA Waste Code: 222-Oil/water separation sludge

Method: H132-Landfill Or Surface Impoundment That Will Be Closed As Landfill(

To Include On-Site Treatment And/Or Stabilization)

Facility County: Orange

INTERFACE CATHETER SOLUTIONS DBA CONFLUENT MEDICAL TECHNOLOGIES Name:

Address: 27722 EL LAZO

City,State,Zip: LAGUNA NIGUEL, CA 926773914

Year: 2017

GEPAID: CAL000418716 Contact: **KEVIN RAGSDALE** Telephone: 9494487056 Mailing Name: Not reported Mailing Address: 27721 LA PAZ RD

Mailing City, St, Zip: LAGUNA NIGUEL, CA 92677

Gen County: Orange TSD EPA ID: CAD044429835 TSD County: Los Angeles 0.575 Tons:

CA Waste Code: 352-Other organic solids

Method: H141-Storage, Bulking, And/Or Transfer Off Site--No Treatment/Reovery

(H010-H129) Or (H131-H135)

Orange Facility County:

INTERFACE CATHETER SOLUTIONS DBA CONFLUENT MEDICAL TECHNOLOGIES Name:

Address: 27722 EL LAZO

City, State, Zip: LAGUNA NIGUEL, CA 926773914

Year: 2017

GEPAID: CAL000418716 Contact: **KEVIN RAGSDALE** Telephone: 9494487056 Mailing Name: Not reported Mailing Address: 27721 LA PAZ RD

Mailing City, St, Zip: LAGUNA NIGUEL, CA 92677

Gen County: Orange CAD044429835 TSD EPA ID: TSD County: Los Angeles Tons: 0.575

CA Waste Code: 352-Other organic solids

Method: H141-Storage, Bulking, And/Or Transfer Off Site--No Treatment/Reovery

Direction Distance

EDR ID Number Elevation Site **EPA ID Number** Database(s)

INTERFACE CATHETER SOLUTIONS DBA CONFLUENT MEDICAL TECHNOLOG (Continued) S121020536

(H010-H129) Or (H131-H135)

Facility County: Orange

> Click this hyperlink while viewing on your computer to access 7 additional CA HAZNET: record(s) in the EDR Site Report.

D32 **MINUTEMAN PRESS HAZNET** S117297509

ESE 24051 SHELLEY RD N/A

LAGUNA NIGUEL, CA 92677 < 1/8

0.045 mi.

236 ft. Site 11 of 18 in cluster D

Relative: HAZNET:

Lower MINUTEMAN PRESS Name: Address: 24051 SHELLEY RD Actual:

City,State,Zip: LAGUNA NIGUEL, CA 926773912 155 ft.

> Year: 2013

GEPAID: CAC002738673 Contact: AL SOLEY 9498318211 Telephone: Mailing Name: Not reported Mailing Address: 24051 SHELLEY RD

Mailing City, St, Zip: LAGUNA NIGUEL, CA 926773912

Gen County: Orange TSD EPA ID: NVT330010000

TSD County: 99 0.1251 Tons:

CA Waste Code: 141-Off-specification, aged or surplus inorganics

H039-Other Recovery Of Reclamation For Reuse Including Acid Method:

Regeneration, Organics Recovery Ect

Facility County: Orange

MINUTEMAN PRESS Name: Address: 24051 SHELLEY RD

City,State,Zip: LAGUNA NIGUEL, CA 926773912

Year: 2013 GEPAID: CAC002738673 Contact: AL SOLEY Telephone: 9498318211 Mailing Name: Not reported Mailing Address: 24051 SHELLEY RD

Mailing City, St, Zip: LAGUNA NIGUEL, CA 926773912

Gen County: Orange TSD EPA ID: AZR000501510

TSD County: 99 Tons: 0.1251

CA Waste Code: 141-Off-specification, aged or surplus inorganics

H141-Storage, Bulking, And/Or Transfer Off Site--No Treatment/Reovery Method:

(H010-H129) Or (H131-H135)

Facility County: Orange

Name: MINUTEMAN PRESS Address: 24051 SHELLEY RD

LAGUNA NIGUEL, CA 926773912 City, State, Zip:

Year: 2013

GEPAID: CAC002738673 AL SOLEY Contact: Telephone: 9498318211

Direction Distance

EDR ID Number Elevation Site Database(s) **EPA ID Number**

MINUTEMAN PRESS (Continued)

S117297509

Not reported Mailing Name:

24051 SHELLEY RD Mailing Address:

Mailing City,St,Zip: LAGUNA NIGUEL, CA 926773912

Gen County: Orange NVT330010000 TSD EPA ID:

TSD County: 99 Tons: 0.1251

CA Waste Code: 141-Off-specification, aged or surplus inorganics

H039-Other Recovery Of Reclamation For Reuse Including Acid Method:

Regeneration, Organics Recovery Ect

Facility County: Orange

MINUTEMAN PRESS Name: Address: 24051 SHELLEY RD

City,State,Zip: LAGUNA NIGUEL, CA 926773912

Year: 2013

GEPAID: CAC002738673 AL SOLEY Contact: Telephone: 9498318211 Mailing Name: Not reported

Mailing Address: 24051 SHELLEY RD

LAGUNA NIGUEL, CA 926773912 Mailing City, St, Zip:

Gen County: Orange

TSD EPA ID: AZR000501510

TSD County: 99 Tons: 0.1251

CA Waste Code: 141-Off-specification, aged or surplus inorganics

Method: H141-Storage, Bulking, And/Or Transfer Off Site--No Treatment/Reovery

(H010-H129) Or (H131-H135)

Facility County: Orange

E33 24-HOUR FITNESS/ CLUB #862 **FINDS** 1023240549

27921 S LA PAZ RD SSE

< 1/8 LAGUNA NIGUEL, CA 92677

0.047 mi.

249 ft. Site 1 of 31 in cluster E

FINDS: Relative:

Lower

110065284132 Registry ID:

Actual: 155 ft.

Environmental Interest/Information System

STATE MASTER

Click this hyperlink while viewing on your computer to access

additional FINDS: detail in the EDR Site Report.

N/A

Direction

Distance

EDR ID Number

Elevation Site

Database(s) EPA ID Number

E34 24-HOUR FITNESS/ CLUB #862 CERS S123535442

SSE 27921 S LA PAZ RD

< 1/8 LAGUNA NIGUEL, CA 92677

0.047 mi.

249 ft. Site 2 of 31 in cluster E

Relative: CERS: Lower Name

Name: 24-HOUR FITNESS/ CLUB #862 Address: 27921 S LA PAZ RD

Actual: Address: City,State,Zip:

 City, State, Zip:
 LAGUNA NIGUEL, CA 92677

 Site ID:
 87176

 CERS ID:
 10564345

CERS Description: Chemical Storage Facilities

Violations:

Site ID: 87176

Site Name: 24-HOUR FITNESS/ CLUB #862

Violation Date: 10-08-2014

Citation: HSC 6.95 25508(a)(1) - California Health and Safety Code, Chapter

6.95, Section(s) 25508(a)(1)

Violation Description: Failure to complete and electronically submit hazardous material

inventory information for all reportable hazardous materials on site

at or above reportable quantities.

Violation Notes: Returned to compliance on 11/07/2014.
Violation Division: Orange County Environmental Health

Violation Program: HMRRP Violation Source: CERS

Site ID: 87176

Site Name: 24-HOUR FITNESS/ CLUB #862

Violation Date: 10-08-2014

Citation: HSC 6.95 25508(d) - California Health and Safety Code, Chapter 6.95,

Section(s) 25508(d)

Violation Description: Failure to complete and/or electronically submit a business plan when

storing/handling a hazardous material at or above reportable

quantities.

Violation Notes: Returned to compliance on 11/07/2014.
Violation Division: Orange County Environmental Health

Violation Program: HMRRP
Violation Source: CERS

Site ID: 87176

Site Name: 24-HOUR FITNESS/ CLUB #862

Violation Date: 05-29-2018

Citation: HSC 6.95 25505(a)(4) - California Health and Safety Code, Chapter

6.95, Section(s) 25505(a)(4)

Violation Description: Failure to provide initial and annual training to all employees in

safety procedures in the event of a release or threatened release of a hazardous material or failure to document and maintain training

records for a minimum of three years.

Violation Notes: Returned to compliance on 06/06/2018. OBSERVATION: INITIAL / ANNUAL

 $training \ documentation \ for \ all \ applicable \ employees \ was \ not \ available.$

CORRECTIVE ACTION: Submit documentation to the CUPA demonstrating that

employees have received training on safe handling of hazardous materials and the Emergency Response Plan. Submit proof of training in

the form of a log or printout showing that all site staff have

recieved business emergency plan and hazardous materials training within the last year. Submit within 30 days to abate the violation.

Violation Division: Orange County Environmental Health

Violation Program: HMRRP

N/A

Direction
Distance
Elevation

tance EDR ID Number vation Site Database(s) EPA ID Number

24-HOUR FITNESS/ CLUB #862 (Continued)

S123535442

Violation Source: CERS

Site ID: 87176

Site Name: 24-HOUR FITNESS/ CLUB #862

Violation Date: 05-29-2018

Citation: HSC 6.95 25508(a)(1) - California Health and Safety Code, Chapter

6.95, Section(s) 25508(a)(1)

Violation Description: Failure to complete and electronically submit a site map with all

required content.

Violation Notes: Returned to compliance on 06/06/2018. OBSERVATION: The annotated site

map submitted to the CUPA is not legible and does not include all

required elements. CORRECTIVE ACTION: Revise the annotated Site Map to

include all required content and submit electronically in the

California Environmental Reporting System (CERS). Submit within 30

days to abate the violation.

Violation Division: Orange County Environmental Health

Violation Program: HMRRP Violation Source: CERS

Site ID: 87176

Site Name: 24-HOUR FITNESS/ CLUB #862

Violation Date: 05-29-2018

Citation: HSC 6.95 25508(a)(1) - California Health and Safety Code, Chapter

6.95, Section(s) 25508(a)(1)

Violation Description: Failure to complete and electronically submit hazardous material

inventory information for all reportable hazardous materials on site

at or above reportable quantities.

Violation Notes: Returned to compliance on 06/06/2018. OBSERVATION: The facility has

not submitted the Hazardous Materials Inventory Chemical Description

page for -see CERS comments- to the CUPA. CORRECTIVE ACTION: Complete

and submit the Hazardous Materials Inventory Chemical Description page

for all materials listed above electronically in the California

Environmental Reporting System (CERS). Submit within 30 days to abate the violation. **2. on the Sodium hypochlorite, make it a mixture with 13% sodium hypochlorite, make the largest container 200 gallons, the max daily 320 gallons 3. remove the hypochloric acid calcium salt, they no longer store disclosable levels of this material. 4. on the Hydrochloric acid, make the material a mixture with 32% HCL in the

mixture components-make the max daily 50 gallons

Violation Division: Orange County Environmental Health

Violation Program: HMRRP Violation Source: CERS

Evaluation:

Eval General Type: Compliance Evaluation Inspection

Eval Date: 05-25-2018 Violations Found: Yes

Eval Type: Routine done by local agency

Eval Notes: emailed report to Charity Onyegbule, and CERS contact

Eval Division: Orange County Environmental Health

Eval Program: HMRRP Eval Source: CERS

Eval General Type: Other/Unknown Eval Date: 06-06-2018

Violations Found: No

Eval Type: Other, not routine, done by local agency

Distance

Elevation Site Database(s) EPA ID Number

24-HOUR FITNESS/ CLUB #862 (Continued)

S123535442

EDR ID Number

Eval Notes: 2018 HMBEP Annual Certification Approval. The following documents were

received and ACCEPTED on CERS: Business Activities, Business Ownership

Information, Chemical Inventory, Facility Site Map, Emergency Plan.

All violations abated this date.

Eval Division: Orange County Environmental Health

Eval Program: HMRRP Eval Source: CERS

Eval General Type: Other/Unknown
Eval Date: 10-08-2014
Violations Found: Yes

Eval Type: Other, not routine, done by local agency

Eval Notes: Orange County Environmental Health as the Certified Unified Program

Agency (OC CUPA) is the administrating agency for the Hazardous Materials Disclosure and Business Emergency Plan programs (HMD/BEP) previously administered by the Orange County Fire Authority. During the months of August and December of 2013, the OC CUPA sent out letters to regulated businesses requesting them to electronically submit their HMD/BEP forms. Electronic submission of these forms is a legal requirement. Failure to submit HMD/BEP forms is in violation of the California Health & Safety Code Chapter 6.95. According to our records there is no electronic submission for this facility. Please go to www.esubmit.ocgov.com to request a user name and password and submit your HMD/BEP forms within the next 30 days. Businesses may also submit forms via the California Environmental Reporting System. Please

verify that all owner information that is pre populated on the

E-Submit Portal is still [Truncated]
Orange County Environmental Health

Eval Program: HMRRP Eval Source: CERS

Eval Division:

Eval General Type: Compliance Evaluation Inspection

Eval Date: 06-10-2015 Violations Found: No

Eval Type: Routine done by local agency

Eval Notes: On site for a routine inspection. Walked facility with the latest site

map submitted in CERS. Please address the following: During the walk through nine 15 gallon plastic drums of chlorinating liquid were observed in the pool chemical storage area. This equates to 135 gallons which is above disclosure threshold. Add this chemical to the disclosure. The muriatic acid & calcium hypochlorite were close to disclosure threshold (55 gallons and 500 pounds respectively). If the daily maximum amount for these two chemicals is ever going to be at or above disclosure threshold they will also need to be disclosed. The

site map is missing the site orientation (north arrow) and the locations for emergency response equipment (absorbent/spill kit/fire extinguishers), evacuation staging area, emergency shut offs (electrical, water & natural gas), sewer/storm drains and the pool chemical storage area. Add these to the site map. Resubmit after

modifications have been performed. [Truncated]

Eval Division: Orange County Environmental Health

Eval Program: HMRRP Eval Source: CERS

Affiliation:

Affiliation Type Desc: CUPA District

Entity Name: Orange County Env Health

Direction Distance Elevation

Site Database(s) EPA ID Number

24-HOUR FITNESS/ CLUB #862 (Continued)

S123535442

EDR ID Number

Entity Title: Not reported

Affiliation Address: 1241 East Dyer RoadSuite 120

Affiliation City: Santa Ana Affiliation State: CA

Affiliation Country: Not reported
Affiliation Zip: 92705-5611
Affiliation Phone: (714) 433-6000

Affiliation Type Desc:

Entity Name:

Entity Title:

Affiliation Address:

Affiliation City:

Document Preparer

Adam VanderYacht

Not reported

Not reported

Not reported

Affiliation State: Not reported
Affiliation Country: Not reported
Affiliation Zip: Not reported
Affiliation Phone: Not reported

Affiliation Type Desc:

Entity Name:

Entity Title:

Affiliation Address:

Legal Owner

24 Hour Fitness

Not reported

12467 Alcosta Blvd.

Affiliation City: San Ramon
Affiliation State: CA

Affiliation Country: United States
Affiliation Zip: 94583
Affiliation Phone: (800) 600-2007

Affiliation Type Desc: Operator **Entity Name:** 24 Hour Fitness Entity Title: Not reported Affiliation Address: Not reported Affiliation City: Not reported Affiliation State: Not reported Affiliation Country: Not reported Affiliation Zip: Not reported Affiliation Phone: (949) 614-1024

Affiliation Type Desc: Parent Corporation

Entity Name: 24-HOUR FITNESS/ CLUB #862

Entity Title: Not reported
Affiliation Address: Not reported
Affiliation City: Not reported
Affiliation State: Not reported
Affiliation Country: Not reported
Affiliation Zip: Not reported
Affiliation Phone: Not reported

Affiliation Type Desc: Environmental Contact

Entity Name: Dan Larson Entity Title: Not reported

Affiliation Address: 12647 Alcosta Blvd 5th Floor

Affiliation City: San Ramon

Affiliation State: CA

Affiliation Country: Not reported Affiliation Zip: 94583
Affiliation Phone: Not reported

Direction Distance

Elevation Site Database(s) EPA ID Number

24-HOUR FITNESS/ CLUB #862 (Continued)

S123535442

EDR ID Number

Affiliation Type Desc: Identification Signer Entity Name: Adam VanderYacht

Entity Title: Director - Facilities Operaitons

Affiliation Address:

Affiliation City:

Affiliation State:

Affiliation Country:

Affiliation Country:

Affiliation Zip:

Affiliation Phone:

Not reported

Not reported

Not reported

Not reported

Not reported

Affiliation Type Desc: Facility Mailing Address
Entity Name: Mailing Address

Entity Title: Not reported
Affiliation Address: 27921 La Paz Rd.
Affiliation City: Laguna Niguel

Affiliation State: CA

Affiliation Country: Not reported
Affiliation Zip: 92677
Affiliation Phone: Not reported

E35 AVILA'S EL RANCHITO CERS \$123513750
SSE 27941 LA PAZ RD STE E N/A

SSE 27941 LA PAZ RD STE E < 1/8 LAGUNA NIGUEL, CA 92677

0.047 mi.

249 ft. Site 3 of 31 in cluster E

Relative: CERS: Lower Name:

 Lower
 Name:
 AVILA'S EL RANCHITO

 Actual:
 Address:
 27941 LA PAZ RD STE E

 155 ft.
 City,State,Zip:
 LAGUNA NIGUEL, CA 92677

 Site ID:
 368981

 CERS ID:
 10669861

CERS Description: Chemical Storage Facilities

Evaluation:

Eval General Type: Other/Unknown
Eval Date: 01-11-2017
Violations Found: No

Eval Type: Other, not routine, done by local agency

Eval Notes: Review of CERS declined The submittal was declined at this time, please check the following and resubmit within 30 days. 1. You list

the name of a person under "owner", we have in our database that the owner is incorporated (Avilas Mexican Restaurants Inc). If it is incorporated, please change the ownership name and resubmit. The submittal was declined, make the following changes and resubmit within 30 days; 1. on page 1 add the local unified program (CUPA) phone number of 714-433-6000 2. on page 4 indicate how you will train your employees annually on the contents of this form 3. please upload all in pdf format instead of pictures The submittal was not accepted, make the following changes and resubmit within 30 days; 1. on the chemical pages for CO2, Nitrogen and propane; -add trade secret "no" -add the chemical location -add that the chemical location is not confidential

2. On the map; -upload in PDF format -add the water shutoff -add the

nearest fire [Truncated]

Eval Division: Orange County Environmental Health

Eval Program: HMRRP Eval Source: CERS

Direction Distance

Elevation Site Database(s) EPA ID Number

AVILA'S EL RANCHITO (Continued)

S123513750

EDR ID Number

Eval General Type: Compliance Evaluation Inspection

Eval Date: 05-12-2016

Violations Found: No

Eval Type: Routine done by local agency

Eval Notes: Avila's el Ranchito 27941 La Paz Rd "E" LN, 92677 On site for

inspection. Walked facility with the latest disclosed site map and hazardous material inventory. Did not observe any additional hazardous materials stored at or above disclosure threshold. Reviewed and declined the submittal in CERS. There are 24 five gallon cylinders of propane stored on site. Change the maximum daily amount to 120 gallons. Submittal is missing the emergency plan and training plan. Both of these need to be completed and submitted. Facility site map is missing locations for the following: > Employee evacuation/staging area > Water shut off to the building > Nearest fire hydrant > Emergency response equipment/fire extinguishers * Re submit after

modifications have been performed.

Orange County Environmental Health

Eval Program: HMRRP Eval Source: CERS

Affiliation:

Eval Division:

Affiliation Type Desc: Environmental Contact

Entity Name: Martin Ayala Entity Title: Not reported

Affiliation Address: 27941 La Paz Road Suite E

Affiliation City: Laguna Niguel

Affiliation State: CA

Affiliation Country: Not reported Affiliation Zip: 92677
Affiliation Phone: Not reported

Affiliation Type Desc: CUPA District

Entity Name: Orange County Env Health

Entity Title: Not reported

Affiliation Address: 1241 East Dyer RoadSuite 120

Affiliation City: Santa Ana Affiliation State: CA

Affiliation Country: Not reported
Affiliation Zip: 92705-5611
Affiliation Phone: (714) 433-6000

Affiliation Type Desc: Facility Mailing Address
Entity Name: Mailing Address
Entity Title: Not reported

Affiliation Address: 27941 La Paz Road Suite E

Affiliation City: Laguna Niguel

Affiliation State: CA

Affiliation Country:

Affiliation Zip:

Affiliation Phone:

Not reported

Not reported

Affiliation Type Desc: Legal Owner
Entity Name: Marcus Avila
Entity Title: Not reported

Affiliation Address: 27941 La Paz Road Suite E

Affiliation City: Laguna Niguel

Affiliation State: CA

Direction Distance

Elevation Site Database(s) EPA ID Number

AVILA'S EL RANCHITO (Continued)

S123513750

EDR ID Number

Affiliation Country: United States
Affiliation Zip: 92677
Affiliation Phone: (949) 349-9100

Affiliation Type Desc: Operator

Avila's El Ranchito **Entity Name:** Not reported **Entity Title:** Affiliation Address: Not reported Affiliation City: Not reported Affiliation State: Not reported Affiliation Country: Not reported Affiliation Zip: Not reported Affiliation Phone: (714) 403-7764

Affiliation Type Desc: **Document Preparer Entity Name:** Martin Ayala Entity Title: Not reported Affiliation Address: Not reported Affiliation City: Not reported Affiliation State: Not reported Affiliation Country: Not reported Affiliation Zip: Not reported Affiliation Phone: Not reported

Affiliation Type Desc: Identification Signer

Entity Name: Martin Ayala Entity Title: Not reported Affiliation Address: Not reported Affiliation City: Not reported Affiliation State: Not reported Affiliation Country: Not reported Affiliation Zip: Not reported Affiliation Phone: Not reported

Affiliation Type Desc: **Parent Corporation** Avila's El Ranchito **Entity Name:** Entity Title: Not reported Affiliation Address: Not reported Affiliation City: Not reported Affiliation State: Not reported Affiliation Country: Not reported Affiliation Zip: Not reported Affiliation Phone: Not reported

E36 ORCHARD SUPPLY HARDWARE 820/5319

27921 LA PAZ RD

< 1/8 LAGUNA NIGUEL, CA 92877

0.047 mi.

SSE

249 ft. Site 4 of 31 in cluster E

Relative: HAZNET:

Lower Name: ORCHARD SUPPLY HARDWARE 820/5319

Actual: Address: 27921 LA PAZ RD

155 ft. City,State,Zip: LAGUNA NIGUEL, CA 928770000

Year: 2007

GEPAID: CAL000191243

Contact: LAURA GOLDING/RISK MGR

S113100357

N/A

HAZNET

Direction Distance

Elevation Site Database(s) EPA ID Number

ORCHARD SUPPLY HARDWARE 820/5319 (Continued)

S113100357

EDR ID Number

Telephone: 4083652493

Mailing Name: Not reported

Mailing Address: 6450 VIA DEL ORO

Mailing City,St,Zip: SAN JOSE, CA 951191208

Gen County: Orange
TSD EPA ID: CAD028449419
TSD County: Not reported
Tons: 0.02085

CA Waste Code: 141-Off-specification, aged or surplus inorganics

Method: H141-Storage, Bulking, And/Or Transfer Off Site--No Treatment/Reovery

(H010-H129) Or (H131-H135)

Facility County: Orange

Name: ORCHARD SUPPLY HARDWARE 820/5319

Address: 27921 LA PAZ RD

City, State, Zip: LAGUNA NIGUEL, CA 928770000

Year: 2007

GEPAID: CAL000191243

Contact: LAURA GOLDING/RISK MGR

Telephone: 4083652493
Mailing Name: Not reported
Mailing Address: 6450 VIA DEL ORO
Mailing City, St, Zip: SAN JOSE, CA 951191208

Gen County: Orange
TSD EPA ID: CAD028449419
TSD County: Not reported

Tons: 0.025

CA Waste Code: 331-Off-specification, aged or surplus organics

Method: H141-Storage, Bulking, And/Or Transfer Off Site--No Treatment/Reovery

(H010-H129) Or (H131-H135)

Facility County: Orange

Name: ORCHARD SUPPLY HARDWARE 820/5319

Address: 27921 LA PAZ RD

City, State, Zip: LAGUNA NIGUEL, CA 928770000

Year: 2007

GEPAID: CAL000191243

Contact: LAURA GOLDING/RISK MGR

Telephone: 4083652493
Mailing Name: Not reported
Mailing Address: 6450 VIA DEL ORO
Mailing City,St,Zip: SAN JOSE, CA 951191208

Gen County: Orange
TSD EPA ID: CAD028449419
TSD County: Not reported
Tons: 0.144

CA Waste Code: 331-Off-specification, aged or surplus organics

Method: H061-Fuel Blending Prior To Energy Recovery At Another Site

Facility County: Orange

Name: ORCHARD SUPPLY HARDWARE 820/5319

Address: 27921 LA PAZ RD

City, State, Zip: LAGUNA NIGUEL, CA 928770000

Year: 2007

GEPAID: CAL000191243

Contact: LAURA GOLDING/RISK MGR

Telephone: 4083652493

Direction Distance

EDR ID Number Elevation Site **EPA ID Number** Database(s)

ORCHARD SUPPLY HARDWARE 820/5319 (Continued)

S113100357

Mailing Name: Not reported Mailing Address: 6450 VIA DEL ORO SAN JOSE, CA 951191208 Mailing City, St, Zip:

Gen County: Orange TSD EPA ID: CAD028449419 Not reported TSD County: 0.02085 Tons:

CA Waste Code: 141-Off-specification, aged or surplus inorganics

H141-Storage, Bulking, And/Or Transfer Off Site--No Treatment/Reovery Method:

(H010-H129) Or (H131-H135)

Facility County: Orange

ORCHARD SUPPLY HARDWARE 820/5319 Name:

27921 LA PAZ RD Address:

City,State,Zip: LAGUNA NIGUEL, CA 928770000

Year: 2007

GEPAID: CAL000191243

Contact: LAURA GOLDING/RISK MGR

Telephone: 4083652493 Mailing Name: Not reported Mailing Address: 6450 VIA DEL ORO Mailing City, St, Zip: SAN JOSE, CA 951191208

Gen County: Orange TSD EPA ID: CAD028449419

TSD County: Not reported Tons: 0.144

CA Waste Code: 331-Off-specification, aged or surplus organics

Method: H061-Fuel Blending Prior To Energy Recovery At Another Site

Facility County:

Click this hyperlink while viewing on your computer to access 5 additional CA HAZNET: record(s) in the EDR Site Report.

D37 **HAZNET** S112862324 **BIRTCHER NIGUEL**

ESE 27841 LA PAZ RD < 1/8 LAGUNA NIGUEL, CA 92656

0.062 mi.

325 ft.

Site 12 of 18 in cluster D

Relative: HAZNET: Lower Name:

Address: 27841 LA PAZ RD Actual: City, State, Zip: LAGUNA NIGUEL, CA 926560000 155 ft.

1995 Year:

> GEPAID: CAC001039216

Contact: ROBERTA RUSINAS/PROPERTY MGR

BIRTCHER NIGUEL

Telephone: 7146437509 Not reported Mailing Name: Mailing Address: PO BOX 30009

LAGUNA NIGUEL, CA 926070009 Mailing City, St, Zip:

Gen County: Orange CAD009007626 TSD EPA ID: Los Angeles TSD County: Tons: 0.8428

CA Waste Code: 151-Asbestos containing waste Method: D80-Disposal, Land Fill

Facility County: Orange N/A

Direction Distance

Distance Elevation Site EDR ID Number

Database(s) EPA ID Number

BIRTCHER NIGUEL (Continued)

S112862324

Name: BIRTCHER NIGUEL Address: 27841 LA PAZ RD

City, State, Zip: LAGUNA NIGUEL, CA 926560000

Year: 1995

GEPAID: CAC001039216

Contact: ROBERTA RUSINAS/PROPERTY MGR

Telephone: 7146437509
Mailing Name: Not reported
Mailing Address: PO BOX 30009

Mailing City, St, Zip: LAGUNA NIGUEL, CA 926070009

Gen County: Orange
TSD EPA ID: CAD009007626
TSD County: Los Angeles
Tons: 0.8428

CA Waste Code: 151-Asbestos containing waste

Method: D80-Disposal, Land Fill

Facility County: Orange

D38 BIRTCHER NIGUEL HAZNET S112874593
ESE 27841 LA PAZ RD N/A

< 1/8 LAGUNA NIGUEL, CA 92677

0.062 mi.

325 ft. Site 13 of 18 in cluster D

Relative: HAZNET:

Lower Name: BIRTCHER NIGUEL Actual: Address: 27841 LA PAZ RD

155 ft. City,State,Zip: LAGUNA NIGUEL, CA 926770000 Year: 1996

GEPAID: CAC001212480

Contact: TERRI ALLEN, /PROPERTY MGR

Telephone: 7146437509
Mailing Name: Not reported
Mailing Address: PO BOX 30009

Mailing City, St, Zip: LAGUNA NIGUEL, CA 926070009

Gen County: Orange
TSD EPA ID: CAT080013352
TSD County: Los Angeles
Tons: 0.684

CA Waste Code: 221-Waste oil and mixed oil

Method: R01-Recycler Facility County: Orange

Name: BIRTCHER NIGUEL Address: 27841 LA PAZ RD

City,State,Zip: LAGUNA NIGUEL, CA 926770000

Year: 1996

GEPAID: CAC001212480

Contact: TERRI ALLEN, /PROPERTY MGR

Telephone: 7146437509
Mailing Name: Not reported
Mailing Address: PO BOX 30009

Mailing City,St,Zip: LAGUNA NIGUEL, CA 926070009

Gen County: Orange
TSD EPA ID: CAT080013352
TSD County: Los Angeles
Tons: 0.684

CA Waste Code: 221-Waste oil and mixed oil

Direction Distance

Distance Elevation Site EDR ID Number

Database(s) EPA ID Number

BIRTCHER NIGUEL (Continued) S112874593

Method: R01-Recycler Facility County: Orange

D39 ITOP LA MONTE ACADEMIE FINDS 1004444205

ESE 27841 LA PAZ RD N/A

< 1/8 LAGUNA NIGUEL, CA 92677

0.062 mi.

325 ft. Site 14 of 18 in cluster D

Relative: FINDS:

Lower

Actual: Registry ID: 110011786914 **155 ft.**

Environmental Interest/Information System

NCDB (National Compliance Data Base) supports implementation of the Federal Insecticide, Fungicide, and Rodenticide Act (FIFRA) and the Toxic Substances Control Act (TSCA). The system tracks inspections in regions and states with cooperative agreements, enforcement actions,

and settlements.

Click this hyperlink while viewing on your computer to access

additional FINDS: detail in the EDR Site Report.

D40 LAGUNA NIGUEL CITY - FIREWORKS EVENT LOCATIONS FINDS 1023374513

ESE 27801 LA PAZ

< 1/8 SAN CLEMENTE, CA 92677

0.070 mi.

370 ft. Site 15 of 18 in cluster D

Relative: FINDS:

Lower

Actual: Registry ID: 110066725477

155 ft.

Environmental Interest/Information System

STATE MASTER

Click this hyperlink while viewing on your computer to access

additional FINDS: detail in the EDR Site Report.

D41 LAGUNA NIGUEL CITY - FIREWORKS EVENT LOCATIONS NPDES \$113881118

ESE 27801 LA PAZ ROAD < 1/8 SAN CLEMENTE, CA 92677

0.070 mi. 370 ft.

0.070 mi.

Site 16 of 18 in cluster D

Relative: NPDES:

Lower Name: LAGUNA NIGUEL CITY - FIREWORKS EVENT LOCATIONS

 Actual:
 Address:
 27801 LA PAZ ROAD

 155 ft.
 City,State,Zip:
 SAN CLEMENTE, CA 92677

Facility Status: Active
NPDES Number: CAG999002

Region: 9

Agency Number: 377991

N/A

CIWQS

N/A

Direction Distance

EDR ID Number Elevation Site Database(s) **EPA ID Number**

LAGUNA NIGUEL CITY - FIREWORKS EVENT LOCATIONS (Continued)

S113881118

Regulatory Measure ID: 379828 Place ID: 767728 Order Number: R9-2011-0022 WDID: 9 000002295 Regulatory Measure Type: Enrollee

NPDNONMUNIPRCS Program Type:

Adoption Date Of Regulatory Measure: Not reported Effective Date Of Regulatory Measure: 06/01/2011 Termination Date Of Regulatory Measure: Not reported Expiration Date Of Regulatory Measure: 05/31/2016 Discharge Address: 27801 La Paz Road Discharge Name: Laguna Niguel City

Discharge City: Laguna Niguel Discharge State: CA Discharge Zip: 92677 Status: Not reported Status Date: Not reported Operator Name: Not reported Operator Address: Not reported Operator City: Not reported Operator State: Not reported Operator Zip: Not reported

NPDES as of 03/2018:

NPDES Number: CAG999002 Status: Active Agency Number: 377991 Region: Regulatory Measure ID: 379828 Order Number: R9-2011-0022 Regulatory Measure Type: Enrollee Place ID: 767728 WDID: 9 000002295

Program Type: **NPDNONMUNIPRCS**

Adoption Date Of Regulatory Measure: Not reported Effective Date Of Regulatory Measure: 06/01/2011 Expiration Date Of Regulatory Measure: 05/31/2016 Termination Date Of Regulatory Measure: Not reported Discharge Name: Laguna Niguel City Discharge Address: 27801 La Paz Road Discharge City: Laguna Niguel

Discharge State: CA Discharge Zip: 92677 Received Date: Not reported Processed Date: Not reported Status: Not reported Status Date: Not reported Place Size: Not reported Place Size Unit: Not reported Not reported Contact: Contact Title: Not reported Contact Phone: Not reported Contact Phone Ext: Not reported Not reported Contact Email: Operator Name: Not reported Operator Address: Not reported Operator City: Not reported Operator State: Not reported

Direction Distance

EDR ID Number Elevation Site Database(s) **EPA ID Number**

LAGUNA NIGUEL CITY - FIREWORKS EVENT LOCATIONS (Continued)

S113881118

Operator Zip: Not reported Operator Contact: Not reported Operator Contact Title: Not reported Operator Contact Phone: Not reported Operator Contact Phone Ext: Not reported Operator Contact Email: Not reported Not reported Operator Type: Developer: Not reported Developer Address: Not reported Developer City: Not reported Developer State: Not reported Developer Zip: Not reported Developer Contact: Not reported **Developer Contact Title:** Not reported Constype Linear Utility Ind: Not reported Emergency Phone: Not reported Not reported Emergency Phone Ext: Constype Above Ground Ind: Not reported Constype Below Ground Ind: Not reported Constype Cable Line Ind: Not reported Constype Comm Line Ind: Not reported Constype Commertial Ind: Not reported Constype Electrical Line Ind: Not reported Constype Gas Line Ind: Not reported Constype Industrial Ind: Not reported Constype Other Description: Not reported Constype Other Ind: Not reported Constype Recons Ind: Not reported Constype Residential Ind: Not reported Constype Transport Ind: Not reported Constype Utility Description: Not reported Constype Utility Ind: Not reported Constype Water Sewer Ind: Not reported Dir Discharge Uswater Ind: Not reported Receiving Water Name: Not reported Certifier: Not reported Certifier Title: Not reported Certification Date: Not reported Primary Sic: Not reported Secondary Sic: Not reported Tertiary Sic: Not reported

CIWQS:

LAGUNA NIGUEL CITY - FIREWORKS EVENT LOCATIONS Name:

27801 LA PAZ ROAD Address: City, State, Zip: SAN CLEMENTE, CA 92677

Laguna Niguel City Agency:

Agency Address: 27801 La Paz Road, Laguna Niguel, CA 92677

Place/Project Type: Outdoor Event Venue

SIC/NAICS: 7999 Region:

NPDNONMUNIPRCS Program:

Regulatory Measure Status: Active Regulatory Measure Type: Enrollee Order Number: R9-2011-0022 9 000002295 WDID:

Direction Distance

Distance EDR ID Number Elevation Site EDR ID Number Database(s) EPA ID Number

LAGUNA NIGUEL CITY - FIREWORKS EVENT LOCATIONS (Continued)

S113881118

NPDES Number: CAG999002 Adoption Date: Not reported Effective Date: 06/01/2011 Termination Date: Not reported Expiration/Review Date: 05/31/2016 Design Flow: Not reported Major/Minor: Minor Complexity: С TTWQ: 3 Enforcement Actions within 5 years: 0 0 Violations within 5 years:

Latitude: Not reported Longitude: Not reported

D42 LAGUNA NIGUEL MS4 WDS S105255954
ESE 27821 LA PAZ RD N/A

< 1/8 LAGUNA NIGUEL, CA 92656

0.072 mi.

381 ft. Site 17 of 18 in cluster D

Relative: WDS: Lower Nar

 Lower
 Name:
 LAGUNA NIGUEL MS4

 Actual:
 Address:
 27821 LA PAZ RD

 155 ft.
 City:
 LAGUNA NIGUEL

 Facility ID:
 San Diego 0000511S3

Facility Type: Other - Does not fall into the category of Municipal/Domestic,

Industrial, Agricultural or Solid Waste (Class I, II or III)

Facility Status: Active - Any facility with a continuous or seasonal discharge that is

under Waste Discharge Requirements.

NPDES Number: CAS0108740 The 1st 2 characters designate the state. The remaining 7

are assigned by the Regional Board

Subregion: 9

Facility Telephone: Not reported

Facility Contact: KEN MONTGOMERY
Agency Name: LAGUNA NIGUEL CITY OF
Agency Address: 27821 LA PAZ RD

Agency City, St, Zip: LAGUNA NIGUEL 92656
Agency Contact: LAGUNA NIGUEL 92656
KEN MONTGOMERY

Agency Telephone: Not reported Agency Type: County SIC Code: 9511 SIC Code 2: Not reported

Primary Waste Type: Designated/Influent or Solid Wastes that pose a significant threat to

water quality because of their high concentrations (E.G., BOD, Hardness, TRF, Chloride). 'Manageable' hazardous wastes (E.G., inorganic salts and heavy metals) are included in this category.

Primary Waste: STORMS
Waste Type2: Not reported
Waste2: Stormwater Runoff

Primary Waste Type: Designated/Influent or Solid Wastes that pose a significant threat to

water quality because of their high concentrations (E.G., BOD, Hardness, TRF, Chloride). 'Manageable' hazardous wastes (E.G., inorganic salts and heavy metals) are included in this category.

Secondary Waste: Not reported Secondary Waste Type: Not reported

Design Flow: 0
Baseline Flow: 0

Reclamation: No reclamation requirements associated with this facility.

Direction Distance

EDR ID Number Elevation Site **EPA ID Number** Database(s)

LAGUNA NIGUEL MS4 (Continued)

S105255954

POTW: The facility is not a POTW.

Treat To Water: Major Threat to Water Quality. A violation could render unusable a

ground water or surface water resource used as a significant drink water supply, require closure of an area used for contact recreation, result in long-term deleterious effects on shell fish spawning or growth areas of aquatic resources, or directly expose the public to

toxic substances.

Complexity: Category A - Any major NPDES facility, any non-NPDES facility

(particularly those with toxic wastes) that would be a major if discharge was made to surface or ground waters, or any Class I disposal site. Includes any small-volume complex facility

(particularly those with toxicwastes) with numerous discharge points,

leak detection systems or ground water monitoring wells.

D43 DELPHI COMPONENTS INC HAZNET S113027499 N/A

East 27721 A LA PAZ ROAD < 1/8 LAGUNA NIGUEL, CA 92677

0.072 mi.

Site 18 of 18 in cluster D 382 ft.

Relative: HAZNET:

Lower Name: **DELPHI COMPONENTS INC** Address: 27721 A LA PAZ ROAD Actual:

City,State,Zip: LAGUNA NIGUEL, CA 926770000 155 ft. Year: 1999

> CAL000016670 GEPAID: Contact: YOUNESS AMRE A

Telephone: 000000000 Mailing Name: Not reported

950 LAWRENCE DRIVE Mailing Address:

Mailing City, St, Zip: NEWBURY PARK, CA 913201509

Gen County: Orange

CAD008252405 TSD EPA ID: TSD County: Los Angeles 0.02

Tons:

CA Waste Code: 214-Unspecified solvent mixture

Method: R01-Recycler Facility County: Orange

DELPHI COMPONENTS INC Name: 27721 A LA PAZ ROAD Address:

City, State, Zip: LAGUNA NIGUEL, CA 926770000

Year: 1999

GEPAID: CAL000016670 YOUNESS AMRE A Contact: Telephone: 000000000 Mailing Name: Not reported

950 LAWRENCE DRIVE Mailing Address:

Mailing City, St, Zip: NEWBURY PARK, CA 913201509

Gen County: Orange TSD EPA ID: CAD008252405 TSD County: Los Angeles

Tons: 0.06

CA Waste Code: 741-Liquids with halogenated organic compounds >= 1,000 Mg./L

Method: R01-Recycler Facility County: Orange

Name: **DELPHI COMPONENTS INC**

Direction Distance

Elevation Site Database(s) EPA ID Number

DELPHI COMPONENTS INC (Continued)

S113027499

EDR ID Number

Address: 27721 A LA PAZ ROAD

City, State, Zip: LAGUNA NIGUEL, CA 926770000

Year: 1999

GEPAID: CAL000016670
Contact: YOUNESS AMRE A
Telephone: 000000000
Mailing Name: Not reported

Mailing Address: 950 LAWRENCE DRIVE

Mailing City,St,Zip: NEWBURY PARK, CA 913201509

Gen County: Orange
TSD EPA ID: CAT080033681
TSD County: Los Angeles
Tons: 0.025

CA Waste Code: 791-Liquids with pH <= 2

Method: R01-Recycler Facility County: Orange

Name: DELPHI COMPONENTS INC Address: 27721 A LA PAZ ROAD

City, State, Zip: LAGUNA NIGUEL, CA 926770000

Year: 1994

GEPAID: CAL000016670

Contact: AL VOLUNDRI FACILITIES MGR

Telephone:

Mailing Name: Not reported

Mailing Address: 950 LAWRENCE DRIVE

Mailing City,St,Zip: NEWBURY PARK, CA 913201509

Gen County: Orange
TSD EPA ID: CAT080011059
TSD County: Los Angeles
Tons: 0.2293

CA Waste Code: 133-Aqueous solution with total organic residues 10 percent or more

Method: -

Facility County: Orange

Name: DELPHI COMPONENTS INC Address: 27721 A LA PAZ ROAD

City, State, Zip: LAGUNA NIGUEL, CA 926770000

Year: 1994

GEPAID: CAL000016670

Contact: AL VOLUNDRI FACILITIES MGR

Telephone: --

Mailing Name: Not reported

Mailing Address: 950 LAWRENCE DRIVE

Mailing City,St,Zip: NEWBURY PARK, CA 913201509

Gen County: Orange

TSD EPA ID: CAD000088252
TSD County: Los Angeles

Tons: 0.025

CA Waste Code: 512-Other empty containers 30 gallons or more

Method:

Facility County: Orange

<u>Click this hyperlink</u> while viewing on your computer to access 10 additional CA_HAZNET: record(s) in the EDR Site Report.

Direction Distance

Distance Elevation Site EDR ID Number

EDR ID Number

EPA ID Number

F44 KOHLS DEPT STORES CIWQS S121648861

N/A

< 1/8 LAGUNA NIGUEL, CA

27380 HEATHER RIDGE RD

0.081 mi.

NNE

430 ft. Site 1 of 12 in cluster F

Relative: CIWQS: Higher Name

HigherName:KOHLS DEPT STORESActual:Address:27380 HEATHER RIDGE RD232 ft.City,State,Zip:LAGUNA NIGUEL, CAAgency:Kohls Dept Stores Inc #755

Agency Address: 56 N56 W 17000 Ridgewood Dr, Menomonee Falls, WI 53051

Place/Project Type: Construction - Commercial

SIC/NAICS: Not reported

Region: 9

Program: CONSTW Regulatory Measure Status: Terminated

Regulatory Measure Type: Storm water construction

Order Number: 99-08DW WDID: 9 30C318617 NPDES Number: CAS000002 Adoption Date: Not reported Effective Date: 07/31/2002 **Termination Date:** 03/07/2003 Expiration/Review Date: Not reported Design Flow: Not reported Major/Minor: Not reported Not reported Complexity: TTWQ: Not reported

Enforcement Actions within 5 years: 0
Violations within 5 years: 0

Latitude: Not reported Longitude: Not reported

F45 KOHL'S DEPARTMENT STORES INC #618 HAZNET S118937062

NNE 27380 HEATHER RIDGE RD < 1/8 LAGUNA NIGUEL, CA 92677

0.081 mi.

430 ft. Site 2 of 12 in cluster F

Relative: HAZNET:

Higher Name: KOHL'S DEPARTMENT STORES INC #618

Actual: Address: 27380 HEATHER RIDGE RD 232 ft. City, State, Zip: LAGUNA NIGUEL, CA 92677

Year: 2017

GEPAID: CAL000356150
Contact: RYAN PIEDOT
Telephone: 2627037019
Mailing Name: Not reported
Mailing Address: P.O. BOX 3156

Mailing City, St, Zip: MILWAUKEE, WI 532010000

Gen County: Orange
TSD EPA ID: NED981723513

TSD County: 99 Tons: 0.1475

CA Waste Code: 331-Off-specification, aged or surplus organics

Method: H040-Incineration--Thermal Destruction Other Than Use As A Fuel

Facility County: Orange

Name: KOHL'S DEPARTMENT STORES INC #618

N/A

Direction Distance

Elevation Site Database(s) EPA ID Number

KOHL'S DEPARTMENT STORES INC #618 (Continued)

S118937062

EDR ID Number

Address: 27380 HEATHER RIDGE RD City, State, Zip: LAGUNA NIGUEL, CA 92677

Year: 2017

GEPAID: CAL000356150
Contact: RYAN PIEDOT
Telephone: 2627037019
Mailing Name: Not reported
Mailing Address: P.O. BOX 3156

Mailing City, St, Zip: MILWAUKEE, WI 532010000

Gen County: Orange TSD EPA ID: NED981723513

TSD County: 99
Tons: 0.01
CA Waste Code: 331-

Method: H040-Incineration--Thermal Destruction Other Than Use As A Fuel

Facility County: Orange

Name: KOHL'S DEPARTMENT STORES INC #618

Address: 27380 HEATHER RIDGE RD City,State,Zip: LAGUNA NIGUEL, CA 92677

Year: 2017

GEPAID: CAL000356150
Contact: RYAN PIEDOT
Telephone: 2627037019
Mailing Name: Not reported
Mailing Address: P.O. BOX 3156

Mailing City, St, Zip: MILWAUKEE, WI 532010000

Gen County: Orange
TSD EPA ID: NED981723513

TSD County: 99 Tons: 0.1475

CA Waste Code: 331-Off-specification, aged or surplus organics

Method: H040-Incineration--Thermal Destruction Other Than Use As A Fuel

Facility County: Orange

Name: KOHL'S DEPARTMENT STORES INC #618

Address: 27380 HEATHER RIDGE RD City, State, Zip: LAGUNA NIGUEL, CA 92677

Year: 2017

GEPAID: CAL000356150
Contact: RYAN PIEDOT
Telephone: 2627037019
Mailing Name: Not reported
Mailing Address: P.O. BOX 3156

Mailing City, St, Zip: MILWAUKEE, WI 532010000

Gen County: Orange

TSD EPA ID: NED981723513

TSD County: 99 Tons: 0.01 CA Waste Code: 331-

Method: H040-Incineration--Thermal Destruction Other Than Use As A Fuel

Facility County: Orange

Name: KOHL'S DEPARTMENT STORES INC #618

Address: 27380 HEATHER RIDGE RD City,State,Zip: LAGUNA NIGUEL, CA 92677

Year: 2016

Direction Distance

EDR ID Number Elevation Site **EPA ID Number** Database(s)

KOHL'S DEPARTMENT STORES INC #618 (Continued)

S118937062

1024827147

CAL000356150

GEPAID: CAL000356150 **RYAN PIEDOT** Contact: Telephone: 2627037019 Mailing Name: Not reported Mailing Address: P.O. BOX 3156

Mailing City, St, Zip: MILWAUKEE, WI 532010000

Gen County: Orange TSD EPA ID: NED981723513

TSD County: 99 Tons: 0.144

CA Waste Code: 331-Off-specification, aged or surplus organics

Method: H040-Incineration--Thermal Destruction Other Than Use As A Fuel

Facility County:

Click this hyperlink while viewing on your computer to access 7 additional CA HAZNET: record(s) in the EDR Site Report.

F46 **KOHL'S DEPARTMENT STORES INC #618** NNE

RCRA NonGen / NLR 27380 HEATHER RIDGE RD

< 1/8 0.081 mi.

430 ft. Site 3 of 12 in cluster F

Relative: RCRA NonGen / NLR:

Date form received by agency:08/25/2010 Higher

LAGUNA NIGUEL, CA 92677

KOHL'S DEPARTMENT STORES INC #618 Facility name: Actual: Facility address: 27380 HEATHER RIDGE RD

232 ft.

LAGUNA NIGUEL, CA 92677

EPA ID: CAL000356150 P.O. BOX 3156 Mailing address:

MILWAUKEE, WI 53201-0000

Contact: RYAN PIEDOT

N56 W17000 RIDGEWOOD DRIVE Contact address:

MENOMONEE FALLS, WI 53051 Not reported

Contact country: 262-703-7019 Contact telephone:

Contact email: RYAN.PIEDOT@KOHLS.COM

EPA Region: 09

Classification: Non-Generator

Description: Handler: Non-Generators do not presently generate hazardous waste

Owner/Operator Summary:

Owner/operator name: KOHL'S DEPARTMENT STORES Owner/operator address: N56 W17000 RIDGEWOOD DR MENOMONEE FALLS, WI 53051

Owner/operator country: Not reported Owner/operator telephone: 262-703-7019 Owner/operator email: Not reported Owner/operator fax: Not reported Owner/operator extension: Not reported Legal status: Other Owner/Operator Type: Owner Owner/Op start date: Not reported Owner/Op end date: Not reported

Owner/operator name: RYAN PIEDOT

Owner/operator address: N56 W17000 RIDGEWOOD DRIVE

Direction Distance

Elevation Site Database(s) **EPA ID Number**

KOHL'S DEPARTMENT STORES INC #618 (Continued)

1024827147

EDR ID Number

MENOMONEE FALLS, WI 53051

Owner/operator country: Not reported Owner/operator telephone: 262-703-7019 Owner/operator email: Not reported Owner/operator fax: Not reported Owner/operator extension: Not reported Legal status: Other Owner/Operator Type: Operator Owner/Op start date: Not reported Owner/Op end date: Not reported

Handler Activities Summary:

U.S. importer of hazardous waste: No Mixed waste (haz. and radioactive): No Recycler of hazardous waste: Nο Transporter of hazardous waste: Yes Treater, storer or disposer of HW: No Underground injection activity: No On-site burner exemption: No Furnace exemption: No Used oil fuel burner: Nο Used oil processor: No User oil refiner: No Used oil fuel marketer to burner: No Used oil Specification marketer: No Used oil transfer facility: No Used oil transporter: No

Violation Status: No violations found

F47 **KOHL'S DEPARTMENT STORES INC #618**

NNE 27380 HEATHER RIDGE RD LAGUNA NIGUEL, CA 92677 < 1/8

0.081 mi.

430 ft. Site 4 of 12 in cluster F FINDS:

Relative:

Higher

Registry ID: 110070475083 Actual:

232 ft.

Environmental Interest/Information System

RCRAInfo is a national information system that supports the Resource Conservation and Recovery Act (RCRA) program through the tracking of events and activities related to facilities that generate, transport, and treat, store, or dispose of hazardous waste. RCRAInfo allows RCRA program staff to track the notification, permit, compliance, and

corrective action activities required under RCRA.

Click this hyperlink while viewing on your computer to access additional FINDS: detail in the EDR Site Report.

ECHO:

1024686689 Envid: Registry ID: 110070475083

DFR URL: http://echo.epa.gov/detailed-facility-report?fid=110070475083

FINDS

ECHO

1024686689

N/A

Direction Distance

EDR ID Number Elevation Site Database(s) **EPA ID Number**

G48 THE TORO COMPANY HAZNET S113014388 N/A

ENE 27671 LA PAZ

LAGUNA NIGUEL, CA 92656 < 1/8

0.084 mi.

442 ft. Site 1 of 4 in cluster G

Relative: HAZNET:

Lower THE TORO COMPANY Name:

Address: 27671 LA PAZ Actual:

City,State,Zip: LAGUNA NIGUEL, CA 926560000 171 ft.

Year:

GEPAID: CAD982324527 Contact: ALBERT A ROTH Telephone: 9097853438 Mailing Name: Not reported Mailing Address: 5825 JASMINE ST

Mailing City, St, Zip: RIVERSIDE, CA 925043917

Gen County: Orange TSD EPA ID: CAD097030993 TSD County: Los Angeles Tons: 8.476

CA Waste Code: 723-Liquids with chromium (VI) >= 500 Mg./L

Method: R01-Recycler Facility County: Orange

Name: THE TORO COMPANY

Address: 27671 LA PAZ

City,State,Zip: LAGUNA NIGUEL, CA 926560000

Year: 1997

GEPAID: CAD982324527 Contact: ALBERT A ROTH 9097853438 Telephone: Mailing Name: Not reported Mailing Address: 5825 JASMINE ST

Mailing City, St, Zip: RIVERSIDE, CA 925043917

Gen County: Orange TSD EPA ID: CAT080033681 TSD County: Los Angeles 0.0375 Tons:

CA Waste Code: 792-Liquids with pH <= 2 with metals

Method: R01-Recycler Facility County: Orange

THE TORO COMPANY Name:

Address: 27671 LA PAZ

City,State,Zip: LAGUNA NIGUEL, CA 926560000

Year: 1997

GEPAID: CAD982324527 Contact: ALBERT A ROTH Telephone: 9097853438 Mailing Name: Not reported Mailing Address: 5825 JASMINE ST

Mailing City, St, Zip: RIVERSIDE, CA 925043917

Gen County: Orange CAD097030993 TSD EPA ID: TSD County: Los Angeles Tons: 8.476

CA Waste Code: 723-Liquids with chromium (VI) >= 500 Mg./L

Method: R01-Recycler

Direction Distance

Elevation Site Database(s) EPA ID Number

THE TORO COMPANY (Continued)

S113014388

EDR ID Number

Facility County: Orange

Name: THE TORO COMPANY

Address: 27671 LA PAZ

City, State, Zip: LAGUNA NIGUEL, CA 926560000

Year: 1997

GEPAID: CAD982324527
Contact: ALBERT A ROTH
Telephone: 9097853438
Mailing Name: Not reported
Mailing Address: 5825 JASMINE ST

Mailing City, St, Zip: RIVERSIDE, CA 925043917

Gen County: Orange
TSD EPA ID: CAT080033681
TSD County: Los Angeles
Tons: 0.0375

CA Waste Code: 792-Liquids with pH <= 2 with metals

Method: R01-Recycler Facility County: Orange

Name: THE TORO COMPANY

Address: 27671 LA PAZ

City, State, Zip: LAGUNA NIGUEL, CA 926560000

Year: 1996

GEPAID: CAD982324527
Contact: ALBERT A ROTH
Telephone: 9097853438
Mailing Name: Not reported
Mailing Address: 5825 JASMINE ST

Mailing City,St,Zip: RIVERSIDE, CA 925043917

Gen County: Orange
TSD EPA ID: CAD000088252
TSD County: Los Angeles
Tons: 0.0075

CA Waste Code: 141-Off-specification, aged or surplus inorganics

Method: H01-Transfer Station

Facility County: Orange

Click this hyperlink while viewing on your computer to access 22 additional CA_HAZNET: record(s) in the EDR Site Report.

22 additional CA_HAZNET. Tecord(s) in the EDR Site Report.

G49 THE TORO CO RCRA NonGen / NLR 1000189215
ENE 27671 LA PAZ FINDS CAD982324527

< 1/8 LAGUNA NIGUEL, CA 92677

0.084 mi.

442 ft. Site 2 of 4 in cluster G

Relative: RCRA NonGen / NLR:

LowerDate form received by agency:04/28/2000Actual:Facility name:THE TORO CO171 ft.Facility address:27671 LA PAZ

LAGUNA NIGUEL, CA 92677-3917

EPA ID: CAD982324527 Mailing address: P O BOX 489

RIVERSIDE, CA 92502-0489

Contact: ALBERT ROTH

Contact address: 5825 JASMINE ST

RIVERSIDE, CA 92504-1183

ECHO

Direction
Distance

Elevation Site Database(s) EPA ID Number

THE TORO CO (Continued)

1000189215

EDR ID Number

Contact country: US

Contact telephone: 909-785-3438 Contact email: Not reported

EPA Region: 09

Classification: Non-Generator

Description: Handler: Non-Generators do not presently generate hazardous waste

Owner/Operator Summary:

Owner/operator name: THE TORO CO
Owner/operator address: 5825 JASMINE ST
RIVERSIDE, CA 92504

Owner/operator country: Not reported 909-785-3438 Owner/operator telephone: Owner/operator email: Not reported Not reported Owner/operator fax: Not reported Owner/operator extension: Private Legal status: Owner/Operator Type: Owner Owner/Op start date: Not reported Owner/Op end date: Not reported

Owner/operator name: NOT REQUIRED Owner/operator address: NOT REQUIRED

NOT REQUIRED, ME 99999

Owner/operator country: Not reported Owner/operator telephone: 415-555-1212 Owner/operator email: Not reported Owner/operator fax: Not reported Owner/operator extension: Not reported Legal status: Private Owner/Operator Type: Operator Owner/Op start date: Not reported Owner/Op end date: Not reported

Handler Activities Summary:

U.S. importer of hazardous waste: No Mixed waste (haz. and radioactive): No Recycler of hazardous waste: No Transporter of hazardous waste: No Treater, storer or disposer of HW: Nο Underground injection activity: No On-site burner exemption: No Furnace exemption: No Used oil fuel burner: No Used oil processor: No User oil refiner: No Used oil fuel marketer to burner: No Used oil Specification marketer: No Used oil transfer facility: No Used oil transporter: No

Hazardous Waste Summary:

Waste code: D001

. Waste name: IGNITABLE WASTE

Distance EDR ID Number Elevation Site EDR ID Number Database(s) EPA ID Number

THE TORO CO (Continued) 1000189215

. Waste code: F001

. Waste name: THE FOLLOWING SPENT HALOGENATED SOLVENTS USED IN DEGREASING:

TETRACHLOROETHYLENE, TRICHLORETHYLENE, METHYLENE CHLORIDE, 1,1,1-TRICHLOROETHANE, CARBON TETRACHLORIDE AND CHLORINATED

FLUOROCARBONS; ALL SPENT SOLVENT MIXTURES/BLENDS USED IN DEGREASING CONTAINING, BEFORE USE, A TOTAL OF TEN PERCENT OR MORE (BY VOLUME) OF ONE OR MORE OF THE ABOVE HALOGENATED SOLVENTS OR THOSE SOLVENTS LISTED IN F002, F004, AND F005; AND STILL BOTTOMS FROM THE RECOVERY OF THESE

SPENT SOLVENTS AND SPENT SOLVENT MIXTURES.

Waste code: F002

Waste name: THE FOLLOWING SPENT HALOGENATED SOLVENTS: TETRACHLOROETHYLENE,

METHYLENE CHLORIDE, TRICHLOROETHYLENE, 1,1,1-TRICHLOROETHANE,

CHLOROBENZENE, 1,1,2-TRICHLORO-1,2,2-TRIFLUOROETHANE,

ORTHO-DICHLOROBENZENE, TRICHLOROFLUOROMETHANE, AND 1,1,2,

TRICHLOROETHANE; ALL SPENT SOLVENT MIXTURES/BLENDS CONTAINING, BEFORE USE, A TOTAL OF TEN PERCENT OR MORE (BY VOLUME) OF ONE OR MORE OF THE ABOVE HALOGENATED SOLVENTS OR THOSE SOLVENTS LISTED IN F001, F004, AND F005; AND STILL BOTTOMS FROM THE RECOVERY OF THESE SPENT SOLVENTS AND

SPENT SOLVENT MIXTURES.

Waste code: F005

Waste name: THE FOLLOWING SPENT NONHALOGENATED SOLVENTS: TOLUENE, METHYL ETHYL

KETONE, CARBON DISULFIDE, ISOBUTANOL, PYRIDINE, BENZENE,

2-ETHOXYETHANOL, AND 2-NITROPROPANE; ALL SPENT SOLVENT MIXTURES/BLENDS CONTAINING, BEFORE USE, A TOTAL OF TEN PERCENT OR MORE (BY VOLUME) OF ONE OR MORE OF THE ABOVE NONHALOGENATED SOLVENTS OR THOSE SOLVENTS LISTED IN F001, F002, OR F004; AND STILL BOTTOMS FROM THE RECOVERY OF

THESE SPENT SOLVENTS AND SPENT SOLVENT MIXTURES.

Violation Status: No violations found

FINDS:

Registry ID: 110002794762

Environmental Interest/Information System

RCRAInfo is a national information system that supports the Resource Conservation and Recovery Act (RCRA) program through the tracking of events and activities related to facilities that generate, transport, and treat, store, or dispose of hazardous waste. RCRAInfo allows RCRA program staff to track the notification, permit, compliance, and corrective action activities required under RCRA.

Click this hyperlink while viewing on your computer to access additional FINDS: detail in the EDR Site Report.

ECHO:

Envid: 1000189215 Registry ID: 110002794762

DFR URL: http://echo.epa.gov/detailed-facility-report?fid=110002794762

Direction Distance

Distance Elevation Site EDR ID Number

EDR ID Number

EPA ID Number

G50 CHAPLIN WALTERS INTERCOSTAL CORP. HAZNET S112949225

ENE 27671 LA PAZ RD

< 1/8 LAGUNA NIGUEL, CA 92677

0.084 mi.

442 ft. Site 3 of 4 in cluster G

Relative: HAZNET:

Lower Name: CHAPLIN WALTERS INTERCOSTAL CORP.

Actual: Address: 27671 LA PAZ RD

171 ft. City, State, Zip: LAGUNA NIGUEL, CA 926773917

Year: 2005

GEPAID: CAC002596711

Contact: CHARLIE WALTERS/ PRESIDENT

Telephone: 9494489940
Mailing Name: Not reported
Mailing Address: 27671 LA PAZ RD

Mailing City, St, Zip: LAGUNA NIGUEL, CA 926773917

Gen County: Orange
TSD EPA ID: CAT080013352
TSD County: Los Angeles
Tons: 0.1815

CA Waste Code: 331-Off-specification, aged or surplus organics

Method: R01-Recycler Facility County: Orange

Name: CHAPLIN WALTERS INTERCOSTAL CORP.

Address: 27671 LA PAZ RD

City, State, Zip: LAGUNA NIGUEL, CA 926773917

Year: 2005

GEPAID: CAC002596711

Contact: CHARLIE WALTERS/ PRESIDENT

Telephone: 9494489940
Mailing Name: Not reported
Mailing Address: 27671 LA PAZ RD

Mailing City, St, Zip: LAGUNA NIGUEL, CA 926773917

Gen County: Orange
TSD EPA ID: CAT080013352
TSD County: Los Angeles
Tons: 0.1815

CA Waste Code: 331-Off-specification, aged or surplus organics

Method: R01-Recycler Facility County: Orange

G51 JAMES HARDIE IRRIGATION

ENE 27671 LA PAZ RD

< 1/8 LAGUNA NIGUEL, CA 92656

0.084 mi.

442 ft. Site 4 of 4 in cluster G

 Relative:
 EMI:

 Lower
 Name:
 JAMES HARDIE IRRIGATION

 Actual:
 Address:
 27671 LA PAZ RD

Actual: Address: 27671 LA PAZ RD

171 ft. City, State, Zip: LAGUNA NIGUEL, CA 92656

 Year:
 1990

 County Code:
 30

 Air Basin:
 SC

 Facility ID:
 75715

 Air District Name:
 SC

SIC Code: 3523

Air District Name: SOUTH COAST AQMD

EMI S100863694

N/A

N/A

Direction Distance

EDR ID Number Elevation Site Database(s) **EPA ID Number**

JAMES HARDIE IRRIGATION (Continued)

S100863694

Community Health Air Pollution Info System: Not reported Not reported Consolidated Emission Reporting Rule:

Total Organic Hydrocarbon Gases Tons/Yr: 0 Reactive Organic Gases Tons/Yr: 0 Carbon Monoxide Emissions Tons/Yr: 0 NOX - Oxides of Nitrogen Tons/Yr: 0 SOX - Oxides of Sulphur Tons/Yr: 0 Particulate Matter Tons/Yr: 0 Part. Matter 10 Micrometers and Smllr Tons/Yr0

C52 **IMAGYN MEDICAL INC** S113052281 HAZNET ΝE 27651 LA PAZ RD N/A

< 1/8 LAGUNA NIGUEL, CA 92677

0.087 mi.

460 ft. Site 5 of 15 in cluster C

Relative: HAZNET:

Lower Name: IMAGYN MEDICAL INC Address: 27651 LA PAZ RD Actual: 169 ft.

LAGUNA NIGUEL, CA 926773917 City,State,Zip:

Year: 1998

GEPAID: CAL000079475 TOM HAZEN, VP MFG Contact:

Telephone: 7143622500 Mailing Name: Not reported Mailing Address: 27651 LA PAZ RD

Mailing City, St, Zip: LAGUNA NIGUEL, CA 926773917

Gen County: Orange CAT080014079 TSD EPA ID: TSD County: Contra Costa Tons: 0.015

551-Laboratory waste chemicals CA Waste Code:

H01-Transfer Station Method:

Facility County: Orange

IMAGYN MEDICAL INC Name: Address: 27651 LA PAZ RD

LAGUNA NIGUEL, CA 926773917 City,State,Zip:

Year: 1998

GEPAID: CAL000079475 Contact: TOM HAZEN, VP MFG

Telephone: 7143622500 Not reported Mailing Name: Mailing Address: 27651 LA PAZ RD

Mailing City,St,Zip: LAGUNA NIGUEL, CA 926773917

Gen County: Orange CAD008302903 TSD EPA ID: Los Angeles TSD County: Tons: 0.075

CA Waste Code: 551-Laboratory waste chemicals

Method: R01-Recycler Facility County: Orange

Name: IMAGYN MEDICAL INC Address: 27651 LA PAZ RD

City,State,Zip: LAGUNA NIGUEL, CA 926773917

Year: 1998

GEPAID: CAL000079475

Direction Distance

Elevation Site Database(s) EPA ID Number

IMAGYN MEDICAL INC (Continued)

S113052281

EDR ID Number

Contact: TOM HAZEN, VP MFG

Telephone: 7143622500
Mailing Name: Not reported
Mailing Address: 27651 LA PAZ RD

Mailing City, St, Zip: LAGUNA NIGUEL, CA 926773917

Gen County: Orange
TSD EPA ID: CAT080014079
TSD County: Contra Costa
Tons: 0.015

CA Waste Code: 551-Laboratory waste chemicals

Method: H01-Transfer Station

Facility County: Orange

Name: IMAGYN MEDICAL INC Address: 27651 LA PAZ RD

City, State, Zip: LAGUNA NIGUEL, CA 926773917

Year: 1998

GEPAID: CAL000079475 Contact: TOM HAZEN, VP MFG

Telephone: 7143622500
Mailing Name: Not reported
Mailing Address: 27651 LA PAZ RD

Mailing City, St, Zip: LAGUNA NIGUEL, CA 926773917

Gen County: Orange
TSD EPA ID: CAD008302903
TSD County: Los Angeles

TSD County: Los Angeles Tons: 0.075

CA Waste Code: 551-Laboratory waste chemicals

Method: R01-Recycler Facility County: Orange

Name: IMAGYN MEDICAL INC Address: 27651 LA PAZ RD

City, State, Zip: LAGUNA NIGUEL, CA 926773917

Year: 1997

GEPAID: CAL000079475
Contact: TOM HAZEN, VP MFG

Telephone: 7143622500
Mailing Name: Not reported
Mailing Address: 27651 LA PAZ RD

Mailing City, St, Zip: LAGUNA NIGUEL, CA 926773917

Gen County: Orange
TSD EPA ID: CAD008302903
TSD County: Los Angeles
Tons: 0.125

CA Waste Code: 331-Off-specification, aged or surplus organics

Method: R01-Recycler Facility County: Orange

Click this hyperlink while viewing on your computer to access 11 additional CA_HAZNET: record(s) in the EDR Site Report.

Direction Distance

EDR ID Number Elevation Site Database(s) **EPA ID Number**

H53 **BP WEST COAST PRODUCTS LLC 05907** HAZNET S113176028 N/A

NE 27491 LA PAZ RD

< 1/8 LAGUNA NIGUEL, CA 92677

0.091 mi.

478 ft. Site 1 of 20 in cluster H

Relative: HAZNET:

Lower BP WEST COAST PRODUCTS LLC 05907 Name:

Address: 27491 LA PAZ RD Actual:

City,State,Zip: LAGUNA NIGUEL, CA 92677 171 ft.

> Year: 2009 GEPAID: CAR000101691

Contact: JACKIE DOUGHERTY 9497354632 Telephone:

Mailing Name: Not reported Mailing Address: PO BOX 80249

Mailing City, St, Zip: RCHO STA MARG, CA 926880000

Gen County: Orange TSD EPA ID: CAD008302903 TSD County: Los Angeles Tons: 0.0175

CA Waste Code: 352-Other organic solids

H141-Storage, Bulking, And/Or Transfer Off Site--No Treatment/Reovery Method:

(H010-H129) Or (H131-H135)

Facility County: Orange

BP WEST COAST PRODUCTS LLC 05907 Name:

27491 LA PAZ RD Address:

City,State,Zip: LAGUNA NIGUEL, CA 92677

Year: 2009

GEPAID: CAR000101691 Contact: JACKIE DOUGHERTY

9497354632 Telephone: Mailing Name: Not reported Mailing Address: PO BOX 80249

Mailing City, St, Zip: RCHO STA MARG, CA 926880000

Gen County: Orange TSD EPA ID: CAT080013352 TSD County: Los Angeles Tons:

134-Aqueous solution with total organic residues less than 10 percent CA Waste Code: Method: H039-Other Recovery Of Reclamation For Reuse Including Acid

Regeneration, Organics Recovery Ect

Facility County: Orange

BP WEST COAST PRODUCTS LLC 05907 Name:

27491 LA PAZ RD Address:

LAGUNA NIGUEL, CA 92677 City,State,Zip:

Year: 2009

GEPAID: CAR000101691 Contact: JACKIE DOUGHERTY

9497354632 Telephone: Mailing Name: Not reported Mailing Address: PO BOX 80249

Mailing City, St, Zip: RCHO STA MARG, CA 926880000

Gen County: Orange CAD008302903 TSD EPA ID: Los Angeles TSD County: Tons: 0.0175

Direction Distance

EDR ID Number Elevation Site **EPA ID Number** Database(s)

BP WEST COAST PRODUCTS LLC 05907 (Continued)

S113176028

CA Waste Code: 352-Other organic solids

H141-Storage, Bulking, And/Or Transfer Off Site--No Treatment/Reovery Method:

(H010-H129) Or (H131-H135)

Facility County: Orange

BP WEST COAST PRODUCTS LLC 05907 Name:

Address: 27491 LA PAZ RD

City,State,Zip: LAGUNA NIGUEL, CA 92677

Year: 2009

GEPAID: CAR000101691 JACKIE DOUGHERTY Contact:

9497354632 Telephone: Mailing Name: Not reported Mailing Address: PO BOX 80249

Mailing City, St, Zip: RCHO STA MARG, CA 926880000

Gen County: Orange TSD EPA ID: CAT080013352 TSD County: Los Angeles Tons:

CA Waste Code: 134-Aqueous solution with total organic residues less than 10 percent H039-Other Recovery Of Reclamation For Reuse Including Acid Method:

Regeneration, Organics Recovery Ect

Facility County: Orange

BP WEST COAST PRODUCTS LLC 05907 Name:

27491 LA PAZ RD Address:

City, State, Zip: LAGUNA NIGUEL, CA 92677

Year: 2008

GEPAID: CAR000101691 JACKIE DOUGHERTY Contact:

Telephone: 9497354632 Mailing Name: Not reported Mailing Address: PO BOX 80249

Mailing City, St, Zip: RCHO STA MARG, CA 926880000

Gen County: Orange TSD EPA ID: CAT080013352 Los Angeles TSD County: Tons:

CA Waste Code: 134-Aqueous solution with total organic residues less than 10 percent Method: H039-Other Recovery Of Reclamation For Reuse Including Acid

Regeneration, Organics Recovery Ect

Facility County: Orange

> Click this hyperlink while viewing on your computer to access 33 additional CA HAZNET: record(s) in the EDR Site Report.

H54 ARCO #5907 UST U003432757 NE 27491 LA PAZ RD N/A

< 1/8 LAGUNA NIGUEL, CA 92677

0.091 mi.

Site 2 of 20 in cluster H 478 ft.

UST: Relative:

Lower Name: ARCO LAGUNA NIGUEL CENTER

Address: 27491 LA PAZ RD Actual:

City, State, Zip: LAGUNA NIGUEL, CA 92677 171 ft.

> Facility ID: FA0053641

Permitting Agency: Orange County Environmental Health

Direction Distance

Elevation Site Database(s) EPA ID Number

ARCO #5907 (Continued) U003432757

Latitude: 33.5638 Longitude: -117.70844

 Name:
 ARCO #5907

 Address:
 27491 LA PAZ RD

City, State, Zip: LAGUNA NIGUEL, CA 92677

Facility ID: 14985

Permitting Agency: ORANGE COUNTY
Latitude: 33.565081
Longitude: -117.7070646

ORANGE CO. UST:

Name: ARCO LAGUNA NIGUEL CENTER

Address: 27491 LA PAZ RD

City, State, Zip: LAGUNA NIGUEL, CA 92677

Facility ID: FA0053641

H55 ARCO FACILITY NO 05907 RCRA-SQG 1004677799
NE 27491 LA PAZ RD FINDS CAR000101691

NE 27491 LA PAZ RD < 1/8 LAGUNA NIGUEL, CA 92677

0.091 mi.

478 ft. Site 3 of 20 in cluster H

Relative: RCRA-SQG:

Lower Date form received by agency:06/21/2002

Actual: Facility name: ARCO FACILITY NO 05907
171 ft. Facility address: 27491 LA PAZ RD

LAGUNA NIGUEL, CA 92656

EPA ID: CAR000101691

Mailing address: P O BOX 6038

ARTESIA, CA 90702-6038

Contact: JACK OMAN
Contact address: P O BOX 6038

ARTESIA, CA 90702-6038

Contact country: US

Contact telephone: 714-690-2425 Contact email: Not reported

EPA Region: 09

Classification: Small Small Quantity Generator

Description: Handler: generates more than 100 and less than 1000 kg of hazardous

waste during any calendar month and accumulates less than 6000 kg of hazardous waste at any time; or generates 100 kg or less of hazardous waste during any calendar month, and accumulates more than 1000 kg of

hazardous waste at any time

Owner/Operator Summary:

Owner/operator name: B P WEST COAST PRODUCTS LLC

Owner/operator address: P O BOX 6038

ARTESIA, CA 90702

Owner/operator country: Not reported Owner/operator telephone: 714-690-2425 Owner/operator email: Not reported Not reported Owner/operator fax: Owner/operator extension: Not reported Legal status: Private Owner/Operator Type: Owner Owner/Op start date: Not reported

EDR ID Number

ECHO

Direction
Distance
Elevation

EDR ID Number

n Site Database(s) EPA ID Number

ARCO FACILITY NO 05907 (Continued)

1004677799

Owner/Op end date: Not reported

Handler Activities Summary:

U.S. importer of hazardous waste: Mixed waste (haz. and radioactive): No Recycler of hazardous waste: No Transporter of hazardous waste: No Treater, storer or disposer of HW: No Underground injection activity: On-site burner exemption: No Furnace exemption: No Used oil fuel burner: Nο Used oil processor: No User oil refiner: No Used oil fuel marketer to burner: No Used oil Specification marketer: No Used oil transfer facility: No Used oil transporter: No

Hazardous Waste Summary:

. Waste code: D000
. Waste name: Not Defined

. Waste code: D001

. Waste name: IGNITABLE WASTE

. Waste code: D018
. Waste name: BENZENE

Violation Status: No violations found

FINDS:

Registry ID: 110012202124

Environmental Interest/Information System

California Hazardous Waste Tracking System - Datamart (HWTS-DATAMART) provides California with information on hazardous waste shipments for generators, transporters, and treatment, storage, and disposal facilities

RCRAInfo is a national information system that supports the Resource Conservation and Recovery Act (RCRA) program through the tracking of events and activities related to facilities that generate, transport, and treat, store, or dispose of hazardous waste. RCRAInfo allows RCRA program staff to track the notification, permit, compliance, and corrective action activities required under RCRA.

<u>Click this hyperlink</u> while viewing on your computer to access additional FINDS: detail in the EDR Site Report.

ECHO:

Envid: 1004677799 Registry ID: 110012202124

Direction Distance

EDR ID Number Elevation Site **EPA ID Number** Database(s)

ARCO FACILITY NO 05907 (Continued)

1004677799

DFR URL: http://echo.epa.gov/detailed-facility-report?fid=110012202124

H56 ARCO PRODUCTS COMPANY HAZNET \$113054164 N/A

NE 27491 LA PAZ

< 1/8 LAGUNA NIGUEL, CA 92656

0.091 mi.

Site 4 of 20 in cluster H 478 ft.

Relative: HAZNET:

Lower Name: ARCO PRODUCTS COMPANY

27491 LA PAZ Address: Actual:

City, State, Zip: LAGUNA NIGUEL, CA 926560000 171 ft.

Year: 2014

GEPAID: CAL000083423

Contact: CARLOS RODRIGUEZ/ENV COMPL ADM

Telephone: 7146705402 Mailing Name: Not reported Mailing Address: PO BOX 6038

Mailing City, St, Zip: ARTESIA, CA 907026038

Gen County: Orange TSD EPA ID: NMD002208627

TSD County: Tons: 0.165

CA Waste Code: 352-Other organic solids

Method: H141-Storage, Bulking, And/Or Transfer Off Site--No Treatment/Reovery

(H010-H129) Or (H131-H135)

Facility County: Orange

ARCO PRODUCTS COMPANY Name:

27491 LA PAZ Address:

City, State, Zip: LAGUNA NIGUEL, CA 926560000

Year: 2014

GEPAID: CAL000083423

Contact: CARLOS RODRIGUEZ/ENV COMPL ADM

Telephone: 7146705402 Mailing Name: Not reported Mailing Address: PO BOX 6038

Mailing City, St, Zip: ARTESIA, CA 907026038

Gen County: Orange

TSD EPA ID: NMD002208627 TSD County: 99

Tons: 0.165

CA Waste Code: 352-Other organic solids

Method: H141-Storage, Bulking, And/Or Transfer Off Site--No Treatment/Reovery

(H010-H129) Or (H131-H135)

Facility County: Orange

ARCO PRODUCTS COMPANY Name:

Address: 27491 LA PAZ

City,State,Zip: LAGUNA NIGUEL, CA 926560000

Year:

GEPAID: CAL000083423

Contact: CARLOS RODRIGUEZ/ENV COMPL ADM

Telephone: 7146705402 Mailing Name: Not reported Mailing Address: PO BOX 6038

Mailing City, St, Zip: ARTESIA, CA 907026038

Gen County: Orange

Direction Distance

EDR ID Number Elevation Site **EPA ID Number** Database(s)

ARCO PRODUCTS COMPANY (Continued)

S113054164

TSD EPA ID: CAT080013352 TSD County: Los Angeles

Tons: 0.714

CA Waste Code: 134-Aqueous solution with total organic residues less than 10 percent

Method: R01-Recycler Facility County: Orange

Name: ARCO PRODUCTS COMPANY

Address: 27491 LA PAZ

City, State, Zip: LAGUNA NIGUEL, CA 926560000

Year: 2001

CAL000083423 GEPAID:

Contact: CARLOS RODRIGUEZ/ENV COMPL ADM

Telephone: 7146705402 Mailing Name: Not reported Mailing Address: PO BOX 6038

Mailing City,St,Zip: ARTESIA, CA 907026038

Gen County: Orange TSD EPA ID: CAT080013352 TSD County: Los Angeles

Tons: 0.42

CA Waste Code: 134-Aqueous solution with total organic residues less than 10 percent

Method:

Facility County: Orange

Name: ARCO PRODUCTS COMPANY

Address: 27491 LA PAZ

City,State,Zip: LAGUNA NIGUEL, CA 926560000

Year: 2001

CAL000083423 GEPAID:

CARLOS RODRIGUEZ/ENV COMPL ADM Contact:

Telephone: 7146705402 Mailing Name: Not reported Mailing Address: PO BOX 6038

ARTESIA, CA 907026038 Mailing City, St, Zip:

Orange Gen County: TSD EPA ID: CAT080013352 TSD County: Los Angeles Tons: 0.714

CA Waste Code: 134-Aqueous solution with total organic residues less than 10 percent

Method: R01-Recycler Facility County: Orange

> Click this hyperlink while viewing on your computer to access 16 additional CA HAZNET: record(s) in the EDR Site Report.

ARCO LAGUNA NIGUEL CENTER H57

27491 LA PAZ RD

< 1/8

LAGUNA NIGUEL, CA 92677

0.091 mi.

NE

Site 5 of 20 in cluster H 478 ft.

FINDS: Relative:

Lower

Registry ID: 110065059288 Actual:

171 ft.

Environmental Interest/Information System

RCRAInfo is a national information system that supports the Resource

1023219728

N/A

FINDS

ECHO

Direction Distance

EDR ID Number Elevation Site **EPA ID Number** Database(s)

ARCO LAGUNA NIGUEL CENTER (Continued)

1023219728

1024824002

CAL000345961

Conservation and Recovery Act (RCRA) program through the tracking of events and activities related to facilities that generate, transport, and treat, store, or dispose of hazardous waste. RCRAInfo allows RCRA program staff to track the notification, permit, compliance, and corrective action activities required under RCRA.

STATE MASTER

Click this hyperlink while viewing on your computer to access additional FINDS: detail in the EDR Site Report.

ECHO:

Envid: 1023219728 Registry ID: 110065059288

DFR URL: http://echo.epa.gov/detailed-facility-report?fid=110065059288

ARCO LAGUNA NIGUEL CENTER H58 RCRA NonGen / NLR

27491 LA PAZ RD NF

< 1/8 LAGUNA NIGUEL, CA 92677

0.091 mi.

Site 6 of 20 in cluster H 478 ft. Relative: RCRA NonGen / NLR:

Lower Date form received by agency:08/20/2009

Facility name: ARCO LAGUNA NIGUEL CENTER Actual:

Facility address: 27491 LA PAZ RD 171 ft.

> LAGUNA NIGUEL, CA 92677-3739 CAL000345961 EPA ID:

Mailing address: 301 S ANAHEIM BLVD

ANAHEIM, CA 92805-0000

Contact: JERRY ZOMORODIAN Contact address: 301 S ANAHEIM BLVD

ANAHEIM, CA 92805

Contact country: Not reported Contact telephone: 714-781-2999

Contact email: ALLAMERICANPETROLEUM@YAHOO.COM

EPA Region: 09

Classification: Non-Generator

Description: Handler: Non-Generators do not presently generate hazardous waste

Owner/Operator Summary:

Owner/operator name: JERRY ZOMORODIAN 301 S ANAHEIM BLVD Owner/operator address:

ANAHEIM, CA 92805

Owner/operator country: Not reported Owner/operator telephone: 714-781-2999 Owner/operator email: Not reported Owner/operator fax: Not reported Owner/operator extension: Not reported Legal status: Other Owner/Operator Type: Operator Owner/Op start date: Not reported Owner/Op end date: Not reported

Owner/operator name: ALL AMERICAN PETROLEUM CORP

Owner/operator address: 301 S ANAHEIM BLVD

Direction Distance

Distance EDR ID Number Elevation Site EDR ID Number Database(s) EPA ID Number

ARCO LAGUNA NIGUEL CENTER (Continued)

1024824002

ANAHEIM, CA 92805 Not reported

Owner/operator country: Owner/operator telephone: 714-781-2991 Owner/operator email: Not reported Owner/operator fax: Not reported Owner/operator extension: Not reported Legal status: Other Owner/Operator Type: Owner Owner/Op start date: Not reported Owner/Op end date: Not reported

Handler Activities Summary:

U.S. importer of hazardous waste: Mixed waste (haz. and radioactive): No Recycler of hazardous waste: Nο Transporter of hazardous waste: Yes Treater, storer or disposer of HW: No Underground injection activity: No On-site burner exemption: No Furnace exemption: No Used oil fuel burner: Nο Used oil processor: No User oil refiner: No Used oil fuel marketer to burner: No Used oil Specification marketer: No Used oil transfer facility: No Used oil transporter: No

Violation Status: No violations found

H59 ARCO LAGUNA NIGUEL CENTER

NE 27491 LA PAZ RD

LAGUNA NIGUEL, CA 92677

< 1/8 0.091 mi.

478 ft. Site 7 of 20 in cluster H

Relative: CERS HAZ WASTE:

 Lower
 Site ID:
 93192

 Actual:
 CERS ID:
 10461430

171 ft. CERS Description: Hazardous Waste Generator

Violations:

Site ID: 93192

Site Name: ARCO LAGUNA NIGUEL CENTER

Violation Date: 10-07-2014

Citation: 22 CCR 12 66262.34(f) - California Code of Regulations, Title 22,

Chapter 12, Section(s) 66262.34(f)

Violation Description: Failure to properly label hazardous waste accumulation containers with

the following requirements: "Hazardous Waste", name and address of the

CERS HAZ WASTE

CERS TANKS

HAZNET

CERS

S113798343

N/A

generator, physical and chemical characteristics of the Hazardous

Waste, and starting accumulation date.

Violation Notes: Returned to compliance on 10/17/2014. The waste fuel/water drum was

not properly identified. Fill out the required information on the

hazardous waste label that is posted on this drum.

Violation Division: Orange County Environmental Health

Violation Program: HW
Violation Source: CERS

Site ID: 93192

Distance

Elevation Site Database(s) EPA ID Number

ARCO LAGUNA NIGUEL CENTER (Continued)

S113798343

EDR ID Number

Site Name: ARCO LAGUNA NIGUEL CENTER

Violation Date: 10-07-2014

Citation: HSC 6.95 25508(a)(1) - California Health and Safety Code, Chapter

6.95, Section(s) 25508(a)(1)

Violation Description: Failure to complete and electronically submit a site map with all

required content.

Violation Notes: Returned to compliance on 02/17/2015.

Violation Division: Orange County Environmental Health

Violation Program: HMRRP
Violation Source: CERS

Site ID: 93192

Site Name: ARCO LAGUNA NIGUEL CENTER

Violation Date: 10-03-2016

Citation: 23 CCR 16 2715(i) - California Code of Regulations, Title 23, Chapter

16, Section(s) 2715(i)

Violation Description: Failure to have a properly qualified service technician test leak

detection equipment as required every 12 months (vapor, pressure, hydrostatic (VPH) system, sensors, line-leak detectors (LLD),

automatic tank gauge (ATG), etc.).

Violation Notes: Returned to compliance on 10/03/2016. The overfill prevention using

the ATG was last certified on 10/7/2014. Since the ATG is used for overfill protection, it should have been tested in 2015. It was missed due to a faulty external alarm that required work, and the retest was not scheduled. The ATG's passed testing this date and the violation

was abated.

Violation Division: Orange County Environmental Health

Violation Program: UST Violation Source: CERS

Site ID: 93192

Site Name: ARCO LAGUNA NIGUEL CENTER

Violation Date: 10-02-2017

Citation: HSC 6.95 25505(a)(4) - California Health and Safety Code, Chapter

6.95, Section(s) 25505(a)(4)

Violation Description: Failure to provide initial and annual training to all employees in

safety procedures in the event of a release or threatened release of a hazardous material or failure to document and maintain training

records for a minimum of three years.

Violation Notes: Returned to compliance on 10/13/2017. The hazardous materials training was reviewed, but both Kasandra and Manny who were at the site during

the inspection were unaware of the dangers of the hazardous materials stored at the site, and the map location for the evacuation area. Please train all staff on BEP and also ensure that all new staff are trained as well as old staff. Submit proof of training on BEP within

30 days to abate the violation.

Violation Division: Orange County Environmental Health

Violation Program: HMRRP
Violation Source: CERS

Site ID: 93192

Site Name: ARCO LAGUNA NIGUEL CENTER

Violation Date: 10-07-2014

Citation: HSC 6.95 25508(a)(1) - California Health and Safety Code, Chapter

6.95, Section(s) 25508(a)(1)

Violation Description: Failure to complete and electronically submit hazardous material

inventory information for all reportable hazardous materials on site

Distance

Elevation Site Database(s) EPA ID Number

ARCO LAGUNA NIGUEL CENTER (Continued)

S113798343

EDR ID Number

at or above reportable quantities.

Violation Notes: Returned to compliance on 02/17/2015.
Violation Division: Orange County Environmental Health

Violation Program: HMRRP Violation Source: CERS

Site ID: 93192

Site Name: ARCO LAGUNA NIGUEL CENTER

Violation Date: 10-07-2014

Citation: HSC 6.95 25505(a)(4) - California Health and Safety Code, Chapter

6.95, Section(s) 25505(a)(4)

Violation Description: Failure to provide initial and annual training to all employees in

safety procedures in the event of a release or threatened release of a hazardous material or failure to document and maintain training

records for a minimum of three years. Returned to compliance on 02/17/2015. Orange County Environmental Health

Violation Division: Orange C
Violation Program: HMRRP
Violation Source: CERS

Violation Notes:

Site ID: 93192

Site Name: ARCO LAGUNA NIGUEL CENTER

Violation Date: 10-03-2016

Citation: 23 CCR 16 2715(i) - California Code of Regulations, Title 23, Chapter

16, Section(s) 2715(i)

Violation Description: Failure to have a properly qualified service technician test leak

detection equipment as required every 12 months (vapor, pressure, hydrostatic (VPH) system, sensors, line-leak detectors (LLD),

automatic tank gauge (ATG), etc.).

Violation Notes: Returned to compliance on 10/15/2016. The monitoring certification

results have not been submitted to this Agency. Monitoring cert results are required to be submitted within 30 days of the testing. The 10/2015 testing results (with the untested ATG components) were not submitted as required. Either submit a hard copy or upload the monitoring cert results to CERS within 30 days. Please email me when you if you upload to CERS and I will review and abate the violation.

Violation Division: Orange County Environmental Health

Violation Program: UST Violation Source: CERS

Site ID: 93192

Site Name: ARCO LAGUNA NIGUEL CENTER

Violation Date: 10-02-2017

Citation: 23 CCR 6.7 25284, 25286 - California Code of Regulations, Title 23,

Chapter 6.7, Section(s) 25284, 25286

Violation Description: Failure to submit a complete and accurate application for a permit to

operate a UST, or for renewal of the permit.

Violation Notes: Returned to compliance on 10/13/2017. Please check the CERS submittals

for USTS under the UDC section, you indicate that the UDC stops product flow at the dispenser, this is usually only the case with a Bravo/chain sensor. Please check the entries for this section, and ensure that they are completely accurate. Resubmit CERS within 30 days

to abate the violaiton.

Violation Division: Orange County Environmental Health

Violation Program: UST Violation Source: CERS

Direction Distance

Elevation Site Database(s) EPA ID Number

ARCO LAGUNA NIGUEL CENTER (Continued)

S113798343

EDR ID Number

Site ID: 93192

Site Name: ARCO LAGUNA NIGUEL CENTER

Violation Date: 10-02-2017

Citation: HSC 6.95 25508(a)(1) - California Health and Safety Code, Chapter

6.95, Section(s) 25508(a)(1)

Violation Description: Failure to complete and electronically submit a site map with all

required content.

Violation Notes: Returned to compliance on 10/13/2017. The map is not adequate, add the

following items; -all entrances and exits to building, -you show a fire hydrant on the corner of Avila and La Paz- that is not where the nearest fire hydrant is, it north of this location- add it to the map -add the water shutoff outside -add electrical shutoff outside -add

evacuation staging area

Violation Division: Orange County Environmental Health

Violation Program: HMRRP Violation Source: CERS

Evaluation:

Eval General Type: Other/Unknown Eval Date: 02-18-2015

Violations Found: No

Eval Type: Other, not routine, done by local agency

Eval Notes: On site for a modification inspection. Flex hose was replaced. Primary

piping was pressurized to 60 psi. Flex hose and connections were

"soaped". No leaking noticed. Pressure held for 60 minutes.

Eval Division: Orange County Environmental Health

Eval Program: UST Eval Source: CERS

Eval General Type: Other/Unknown Eval Date: 03-09-2015

Violations Found: No

Eval Type: Other, not routine, done by local agency

Eval Notes: Partial SB989 and final monitor certification notification.

Eval Division: Orange County Environmental Health

Eval Program: UST Eval Source: CERS

Eval General Type: Other/Unknown Eval Date: 04-01-2016

Violations Found: No

Eval Type: Other, not routine, done by local agency
Eval Notes: Reviewed and accepted submittal in CERS.
Eval Division: Orange County Environmental Health

Eval Program: HMRRP Eval Source: CERS

Eval General Type: Other/Unknown
Eval Date: 09-12-2016
Violations Found: No

Eval Type: Other, not routine, done by local agency

Eval Notes: Plan check closure status check. File review and call to Karen

McCabney (facility DO). Requested necessary testing reports to close

plan.

Eval Division: Orange County Environmental Health

Eval Program: UST Eval Source: CERS

Direction Distance

Elevation Site Database(s) EPA ID Number

ARCO LAGUNA NIGUEL CENTER (Continued)

S113798343

EDR ID Number

Eval General Type: Other/Unknown Eval Date: 09-29-2016

Violations Found: No

Eval Type: Other, not routine, done by local agency

Eval Notes: Review of diesel testing; leak detector test, secondary piping, UDC

1/2,3/4 and 5/6, and turbine/piping sump. the manifest for triple

rinse of tank also received. Closed case this date.

Eval Division: Orange County Environmental Health

Eval Program: UST Eval Source: CERS

Eval General Type: Compliance Evaluation Inspection

Eval Date: 10-02-2015

Violations Found: No

Eval Type: Routine done by local agency

Eval Notes: On site for a routine compliance inspection. Chris Scharnus of Shan

Cor currently performing a tank system monitoring certification.

Current ICC, VMI and Veeder-Root certifications provided upon request. Facility consists of three 10,000 gallon gasoline tanks, one 10,000 gallon diesel tank and six UDCs. The eight tank top sumps and six UDCs were free of liquid. All sensors were located at the low/proper area of secondary containment. Designated operator inspection reports reviewed for the past 12 months. Documented alarms were followed up on. Corrective action verbiage and documentation were attached or on

the corresponding reports. Employee training provided on 7-20-15. Records kept on site and available for review. SB 989 testing performed/passed on 10-30-13. Certification of financial responsibility valid through tomorrow 10-3-15. Reviewed and declined

the latest CERS submittal. Please make the following modifications/updates to the submittal: Tank [Truncated]

Eval Division: Orange County Environmental Health

Eval Program: UST Eval Source: CERS

Eval General Type: Other/Unknown Eval Date: 10-07-2015

Violations Found: No

Eval Type: Other, not routine, done by local agency
Eval Notes: Reviewed and accepted submittal in CERS.
Eval Division: Orange County Environmental Health

Eval Program: HMRRP Eval Source: CERS

Eval General Type: Other/Unknown Eval Date: 10-13-2017

Violations Found: No

Eval Type: Other, not routine, done by local agency

Eval Notes: Review of CERS submittal in regards to outstanding violation. The map

has been updated to include all required items. The violation was

abated the the CERS submittal accepted.

Eval Division: Orange County Environmental Health

Eval Program: HMRRP Eval Source: CERS

Eval General Type: Other/Unknown Eval Date: 0-15-2016

Violations Found: No

MAP FINDINGS Map ID Direction

Distance

EDR ID Number Elevation Site **EPA ID Number** Database(s)

ARCO LAGUNA NIGUEL CENTER (Continued)

S113798343

Eval Type: Other, not routine, done by local agency

Eval Notes: Review of CERS. 2016 Monitoring Cert reviewed, all passed DO-Karen

McKabney 6/8/2017 financial responsibility/cfo-8/15/2017

Eval Division: Orange County Environmental Health

Eval Program: UST Eval Source: **CERS**

Eval General Type: Other/Unknown Eval Date: 11-15-2013

Violations Found: No

Eval Type: Other, not routine, done by local agency

Eval Notes: Received report for SB 989 testing performed on 10-30-13. All 24

components passed secondary containment testing.

Eval Division: Orange County Environmental Health

Eval Program: UST Eval Source: **CERS**

Other/Unknown Eval General Type: Eval Date: 01-25-2017

Violations Found: No

Eval Type: Other, not routine, done by local agency

Eval Notes: accepted in CERS for 2017

Orange County Environmental Health **Eval Division:**

Eval Program: **HMRRP** Eval Source: **CERS**

Eval General Type: Other/Unknown Eval Date: 02-17-2015

Violations Found: No

Eval Type: Other, not routine, done by local agency

On site for a modification inspection. Met with Fernando Martinez who **Eval Notes:**

performed the modifications. Current ICC certification (installation/retrofit) provided. Contractors license previously

provided. New diesel line has been installed. Diesel connections have been installed to the three UDCs closest to the building and to the turbine sump of the converted UST. Primary piping was pressurized to 80 psi. All connections were "soaped", no bubbling noticed. Pressure held for 60 minutes. Pressure was lowered to 50 psi after testing.

Eval Division: Orange County Environmental Health

Eval Program: UST **CERS** Eval Source:

Eval General Type: Other/Unknown Eval Date: 02-18-2015

Violations Found: No

Eval Type: Other, not routine, done by local agency

Eval Notes: On site for a follow up inspection. Waste sump water drum has been

> picked up. No hazardous waste stored on site on this date. Reviewed hazardous waste pickup documentation. Manifest for 45 gallons of water/fuel mixture picked up by Able Environmental on 10-17-14.

Deleted violation I400. No violations noted at this time.

Eval Division: Orange County Environmental Health

HW Eval Program: Eval Source: **CERS**

Eval General Type: Other/Unknown Eval Date: 02-20-2015

Direction Distance

EDR ID Number Elevation Site **EPA ID Number** Database(s)

ARCO LAGUNA NIGUEL CENTER (Continued)

S113798343

Violations Found: No

Eval Type: Other, not routine, done by local agency

Eval Notes: Deleted all existing violations. **Eval Division:** Orange County Environmental Health

Eval Program: HMRRP Eval Source: CERS

Eval General Type: Other/Unknown Eval Date: 08-22-2016

Violations Found: No

Eval Type: Other, not routine, done by local agency

Eval Notes: Reviewed and accepted CERS submittal. CFR updated/valid through

8-15-17.

Eval Division: Orange County Environmental Health

Eval Program: UST Eval Source: **CERS**

Eval General Type: Other/Unknown Eval Date: 09-13-2013

Violations Found: No

Eval Type: Other, not routine, done by local agency

Eval Notes: Monitor cert notification

Orange County Environmental Health **Eval Division:**

Eval Program: UST Eval Source: **CERS**

Eval General Type: Other/Unknown Eval Date: 09-18-2013

Violations Found: No

Eval Type: Other, not routine, done by local agency

Eval Notes: Monitor cert notification

Eval Division: Orange County Environmental Health

Eval Program: UST **Eval Source: CERS**

Other/Unknown Eval General Type: Eval Date: 09-29-2016

Violations Found: No

Eval Type: Other, not routine, done by local agency

Eval Notes: Not reported

Eval Division: Orange County Environmental Health

Eval Program: UST Eval Source: **CERS**

Eval General Type: Compliance Evaluation Inspection

10-02-2017 Eval Date: Violations Found: Yes

Eval Type: Routine done by local agency

Eval Notes: On site to conduct hazardous materials chemical inventory and business

emergency plan inspection this date, consent to enter, inspect and take photographs was given by - Kashandra Delgado, manager. The HMBEP has been submitted through CERS Employee Business Emergency Plan Training was reviewed this date, but deemed inadequate, see violation. Safety/cleanup equipment is available. Hazardous materials storage

area were reviewed at this time. The facility has the following hazardous materials that exceed the required disclosure quantities: gas, diesel, CO2 and fuel contaminated liquid waste **Please note, you

Distance **EDR ID Number** Elevation **EPA ID Number** Site Database(s)

ARCO LAGUNA NIGUEL CENTER (Continued)

S113798343

are required to review the submittal yearly and resubmit prior to March 1st each year. You will get communication (probably email) indicating you should go in and review and resubmit around January of each year as a reminder. Emailed copy of inspection this date.

Orange County Environmental Health

Eval Division: HMRRP Eval Program: Eval Source: **CERS**

Eval General Type: Compliance Evaluation Inspection

Eval Date: 10-07-2014 Violations Found: Yes

Routine done by local agency Eval Type:

Eval Notes: On site for a routine Haz-Mat disclosure inspection. Reviewed

> submittal in CERS. Locations for the disclosed items on the map appear to be correct except for the emergency shut offs and the fire hydrant. Electrical panel is on the "Avila" wall on the inside of the building not the "La Paz" wall. Also, the water and gas shut offs are indicated outside of the building, it appears they are on the inside. Finally, the fire hydrant is located on the other side of "Avilla". Make these changes to the site map and re submit on CERS The CO2 tank on site will need to be added to the chemical disclosure and site map. Records for employee training per the emergency plan not available for review. Make sure records for hazardous material management training are available for review. Provide copy to Health Care Agency. Business

emergency plan kept on site and available for review.

Eval Division: Orange County Environmental Health

Eval Program: HMRRP Eval Source: **CERS**

Compliance Evaluation Inspection Eval General Type:

Eval Date: 10-10-2013 Violations Found: No

Eval Type: Routine done by local agency

Eval Notes: On site for routine inspection. Veeder-Root monitor test button

> operational on this date. Printout indicates all sensors/functions normal. Monthly designated operator (DO) inspection reports reviewed. No fuel alarms documented for the past 12 months. Training provided by the DO on 4-18-13. Training was documented (nine employees). Certification of financial responsibility valid through 10-3-14. Copy provided during inspection. Latest UST monitor certification performed on 10-9-13. * Make sure copy of report for this testing/certification is provided to Health Care Agency within 30 days. Monitoring procedure and leak response plan kept on site and available for review. Health Care Agency files indicate the latest secondary containment testing

was performed on 10-28-10. Triennial testing will be due again by 10-28-13. Provide results to Health Care Agency. * If more recent testing has been performed, provide results to Health Care Agency. No violations [Truncated]

Eval Division: Orange County Environmental Health

Eval Program: UST Eval Source: **CERS**

Other/Unknown Eval General Type: 10-10-2013 Eval Date: Violations Found: No

Eval Type: Other, not routine, done by local agency

Eval Notes: On site for initial hazardous materials and business emergency plan

Distance

Elevation Site Database(s) EPA ID Number

ARCO LAGUNA NIGUEL CENTER (Continued)

S113798343

EDR ID Number

inspection. Consent to enter, inspect, and take photographs was granted by Jerry Zomorodian. Observed the facility and inspected hazardous materials storage. The following hazardous materials were observed in amounts that exceed the required disclosure quantities: - One 55 gallon drum of solid waste with fuel - One 55 gallon drum of liquid waste with fuel - Four 10,000 gallon USTs This report serves as notice that the facility must submit the following documents electronically within 30 days of this report: - Business Emergency Plan - Hazardous Materials Chemical Inventory - Site Map The facility is responsible for identifying all hazardous materials, to include hazardous wastes, which are above the disclosure thresholds. If there is a change in the type or amount of chemicals that are maintained on site, please submit revised documents (electronically) within 30 days

of the change. [Truncated] Orange County Environmental Health

Eval Program: HMRRP Eval Source: CERS

Eval Division:

Eval General Type: Other/Unknown Eval Date: 10-17-2014

Violations Found: No

Eval Type: Other, not routine, done by local agency

Eval Notes: Received results for a UST monitoring system certification performed

on 10-7-14. All monitoring equipment operational per manufacturer's

specifications.

Eval Division: Orange County Environmental Health

Eval Program: UST Eval Source: CERS

Eval General Type: Other/Unknown
Eval Date: 02-17-2015
Violations Found: No

Eval Type: Other, not routine, done by local agency

Eval Notes: Reviewed and declined submittal in CERS. One of the four gasoline USTs

is currently being converted to diesel. Please change this for the corresponding UST. The leak detector will also change from electronic on to mechanical (VMI 2000). Indicate this as well. Resubmit after

modifications have been performed.

Eval Division: Orange County Environmental Health

Eval Program: UST Eval Source: CERS

Eval General Type: Other/Unknown Eval Date: 02-18-2015

Violations Found: No

Eval Type: Other, not routine, done by local agency

Eval Notes: On site for a follow-up hazardous material disclosure inspection. CO2

has been added to the hazardous material inventory. Site map has been modified. Locations for the disclosed items on the site map are accurate. Reviewed employee training log for emergency response plan/hazardous materials. Ten employees were trained within the past 12 months. All actions items from the 10-7-14 inspection have been addressed. No violations noted at this time. Accepted latest CERS

disclosure.

Eval Division: Orange County Environmental Health

Eval Program: HMRRP
Eval Source: CERS

Direction Distance

EDR ID Number Elevation Site **EPA ID Number** Database(s)

ARCO LAGUNA NIGUEL CENTER (Continued)

S113798343

Eval General Type: Other/Unknown 10-25-2013 Eval Date:

Violations Found: Nο

Other, not routine, done by local agency Eval Type:

Eval Notes: SB 989 test notification

Eval Division: Orange County Environmental Health

Eval Program: UST **CERS** Eval Source:

Eval General Type: Other/Unknown Eval Date: 03-12-2015

Violations Found: No

Eval Type: Other, not routine, done by local agency

Eval Notes: Diesel Line Test notification

Eval Division: Orange County Environmental Health

Eval Program: UST Eval Source: **CERS**

Eval General Type: Other/Unknown Eval Date: 03-13-2015

Violations Found: No

Eval Type: Other, not routine, done by local agency

Eval Notes: On site for a final inspection, Contractor was one hour late. A line

test was performed on the diesel primary line on this date (Passed per Marty Schwartz of OC Tank testing). Report attached. On site to verify leak detector testing and secondary containment testing. Received current ICC & VMI from David Simon of Shancor. Provide results for the following testing to Health Care Agency: > Diesel leak detector > Diesel secondary pipeline > UDCs 1/2, 3/4 and 5/6 > Diesel

turbine/piping sump > Manifest copy for the triple rinsing of the tank

Eval Division: Orange County Environmental Health

Eval Program: UST Eval Source: **CERS**

Eval General Type: Other/Unknown 09-22-2016 Eval Date:

Violations Found: No

Eval Type: Other, not routine, done by local agency

Reviewed and accepted submittal in CERS. CFR updated (valid through **Eval Notes:**

8-15-17).

Eval Division: Orange County Environmental Health

Eval Program: UST Eval Source: **CERS**

Other/Unknown Eval General Type: Eval Date: 09-28-2016

Violations Found: No

Eval Type: Other, not routine, done by local agency

Eval Notes: Monitor cert notification

Eval Division: Orange County Environmental Health

Eval Program: UST Eval Source: **CERS**

Eval General Type: Other/Unknown Eval Date: 09-30-2015

Violations Found: No

Other, not routine, done by local agency Eval Type:

Direction Distance

Elevation Site Database(s) EPA ID Number

ARCO LAGUNA NIGUEL CENTER (Continued)

S113798343

EDR ID Number

Eval Notes: Monitor cert notification

Eval Division: Orange County Environmental Health

Eval Program: UST Eval Source: CERS

Eval General Type: Compliance Evaluation Inspection

Eval Date: 10-02-2015

Violations Found: No

Eval Type: Routine done by local agency

Eval Notes: Inspected perimeter of facility including the dumpster area.

Permission to inspect granted by Kashandra Espinosa. Manifests for hazardous waste pickup kept on site and available for review. Hazardous waste properly stored and identified. Business emergency plan kept on site and available for review. No violations noted at

this time.

Eval Division: Orange County Environmental Health

Eval Program: HW
Eval Source: CERS

Eval General Type: Compliance Evaluation Inspection

Eval Date: 10-03-2016

Violations Found: Yes

Eval Type: Routine done by local agency

Eval Notes: Routine inspection conducted this date in regards to underground

storage tank, consent to enter, inspect and take photographs was given by? Kasandra Espinoza, manager. Monitoring system certification was conducted at this time. Tester name Dave Simon, business Shancor performed the monitor cert. Ensure submittal of monitor cert test results within 30 days. Tester provided the following certifications: ICC Tech exp 12/5/2017, Veeder-Root tech exp 3/13/2018 VMI/vaporless 8/2/2018 The Veeder-Root monitoring panel showed all functions normal. Sensors and sumps in good order this date. The following documents were available for review: CUPA Business Activities form, CUPA Business Owner / Operator Identification form CUPA UST Facility

Information form, CUPA UST Tank Information forms, CUPA UST monitoring

plan, CUPA UST response plan, Monitoring site map are available on-site. SB989 test results dated 10/30/2013 Monitor Cert test results

dated [Truncated]

Eval Division: Orange County Environmental Health

Eval Program: UST Eval Source: CERS

Eval General Type: Other/Unknown Eval Date: 10-07-2014

Violations Found: No

Eval Type: Other, not routine, done by local agency

Eval Notes: Reviewed and accepted the chemical disclosure and site map re

submittal on CERS.

Eval Division: Orange County Environmental Health

Eval Program: HMRRP Eval Source: CERS

Eval General Type: Compliance Evaluation Inspection

Eval Date: 10-07-2014 Violations Found: Yes

Eval Type: Routine done by local agency

Eval Notes: Inspected perimeter of facility including the dumpster area.

Distance

Elevation Site Database(s) EPA ID Number

ARCO LAGUNA NIGUEL CENTER (Continued)

S113798343

EDR ID Number

Permission to inspect granted by Sonia Armand. Manifests for hazardous waste pickup reviewed on site. Contingency plan kept on site and available for review. Solid waste drum appears to be empty on this

date.

Eval Division: Orange County Environmental Health

Eval Program: HW
Eval Source: CERS

Eval General Type: Compliance Evaluation Inspection

Eval Date: 10-10-2013 Violations Found: No

Violations Found: No
Eval Type: Routine done by local

Eval Type: Routine done by local agency
Eval Notes: Inspected perimeter of facility including the dumpster area.

Permission to inspect and take necessary photos granted by Jerry Zomorodian. Manifests for hazardous waste pickup reviewed on site. Hazardous waste properly stored, labeled and dated. Business emergency

plan kept on site and available for review. No violations noted at

this time.

Eval Division: Orange County Environmental Health

Eval Program: HW
Eval Source: CERS

Eval General Type: Other/Unknown Eval Date: 010-13-2017

Violations Found: No

Eval Type: Other, not routine, done by local agency

Eval Notes: Review of CERS submittal in regards to outstanding violation. The CERS

submittal UDC monitoring has been updated and accepted. Violation

abated this date.

Eval Division: Orange County Environmental Health

Eval Program: UST Eval Source: CERS

Eval General Type: Other/Unknown
Eval Date: 10-22-2014
Violations Found: No

Eval Type: Other, not routine, done by local agency

Eval Notes: plan review and approval

Eval Division: Orange County Environmental Health

Eval Program: UST Eval Source: CERS

Eval General Type: Other/Unknown Eval Date: 11-01-2017

Violations Found: No

Eval Type: Other, not routine, done by local agency

Eval Notes: CERS submittal reviewed and was not accepted. See comment below: Under

the "Identification" of the Business Owner/Operator Information Section, please update field to the business name, not the name if the

individual. Any questions, please feel free to contact me at minh.le@ochca.com or 714-720-1327. Thank you. Minh Le.

Eval Division: Orange County Environmental Health

Eval Program: HMRRP Eval Source: CERS

Eval General Type: Other/Unknown Eval Date: 02-01-2016

Direction Distance

EDR ID Number Elevation Site **EPA ID Number** Database(s)

ARCO LAGUNA NIGUEL CENTER (Continued)

S113798343

Violations Found: No

Eval Type: Other, not routine, done by local agency Eval Notes: File review and call to contact regarding status

Eval Division: Orange County Environmental Health

Eval Program: UST **CERS Eval Source:**

Eval General Type: Other/Unknown 02-06-2015 Eval Date:

Violations Found: No

Eval Type: Other, not routine, done by local agency **Eval Notes:** Plan review and inspection scheduling **Eval Division:** Orange County Environmental Health

Eval Program: Eval Source: **CERS**

Eval General Type: Other/Unknown Eval Date: 02-18-2015 Violations Found: No

Eval Type: Other, not routine, done by local agency

Eval Notes: On site for a modification inspection. Secondary diesel line was

pressurized to 6 psi. Pressure held for 60 minutes. All piping

connections were "soaped". No bubbling noticed. The turbine sump and three UDCs were filled with water over piping and top penetration areas. No secondary containment leaking noticed. * There was slight bubbling noticed at the end of the metal flex hose within the turbine sump. Hose will need to be replaced. Will be back later in the day to

confirm replacement and testing.

Eval Division: Orange County Environmental Health

UST **Eval Program: CERS** Eval Source:

Eval General Type: Other/Unknown Eval Date: 03-30-2015

Violations Found: No

Eval Type: Other, not routine, done by local agency

File review and call to Shancor regarding modification status. **Eval Notes:**

Eval Division: Orange County Environmental Health

UST **Eval Program:** Eval Source: **CERS**

Eval General Type: Other/Unknown Eval Date: 07-10-2017

Violations Found:

Eval Type: Other, not routine, done by local agency

Eval Notes: Review of CERS, DO Karen McKabney exp 6/9/2019

Eval Division: Orange County Environmental Health

Eval Program: UST Eval Source: **CERS**

Eval General Type: Other/Unknown Eval Date: 08-21-2017

Violations Found:

Other, not routine, done by local agency Eval Type:

Eval Notes: Review of CERS submittal accepted Financial Responsibility and CFO

expires 8/1/2018

Eval Division: Orange County Environmental Health

Direction Distance

Elevation Site Database(s) **EPA ID Number**

ARCO LAGUNA NIGUEL CENTER (Continued)

S113798343

EDR ID Number

Eval Program: UST Eval Source: **CERS**

Eval General Type: Other/Unknown Eval Date: 09-15-2014

Violations Found: No

Eval Type: Other, not routine, done by local agency

Eval Notes: Monitor cert notification

Eval Division: Orange County Environmental Health

Eval Program: UST **CERS** Eval Source:

Other/Unknown Eval General Type: Eval Date: 09-24-2014 Violations Found:

Eval Type: Other, not routine, done by local agency

Eval Notes: Declined chemical inventory and site map on CERS. Accepted emergency

> plan. Reviewed disclosure. Please make the following modifications: Waste water with fuel was listed as a mixture. This should be listed as a waste. The maximum amount of gasoline stored on site is listed as 42,000 gallons. According to the UST submittal, the facility has four 10,000 gallon tanks. Is there another 2000 gallons of storage? If not, change the number to 40,000. If there is then modify the UST submittal. Locations for emergency response equipment (spill kit, absorbent, fire extinguishers, etc.) and emergency shut offs (water/electricity/natural gas)are missing from the site map. Add these to the site map. Resubmit disclosure when modifications have

been made.

Eval Division: Orange County Environmental Health

HMRRP Eval Program: Eval Source: **CERS**

Eval General Type: Other/Unknown Eval Date: 09-24-2014

Violations Found: Nο

Eval Type: Other, not routine, done by local agency Eval Notes: UST submittal reviewed and accepted in CERS.

Eval Division: Orange County Environmental Health

UST **Eval Program:** Eval Source: **CERS**

Eval General Type: Compliance Evaluation Inspection

Eval Date: 10-01-2018 Violations Found: Nο

Eval Type: Routine done by local agency

Eval Notes: emailed Silva Graiella (envision email) per Kashandra Delgado Dave

Simon of Shancor. ICC 8191470 exp 12/02/19, VMI 1783 exp 8/10/20, VR

tech B36208 exp 3/10/20 4 UST, sensors- 323/409

Eval Division: Orange County Environmental Health

Eval Program: UST **Eval Source: CERS**

Eval General Type: Compliance Evaluation Inspection

Eval Date: 10-02-2017 Violations Found: No

Routine done by local agency Eval Type:

Eval Notes: Routine inspection conducted this date in regards to hazardous waste,

Distance Elevation S

vation Site Database(s) EPA ID Number

ARCO LAGUNA NIGUEL CENTER (Continued)

S113798343

EDR ID Number

consent to enter, inspect and take photographs was given by ?Kashandra Delgado, manager Hazardous waste containers on-site this date consisted of: waste fuel contaminated liquids (less than half a drum), and waste fuel contaminated solids The containers in compliance with all applicable labeling requirements this date. Per Kashandra, employees receive Hazardous Waste Management Training on the job. Consolidated waste receipts/ manifests were reviewed this date. The last manifest was 2015/ Hazardous Waste Emergency Response information and was posted. Inspected municipal trash dumpster and area, no apparent hazardous waste in this area. Perimeter of facility inspected, no water runoff or staining noted at this time. Discussed ? Hazardous Waste Program, Hazardous Materials Program, and Management of Universal Waste. E-mailed copy of report this date. >>>>Please

consult [Truncated]
Orange County Environmental Health

Eval Program: HW
Eval Source: CERS

Eval Division:

Eval General Type: Compliance Evaluation Inspection

Eval Date: 10-02-2017 Violations Found: Yes

Eval Type: Routine done by local agency

Eval Notes: Routine inspection conducted this date in regard

Routine inspection conducted this date in regards to underground storage tank, consent to enter, inspect and take photographs was given by? Kashandra Delgado, manager Monitoring system certification was conducted at this time. Dave Simon, Shancor performed the monitor cert. Ensure submittal of monitor cert test results within 30 days.

Tester provided the following certifications: ICC Tech 8191470 exp 12/5/17 Veeder-Root tech #3/13/18, VMI/vaporless 8/2/2018 Number of UST?s -4 Leak detector type -ELLD Sensor types -323, 409 UDC type -323 sensors The Veeder-Root monitoring panel showed all functions normal. Sensors and sumps in good order this date. The following documents were available for review: CUPA Business Activities form, CUPA Business Owner / Operator Identification form CUPA UST Facility

Information form, CUPA UST Tank Information forms, CUPA UST monitoring

plan, CUPA UST response plan, Monitoring site map are available

on-site. SB989 [Truncated]

Eval Division: Orange County Environmental Health

Eval Program: UST Eval Source: CERS

Eval General Type: Compliance Evaluation Inspection

Eval Date: 10-07-2014 Violations Found: No

Eval Type: Routine done by local agency

Eval Notes: On site for a routine compliance inspection. Luis Rivera of Universal

Nozzle currently performing a tank system monitoring certification. Current ICC and Veeder-Root certifications provided upon request. Facility consists of four 10,000 gallon gasoline tanks and six UDCs. The eight tank top sumps and six UDCs were free of liquid. All sensors were located at the low/proper area of secondary containment. Designated operator inspection reports reviewed for the past 12 months. Documented alarms were followed up on. Corrective action verbiage and documentation were attached or on the corresponding reports. Employee training provided on 1-14-14. Records kept on site and available for review. UST forms previously accepted on CERS. SB 989 testing performed/passed on 10-30-13. Certification of financial

Direction Distance

EDR ID Number Elevation Site **EPA ID Number** Database(s)

ARCO LAGUNA NIGUEL CENTER (Continued)

S113798343

responsibility valid through 10-4-15 (on site copy). * The sensors for the four USTs are listed as Veeder-Root 407s in the CERS disclosure

monitoring plan. During [Truncated]

Eval Division: Orange County Environmental Health **Eval Program: UST**

CERS Eval Source:

Eval General Type: Other/Unknown Eval Date: 10-13-2017

Violations Found: No

Eval Type: Other, not routine, done by local agency

Received and reviewed manifest for disposal of 100 pounds of solids **Eval Notes:**

contaminated with fuel sent through Able Environmental Solutions on

1/28/17. Both drums are labeled at this time.

Eval Division: Orange County Environmental Health

Eval Program: HW Eval Source: **CERS**

Eval General Type: Other/Unknown Eval Date: 10-17-2014

Violations Found: No

Eval Type: Other, not routine, done by local agency **Eval Notes:** Initial review and e mails to Andrew. **Eval Division:** Orange County Environmental Health

Eval Program: UST Eval Source: **CERS**

Eval General Type: Other/Unknown Eval Date: 10-20-2014

Violations Found: No

Eval Type: Other, not routine, done by local agency

Eval Notes: E mail from Andrew regarding change in scope of work. Amendment to be

Eval Division: Orange County Environmental Health

UST Eval Program: Eval Source: **CERS**

Eval General Type: Other/Unknown Eval Date: 10-20-2016 Violations Found: No

Eval Type: Other, not routine, done by local agency

Eval Notes: SB 989 test notification

Eval Division: Orange County Environmental Health

Eval Program: UST Eval Source: **CERS**

Eval General Type: Other/Unknown Eval Date: 12-11-2015

Violations Found: No

Eval Type: Other, not routine, done by local agency

UST documents approved in CERS. - CFR is dated 10/28/15 - DO = Karen **Eval Notes:**

McKabney - Monitoring system certification dated 10/7/14 received and

reviewed.

Eval Division: Orange County Environmental Health

Eval Program: UST Eval Source: **CERS**

Distance Elevation

Site Database(s) EPA ID Number

ARCO LAGUNA NIGUEL CENTER (Continued)

S113798343

EDR ID Number

Coordinates:

Site ID: 93192

Facility Name: ARCO LAGUNA NIGUEL CENTER

Env Int Type Code: HWG
Program ID: 10461430
Coord Name: Not reported

Ref Point Type Desc: Center of a facility or station.

Latitude: 33.563800 Longitude: -117.708440

Affiliation:

Affiliation Type Desc: CUPA District

Entity Name: Orange County Env Health

Entity Title: Not reported

Affiliation Address: 1241 East Dyer RoadSuite 120

Affiliation City: Santa Ana Affiliation State: CA

Affiliation Country: Not reported
Affiliation Zip: 92705-5611
Affiliation Phone: (714) 433-6000

Affiliation Type Desc: Identification Signer
Entity Name: GRACIELA SILVA
Entity Title: GENERAL MANAGER

Affiliation Address:

Affiliation City:

Affiliation State:

Affiliation Country:

Affiliation Country:

Affiliation Zip:

Affiliation Phone:

Not reported

Not reported

Not reported

Affiliation Type Desc: Parent Corporation **Entity Name:** Jerry Zomorodian Entity Title: Not reported Affiliation Address: Not reported Affiliation City: Not reported Affiliation State: Not reported Affiliation Country: Not reported Affiliation Zip: Not reported Affiliation Phone: Not reported

Affiliation Type Desc: UST Permit Applicant Entity Name: UST Permit Applicant Jerry Zomorodian

Entity Title: President
Affiliation Address: Not reported
Affiliation City: Not reported
Affiliation State: Not reported
Affiliation Country: Not reported
Affiliation Zip: Not reported
Affiliation Phone: (714) 781-2999

Affiliation Type Desc: Environmental Contact
Entity Name: Jerry Zomorodian
Entity Title: Not reported
Affiliation Address: 301 S Anaheim Blvd

Affiliation City: Anaheim

Direction
Distance

Elevation Site Database(s) EPA ID Number

ARCO LAGUNA NIGUEL CENTER (Continued)

S113798343

EDR ID Number

Affiliation State: CA

Affiliation Country: Not reported
Affiliation Zip: 92805
Affiliation Phone: Not reported

Affiliation Type Desc: Operator

Entity Name: Arco Laguna Niguel Center

Entity Title: Not reported
Affiliation Address: Not reported
Affiliation City: Not reported
Affiliation State: Not reported
Affiliation Country: Not reported
Affiliation Zip: Not reported
Affiliation Phone: (714) 781-2999

Affiliation Type Desc: UST Tank Operator
Entity Name: UST Tank Operator
Arco Laguna Niguel Center

Entity Title: Not reported
Affiliation Address: 301 S Anaheim Byld

Affiliation City: Anaheim
Affiliation State: CA

Affiliation Country: United States
Affiliation Zip: 92677
Affiliation Phone: (949) 831-4108

Affiliation Type Desc: Legal Owner

Entity Name: California Fuel Dispeinsing Inc

Entity Title: Not reported
Affiliation Address: 301 S Anaheim Blvd

Affiliation City: Anaheim
Affiliation State: CA

Affiliation Country: United States
Affiliation Zip: 92805

Affiliation Phone: (714) 781-2999

Affiliation Type Desc: Property Owner

Entity Name: California Fuel Dispensing Inc

Entity Title: Not reported
Affiliation Address: 301 S Anahiem Blvd

Affiliation City: Anaheim
Affiliation State: CA

Affiliation Country: United States
Affiliation Zip: 92805

Affiliation Phone: (714) 781-2999

Affiliation Type Desc: UST Property Owner Name
Entity Name: California Fuel Dispensing Inc

Entity Title: Not reported
Affiliation Address: 301 S Anaheim Blvd

Affiliation City: Anaheim
Affiliation State: CA

Affiliation Country: United States
Affiliation Zip: 92805

Affiliation Phone: (714) 781-2999

Affiliation Type Desc: Document Preparer Entity Name: Graciela Silva

Direction Distance

EDR ID Number Elevation Site Database(s) **EPA ID Number**

ARCO LAGUNA NIGUEL CENTER (Continued)

S113798343

Entity Title: Not reported Affiliation Address: Not reported Affiliation City: Not reported Affiliation State: Not reported Affiliation Country: Not reported Affiliation Zip: Not reported Affiliation Phone: Not reported

Affiliation Type Desc: Facility Mailing Address **Entity Name:** Mailing Address Entity Title: Not reported Affiliation Address: 301 S Anaheim Blvd

Affiliation City: Anaheim Affiliation State: CA Affiliation Country: Not reported Affiliation Zip: 92805 Affiliation Phone: Not reported

Affiliation Type Desc: **UST Tank Owner**

CALIFORNIA FUEL DISPENSING INC **Entity Name:**

Entity Title: Not reported Affiliation Address: 301 S Anaheim Blvd

Affiliation City: Anaheim Affiliation State: CA

Affiliation Country: **United States** Affiliation Zip: 92805 Affiliation Phone: (714) 781-2999

CERS TANKS:

ARCO LAGUNA NIGUEL CENTER Name:

Address: 27491 LA PAZ RD

City, State, Zip: LAGUNA NIGUEL, CA 92677

Site ID: 93192 CERS ID: 10461430

CERS Description: Underground Storage Tank

Violations:

Site ID: 93192

ARCO LAGUNA NIGUEL CENTER Site Name:

Violation Date: 10-07-2014

22 CCR 12 66262.34(f) - California Code of Regulations, Title 22, Citation:

Chapter 12, Section(s) 66262.34(f)

Violation Description: Failure to properly label hazardous waste accumulation containers with

the following requirements: "Hazardous Waste", name and address of the

generator, physical and chemical characteristics of the Hazardous

Waste, and starting accumulation date.

Violation Notes: Returned to compliance on 10/17/2014. The waste fuel/water drum was

not properly identified. Fill out the required information on the

hazardous waste label that is posted on this drum.

Violation Division: Orange County Environmental Health

Violation Program: HW **CERS** Violation Source:

Site ID: 93192

ARCO LAGUNA NIGUEL CENTER Site Name:

Violation Date: 10-07-2014

Distance Elevation Site

Site Database(s) EPA ID Number

ARCO LAGUNA NIGUEL CENTER (Continued)

S113798343

EDR ID Number

Citation: HSC 6.95 25508(a)(1) - California Health and Safety Code, Chapter

6.95, Section(s) 25508(a)(1)

Violation Description: Failure to complete and electronically submit a site map with all

required content.

Violation Notes: Returned to compliance on 02/17/2015.
Violation Division: Orange County Environmental Health

Violation Program: HMRRP
Violation Source: CERS

Site ID: 93192

Site Name: ARCO LAGUNA NIGUEL CENTER

Violation Date: 10-03-2016

Citation: 23 CCR 16 2715(i) - California Code of Regulations, Title 23, Chapter

16, Section(s) 2715(i)

Violation Description: Failure to have a properly qualified service technician test leak

detection equipment as required every 12 months (vapor, pressure, hydrostatic (VPH) system, sensors, line-leak detectors (LLD),

automatic tank gauge (ATG), etc.).

Violation Notes: Returned to compliance on 10/03/2016. The overfill prevention using

the ATG was last certified on 10/7/2014. Since the ATG is used for overfill protection, it should have been tested in 2015. It was missed due to a faulty external alarm that required work, and the retest was not scheduled. The ATG's passed testing this date and the violation

was abated.

Violation Division: Orange County Environmental Health

Violation Program: UST Violation Source: CERS

Site ID: 93192

Site Name: ARCO LAGUNA NIGUEL CENTER

Violation Date: 10-02-2017

Citation: HSC 6.95 25505(a)(4) - California Health and Safety Code, Chapter

6.95, Section(s) 25505(a)(4)

Violation Description: Failure to provide initial and annual training to all employees in

safety procedures in the event of a release or threatened release of a hazardous material or failure to document and maintain training

records for a minimum of three years.

Violation Notes: Returned to compliance on 10/13/2017. The hazardous materials training

was reviewed, but both Kasandra and Manny who were at the site during the inspection were unaware of the dangers of the hazardous materials stored at the site, and the map location for the evacuation area.

Please train all staff on BEP and also ensure that all new staff are trained as well as old staff. Submit proof of training on BEP within

30 days to abate the violation.

Violation Division: Orange County Environmental Health

Violation Program: HMRRP
Violation Source: CERS

Site ID: 93192

Site Name: ARCO LAGUNA NIGUEL CENTER

Violation Date: 10-07-2014

Citation: HSC 6.95 25508(a)(1) - California Health and Safety Code, Chapter

6.95, Section(s) 25508(a)(1)

Violation Description: Failure to complete and electronically submit hazardous material

inventory information for all reportable hazardous materials on site

at or above reportable quantities.

Violation Notes: Returned to compliance on 02/17/2015.

Direction Distance

Elevation Site Database(s) EPA ID Number

ARCO LAGUNA NIGUEL CENTER (Continued)

S113798343

EDR ID Number

Violation Division: Orange County Environmental Health

Violation Program: HMRRP
Violation Source: CERS

Site ID: 93192

Site Name: ARCO LAGUNA NIGUEL CENTER

Violation Date: 10-07-2014

Citation: HSC 6.95 25505(a)(4) - California Health and Safety Code, Chapter

6.95, Section(s) 25505(a)(4)

Violation Description: Failure to provide initial and annual training to all employees in

safety procedures in the event of a release or threatened release of a hazardous material or failure to document and maintain training

records for a minimum of three years.
Returned to compliance on 02/17/2015.
Orange County Environmental Health

Violation Program: HMRRP
Violation Source: CERS

Violation Notes:

Violation Division:

Site ID: 93192

Site Name: ARCO LAGUNA NIGUEL CENTER

Violation Date: 10-03-2016

Citation: 23 CCR 16 2715(i) - California Code of Regulations, Title 23, Chapter

16, Section(s) 2715(i)

Violation Description: Failure to have a properly qualified service technician test leak

detection equipment as required every 12 months (vapor, pressure, hydrostatic (VPH) system, sensors, line-leak detectors (LLD),

automatic tank gauge (ATG), etc.).

Violation Notes: Returned to compliance on 10/15/2016. The monitoring certification

results have not been submitted to this Agency. Monitoring cert results are required to be submitted within 30 days of the testing. The 10/2015 testing results (with the untested ATG components) were not submitted as required. Either submit a hard copy or upload the monitoring cert results to CERS within 30 days. Please email me when you if you upload to CERS and I will review and abate the violation.

Violation Division: Orange County Environmental Health

Violation Program: UST Violation Source: CERS

Site ID: 93192

Site Name: ARCO LAGUNA NIGUEL CENTER

Violation Date: 10-02-2017

Citation: 23 CCR 6.7 25284, 25286 - California Code of Regulations, Title 23,

Chapter 6.7, Section(s) 25284, 25286

Violation Description: Failure to submit a complete and accurate application for a permit to

operate a UST, or for renewal of the permit.

Violation Notes: Returned to compliance on 10/13/2017. Please check the CERS submittals

for USTS under the UDC section, you indicate that the UDC stops product flow at the dispenser, this is usually only the case with a Bravo/chain sensor. Please check the entries for this section, and

ensure that they are completely accurate. Resubmit CERS within 30 days

to abate the violaiton.

Violation Division: Orange County Environmental Health

Violation Program: UST Violation Source: CERS

Site ID: 93192

Site Name: ARCO LAGUNA NIGUEL CENTER

Distance

Elevation Site Database(s) EPA ID Number

ARCO LAGUNA NIGUEL CENTER (Continued)

S113798343

EDR ID Number

Violation Date: 10-02-2017

Citation: HSC 6.95 25508(a)(1) - California Health and Safety Code, Chapter

6.95, Section(s) 25508(a)(1)

Violation Description: Failure to complete and electronically submit a site map with all

required content.

Violation Notes: Returned to compliance on 10/13/2017. The map is not adequate, add the

following items; -all entrances and exits to building, -you show a fire hydrant on the corner of Avila and La Paz- that is not where the nearest fire hydrant is, it north of this location- add it to the map -add the water shutoff outside -add electrical shutoff outside -add

evacuation staging area

Violation Division: Orange County Environmental Health

Violation Program: HMRRP
Violation Source: CERS

Evaluation:

Eval General Type: Other/Unknown Eval Date: 02-18-2015

Violations Found: No

Eval Type: Other, not routine, done by local agency

Eval Notes: On site for a modification inspection. Flex hose was replaced. Primary

piping was pressurized to 60 psi. Flex hose and connections were

"soaped". No leaking noticed. Pressure held for 60 minutes.

Eval Division: Orange County Environmental Health

Eval Program: UST Eval Source: CERS

Eval General Type: Other/Unknown Eval Date: 03-09-2015

Violations Found: No

Eval Type: Other, not routine, done by local agency

Eval Notes: Partial SB989 and final monitor certification notification.

Eval Division: Orange County Environmental Health

Eval Program: UST Eval Source: CERS

Eval General Type: Other/Unknown Eval Date: 04-01-2016

Violations Found: No

Eval Type: Other, not routine, done by local agency
Eval Notes: Reviewed and accepted submittal in CERS.
Eval Division: Orange County Environmental Health

Eval Program: HMRRP Eval Source: CERS

Eval General Type: Other/Unknown
Eval Date: 09-12-2016
Violations Found: No

Eval Type: Other, not routine, done by local agency

Eval Notes: Plan check closure status check. File review and call to Karen

McCabney (facility DO). Requested necessary testing reports to close

plan.

Eval Division: Orange County Environmental Health

Eval Program: UST Eval Source: CERS

Eval General Type: Other/Unknown

Direction Distance

Elevation Site Database(s) EPA ID Number

ARCO LAGUNA NIGUEL CENTER (Continued)

S113798343

EDR ID Number

Eval Date: 09-29-2016

Violations Found: No

Eval Type: Other, not routine, done by local agency

Eval Notes: Review of diesel testing; leak detector test, secondary piping, UDC

1/2,3/4 and 5/6, and turbine/piping sump. the manifest for triple

rinse of tank also received. Closed case this date.

Eval Division: Orange County Environmental Health

Eval Program: UST Eval Source: CERS

Eval General Type: Compliance Evaluation Inspection

Eval Date: 10-02-2015 Violations Found: No

Eval Type: Routine done by local agency

Eval Notes: On site for a routine compliance inspection. Chris Scharnus of Shan

Cor currently performing a tank system monitoring certification. Current ICC, VMI and Veeder-Root certifications provided upon request. Facility consists of three 10,000 gallon gasoline tanks, one 10,000 gallon diesel tank and six UDCs. The eight tank top sumps and six UDCs were free of liquid. All sensors were located at the low/proper area of secondary containment. Designated operator inspection reports reviewed for the past 12 months. Documented alarms were followed up on. Corrective action verbiage and documentation were attached or on the corresponding reports. Employee training provided on 7-20-15.

Records kept on site and available for review. SB 989 testing performed/passed on 10-30-13. Certification of financial

responsibility valid through tomorrow 10-3-15. Reviewed and declined the latest CERS submittal. Please make the following

modifications/updates to the submittal: Tank [Truncated]

Eval Division: Orange County Environmental Health

Eval Program: UST Eval Source: CERS

Eval General Type: Other/Unknown Eval Date: 10-07-2015

Violations Found: No

Eval Type: Other, not routine, done by local agency
Eval Notes: Reviewed and accepted submittal in CERS.
Eval Division: Orange County Environmental Health

Eval Program: HMRRP Eval Source: CERS

Eval General Type: Other/Unknown Eval Date: 10-13-2017

Violations Found: No

Eval Type: Other, not routine, done by local agency

Eval Notes: Review of CERS submittal in regards to outstanding violation. The map

has been updated to include all required items. The violation was

abated the the CERS submittal accepted.

Eval Division: Orange County Environmental Health

Eval Program: HMRRP Eval Source: CERS

Eval General Type: Other/Unknown Eval Date: 01-15-2016

Violations Found: No

Eval Type: Other, not routine, done by local agency

Direction Distance

EDR ID Number Elevation Site **EPA ID Number** Database(s)

ARCO LAGUNA NIGUEL CENTER (Continued)

S113798343

Eval Notes: Review of CERS. 2016 Monitoring Cert reviewed, all passed DO-Karen

McKabney 6/8/2017 financial responsibility/cfo-8/15/2017

Eval Division: Orange County Environmental Health

Eval Program: Eval Source: CERS

Other/Unknown Eval General Type: Eval Date: 11-15-2013

Violations Found: No

Eval Type: Other, not routine, done by local agency

Eval Notes: Received report for SB 989 testing performed on 10-30-13. All 24

components passed secondary containment testing.

Eval Division: Orange County Environmental Health

Eval Program: UST Eval Source: **CERS**

Eval General Type: Other/Unknown Eval Date: 01-25-2017 Violations Found: No

Other, not routine, done by local agency Eval Type:

Eval Notes: accepted in CERS for 2017

Eval Division: Orange County Environmental Health

HMRRP Eval Program: Eval Source: **CERS**

Eval General Type: Other/Unknown Eval Date: 02-17-2015

Violations Found: No

Eval Type: Other, not routine, done by local agency

On site for a modification inspection. Met with Fernando Martinez who **Eval Notes:**

performed the modifications. Current ICC certification (installation/retrofit) provided. Contractors license previously

provided. New diesel line has been installed. Diesel connections have been installed to the three UDCs closest to the building and to the turbine sump of the converted UST. Primary piping was pressurized to 80 psi. All connections were "soaped", no bubbling noticed. Pressure held for 60 minutes. Pressure was lowered to 50 psi after testing.

Eval Division: Orange County Environmental Health

UST **Eval Program:** Eval Source: **CERS**

Eval General Type: Other/Unknown Eval Date: 02-18-2015 Violations Found:

Eval Type: Other, not routine, done by local agency

Eval Notes: On site for a follow up inspection. Waste sump water drum has been

picked up. No hazardous waste stored on site on this date. Reviewed hazardous waste pickup documentation. Manifest for 45 gallons of water/fuel mixture picked up by Able Environmental on 10-17-14.

Deleted violation I400. No violations noted at this time.

Eval Division: Orange County Environmental Health

Eval Program: HW **CERS** Eval Source:

Eval General Type: Other/Unknown 02-20-2015 Eval Date:

Violations Found: No

Direction Distance

EDR ID Number Elevation Site **EPA ID Number** Database(s)

ARCO LAGUNA NIGUEL CENTER (Continued)

S113798343

Eval Type: Other, not routine, done by local agency

Eval Notes: Deleted all existing violations. **Eval Division:** Orange County Environmental Health

HMRRP Eval Program: Eval Source: CERS

Other/Unknown Eval General Type: Eval Date: 08-22-2016

Violations Found:

Eval Type: Other, not routine, done by local agency

Eval Notes: Reviewed and accepted CERS submittal. CFR updated/valid through

Eval Division: Orange County Environmental Health

Eval Program: UST Eval Source: **CERS**

Eval General Type: Other/Unknown Eval Date: 09-13-2013

Violations Found: No

Other, not routine, done by local agency Eval Type:

Eval Notes: Monitor cert notification

Eval Division: Orange County Environmental Health

Eval Program: UST Eval Source: **CERS**

Eval General Type: Other/Unknown Eval Date: 09-18-2013

Violations Found: No

Eval Type: Other, not routine, done by local agency

Eval Notes: Monitor cert notification

Eval Division: Orange County Environmental Health

Eval Program: UST Eval Source: **CERS**

Other/Unknown Eval General Type: 09-29-2016 Eval Date: Violations Found: No

Eval Type: Other, not routine, done by local agency

Eval Notes: Not reported

Eval Division: Orange County Environmental Health

Eval Program: UST Eval Source: **CERS**

Eval General Type: Compliance Evaluation Inspection

10-02-2017 Eval Date: Violations Found: Yes

Eval Type: Routine done by local agency

Eval Notes: On site to conduct hazardous materials chemical inventory and business

emergency plan inspection this date, consent to enter, inspect and

take photographs was given by - Kashandra Delgado, manager. The HMBEP has been submitted through CERS Employee Business Emergency Plan Training was reviewed this date, but deemed inadequate, see violation. Safety/cleanup equipment is available. Hazardous materials storage area were reviewed at this time. The facility has the following hazardous materials that exceed the required disclosure quantities: gas, diesel, CO2 and fuel contaminated liquid waste **Please note, you

are required to review the submittal yearly and resubmit prior to

Distance EDR ID Number Elevation Site EDR ID Number Database(s) EPA ID Number

ARCO LAGUNA NIGUEL CENTER (Continued)

S113798343

March 1st each year. You will get communication (probably email) indicating you should go in and review and resubmit around January of

each year as a reminder. Emailed copy of inspection this date. Orange County Environmental Health

Eval Division: Orange (
Eval Program: HMRRP
Eval Source: CERS

Eval General Type: Compliance Evaluation Inspection

Eval Date: 10-07-2014 Violations Found: Yes

Eval Type: Routine done by local agency

Eval Notes: On site for a routine Haz-Mat disclosure inspection. Reviewed

submittal in CERS. Locations for the disclosed items on the map appear to be correct except for the emergency shut offs and the fire hydrant. Electrical panel is on the "Avila" wall on the inside of the building not the "La Paz" wall. Also, the water and gas shut offs are indicated outside of the building, it appears they are on the inside. Finally, the fire hydrant is located on the other side of "Avilla". Make these changes to the site map and re submit on CERS The CO2 tank on site will need to be added to the chemical disclosure and site map. Records for employee training per the emergency plan not available for review. Make sure records for hazardous material management training are available for review. Provide copy to Health Care Agency. Business

emergency plan kept on site and available for review.

Eval Division: Orange County Environmental Health

Eval Program: HMRRP Eval Source: CERS

Eval General Type: Compliance Evaluation Inspection

Eval Date: 10-10-2013 Violations Found: No

Eval Type: Routine done by local agency

Eval Notes: On site for routine inspection. Veeder-Root monitor test button

operational on this date. Printout indicates all sensors/functions normal. Monthly designated operator (DO) inspection reports reviewed. No fuel alarms documented for the past 12 months. Training provided by the DO on 4-18-13. Training was documented (nine employees). Certification of financial responsibility valid through 10-3-14. Copy provided during inspection. Latest UST monitor certification performed on 10-9-13. * Make sure copy of report for this testing/certification is provided to Health Care Agency within 30 days. Monitoring procedure and leak response plan kept on site and available for review. Health Care Agency files indicate the latest secondary containment testing was performed on 10-28-10. Triennial testing will be due again by 10-28-13. Provide results to Health Care Agency. * If more recent testing has been performed, provide results to Health Care Agency. No

violations [Truncated]

Eval Division: Orange County Environmental Health

Eval Program: UST Eval Source: CERS

Eval General Type: Other/Unknown Eval Date: 010-10-2013

Violations Found: No

Eval Type: Other, not routine, done by local agency

Eval Notes: On site for initial hazardous materials and business emergency plan

inspection. Consent to enter, inspect, and take photographs was

Map ID MAP FINDINGS
Direction

Distance

Elevation Site Database(s) EPA ID Number

ARCO LAGUNA NIGUEL CENTER (Continued)

S113798343

EDR ID Number

granted by Jerry Zomorodian. Observed the facility and inspected hazardous materials storage. The following hazardous materials were observed in amounts that exceed the required disclosure quantities: - One 55 gallon drum of solid waste with fuel - One 55 gallon drum of liquid waste with fuel - Four 10,000 gallon USTs This report serves as notice that the facility must submit the following documents electronically within 30 days of this report: - Business Emergency Plan - Hazardous Materials Chemical Inventory - Site Map The facility is responsible for identifying all hazardous materials, to include hazardous wastes, which are above the disclosure thresholds. If there is a change in the type or amount of chemicals that are maintained on site, please submit revised documents (electronically) within 30 days

of the change. [Truncated]
Orange County Environmental Health

Eval Program: HMRRP Eval Source: CERS

Eval General Type: Other/Unknown Eval Date: 010-17-2014

Violations Found: No

Eval Division:

Eval Division:

Eval Type: Other, not routine, done by local agency

Eval Notes: Received results for a UST monitoring system certification performed

on 10-7-14. All monitoring equipment operational per manufacturer's

specifications.

Eval Division: Orange County Environmental Health

Eval Program: UST Eval Source: CERS

Eval General Type: Other/Unknown
Eval Date: 02-17-2015

Violations Found: No

Eval Type: Other, not routine, done by local agency

Eval Notes: Reviewed and declined submittal in CERS. One of the four gasoline USTs

is currently being converted to diesel. Please change this for the corresponding UST. The leak detector will also change from electronic on to mechanical (VMI 2000). Indicate this as well. Resubmit after

modifications have been performed.

Orange County Environmental Health

Eval Program: UST Eval Source: CERS

Eval General Type: Other/Unknown
Eval Date: 02-18-2015
Violations Found: No

Eval Type: Other, not routine, done by local agency

Eval Notes: On site for a follow-up hazardous material disclosure inspection. CO2

has been added to the hazardous material inventory. Site map has been modified. Locations for the disclosed items on the site map are accurate. Reviewed employee training log for emergency response plan/hazardous materials. Ten employees were trained within the past 12 months. All actions items from the 10-7-14 inspection have been addressed. No violations noted at this time. Accepted latest CERS

disclosure.

Eval Division: Orange County Environmental Health

Eval Program: HMRRP Eval Source: CERS Map ID MAP FINDINGS
Direction

Direction

Elevation Site Database(s) EPA ID Number

ARCO LAGUNA NIGUEL CENTER (Continued)

S113798343

EDR ID Number

Eval General Type: Other/Unknown Eval Date: 01-25-2013

Violations Found: No

Eval Type: Other, not routine, done by local agency

Eval Notes: SB 989 test notification

Eval Division: Orange County Environmental Health

Eval Program: UST Eval Source: CERS

Eval General Type: Other/Unknown Eval Date: 03-12-2015

Violations Found: No

Eval Type: Other, not routine, done by local agency

Eval Notes: Diesel Line Test notification

Eval Division: Orange County Environmental Health

Eval Program: UST Eval Source: CERS

Eval General Type: Other/Unknown Eval Date: 03-13-2015

Violations Found: No

Eval Type: Other, not routine, done by local agency

Eval Notes: On site for a final inspection. Contractor was one hour late. A line

test was performed on the diesel primary line on this date (Passed per Marty Schwartz of OC Tank testing). Report attached. On site to verify leak detector testing and secondary containment testing. Received current ICC & VMI from David Simon of Shancor. Provide results for the following testing to Health Care Agency: > Diesel leak detector > Diesel secondary pipeline > UDCs 1/2, 3/4 and 5/6 > Diesel

Diesel secondary pipeline > UDCs 1/2, 3/4 and 5/6 > Diesel turbine/piping sump > Manifest copy for the triple rinsing of the tank

Eval Division: Orange County Environmental Health

Eval Program: UST Eval Source: CERS

Eval General Type: Other/Unknown Eval Date: 09-22-2016

Violations Found: No

Eval Type: Other, not routine, done by local agency

Eval Notes: Reviewed and accepted submittal in CERS. CFR updated (valid through

8-15-17).

Eval Division: Orange County Environmental Health

Eval Program: UST Eval Source: CERS

Eval General Type: Other/Unknown
Eval Date: 09-28-2016

Violations Found: No

Eval Type: Other, not routine, done by local agency

Eval Notes: Monitor cert notification

Eval Division: Orange County Environmental Health

Eval Program: UST Eval Source: CERS

Eval General Type: Other/Unknown Eval Date: 09-30-2015

Violations Found: No

Eval Type: Other, not routine, done by local agency

Direction Distance

Elevation Site Database(s) EPA ID Number

ARCO LAGUNA NIGUEL CENTER (Continued)

S113798343

EDR ID Number

Eval Notes: Monitor cert notification

Eval Division: Orange County Environmental Health

Eval Program: UST Eval Source: CERS

Eval General Type: Compliance Evaluation Inspection

Eval Date: 10-02-2015

Violations Found: No

Eval Type: Routine done by local agency

Eval Notes: Inspected perimeter of facility including the dumpster area.

Permission to inspect granted by Kashandra Espinosa. Manifests for hazardous waste pickup kept on site and available for review. Hazardous waste properly stored and identified. Business emergency plan kept on site and available for review. No violations noted at

this time.

Eval Division: Orange County Environmental Health

Eval Program: HW
Eval Source: CERS

Eval General Type: Compliance Evaluation Inspection

Eval Date: 10-03-2016

Violations Found: Yes

Eval Type: Routine done by local agency

Eval Notes: Routine inspection conducted this date in regards to underground

storage tank, consent to enter, inspect and take photographs was given by? Kasandra Espinoza, manager. Monitoring system certification was conducted at this time. Tester name Dave Simon, business Shancor performed the monitor cert. Ensure submittal of monitor cert test results within 30 days. Tester provided the following certifications: ICC Tech exp 12/5/2017, Veeder-Root tech exp 3/13/2018 VMI/vaporless 8/2/2018 The Veeder-Root monitoring panel showed all functions normal. Sensors and sumps in good order this date. The following documents were available for review: CUPA Business Activities form, CUPA Business Owner / Operator Identification form CUPA UST Facility

Information form, CUPA UST Tank Information forms, CUPA UST monitoring

plan, CUPA UST response plan, Monitoring site map are available on-site. SB989 test results dated 10/30/2013 Monitor Cert test results

dated [Truncated]

Eval Division: Orange County Environmental Health

Eval Program: UST Eval Source: CERS

Eval General Type: Other/Unknown Eval Date: 010-07-2014

Violations Found: No

Eval Type: Other, not routine, done by local agency

Eval Notes: Reviewed and accepted the chemical disclosure and site map re

submittal on CERS.

Eval Division: Orange County Environmental Health

Eval Program: HMRRP Eval Source: CERS

Eval General Type: Compliance Evaluation Inspection

Eval Date: 10-07-2014 Violations Found: Yes

Eval Type: Routine done by local agency

Eval Notes: Inspected perimeter of facility including the dumpster area.

Direction Distance

Elevation Site Database(s) EPA ID Number

ARCO LAGUNA NIGUEL CENTER (Continued)

S113798343

EDR ID Number

Permission to inspect granted by Sonia Armand. Manifests for hazardous waste pickup reviewed on site. Contingency plan kept on site and available for review. Solid waste drum appears to be empty on this

date.

Eval Division: Orange County Environmental Health

Eval Program: HW Eval Source: CERS

Eval General Type: Compliance Evaluation Inspection

Eval Date: 10-10-2013

Violations Found: No

Eval Type: Routine done by local agency

Eval Notes: Inspected perimeter of facility including the dumpster area.

Permission to inspect and take necessary photos granted by Jerry Zomorodian. Manifests for hazardous waste pickup reviewed on site. Hazardous waste properly stored, labeled and dated. Business emergency

plan kept on site and available for review. No violations noted at

this time.

Eval Division: Orange County Environmental Health

Eval Program: HW
Eval Source: CERS

Eval General Type: Other/Unknown Eval Date: 01-13-2017

Violations Found: No

Eval Type: Other, not routine, done by local agency

Eval Notes: Review of CERS submittal in regards to outstanding violation. The CERS

submittal UDC monitoring has been updated and accepted. Violation

abated this date.

Eval Division: Orange County Environmental Health

Eval Program: UST Eval Source: CERS

Eval General Type: Other/Unknown
Eval Date: 10-22-2014
Violations Found: No

Eval Type: Other, not routine, done by local agency

Eval Notes: plan review and approval

Eval Division: Orange County Environmental Health

Eval Program: UST Eval Source: CERS

Eval General Type: Other/Unknown Eval Date: 11-01-2017

Violations Found: No

Eval Type: Other, not routine, done by local agency

Eval Notes: CERS submittal reviewed and was not accepted. See comment below: Under

the "Identification" of the Business Owner/Operator Information Section, please update field to the business name, not the name if the

individual. Any questions, please feel free to contact me at minh.le@ochca.com or 714-720-1327. Thank you. Minh Le.

Eval Division: Orange County Environmental Health

Eval Program: HMRRP Eval Source: CERS

Eval General Type: Other/Unknown Eval Date: 02-01-2016

Direction
Distance

Elevation Site Database(s) EPA ID Number

ARCO LAGUNA NIGUEL CENTER (Continued)

S113798343

EDR ID Number

Violations Found: No

Eval Type: Other, not routine, done by local agency
Eval Notes: File review and call to contact regarding status

Eval Division: Orange County Environmental Health

Eval Program: UST Eval Source: CERS

Eval General Type: Other/Unknown Eval Date: 02-06-2015

Violations Found: No

Eval Type: Other, not routine, done by local agency
Eval Notes: Plan review and inspection scheduling
Eval Division: Orange County Environmental Health

Eval Program: UST Eval Source: CERS

Eval General Type: Other/Unknown
Eval Date: 02-18-2015
Violations Found: No

Eval Type: Other, not routine, done by local agency

Eval Notes: On site for a modification inspection. Secondary diesel line was

pressurized to 6 psi. Pressure held for 60 minutes. All piping

connections were "soaped". No bubbling noticed. The turbine sump and three UDCs were filled with water over piping and top penetration areas. No secondary containment leaking noticed. * There was slight bubbling noticed at the end of the metal flex hose within the turbine sump. Hose will need to be replaced. Will be back later in the day to

confirm replacement and testing.

Eval Division: Orange County Environmental Health

Eval Program: UST Eval Source: CERS

Eval General Type: Other/Unknown Eval Date: 03-30-2015

Violations Found: No

Eval Type: Other, not routine, done by local agency

Eval Notes: File review and call to Shancor regarding modification status.

Eval Division: Orange County Environmental Health

Eval Program: UST Eval Source: CERS

Eval General Type: Other/Unknown Eval Date: 07-10-2017

Violations Found: No

Eval Type: Other, not routine, done by local agency

Eval Notes: Review of CERS, DO Karen McKabney exp 6/9/2019

Eval Division: Orange County Environmental Health

Eval Program: UST Eval Source: CERS

Eval General Type: Other/Unknown Eval Date: 08-21-2017

Violations Found: No

Eval Type: Other, not routine, done by local agency

Eval Notes: Review of CERS submittal accepted Financial Responsibility and CFO

expires 8/1/2018

Eval Division: Orange County Environmental Health

Direction Distance

EDR ID Number Elevation Site Database(s) **EPA ID Number**

ARCO LAGUNA NIGUEL CENTER (Continued)

S113798343

Eval Program: UST Eval Source: **CERS**

Eval General Type: Other/Unknown Eval Date: 09-15-2014

Violations Found: No

Eval Type: Other, not routine, done by local agency

Eval Notes: Monitor cert notification

Eval Division: Orange County Environmental Health

Eval Program: UST **CERS** Eval Source:

Other/Unknown Eval General Type: Eval Date: 09-24-2014 Violations Found:

Eval Type: Other, not routine, done by local agency

Eval Notes: Declined chemical inventory and site map on CERS. Accepted emergency

> plan. Reviewed disclosure. Please make the following modifications: Waste water with fuel was listed as a mixture. This should be listed as a waste. The maximum amount of gasoline stored on site is listed as 42,000 gallons. According to the UST submittal, the facility has four 10,000 gallon tanks. Is there another 2000 gallons of storage? If not, change the number to 40,000. If there is then modify the UST submittal. Locations for emergency response equipment (spill kit, absorbent, fire extinguishers, etc.) and emergency shut offs (water/electricity/natural gas)are missing from the site map. Add these to the site map. Resubmit disclosure when modifications have

been made.

Eval Division: Orange County Environmental Health

HMRRP Eval Program: Eval Source: **CERS**

Eval General Type: Other/Unknown Eval Date: 09-24-2014

Violations Found: Nο

Eval Type: Other, not routine, done by local agency Eval Notes: UST submittal reviewed and accepted in CERS.

Eval Division: Orange County Environmental Health

UST **Eval Program:** Eval Source: **CERS**

Eval General Type: Compliance Evaluation Inspection

Eval Date: 10-01-2018 Violations Found: Nο

Eval Type: Routine done by local agency

Eval Notes: emailed Silva Graiella (envision email) per Kashandra Delgado Dave

Simon of Shancor. ICC 8191470 exp 12/02/19, VMI 1783 exp 8/10/20, VR

tech B36208 exp 3/10/20 4 UST, sensors- 323/409

Eval Division: Orange County Environmental Health

Eval Program: UST **Eval Source: CERS**

Eval General Type: Compliance Evaluation Inspection

Eval Date: 10-02-2017 Violations Found: No

Routine done by local agency Eval Type:

Eval Notes: Routine inspection conducted this date in regards to hazardous waste,

Distance Elevation Site

vation Site Database(s) EPA ID Number

ARCO LAGUNA NIGUEL CENTER (Continued)

S113798343

EDR ID Number

consent to enter, inspect and take photographs was given by ?Kashandra Delgado, manager Hazardous waste containers on-site this date consisted of: waste fuel contaminated liquids (less than half a drum), and waste fuel contaminated solids The containers in compliance with all applicable labeling requirements this date. Per Kashandra, employees receive Hazardous Waste Management Training on the job. Consolidated waste receipts/ manifests were reviewed this date. The last manifest was 2015/ Hazardous Waste Emergency Response information and was posted. Inspected municipal trash dumpster and area, no apparent hazardous waste in this area. Perimeter of facility inspected, no water runoff or staining noted at this time. Discussed ? Hazardous Waste Program, Hazardous Materials Program, and Management of Universal Waste. E-mailed copy of report this date. >>> Please consult [Truncated]

Eval Division: Orange County Environmental Health

Eval Program: HW
Eval Source: CERS

Eval General Type: Compliance Evaluation Inspection

Eval Date: 10-02-2017 Violations Found: Yes

Eval Type: Routine done by local agency

Eval Notes: Routine inspection conducted this date in regards to underground

storage tank, consent to enter, inspect and take photographs was given by? Kashandra Delgado, manager Monitoring system certification was conducted at this time. Dave Simon, Shancor performed the monitor cert. Ensure submittal of monitor cert test results within 30 days.

Tester provided the following certifications: ICC Tech 8191470 exp 12/5/17 Veeder-Root tech #3/13/18, VMI/vaporless 8/2/2018 Number of UST?s -4 Leak detector type -ELLD Sensor types -323, 409 UDC type -323 sensors The Veeder-Root monitoring panel showed all functions normal. Sensors and sumps in good order this date. The following documents were available for review: CUPA Business Activities form, CUPA Business Owner / Operator Identification form CUPA UST Facility

Information form, CUPA UST Tank Information forms, CUPA UST monitoring

plan, CUPA UST response plan, Monitoring site map are available

on-site. SB989 [Truncated]

Eval Division: Orange County Environmental Health

Eval Program: UST Eval Source: CERS

Eval General Type: Compliance Evaluation Inspection

Eval Date: 10-07-2014 Violations Found: No

Eval Type: Routine done by local agency

Eval Notes: On site for a routine compliance inspection. Luis Rivera of Universal

Nozzle currently performing a tank system monitoring certification. Current ICC and Veeder-Root certifications provided upon request. Facility consists of four 10,000 gallon gasoline tanks and six UDCs. The eight tank top sumps and six UDCs were free of liquid. All sensors were located at the low/proper area of secondary containment. Designated operator inspection reports reviewed for the past 12 months. Documented alarms were followed up on. Corrective action verbiage and documentation were attached or on the corresponding reports. Employee training provided on 1-14-14. Records kept on site and available for review. UST forms previously accepted on CERS. SB 989 testing performed/passed on 10-30-13. Certification of financial

Direction Distance

EDR ID Number Elevation Site **EPA ID Number** Database(s)

ARCO LAGUNA NIGUEL CENTER (Continued)

S113798343

responsibility valid through 10-4-15 (on site copy). * The sensors for the four USTs are listed as Veeder-Root 407s in the CERS disclosure

monitoring plan. During [Truncated] Orange County Environmental Health

Eval Division: Eval Program: UST CERS Eval Source:

Eval General Type: Other/Unknown Eval Date: 10-13-2017

Violations Found: No

Eval Type: Other, not routine, done by local agency

Received and reviewed manifest for disposal of 100 pounds of solids **Eval Notes:**

contaminated with fuel sent through Able Environmental Solutions on

1/28/17. Both drums are labeled at this time.

Eval Division: Orange County Environmental Health

Eval Program: HW Eval Source: **CERS**

Eval General Type: Other/Unknown Eval Date: 10-17-2014

Violations Found: No

Eval Type: Other, not routine, done by local agency **Eval Notes:** Initial review and e mails to Andrew. **Eval Division:** Orange County Environmental Health

Eval Program: UST Eval Source: **CERS**

Eval General Type: Other/Unknown Eval Date: 10-20-2014

Violations Found: No

Eval Type: Other, not routine, done by local agency

Eval Notes: E mail from Andrew regarding change in scope of work. Amendment to be

Eval Division: Orange County Environmental Health

UST Eval Program: Eval Source: **CERS**

Eval General Type: Other/Unknown Eval Date: 10-20-2016 Violations Found: No

Eval Type: Other, not routine, done by local agency

Eval Notes: SB 989 test notification

Eval Division: Orange County Environmental Health

Eval Program: UST Eval Source: **CERS**

Eval General Type: Other/Unknown Eval Date: 12-11-2015

Violations Found: No

Eval Type: Other, not routine, done by local agency

Eval Notes: UST documents approved in CERS. - CFR is dated 10/28/15 - DO = Karen

McKabney - Monitoring system certification dated 10/7/14 received and

reviewed.

Eval Division: Orange County Environmental Health

Eval Program: UST Eval Source: **CERS**

Direction Distance

EDR ID Number Elevation Site Database(s) **EPA ID Number**

ARCO LAGUNA NIGUEL CENTER (Continued)

S113798343

Coordinates:

Site ID:

ARCO LAGUNA NIGUEL CENTER Facility Name:

Env Int Type Code: **HWG** Program ID: 10461430 Not reported Coord Name:

Ref Point Type Desc: Center of a facility or station.

33.563800 Latitude: Longitude: -117.708440

Affiliation:

Affiliation Type Desc: **CUPA** District

Entity Name: Orange County Env Health

Entity Title: Not reported

Affiliation Address: 1241 East Dyer RoadSuite 120

Affiliation City: Santa Ana Affiliation State: CA

Affiliation Country: Not reported 92705-5611 Affiliation Zip: Affiliation Phone: (714) 433-6000

Affiliation Type Desc: Identification Signer Entity Name: GRACIELA SILVA Entity Title: **GENERAL MANAGER**

Affiliation Address: Not reported Affiliation City: Not reported Affiliation State: Not reported Affiliation Country: Not reported Affiliation Zip: Not reported Affiliation Phone: Not reported

Affiliation Type Desc: Parent Corporation **Entity Name:** Jerry Zomorodian Entity Title: Not reported Affiliation Address: Not reported Affiliation City: Not reported Affiliation State: Not reported Affiliation Country: Not reported Affiliation Zip: Not reported Affiliation Phone: Not reported

Affiliation Type Desc: **UST Permit Applicant Entity Name:** Jerry Zomorodian

Entity Title: President Affiliation Address: Not reported Affiliation City: Not reported Affiliation State: Not reported Affiliation Country: Not reported Affiliation Zip: Not reported Affiliation Phone: (714) 781-2999

Affiliation Type Desc: **Environmental Contact** Entity Name: Jerry Zomorodian Entity Title: Not reported Affiliation Address: 301 S Anaheim Blvd

Affiliation City: Anaheim Map ID MAP FINDINGS
Direction

Distance Elevation

ion Site Database(s) EPA ID Number

ARCO LAGUNA NIGUEL CENTER (Continued)

S113798343

EDR ID Number

Affiliation State: CA

Affiliation Country: Not reported
Affiliation Zip: 92805
Affiliation Phone: Not reported

Affiliation Type Desc: Operator

Entity Name: Arco Laguna Niguel Center

Entity Title: Not reported
Affiliation Address: Not reported
Affiliation City: Not reported
Affiliation State: Not reported
Affiliation Country: Not reported
Affiliation Zip: Not reported
Affiliation Phone: (714) 781-2999

Affiliation Type Desc: UST Tank Operator
Entity Name: Arco Laguna Niguel Center

Entity Title: Not reported
Affiliation Address: 301 S Anaheim Byld

Affiliation City: Anaheim

Affiliation State: CA

Affiliation Country: United States
Affiliation Zip: 92677
Affiliation Phone: (949) 831-4108

Affiliation Type Desc: Legal Owner

Entity Name: California Fuel Dispeinsing Inc

Entity Title: Not reported
Affiliation Address: 301 S Anaheim Blvd

Affiliation City: Anaheim
Affiliation State: CA

Affiliation Country: United States
Affiliation Zip: 92805

Affiliation Phone: (714) 781-2999

Affiliation Type Desc: Property Owner

Entity Name: California Fuel Dispensing Inc

Entity Title: Not reported
Affiliation Address: 301 S Anahiem Blvd

Affiliation City: Anaheim
Affiliation State: CA

Affiliation Country: United States
Affiliation Zip: 92805

Affiliation Phone: (714) 781-2999

Affiliation Type Desc: UST Property Owner Name
Entity Name: California Fuel Dispensing Inc

Entity Title: Not reported
Affiliation Address: 301 S Anaheim Blvd

Affiliation City: Anaheim
Affiliation State: CA

Affiliation Country: United States
Affiliation Zip: 92805

Affiliation Phone: (714) 781-2999

Affiliation Type Desc: Document Preparer Entity Name: Graciela Silva

Direction Distance

Elevation Site Database(s) **EPA ID Number**

ARCO LAGUNA NIGUEL CENTER (Continued)

S113798343

EDR ID Number

Entity Title: Not reported Affiliation Address: Not reported Affiliation City: Not reported Affiliation State: Not reported Affiliation Country: Not reported Not reported Affiliation Zip: Affiliation Phone: Not reported

Affiliation Type Desc: **Facility Mailing Address Entity Name:** Mailing Address Entity Title: Not reported Affiliation Address: 301 S Anaheim Blvd

Affiliation City: Affiliation State: CA Affiliation Country: Not reported Affiliation Zip: 92805 Affiliation Phone: Not reported

Affiliation Type Desc: **UST Tank Owner**

CALIFORNIA FUEL DISPENSING INC **Entity Name:**

Anaheim

Not reported Entity Title: Affiliation Address: 301 S Anaheim Blvd

Affiliation City: Anaheim

Affiliation State: CA

United States Affiliation Country: Affiliation Zip: 92805 Affiliation Phone: (714) 781-2999

HAZNET:

Name: ARCO LAGUNA NIGUEL CENTER

Address: 27491 LA PAZ RD

City, State, Zip: LAGUNA NIGUEL, CA 926773739

Year: 2017

CAL000345961 GEPAID: Contact: JERRY ZOMORODIAN

Telephone: 7147812999 Mailing Name: Not reported

Mailing Address: 301 S ANAHEIM BLVD Mailing City, St, Zip: ANAHEIM, CA 928050000

Gen County: Orange TSD EPA ID: CAD028409019 TSD County: Los Angeles

Tons: 0.05

CA Waste Code: 352-Other organic solids

H141-Storage, Bulking, And/Or Transfer Off Site--No Treatment/Reovery Method:

(H010-H129) Or (H131-H135)

Facility County: Orange

ARCO LAGUNA NIGUEL CENTER Name:

27491 LA PAZ RD Address:

City, State, Zip: LAGUNA NIGUEL, CA 926773739

Year: 2017

GEPAID: CAL000345961 Contact: JERRY ZOMORODIAN

Telephone: 7147812999 Mailing Name: Not reported

Direction Distance

EDR ID Number Elevation Site **EPA ID Number** Database(s)

ARCO LAGUNA NIGUEL CENTER (Continued)

S113798343

Mailing Address: 301 S ANAHEIM BLVD Mailing City, St, Zip: ANAHEIM, CA 928050000

Gen County: Orange TSD EPA ID: CAD028409019 TSD County: Los Angeles Tons: 0.05

CA Waste Code: 352-Other organic solids

Method: H141-Storage, Bulking, And/Or Transfer Off Site--No Treatment/Reovery

(H010-H129) Or (H131-H135)

Facility County: Orange

ARCO LAGUNA NIGUEL CENTER Name:

Address: 27491 LA PAZ RD

City,State,Zip: LAGUNA NIGUEL, CA 926773739

Year: 2015

GEPAID: CAL000345961 JERRY ZOMORODIAN Contact:

Telephone: 7147812999 Mailing Name: Not reported

Mailing Address: 301 S ANAHEIM BLVD Mailing City, St, Zip: ANAHEIM, CA 928050000

Gen County: Orange

TSD EPA ID: CAD028409019 TSD County: Los Angeles Tons: 0.3753

CA Waste Code: 241-Tank bottom waste

Method: H135-Discharge To Sewer/Potw Or Npdes(With Prior Storage--With Or

Without Treatment)

Facility County: Orange

ARCO LAGUNA NIGUEL CENTER Name:

Address: 27491 LA PAZ RD

LAGUNA NIGUEL, CA 926773739 City, State, Zip:

Year: 2015

GEPAID: CAL000345961 JERRY ZOMORODIAN Contact:

Telephone: 7147812999 Mailing Name: Not reported

Mailing Address: 301 S ANAHEIM BLVD Mailing City, St, Zip: ANAHEIM, CA 928050000

Gen County: Orange TSD EPA ID: CAD028409019 TSD County: Los Angeles Tons:

0.075

CA Waste Code: 352-Other organic solids

H141-Storage, Bulking, And/Or Transfer Off Site--No Treatment/Reovery Method:

(H010-H129) Or (H131-H135)

Facility County: Orange

ARCO LAGUNA NIGUEL CENTER Name:

Address: 27491 LA PAZ RD

City,State,Zip: LAGUNA NIGUEL, CA 926773739

Year: 2015

GEPAID: CAL000345961 Contact: JERRY ZOMORODIAN

7147812999 Telephone: Mailing Name: Not reported

Direction Distance

Elevation Site Database(s) EPA ID Number

ARCO LAGUNA NIGUEL CENTER (Continued)

S113798343

EDR ID Number

Mailing Address: 301 S ANAHEIM BLVD
Mailing City,St,Zip: ANAHEIM, CA 928050000

Gen County: Orange
TSD EPA ID: CAD028409019
TSD County: Los Angeles
Tons: 0.3753

CA Waste Code: 241-Tank bottom waste

Method: H135-Discharge To Sewer/Potw Or Npdes(With Prior Storage--With Or

Without Treatment)

Facility County: Orange

<u>Click this hyperlink</u> while viewing on your computer to access 7 additional CA_HAZNET: record(s) in the EDR Site Report.

CERS:

Name: ARCO LAGUNA NIGUEL CENTER

Address: 27491 LA PAZ RD

City, State, Zip: LAGUNA NIGUEL, CA 92677

 Site ID:
 93192

 CERS ID:
 10461430

CERS Description: Chemical Storage Facilities

Violations:

Site ID: 93192

Site Name: ARCO LAGUNA NIGUEL CENTER

Violation Date: 10-07-2014

Citation: 22 CCR 12 66262.34(f) - California Code of Regulations, Title 22,

Chapter 12, Section(s) 66262.34(f)

Violation Description: Failure to properly label hazardous waste accumulation containers with

the following requirements: "Hazardous Waste", name and address of the generator, physical and chemical characteristics of the Hazardous

Waste, and starting accumulation date.

Violation Notes: Returned to compliance on 10/17/2014. The waste fuel/water drum was

not properly identified. Fill out the required information on the

hazardous waste label that is posted on this drum.

Violation Division: Orange County Environmental Health

Violation Program: HW
Violation Source: CERS

Site ID: 93192

Site Name: ARCO LAGUNA NIGUEL CENTER

Violation Date: 10-07-2014

Citation: HSC 6.95 25508(a)(1) - California Health and Safety Code, Chapter

6.95, Section(s) 25508(a)(1)

Violation Description: Failure to complete and electronically submit a site map with all

required content.

Violation Notes: Returned to compliance on 02/17/2015.

Violation Division: Orange County Environmental Health

HMRRP

Violation Source: CERS
Site ID: 93192

Violation Program:

Site Name: ARCO LAGUNA NIGUEL CENTER

Violation Date: 10-03-2016

Citation: 23 CCR 16 2715(i) - California Code of Regulations, Title 23, Chapter

16, Section(s) 2715(i)

Violation Description: Failure to have a properly qualified service technician test leak

Map ID MAP FINDINGS
Direction

Distance Elevation Site

Database(s)

ARCO LAGUNA NIGUEL CENTER (Continued)

S113798343

EDR ID Number

EPA ID Number

detection equipment as required every 12 months (vapor, pressure, hydrostatic (VPH) system, sensors, line-leak detectors (LLD),

automatic tank gauge (ATG), etc.).

Violation Notes: Returned to compliance on 10/03/2016. The overfill prevention using

the ATG was last certified on 10/7/2014. Since the ATG is used for overfill protection, it should have been tested in 2015. It was missed due to a faulty external alarm that required work, and the retest was not scheduled. The ATG's passed testing this date and the violation

was abated.

Violation Division: Orange County Environmental Health

Violation Program: UST Violation Source: CERS

Site ID: 93192

Site Name: ARCO LAGUNA NIGUEL CENTER

Violation Date: 10-02-2017

Citation: HSC 6.95 25505(a)(4) - California Health and Safety Code, Chapter

6.95, Section(s) 25505(a)(4)

Violation Description: Failure to provide initial and annual training to all employees in

safety procedures in the event of a release or threatened release of a hazardous material or failure to document and maintain training

records for a minimum of three years.

Violation Notes: Returned to compliance on 10/13/2017. The hazardous materials training

was reviewed, but both Kasandra and Manny who were at the site during the inspection were unaware of the dangers of the hazardous materials stored at the site, and the map location for the evacuation area. Please train all staff on BEP and also ensure that all new staff are trained as well as old staff. Submit proof of training on BEP within

30 days to abate the violation.

Violation Division: Orange County Environmental Health

Violation Program: HMRRP
Violation Source: CERS

Site ID: 93192

Site Name: ARCO LAGUNA NIGUEL CENTER

Violation Date: 10-07-2014

Citation: HSC 6.95 25508(a)(1) - California Health and Safety Code, Chapter

6.95, Section(s) 25508(a)(1)

Violation Description: Failure to complete and electronically submit hazardous material

inventory information for all reportable hazardous materials on site

at or above reportable quantities.

Violation Notes: Returned to compliance on 02/17/2015.

Violation Division: Orange County Environmental Health

Violation Program: HMRRP
Violation Source: CERS

Site ID: 93192

Site Name: ARCO LAGUNA NIGUEL CENTER

Violation Date: 10-07-2014

Citation: HSC 6.95 25505(a)(4) - California Health and Safety Code, Chapter

6.95, Section(s) 25505(a)(4)

Violation Description: Failure to provide initial and annual training to all employees in

safety procedures in the event of a release or threatened release of a hazardous material or failure to document and maintain training

records for a minimum of three years.

Violation Notes: Returned to compliance on 02/17/2015.

Violation Division: Orange County Environmental Health

Direction Distance

Elevation Site Database(s) EPA ID Number

ARCO LAGUNA NIGUEL CENTER (Continued)

S113798343

EDR ID Number

Violation Program: HMRRP
Violation Source: CERS

Site ID: 93192

Site Name: ARCO LAGUNA NIGUEL CENTER

Violation Date: 10-03-2016

Citation: 23 CCR 16 2715(i) - California Code of Regulations, Title 23, Chapter

16, Section(s) 2715(i)

Violation Description: Failure to have a properly qualified service technician test leak

detection equipment as required every 12 months (vapor, pressure, hydrostatic (VPH) system, sensors, line-leak detectors (LLD),

automatic tank gauge (ATG), etc.).

Violation Notes: Returned to compliance on 10/15/2016. The monitoring certification

results have not been submitted to this Agency. Monitoring cert results are required to be submitted within 30 days of the testing. The 10/2015 testing results (with the untested ATG components) were not submitted as required. Either submit a hard copy or upload the monitoring cert results to CERS within 30 days. Please email me when you if you upload to CERS and I will review and abate the violation.

Violation Division: Orange County Environmental Health

Violation Program: UST Violation Source: CERS

Site ID: 93192

Site Name: ARCO LAGUNA NIGUEL CENTER

Violation Date: 10-02-2017

Citation: 23 CCR 6.7 25284, 25286 - California Code of Regulations, Title 23,

Chapter 6.7, Section(s) 25284, 25286

Violation Description: Failure to submit a complete and accurate application for a permit to

operate a UST, or for renewal of the permit.

Violation Notes: Returned to compliance on 10/13/2017. Please check the CERS submittals

for USTS under the UDC section, you indicate that the UDC stops product flow at the dispenser, this is usually only the case with a Bravo/chain sensor. Please check the entries for this section, and ensure that they are completely accurate. Resubmit CERS within 30 days

to abate the violaiton.

Violation Division: Orange County Environmental Health

Violation Program: UST Violation Source: CERS

Site ID: 93192

Site Name: ARCO LAGUNA NIGUEL CENTER

Violation Date: 10-02-2017

Citation: HSC 6.95 25508(a)(1) - California Health and Safety Code, Chapter

6.95, Section(s) 25508(a)(1)

Violation Description: Failure to complete and electronically submit a site map with all

required content.

Violation Notes: Returned to compliance on 10/13/2017. The map is not adequate, add the

following items; -all entrances and exits to building, -you show a fire hydrant on the corner of Avila and La Paz- that is not where the nearest fire hydrant is, it north of this location- add it to the map -add the water shutoff outside -add electrical shutoff outside -add

evacuation staging area

Violation Division: Orange County Environmental Health

Violation Program: HMRRP
Violation Source: CERS

Direction Distance

Elevation Site Database(s) EPA ID Number

ARCO LAGUNA NIGUEL CENTER (Continued)

S113798343

EDR ID Number

Evaluation:

Eval General Type: Other/Unknown
Eval Date: 02-18-2015

Violations Found: No

Eval Type: Other, not routine, done by local agency

Eval Notes: On site for a modification inspection. Flex hose was replaced. Primary

piping was pressurized to 60 psi. Flex hose and connections were

"soaped". No leaking noticed. Pressure held for 60 minutes.

Eval Division: Orange County Environmental Health

Eval Program: UST Eval Source: CERS

Eval General Type: Other/Unknown Eval Date: 03-09-2015

Violations Found: No

Eval Type: Other, not routine, done by local agency

Eval Notes: Partial SB989 and final monitor certification notification.

Eval Division: Orange County Environmental Health

Eval Program: UST Eval Source: CERS

Eval General Type: Other/Unknown Eval Date: 04-01-2016

Violations Found: No

Eval Type: Other, not routine, done by local agency
Eval Notes: Reviewed and accepted submittal in CERS.
Eval Division: Orange County Environmental Health

Eval Program: HMRRP Eval Source: CERS

Eval General Type: Other/Unknown Eval Date: 09-12-2016

Violations Found: No

Eval Type: Other, not routine, done by local agency

Eval Notes: Plan check closure status check. File review and call to Karen

McCabney (facility DO). Requested necessary testing reports to close

plan.

Eval Division: Orange County Environmental Health

Eval Program: UST Eval Source: CERS

Eval General Type: Other/Unknown Eval Date: 09-29-2016

Violations Found: No

Eval Type: Other, not routine, done by local agency

Eval Notes: Review of diesel testing; leak detector test, secondary piping, UDC

1/2,3/4 and 5/6, and turbine/piping sump. the manifest for triple

rinse of tank also received. Closed case this date.

Eval Division: Orange County Environmental Health

Eval Program: UST Eval Source: CERS

Eval General Type: Compliance Evaluation Inspection

Eval Date: 10-02-2015

Violations Found: No

Eval Type: Routine done by local agency

Eval Notes: On site for a routine compliance inspection. Chris Scharnus of Shan

Direction Distance

Elevation Site Database(s) EPA ID Number

ARCO LAGUNA NIGUEL CENTER (Continued)

S113798343

EDR ID Number

Cor currently performing a tank system monitoring certification. Current ICC, VMI and Veeder-Root certifications provided upon request. Facility consists of three 10,000 gallon gasoline tanks, one 10,000 gallon diesel tank and six UDCs. The eight tank top sumps and six UDCs were free of liquid. All sensors were located at the low/proper area of secondary containment. Designated operator inspection reports reviewed for the past 12 months. Documented alarms were followed up on. Corrective action verbiage and documentation were attached or on the corresponding reports. Employee training provided on 7-20-15. Records kept on site and available for review. SB 989 testing performed/passed on 10-30-13. Certification of financial

responsibility valid through tomorrow 10-3-15. Reviewed and declined

the latest CERS submittal. Please make the following modifications/updates to the submittal: Tank [Truncated]

Eval Division: Orange County Environmental Health

Eval Program: UST Eval Source: CERS

Eval General Type: Other/Unknown Eval Date: 10-07-2015

Violations Found: No

Eval Type: Other, not routine, done by local agency
Eval Notes: Reviewed and accepted submittal in CERS.
Eval Division: Orange County Environmental Health

Eval Program: HMRRP Eval Source: CERS

Eval General Type: Other/Unknown
Eval Date: 10-13-2017
Violations Found: No

Eval Type: Other, not routine, done by local agency

Eval Notes: Review of CERS submittal in regards to outstanding violation. The map

has been updated to include all required items. The violation was

abated the the CERS submittal accepted.

Eval Division: Orange County Environmental Health Eval Program: HMRRP

Eval Source: CERS

Eval General Type: Other/Unknown
Eval Date: 10-15-2016
Violations Found: No

Eval Type: Other, not routine, done by local agency

Eval Notes: Review of CERS. 2016 Monitoring Cert reviewed, all passed DO-Karen

McKabney 6/8/2017 financial responsibility/cfo-8/15/2017

Eval Division: Orange County Environmental Health

Eval Program: UST Eval Source: CERS

Eval General Type: Other/Unknown Eval Date: 11-15-2013

Violations Found: No

Eval Type: Other, not routine, done by local agency

Eval Notes: Received report for SB 989 testing performed on 10-30-13. All 24

components passed secondary containment testing.

Eval Division: Orange County Environmental Health

Eval Program: UST Eval Source: CERS

Direction Distance

EDR ID Number Elevation Site **EPA ID Number** Database(s)

ARCO LAGUNA NIGUEL CENTER (Continued)

S113798343

Eval General Type: Other/Unknown 01-25-2017 Eval Date:

Violations Found: Nο

Other, not routine, done by local agency Eval Type:

Eval Notes: accepted in CERS for 2017

Eval Division: Orange County Environmental Health

HMRRP Eval Program: Eval Source: **CERS**

Eval General Type: Other/Unknown Eval Date: 02-17-2015

Violations Found: No

Eval Type: Other, not routine, done by local agency

Eval Notes: On site for a modification inspection. Met with Fernando Martinez who

> performed the modifications. Current ICC certification (installation/retrofit) provided. Contractors license previously

provided. New diesel line has been installed. Diesel connections have been installed to the three UDCs closest to the building and to the turbine sump of the converted UST. Primary piping was pressurized to 80 psi. All connections were "soaped", no bubbling noticed. Pressure held for 60 minutes. Pressure was lowered to 50 psi after testing.

Eval Division: Orange County Environmental Health

Eval Program: UST Eval Source: **CERS**

Other/Unknown Eval General Type: Eval Date: 02-18-2015

Violations Found: No

Eval Type: Other, not routine, done by local agency

On site for a follow up inspection. Waste sump water drum has been **Eval Notes:**

picked up. No hazardous waste stored on site on this date. Reviewed hazardous waste pickup documentation. Manifest for 45 gallons of water/fuel mixture picked up by Able Environmental on 10-17-14.

Deleted violation I400. No violations noted at this time.

Eval Division: Orange County Environmental Health

HW Eval Program: **CERS** Eval Source:

Eval General Type: Other/Unknown Eval Date: 02-20-2015

Violations Found: No

Other, not routine, done by local agency Eval Type:

Eval Notes: Deleted all existing violations. **Eval Division:** Orange County Environmental Health

HMRRP Eval Program: **CERS** Eval Source:

Eval General Type: Other/Unknown Eval Date: 08-22-2016

Violations Found: No

Eval Type: Other, not routine, done by local agency

Eval Notes: Reviewed and accepted CERS submittal. CFR updated/valid through

8-15-17.

Eval Division: Orange County Environmental Health

Eval Program: UST Eval Source: **CERS** Map ID MAP FINDINGS
Direction

Distance

Elevation Site Database(s) EPA ID Number

ARCO LAGUNA NIGUEL CENTER (Continued)

S113798343

EDR ID Number

Eval General Type: Other/Unknown Eval Date: 09-13-2013

Violations Found: No

Eval Type: Other, not routine, done by local agency

Eval Notes: Monitor cert notification

Eval Division: Orange County Environmental Health

Eval Program: UST Eval Source: CERS

Eval General Type: Other/Unknown Eval Date: 09-18-2013

Violations Found: No

Eval Type: Other, not routine, done by local agency

Eval Notes: Monitor cert notification

Eval Division: Orange County Environmental Health

Eval Program: UST Eval Source: CERS

Eval General Type: Other/Unknown Eval Date: 09-29-2016

Violations Found: No

Eval Type: Other, not routine, done by local agency

Eval Notes: Not reported

Eval Division: Orange County Environmental Health

Eval Program: UST Eval Source: CERS

Eval General Type: Compliance Evaluation Inspection

Eval Date: 10-02-2017 Violations Found: Yes

Eval Type: Routine done by local agency

Eval Notes: On site to conduct hazardous materials chemical inventory and business

emergency plan inspection this date, consent to enter, inspect and

take photographs was given by - Kashandra Delgado, manager. The HMBEP has been submitted through CERS Employee Business Emergency Plan Training was reviewed this date, but deemed inadequate, see violation. Safety/cleanup equipment is available. Hazardous materials storage area were reviewed at this time. The facility has the following hazardous materials that exceed the required disclosure quantities: gas, diesel, CO2 and fuel contaminated liquid waste **Please note, you are required to review the submittal yearly and resubmit prior to March 1st each year. You will get communication (probably email)

each year as a reminder. Emailed copy of inspection this date.

indicating you should go in and review and resubmit around January of

Eval Division: Orange County Environmental Health

Eval Program: HMRRP Eval Source: CERS

Eval General Type: Compliance Evaluation Inspection

Eval Date: 10-07-2014

Violations Found: Yes

Eval Type: Routine done by local agency

Eval Notes: On site for a routine Haz-Mat disclosure inspection. Reviewed

submittal in CERS. Locations for the disclosed items on the map appear to be correct except for the emergency shut offs and the fire hydrant. Electrical panel is on the "Avila" wall on the inside of the building not the "La Paz" wall. Also, the water and gas shut offs are indicated

Direction Distance

EDR ID Number Elevation **EPA ID Number** Site Database(s)

ARCO LAGUNA NIGUEL CENTER (Continued)

S113798343

outside of the building. it appears they are on the inside. Finally, the fire hydrant is located on the other side of "Avilla". Make these changes to the site map and re submit on CERS The CO2 tank on site will need to be added to the chemical disclosure and site map. Records for employee training per the emergency plan not available for review. Make sure records for hazardous material management training are available for review. Provide copy to Health Care Agency. Business emergency plan kept on site and available for review.

Eval Division: Orange County Environmental Health

Eval Program: **HMRRP** Eval Source: **CERS**

Eval General Type: Compliance Evaluation Inspection

Eval Date: 10-10-2013 Violations Found: No

Eval Type: Routine done by local agency

Eval Notes: On site for routine inspection. Veeder-Root monitor test button

> operational on this date. Printout indicates all sensors/functions normal. Monthly designated operator (DO) inspection reports reviewed. No fuel alarms documented for the past 12 months. Training provided by

the DO on 4-18-13. Training was documented (nine employees). Certification of financial responsibility valid through 10-3-14. Copy provided during inspection. Latest UST monitor certification performed on 10-9-13. * Make sure copy of report for this testing/certification is provided to Health Care Agency within 30 days. Monitoring procedure and leak response plan kept on site and available for review. Health Care Agency files indicate the latest secondary containment testing was performed on 10-28-10. Triennial testing will be due again by 10-28-13. Provide results to Health Care Agency. * If more recent testing has been performed, provide results to Health Care Agency. No

violations [Truncated]

Eval Division: Orange County Environmental Health

Eval Program: UST **Eval Source: CERS**

Other/Unknown Eval General Type: Eval Date: 10-10-2013 Violations Found: Nο

Eval Type: Other, not routine, done by local agency

Eval Notes: On site for initial hazardous materials and business emergency plan

inspection. Consent to enter, inspect, and take photographs was granted by Jerry Zomorodian. Observed the facility and inspected hazardous materials storage. The following hazardous materials were observed in amounts that exceed the required disclosure quantities: -One 55 gallon drum of solid waste with fuel - One 55 gallon drum of liquid waste with fuel - Four 10,000 gallon USTs This report serves as

notice that the facility must submit the following documents electronically within 30 days of this report: - Business Emergency Plan - Hazardous Materials Chemical Inventory - Site Map The facility is responsible for identifying all hazardous materials, to include hazardous wastes, which are above the disclosure thresholds. If there is a change in the type or amount of chemicals that are maintained on site, please submit revised documents (electronically) within 30 days

of the change. [Truncated]

Eval Division: Orange County Environmental Health

HMRRP Eval Program: Eval Source: **CERS**

Direction Distance

Elevation Site **EPA ID Number** Database(s)

ARCO LAGUNA NIGUEL CENTER (Continued)

S113798343

EDR ID Number

Eval General Type: Other/Unknown 10-17-2014 Eval Date:

Violations Found: Nο

Eval Type: Other, not routine, done by local agency

Eval Notes: Received results for a UST monitoring system certification performed

on 10-7-14. All monitoring equipment operational per manufacturer's

specifications.

Eval Division: Orange County Environmental Health

UST **Eval Program:** Eval Source: **CERS**

Eval General Type: Other/Unknown Eval Date: 02-17-2015

Violations Found: No

Eval Type: Other, not routine, done by local agency

Eval Notes: Reviewed and declined submittal in CERS. One of the four gasoline USTs

> is currently being converted to diesel. Please change this for the corresponding UST. The leak detector will also change from electronic on to mechanical (VMI 2000). Indicate this as well. Resubmit after

modifications have been performed. Orange County Environmental Health

Eval Program: UST Eval Source: **CERS**

Eval Division:

Other/Unknown Eval General Type: Eval Date: 02-18-2015

Violations Found: No

Eval Type: Other, not routine, done by local agency

Eval Notes: On site for a follow-up hazardous material disclosure inspection. CO2

has been added to the hazardous material inventory. Site map has been modified. Locations for the disclosed items on the site map are accurate. Reviewed employee training log for emergency response plan/hazardous materials. Ten employees were trained within the past 12 months. All actions items from the 10-7-14 inspection have been addressed. No violations noted at this time. Accepted latest CERS

disclosure.

Eval Division: Orange County Environmental Health

Eval Program: HMRRP Eval Source: **CERS**

Eval General Type: Other/Unknown Eval Date: 10-25-2013 Violations Found: No

Eval Type: Other, not routine, done by local agency

Eval Notes: SB 989 test notification

Eval Division: Orange County Environmental Health

Eval Program: UST Eval Source: **CERS**

Other/Unknown Eval General Type: Eval Date: 03-12-2015

Violations Found:

Other, not routine, done by local agency Eval Type:

Eval Notes: Diesel Line Test notification

Eval Division: Orange County Environmental Health

Eval Program: UST Eval Source: **CERS**

Direction Distance

Elevation Site Database(s) EPA ID Number

ARCO LAGUNA NIGUEL CENTER (Continued)

S113798343

EDR ID Number

Eval General Type: Other/Unknown Eval Date: 03-13-2015

Violations Found: No

Eval Type: Other, not routine, done by local agency

Eval Notes: On site for a final inspection. Contractor was one hour late. A line test was performed on the diesel primary line on this date (Passed per

Marty Schwartz of OC Tank testing). Report attached. On site to verify leak detector testing and secondary containment testing. Received current ICC & VMI from David Simon of Shancor. Provide results for the following testing to Health Care Agency: > Diesel leak detector > Diesel secondary pipeline > UDCs 1/2, 3/4 and 5/6 > Diesel turbine/piping sump > Manifest copy for the triple rinsing of the tank

Eval Division: Orange County Environmental Health

Eval Program: UST Eval Source: CERS

Eval General Type: Other/Unknown
Eval Date: 09-22-2016
Violations Found: No

Eval Type: Other, not routine, done by local agency

Eval Notes: Reviewed and accepted submittal in CERS. CFR updated (valid through

8-15-17).

Eval Division: Orange County Environmental Health

Eval Program: UST Eval Source: CERS

Eval General Type: Other/Unknown Eval Date: 09-28-2016

Violations Found: No

Eval Type: Other, not routine, done by local agency

Eval Notes: Monitor cert notification

Eval Division: Orange County Environmental Health

Eval Program: UST Eval Source: CERS

Eval General Type: Other/Unknown Eval Date: 09-30-2015

Violations Found: No

Eval Type: Other, not routine, done by local agency

Eval Notes: Monitor cert notification

Eval Division: Orange County Environmental Health

Eval Program: UST Eval Source: CERS

Eval General Type: Compliance Evaluation Inspection

Eval Date: 10-02-2015

Violations Found: No

Eval Type: Routine done by local agency

Eval Notes: Inspected perimeter of facility including the dumpster area.

Permission to inspect granted by Kashandra Espinosa. Manifests for hazardous waste pickup kept on site and available for review. Hazardous waste properly stored and identified. Business emergency plan kept on site and available for review. No violations noted at

this time.

Eval Division: Orange County Environmental Health

Eval Program: HW
Eval Source: CERS

Map ID MAP FINDINGS
Direction

Distance

Elevation Site Database(s) EPA ID Number

ARCO LAGUNA NIGUEL CENTER (Continued)

S113798343

EDR ID Number

Eval General Type: Compliance Evaluation Inspection

Eval Date: 10-03-2016

Violations Found: Yes

Eval Type: Routine done by local agency

Eval Notes: Routine done by local agency

Eval Notes: Routine inspection conducted this date in regards to underground

storage tank, consent to enter, inspect and take photographs was given by? Kasandra Espinoza, manager. Monitoring system certification was conducted at this time. Tester name Dave Simon, business Shancor performed the monitor cert. Ensure submittal of monitor cert test results within 30 days. Tester provided the following certifications: ICC Tech exp 12/5/2017, Veeder-Root tech exp 3/13/2018 VMI/vaporless 8/2/2018 The Veeder-Root monitoring panel showed all functions normal. Sensors and sumps in good order this date. The following documents were available for review: CUPA Business Activities form, CUPA Business Owner / Operator Identification form CUPA UST Facility

Information form, CUPA UST Tank Information forms, CUPA UST monitoring

plan, CUPA UST response plan, Monitoring site map are available on-site. SB989 test results dated 10/30/2013 Monitor Cert test results

dated [Truncated]

Eval Division: Orange County Environmental Health

Eval Program: UST Eval Source: CERS

Eval General Type: Other/Unknown Eval Date: 010-07-2014

Violations Found: No

Eval Type: Other, not routine, done by local agency

Eval Notes: Reviewed and accepted the chemical disclosure and site map re

submittal on CERS.

Eval Division: Orange County Environmental Health

Eval Program: HMRRP Eval Source: CERS

Eval General Type: Compliance Evaluation Inspection

Eval Date: 10-07-2014 Violations Found: Yes

Eval Type: Routine done by local agency

Eval Notes: Inspected perimeter of facility including the dumpster area.

Permission to inspect granted by Sonia Armand. Manifests for hazardous waste pickup reviewed on site. Contingency plan kept on site and available for review. Solid waste drum appears to be empty on this

date.

Eval Division: Orange County Environmental Health

Eval Program: HW
Eval Source: CERS

Eval General Type: Compliance Evaluation Inspection

Eval Date: 10-10-2013

Violations Found: No

Eval Type: Routine done by local agency

Eval Notes: Inspected perimeter of facility including the dumpster area.

Permission to inspect and take necessary photos granted by Jerry Zomorodian. Manifests for hazardous waste pickup reviewed on site. Hazardous waste properly stored, labeled and dated. Business emergency

plan kept on site and available for review. No violations noted at

this time.

Eval Division: Orange County Environmental Health

Direction Distance

EDR ID Number Elevation Site Database(s) **EPA ID Number**

ARCO LAGUNA NIGUEL CENTER (Continued)

S113798343

Eval Program: HW Eval Source: **CERS**

Eval General Type: Other/Unknown Eval Date: 10-13-2017

Violations Found: No

Eval Type: Other, not routine, done by local agency

Eval Notes: Review of CERS submittal in regards to outstanding violation. The CERS

submittal UDC monitoring has been updated and accepted. Violation

abated this date.

Eval Division: Orange County Environmental Health

Eval Program: UST Eval Source: **CERS**

Eval General Type: Other/Unknown Eval Date: 10-22-2014

Violations Found: Nο

Eval Type: Other, not routine, done by local agency

Eval Notes: plan review and approval

Eval Division: Orange County Environmental Health

Eval Program: UST Eval Source: **CERS**

Eval General Type: Other/Unknown Eval Date: 11-01-2017

Violations Found: No

Eval Type: Other, not routine, done by local agency

Eval Notes: CERS submittal reviewed and was not accepted. See comment below: Under

the "Identification" of the Business Owner/Operator Information Section, please update field to the business name, not the name if the

individual. Any questions, please feel free to contact me at minh.le@ochca.com or 714-720-1327. Thank you. Minh Le.

Eval Division: Orange County Environmental Health

HMRRP Eval Program: **CERS** Eval Source:

Eval General Type: Other/Unknown Eval Date: 02-01-2016

Violations Found: No

Eval Type: Other, not routine, done by local agency **Eval Notes:** File review and call to contact regarding status

Eval Division: Orange County Environmental Health

Eval Program: UST **CERS Eval Source:**

Other/Unknown Eval General Type: Eval Date: 02-06-2015

Violations Found:

Eval Type: Other, not routine, done by local agency **Eval Notes:** Plan review and inspection scheduling **Eval Division:** Orange County Environmental Health

Eval Program: UST **CERS** Eval Source:

Eval General Type: Other/Unknown 02-18-2015 Eval Date:

Violations Found: No

Direction Distance

Elevation Site Database(s) EPA ID Number

ARCO LAGUNA NIGUEL CENTER (Continued)

S113798343

EDR ID Number

Eval Type: Other, not routine, done by local agency

Eval Notes: On site for a modification inspection. Secondary diesel line was pressurized to 6 psi. Pressure held for 60 minutes. All piping

connections were "soaped". No bubbling noticed. The turbine sump and three UDCs were filled with water over piping and top penetration areas. No secondary containment leaking noticed. * There was slight bubbling noticed at the end of the metal flex hose within the turbine sump. Hose will need to be replaced. Will be back later in the day to

confirm replacement and testing.

Eval Division: Orange County Environmental Health

Eval Program: UST Eval Source: CERS

Eval General Type: Other/Unknown Eval Date: 03-30-2015

Violations Found: No

Eval Type: Other, not routine, done by local agency

Eval Notes: File review and call to Shancor regarding modification status.

Eval Division: Orange County Environmental Health

Eval Program: UST Eval Source: CERS

Eval General Type: Other/Unknown Eval Date: 07-10-2017

Violations Found: No

Eval Type: Other, not routine, done by local agency

Eval Notes: Review of CERS, DO Karen McKabney exp 6/9/2019

Eval Division: Orange County Environmental Health

Eval Program: UST Eval Source: CERS

Eval General Type: Other/Unknown Eval Date: 08-21-2017

Violations Found: No

Eval Type: Other, not routine, done by local agency

Eval Notes: Review of CERS submittal accepted Financial Responsibility and CFO

expires 8/1/2018

Eval Division: Orange County Environmental Health

Eval Program: UST Eval Source: CERS

Eval General Type: Other/Unknown
Eval Date: 09-15-2014

Violations Found: No

Eval Type: Other, not routine, done by local agency

Eval Notes: Monitor cert notification

Eval Division: Orange County Environmental Health

Eval Program: UST Eval Source: CERS

Eval General Type: Other/Unknown Eval Date: 09-24-2014

Violations Found: No

Eval Type: Other, not routine, done by local agency

Eval Notes: Declined chemical inventory and site map on CERS. Accepted emergency

plan. Reviewed disclosure. Please make the following modifications: Waste water with fuel was listed as a mixture. This should be listed

Map ID MAP FINDINGS Direction

Distance **EDR ID Number** Elevation Site **EPA ID Number** Database(s)

ARCO LAGUNA NIGUEL CENTER (Continued)

S113798343

as a waste. The maximum amount of gasoline stored on site is listed as 42,000 gallons. According to the UST submittal, the facility has four 10,000 gallon tanks. Is there another 2000 gallons of storage? If not, change the number to 40,000. If there is then modify the UST submittal. Locations for emergency response equipment (spill kit, absorbent, fire extinguishers, etc.) and emergency shut offs (water/electricity/natural gas)are missing from the site map. Add these to the site map. Resubmit disclosure when modifications have

been made.

Eval Division: Orange County Environmental Health

HMRRP Eval Program: Eval Source: **CERS**

Eval General Type: Other/Unknown Eval Date: 09-24-2014

Violations Found: No

Eval Type: Other, not routine, done by local agency UST submittal reviewed and accepted in CERS. **Eval Notes:**

Eval Division: Orange County Environmental Health

Eval Program: **UST** Eval Source: **CERS**

Eval General Type: Compliance Evaluation Inspection

Eval Date: 10-01-2018

Violations Found: No

Eval Type: Routine done by local agency

Eval Notes: emailed Silva Graiella (envision email) per Kashandra Delgado Dave Simon of Shancor, ICC 8191470 exp 12/02/19, VMI 1783 exp 8/10/20, VR

tech B36208 exp 3/10/20 4 UST, sensors- 323/409

Eval Division: Orange County Environmental Health

Eval Program: UST Eval Source: **CERS**

Eval General Type: Compliance Evaluation Inspection

Eval Date: 10-02-2017 Violations Found: No

Eval Type: Routine done by local agency

Eval Notes: Routine inspection conducted this date in regards to hazardous waste,

consent to enter, inspect and take photographs was given by ?Kashandra

Delgado, manager Hazardous waste containers on-site this date consisted of: waste fuel contaminated liquids (less than half a drum), and waste fuel contaminated solids The containers in compliance with

all applicable labeling requirements this date. Per Kashandra,

employees receive Hazardous Waste Management Training on the job. Consolidated waste receipts/ manifests were reviewed this date. The last manifest was 2015/ Hazardous Waste Emergency Response information

and was posted. Inspected municipal trash dumpster and area, no apparent hazardous waste in this area. Perimeter of facility

inspected, no water runoff or staining noted at this time. Discussed?

Hazardous Waste Program, Hazardous Materials Program, and Management

of Universal Waste. E-mailed copy of report this date. >>>Please

consult [Truncated]

Eval Division: Orange County Environmental Health

Eval Program: HW Eval Source: **CERS**

Eval General Type: Compliance Evaluation Inspection

Distance EDR ID Number Elevation Site EDR ID Number Database(s) EPA ID Number

ARCO LAGUNA NIGUEL CENTER (Continued)

S113798343

Eval Date: 10-02-2017

Violations Found: Yes

Eval Type: Routine done by local agency
Eval Notes: Routine inspection conducted

Routine inspection conducted this date in regards to underground storage tank, consent to enter, inspect and take photographs was given by? Kashandra Delgado, manager Monitoring system certification was conducted at this time. Dave Simon, Shancor performed the monitor cert. Ensure submittal of monitor cert test results within 30 days.

Tester provided the following certifications: ICC Tech 8191470 exp 12/5/17 Veeder-Root tech #3/13/18, VMI/vaporless 8/2/2018 Number of UST?s -4 Leak detector type -ELLD Sensor types -323, 409 UDC type -323 sensors The Veeder-Root monitoring panel showed all functions normal. Sensors and sumps in good order this date. The following documents

Business Owner / Operator Identification form CUPA UST Facility
Information form, CUPA UST Tank Information forms, CUPA UST monitoring

plan, CUPA UST response plan, Monitoring site map are available

were available for review: CUPA Business Activities form, CUPA

on-site. SB989 [Truncated]

Eval Division: Orange County Environmental Health

Eval Program: UST Eval Source: CERS

Eval General Type: Compliance Evaluation Inspection

Eval Date: 10-07-2014

Violations Found: No

Eval Type: Routine done by local agency

Eval Notes: On site for a routine compliance inspection. Luis Rivera of Universal

Nozzle currently performing a tank system monitoring certification. Current ICC and Veeder-Root certifications provided upon request. Facility consists of four 10,000 gallon gasoline tanks and six UDCs. The eight tank top sumps and six UDCs were free of liquid. All sensors were located at the low/proper area of secondary containment.

Were located at the low/proper area of secondary containment.

Designated operator inspection reports reviewed for the past 12 months. Documented alarms were followed up on. Corrective action verbiage and documentation were attached or on the corresponding reports. Employee training provided on 1-14-14. Records kept on site and available for review. UST forms previously accepted on CERS. SB 989 testing performed/passed on 10-30-13. Certification of financial responsibility valid through 10-4-15 (on site copy). * The sensors for the four USTs are listed as Veeder-Root 407s in the CERS disclosure

monitoring plan. During [Truncated]
Orange County Environmental Health

Eval Program: UST Eval Source: CERS

Eval Division:

Eval General Type: Other/Unknown Eval Date: 10-13-2017

Violations Found: N

Eval Type: Other, not routine, done by local agency

Eval Notes: Received and reviewed manifest for disposal of 100 pounds of solids

contaminated with fuel sent through Able Environmental Solutions on

1/28/17. Both drums are labeled at this time.

Eval Division: Orange County Environmental Health

Eval Program: HW Eval Source: CERS

Eval General Type: Other/Unknown

Direction Distance

Elevation Site Database(s) EPA ID Number

ARCO LAGUNA NIGUEL CENTER (Continued)

S113798343

EDR ID Number

Eval Date: 10-17-2014

Violations Found: No

Eval Type: Other, not routine, done by local agency
Eval Notes: Initial review and e mails to Andrew.
Eval Division: Orange County Environmental Health

Eval Program: UST Eval Source: CERS

Eval General Type: Other/Unknown Eval Date: 10-20-2014

Violations Found: No

Eval Type: Other, not routine, done by local agency

Eval Notes: E mail from Andrew regarding change in scope of work. Amendment to be

provided.

Eval Division: Orange County Environmental Health

Eval Program: UST Eval Source: CERS

Eval General Type: Other/Unknown Eval Date: 10-20-2016

Violations Found: No

Eval Type: Other, not routine, done by local agency

Eval Notes: SB 989 test notification

Eval Division: Orange County Environmental Health

Eval Program: UST Eval Source: CERS

Eval General Type: Other/Unknown
Eval Date: 12-11-2015

Violations Found: No

Eval Type: Other, not routine, done by local agency

Eval Notes: UST documents approved in CERS. - CFR is dated 10/28/15 - DO = Karen

McKabney - Monitoring system certification dated 10/7/14 received and

reviewed.

Eval Division: Orange County Environmental Health

Eval Program: UST Eval Source: CERS

Coordinates:

Site ID: 93192

Facility Name: ARCO LAGUNA NIGUEL CENTER

Env Int Type Code: HWG
Program ID: 10461430
Coord Name: Not reported

Ref Point Type Desc: Center of a facility or station.

Latitude: 33.563800 Longitude: -117.708440

Affiliation:

Affiliation Type Desc: CUPA District

Entity Name: Orange County Env Health

Entity Title: Not reported

Affiliation Address: 1241 East Dyer RoadSuite 120

Affiliation City: Santa Ana
Affiliation State: CA

Affiliation Country: Not reported

MAP FINDINGS Map ID Direction

Distance

EDR ID Number Elevation Site Database(s) **EPA ID Number**

ARCO LAGUNA NIGUEL CENTER (Continued)

S113798343

Affiliation Zip: 92705-5611 Affiliation Phone: (714) 433-6000

Affiliation Type Desc: Identification Signer **Entity Name: GRACIELA SILVA** Entity Title: **GENERAL MANAGER**

Not reported Affiliation Address: Affiliation City: Not reported Affiliation State: Not reported Affiliation Country: Not reported Affiliation Zip: Not reported Affiliation Phone: Not reported

Affiliation Type Desc: Parent Corporation Entity Name: Jerry Zomorodian Entity Title: Not reported Affiliation Address: Not reported Affiliation City: Not reported Affiliation State: Not reported Affiliation Country: Not reported Affiliation Zip: Not reported Affiliation Phone: Not reported

Affiliation Type Desc: **UST Permit Applicant** Entity Name: Jerry Zomorodian President Entity Title: Affiliation Address: Not reported Affiliation City: Not reported Affiliation State: Not reported

Affiliation Country: Not reported Affiliation Zip: Not reported Affiliation Phone: (714) 781-2999

Affiliation Type Desc: **Environmental Contact Entity Name:** Jerry Zomorodian Entity Title: Not reported Affiliation Address: 301 S Anaheim Blvd

Affiliation City: Anaheim Affiliation State: CA Affiliation Country: Not reported Affiliation Zip: 92805 Affiliation Phone: Not reported

Affiliation Type Desc: Operator

Entity Name: Arco Laguna Niguel Center

Entity Title: Not reported Affiliation Address: Not reported Affiliation City: Not reported Affiliation State: Not reported Affiliation Country: Not reported Affiliation Zip: Not reported Affiliation Phone: (714) 781-2999

Affiliation Type Desc: **UST Tank Operator** Entity Name: Arco Laguna Niguel Center

Entity Title: Not reported Affiliation Address: 301 S Anaheim Bvld

Direction Distance

Elevation Site Database(s) EPA ID Number

ARCO LAGUNA NIGUEL CENTER (Continued)

S113798343

EDR ID Number

Affiliation City: Anaheim
Affiliation State: CA
Affiliation Country: United States
Affiliation Zip: 92677

Affiliation Phone: (949) 831-4108

Affiliation Type Desc: Legal Owner

Entity Name: California Fuel Dispeinsing Inc

Entity Title: Not reported
Affiliation Address: 301 S Anaheim Blvd

Affiliation City:

Affiliation State:

Affiliation Country:

Affiliation Country:

Affiliation Zip:

Affiliation Zip:

Anaheim

CA

United States

92805

Affiliation Phone: (714) 781-2999

Affiliation Type Desc: Property Owner

Entity Name: California Fuel Dispensing Inc

Entity Title: Not reported

Affiliation Address: 301 S Anahiem Blvd

Affiliation City: Anaheim
Affiliation State: CA
Affiliation Country: United States
Affiliation Zip: 92805
Affiliation Phone: (714) 781-2999

Affiliation Type Desc: UST Property Owner Name Entity Name: UST Property Owner Name California Fuel Dispensing Inc

Entity Title: Not reported
Affiliation Address: 301 S Anaheim Blvd

Affiliation City: Anaheim
Affiliation State: CA

Affiliation Country: United States
Affiliation Zip: 92805

Affiliation Phone: (714) 781-2999

Affiliation Type Desc: **Document Preparer Entity Name:** Graciela Silva Entity Title: Not reported Affiliation Address: Not reported Affiliation City: Not reported Affiliation State: Not reported Affiliation Country: Not reported Not reported Affiliation Zip: Affiliation Phone: Not reported

Affiliation Type Desc: Facility Mailing Address

Entity Name: Mailing Address
Entity Title: Not reported

Affiliation Address: 301 S Anaheim Blvd

Affiliation City:

Anaheim

Affiliation State:

CA

Affiliation Country:

Affiliation Zip:

Affiliation Phone:

Affiliation Phone:

Anaheim

CA

Not reported

Affiliation Type Desc: UST Tank Owner

Direction Distance

EDR ID Number Elevation Site Database(s) **EPA ID Number**

ARCO LAGUNA NIGUEL CENTER (Continued)

S113798343

Entity Name: CALIFORNIA FUEL DISPENSING INC

Entity Title: Not reported Affiliation Address: 301 S Anaheim Blvd

Affiliation City: Anaheim Affiliation State: CA

United States Affiliation Country: Affiliation Zip: 92805

Affiliation Phone: (714) 781-2999

H60 **BP WEST COAST PRODUCTS LLC 5907**

S113117611 HAZNET

N/A

ΝE 27491 LA PAZ RD

< 1/8 LAGUNA NIGUEL, CA 92656

0.091 mi.

478 ft. Site 8 of 20 in cluster H

Relative: HAZNET:

Lower Name: BP WEST COAST PRODUCTS LLC 5907

Address: 27491 LA PAZ RD Actual:

City,State,Zip: LAGUNA NIGUEL, CA 926560000 171 ft.

Year: 2002

GEPAID: CAL000244384 CARLOS RODRIGUEZ Contact:

Telephone: 7146705402 Mailing Name: Not reported Mailing Address: PO BOX 6038

Mailing City, St, Zip: ARTESIA, CA 907026038

Gen County: Orange CAT080013352 TSD EPA ID: TSD County: Los Angeles Tons: 3.759

CA Waste Code: 134-Aqueous solution with total organic residues less than 10 percent

Method: R01-Recycler Facility County: Orange

BP WEST COAST PRODUCTS LLC 5907 Name:

Address: 27491 LA PAZ RD

City,State,Zip: LAGUNA NIGUEL, CA 926560000

Year: 2002

GEPAID: CAL000244384 Contact: **CARLOS RODRIGUEZ**

Telephone: 7146705402 Mailing Name: Not reported Mailing Address: PO BOX 6038

Mailing City,St,Zip: ARTESIA, CA 907026038

Gen County: Orange CAT080013352 TSD EPA ID: TSD County: Los Angeles Tons: 3.759

CA Waste Code: 134-Aqueous solution with total organic residues less than 10 percent

Method: R01-Recycler Facility County: Orange

Direction Distance

Distance Elevation Site EDR ID Number

EDR ID Number

EPA ID Number

 H61
 HOME DEPOT 1077
 HAZNET
 \$113122378

 NE
 27401 LAPAZ RD
 N/A

< 1/8 LAGUNA NIGUEL, CA 92677

0.093 mi.

493 ft. Site 9 of 20 in cluster H

Relative: HAZNET:

Lower Name: HOME DEPOT 1077

Actual: Address: 27401 LAPAZ RD

173 ft. City,State,Zip: LAGUNA NIGUEL, CA 92677

Year: 2006

GEPAID: CAL000259944

Contact: DONNA SOUTHARD/ENVT'L COORD

Telephone: 7606028626 Mailing Name: Not reported

Mailing Address: 1905 ASTON AVE STE 100
Mailing City, St, Zip: CARLSBAD, CA 92008

Gen County: Orange
TSD EPA ID: CAD008364432
TSD County: Los Angeles
Tons: 3.99

CA Waste Code: 221-Waste oil and mixed oil Method: H01-Transfer Station

Facility County: Orange

Name: HOME DEPOT 1077 Address: 27401 LAPAZ RD

City, State, Zip: LAGUNA NIGUEL, CA 92677

Year: 2006

GEPAID: CAL000259944

Contact: DONNA SOUTHARD/ENVT'L COORD

Telephone: 7606028626 Mailing Name: Not reported

Mailing Address: 1905 ASTON AVE STE 100 Mailing City,St,Zip: CARLSBAD, CA 92008

Gen County: Orange
TSD EPA ID: CAD008364432
TSD County: Los Angeles
Tons: 0.005

CA Waste Code: 331-Off-specification, aged or surplus organics

Method: H01-Transfer Station

Facility County: Orange

Name: HOME DEPOT 1077 Address: 27401 LAPAZ RD

City, State, Zip: LAGUNA NIGUEL, CA 92677

Year: 2006

GEPAID: CAL000259944

Contact: DONNA SOUTHARD/ENVT'L COORD

Telephone: 7606028626 Mailing Name: Not reported

Mailing Address: 1905 ASTON AVE STE 100
Mailing City,St,Zip: CARLSBAD, CA 92008

Gen County: Orange
TSD EPA ID: CAD008364432
TSD County: Los Angeles
Tons: 0.2295

CA Waste Code: 331-Off-specification, aged or surplus organics

Method: -

Direction Distance

EDR ID Number Elevation Site Database(s) **EPA ID Number**

HOME DEPOT 1077 (Continued)

S113122378

Facility County: Orange

HOME DEPOT 1077 Name: 27401 LAPAZ RD Address:

City, State, Zip: LAGUNA NIGUEL, CA 92677

Year: 2006

GEPAID: CAL000259944

Contact: DONNA SOUTHARD/ENVT'L COORD

Telephone: 7606028626 Mailing Name: Not reported

Mailing Address: 1905 ASTON AVE STE 100 Mailing City, St, Zip: CARLSBAD, CA 92008

Gen County: Orange TSD EPA ID: CAD008364432 TSD County: Los Angeles Tons: 0.02

CA Waste Code: 214-Unspecified solvent mixture

Method:

Facility County: Orange

HOME DEPOT 1077 Name: Address: 27401 LAPAZ RD

City, State, Zip: LAGUNA NIGUEL, CA 92677

Year: 2006

GEPAID: CAL000259944

Contact: DONNA SOUTHARD/ENVT'L COORD

Telephone: 7606028626 Mailing Name: Not reported

Mailing Address: 1905 ASTON AVE STE 100 Mailing City, St, Zip: CARLSBAD, CA 92008

Gen County: Orange TSD EPA ID: CAD008364432 TSD County: Los Angeles Tons: 0.0065

CA Waste Code: 214-Unspecified solvent mixture

Method: T01-Treatment, Tank

Facility County: Orange

> Click this hyperlink while viewing on your computer to access 73 additional CA_HAZNET: record(s) in the EDR Site Report.

HAZNET S113167844 H62 **HOMEBASE #83** NE 27401 LA PAZ N/A

< 1/8 LAGUNA NIGUEL, CA 92656

0.093 mi.

493 ft. Site 10 of 20 in cluster H

HAZNET: Relative:

Lower Name: **HOMEBASE #83** 27401 LA PAZ Address: Actual:

City, State, Zip: LAGUNA NIGUEL, CA 926560000 173 ft.

> Year: 1993

GEPAID: CAL922792613 Contact: THREE E COMPANY

Telephone: 7606028700 Mailing Name: Not reported 1905 ASTON AVE Mailing Address:

Mailing City, St, Zip: CARLSBAD, CA 920080000

Direction Distance

Elevation Site Database(s) **EPA ID Number**

HOMEBASE #83 (Continued)

S113167844

EDR ID Number

Gen County: Orange CAT080010101 TSD EPA ID: TSD County: San Diego Tons: 0.2

CA Waste Code: 331-Off-specification, aged or surplus organics

Method:

Facility County: Orange

HOMEBASE #83 Name: Address: 27401 LA PAZ

City,State,Zip: LAGUNA NIGUEL, CA 926560000

Year: 1993

GEPAID: CAL922792613 Contact: THREE E COMPANY

Telephone: 7606028700 Mailing Name: Not reported Mailing Address: 1905 ASTON AVE

Mailing City,St,Zip: CARLSBAD, CA 920080000

Gen County: Orange CAT080010101 TSD EPA ID: TSD County: San Diego Tons: 0.0425

CA Waste Code: 791-Liquids with pH <= 2

Method:

Orange Facility County:

Name: **HOMEBASE #83** Address: 27401 LA PAZ

LAGUNA NIGUEL, CA 926560000 City, State, Zip:

Year: 1993

GEPAID: CAL922792613 Contact: THREE E COMPANY

Telephone: 7606028700 Mailing Name: Not reported 1905 ASTON AVE Mailing Address:

Mailing City,St,Zip: CARLSBAD, CA 920080000

Gen County: Orange CAT080010101 TSD EPA ID: TSD County: San Diego Tons:

CA Waste Code: 331-Off-specification, aged or surplus organics

Method:

Facility County: Orange

HOMEBASE #83 Name: Address: 27401 LA PAZ

City,State,Zip: LAGUNA NIGUEL, CA 926560000 Year: 1993

GEPAID: CAL922792613 Contact: THREE E COMPANY Telephone: 7606028700 Mailing Name: Not reported

1905 ASTON AVE Mailing Address: Mailing City,St,Zip: CARLSBAD, CA 920080000

Gen County: Orange TSD EPA ID: CAT080010101 TSD County: San Diego

Direction Distance

EDR ID Number Elevation Site Database(s) **EPA ID Number**

HOMEBASE #83 (Continued) S113167844

Tons: 0.0425

CA Waste Code: 791-Liquids with pH <= 2

Method:

Facility County: Orange

H63 **HOME DEPOT USA INC HD 1077** RCRA-SQG 1008879890

ΝE 27401 LA PAZ RD

< 1/8 LAGUNA NIGUEL, CA 92677

0.093 mi.

493 ft. Site 11 of 20 in cluster H

Relative: RCRA-SQG:

Lower Date form received by agency:06/22/2005

HOME DEPOT USA INC HD 1077 Facility name: Actual:

27401 LA PAZ RD Facility address: 173 ft.

LAGUNA NIGUEL, CA 92677

EPA ID: CAR000167494

Mailing address: 1905 ASTON AVE

STE 100

CARLSBAD, CA 92008 ROBERT PERKINS

Contact: Contact address: 1905 ASTON AVE STE 100

CARLSBAD, CA 92008

Contact country: US

Contact telephone: 760-602-8700

RPERKINS@3ECOMPANY.COM Contact email:

EPA Region:

Classification: Small Small Quantity Generator

Handler: generates more than 100 and less than 1000 kg of hazardous Description:

waste during any calendar month and accumulates less than 6000 kg of hazardous waste at any time; or generates 100 kg or less of hazardous waste during any calendar month, and accumulates more than 1000 kg of

CERS HAZ WASTE

HAZNET

CERS

CAR000167494

hazardous waste at any time

Owner/Operator Summary:

Owner/operator name: HOME DEPOT USA Owner/operator address: 2455 PACES FERRY RD

ATLANTA, GA 30339

Owner/operator country: US

Owner/operator telephone: Not reported Owner/operator email: Not reported Owner/operator fax: Not reported Not reported Owner/operator extension: Legal status: Private Owner/Operator Type: Owner

Owner/Op start date: 08/15/2002 Owner/Op end date: Not reported

HOME DEPOT USA Owner/operator name:

Owner/operator address: Not reported

Not reported

Owner/operator country: US

Owner/operator telephone: Not reported Owner/operator email: Not reported Owner/operator fax: Not reported Owner/operator extension: Not reported Private Legal status:

Map ID MAP FINDINGS Direction

Distance Elevation

Site **EPA ID Number** Database(s)

HOME DEPOT USA INC HD 1077 (Continued)

1008879890

EDR ID Number

Owner/Operator Type: Operator Owner/Op start date: 08/15/2002 Owner/Op end date: Not reported

Handler Activities Summary:

U.S. importer of hazardous waste: No Mixed waste (haz. and radioactive): No Recycler of hazardous waste: No Transporter of hazardous waste: No Treater, storer or disposer of HW: No Underground injection activity: No On-site burner exemption: Nο Furnace exemption: No Used oil fuel burner: No Used oil processor: No User oil refiner: No Used oil fuel marketer to burner: No Used oil Specification marketer: No Used oil transfer facility: No Used oil transporter: No

Hazardous Waste Summary:

Waste code: D001

IGNITABLE WASTE Waste name:

Waste code: D002

CORROSIVE WASTE Waste name:

D009 Waste code: Waste name: **MERCURY**

Waste code:

2,4-D (2,4-DICHLOROPHENOXYACETIC ACID) Waste name:

D018 Waste code: Waste name: **BENZENE**

Waste code: D035

Waste name: METHYL ETHYL KETONE

Waste code: F003

THE FOLLOWING SPENT NONHALOGENATED SOLVENTS: XYLENE, ACETONE, ETHYL Waste name:

ACETATE, ETHYL BENZENE, ETHYL ETHER, METHYL ISOBUTYL KETONE, N-BUTYL

ALCOHOL, CYCLOHEXANONE, AND METHANOL; ALL SPENT SOLVENT MIXTURES/BLENDS CONTAINING, BEFORE USE, ONLY THE ABOVE SPENT NONHALOGENATED SOLVENTS; AND ALL SPENT SOLVENT MIXTURES/BLENDS CONTAINING, BEFORE USE, ONE OR MORE OF THE ABOVE NONHALOGENATED SOLVENTS, AND A TOTAL OF TEN PERCENT OR MORE (BY VOLUME) OF ONE OR MORE OF THOSE SOLVENTS LISTED IN F001, F002, F004, AND F005, AND STILL BOTTOMS FROM THE RECOVERY OF THESE SPENT SOLVENTS AND SPENT SOLVENT

MIXTURES.

Waste code:

THE FOLLOWING SPENT NONHALOGENATED SOLVENTS: TOLUENE. METHYL ETHYL Waste name:

KETONE, CARBON DISULFIDE, ISOBUTANOL, PYRIDINE, BENZENE,

Map ID MAP FINDINGS
Direction

Distance

Elevation Site Database(s) EPA ID Number

HOME DEPOT USA INC HD 1077 (Continued)

1008879890

EDR ID Number

2-ETHOXYETHANOL, AND 2-NITROPROPANE; ALL SPENT SOLVENT MIXTURES/BLENDS CONTAINING, BEFORE USE, A TOTAL OF TEN PERCENT OR MORE (BY VOLUME) OF ONE OR MORE OF THE ABOVE NONHALOGENATED SOLVENTS OR THOSE SOLVENTS LISTED IN F001, F002, OR F004; AND STILL BOTTOMS FROM THE RECOVERY OF THESE SPENT SOLVENTS AND SPENT SOLVENT MIXTURES.

Violation Status: No violations found

CERS HAZ WASTE:

Site ID: 403732 CERS ID: 10140253

CERS Description: Hazardous Waste Generator

Violations:

Site ID: 403732

Site Name: THE HOME DEPOT #1077

Violation Date: 03-01-2017

Citation: HSC 6.95 25508(a)(1) - California Health and Safety Code, Chapter

6.95, Section(s) 25508(a)(1)

Violation Description: Failure to complete and electronically submit hazardous material

inventory information for all reportable hazardous materials on site

at or above reportable quantities.

Violation Notes: Returned to compliance on 03/17/2017. Make the following changes to

the Hazardous Materials listed in CERS; 1. add the fire code hazard class for all disclosed materials 2. add waste codes to all disclosed wastes 3. remove all of the disclosures that are below what is stored onsite at any time. This includes waste flammable liquids (stored below 55 gallon drum), non RCRA sump water oil (the tank for this is stated to be below the 55 gallon disclosure level), pressure treated wood (the container is stated to be below 500 pounds- you can check your waste disposal records, if there has been no recent manifests exceeding 500 pounds, do not disclose it), remove ewaste disclosure unless you have proof that you have stored over 200 pounds in the last couple of years. Please note-this is a program that is written to allow first responders to address and prepare for certain hazardous materials encountered, the addition of materials that are not there

will make response to emergencies more ineffective.

Violation Division: Orange County Environmental Health

Violation Program: HMRRP
Violation Source: CERS

Site ID: 403732

Site Name: THE HOME DEPOT #1077

Violation Date: 03-01-2017

Citation: 22 CCR 12 66262.34(f) - California Code of Regulations, Title 22,

Chapter 12, Section(s) 66262.34(f)

Violation Description: Failure to properly label hazardous waste accumulation containers and

portable tanks with the following requirements: "Hazardous Waste", name and address of the generator, physical and chemical

characteristics of the Hazardous Waste, and starting accumulation

date.

Violation Notes: Returned to compliance on 03/01/2017. The tint box, the ewaste and the

nonRCRA toxics were not labeled at the time of inspection. During the inspection, all drums and containers were labeled. Discussed labeling

requirements this date. This violation was abated during the

inspection.

Violation Division: Orange County Environmental Health

Violation Program: HW

MAP FINDINGS Map ID Direction

Distance

EDR ID Number Elevation Site Database(s) **EPA ID Number**

HOME DEPOT USA INC HD 1077 (Continued)

1008879890

Violation Source: **CERS**

Evaluation:

Eval General Type: Other/Unknown Eval Date: 03-31-2017 Violations Found: No

Eval Type: Other, not routine, done by local agency

Review of CERS submittal violation closed as of 3/17/2017 **Eval Notes:**

Eval Division: Orange County Environmental Health

Eval Program: **HMRRP** Eval Source: **CERS**

Eval General Type: Other/Unknown Eval Date: 11-26-2014

Violations Found: Nο

Eval Type: Other, not routine, done by local agency Eval Notes: Disclosure reviewed and accepted in e submit.

Eval Division: Orange County Environmental Health

Eval Program: **HMRRP** Eval Source: **CERS**

Eval General Type: Other/Unknown Eval Date: 03-17-2017

Violations Found: No

Other, not routine, done by local agency Eval Type:

Eval Notes: Accepted in CERS for 2017

Orange County Environmental Health **Eval Division:**

Eval Program: HMRRP Eval Source: **CERS**

Eval General Type: Other/Unknown Eval Date: 03-27-2015

Violations Found: No

Eval Type: Other, not routine, done by local agency

Eval Notes: Reviewed and declined disclosure in e submit. Please address the

following: Reviewed disclosure. Please address the following: At least one line in the hazardous components box needs to be completely filled out. Make sure CAS numbers are included in these boxes for the alkaline battery, electronic waste and latex paint waste disclosures. The extremely hazardous substance box needs to be checked/marked in

the hazardous components box (sulfuric acid)for the battery

disclosure. The toxic liquid disclosure appears to be below disclosure threshold. If the disclosed maximum daily amount is correct for this disclosure, delete it. The second map in the disclosure (site map) is not fully "opening up". All required locations can not be observed. Correct this issue so the entire map can be reviewed. Resubmit after

modifications have been performed.

Eval Division: Orange County Environmental Health

HMRRP Eval Program: Eval Source: **CERS**

Eval General Type: Other/Unknown Eval Date: 04-01-2015 Violations Found: Nο

Eval Type: Other, not routine, done by local agency

Eval Notes: Reviewed and accepted re disclosure on e submit.

Eval Division: Orange County Environmental Health

Direction Distance

Elevation Site Database(s) EPA ID Number

HOME DEPOT USA INC HD 1077 (Continued)

1008879890

EDR ID Number

Eval Program: HMRRP Eval Source: CERS

Eval General Type: Other/Unknown
Eval Date: 04-13-2016
Violations Found: No

Eval Type: Other, not routine, done by local agency

Eval Notes: Reviewed and declined submittal in e submit. Check all the "mixture"

and "waste" disclosures. All lines in the hazardous components box must be completely filled out. This means a CAS number, chemical name and the percent weight. Also, if the maximum daily amount is below disclosure threshold (55 gallons of liquid, 500 pounds of solid or 200 cubic feet of compressed gas) the disclosed material may be deleted from the submittal. Re submit after modifications have been performed.

Eval Division: Orange County Environmental Health

Eval Program: HMRRP Eval Source: CERS

Eval General Type: Other/Unknown Eval Date: 09-23-2013

Violations Found: No

Eval Type: Other, not routine, done by local agency

Eval Notes: The following information needs to be corrected/added to the chemical

disclosure and facility map: > Dashes need to be included within the CAS #s. > Loading areas, parking lot and knox box location need to be

included on the facility map.

Eval Division: Orange County Environmental Health

Eval Program: HMRRP Eval Source: CERS

Eval General Type: Other/Unknown Eval Date: 10-23-2013

Violations Found: No

Eval Type: Other, not routine, done by local agency

Eval Notes: Reviewed re submittal. CAS #s were modified. Did not see locations of

loading area, parking lot and knox box on the facility map.

Eval Division: Orange County Environmental Health

Eval Program: HMRRP Eval Source: CERS

Eval General Type: Other/Unknown
Eval Date: 11-07-2014

Violations Found: No

Eval Type: Other, not routine, done by local agency

Eval Notes: Reviewed and declined disclosure in e submit. The chemical disclosures

that are listed as mixtures or wastes need to have at least one line in the hazardous components box completely filled out (a chemical name, the CAS # for that chemical and the percent weight of that chemical in the disclosed mixture/waste). Specifically please make the following modifications in the hazardous component boxes for the following: Flammable liquid ---> MEK needs % weight Fluorescent lamp tubes---> Delete phosphor powder entry Non RCRA materials---> list at least the most common component, the CAS number for this component and

the percent weight for this component. Please resubmit after

modifications are completed.

Eval Division: Orange County Environmental Health

Eval Program: HMRRP

Direction Distance

Elevation Site **EPA ID Number** Database(s)

HOME DEPOT USA INC HD 1077 (Continued)

1008879890

EDR ID Number

Eval Source: CERS

Eval General Type: Compliance Evaluation Inspection

03-01-2017 Eval Date: Violations Found: Yes

Eval Type: Routine done by local agency

Eval Notes: Routine inspection conducted this date in regards to hazardous waste,

> consent to enter, inspect and take photographs was given by? Tom Hagman. Hazardous waste containers on-site this date consisted of: universal waste, waste corrosives, nonRCRA solids and liquids, flammable waste The containers are in compliance with all applicable labeling requirements this date, please note, see abated violation, the containers need to be labeled when the first drop of hazardous waste is added to the container. Per online training, employees

receive Hazardous Waste Management Training on the job. Consolidated waste receipts/ manifests were reviewed this date. Hazardous Waste Emergency Response information and was posted. Inspected municipal trash dumpster and area, no apparent hazardous waste in this area. Perimeter of facility inspected, no water runoff or staining noted at this time. Discussed? Hazardous Waste Program, Hazardous Materials

Program, and of [Truncated]

Eval Division: Orange County Environmental Health

HW **Eval Program:** Eval Source: **CERS**

Eval General Type: Other/Unknown Eval Date: 03-13-2015

Violations Found: No

Eval Type: Other, not routine, done by local agency

Reviewed and declined disclosure in e submit. Please address the **Eval Notes:**

following: Refer to the maximum daily amount listed for each chemical disclosed. Maximum daily amount refers to the greatest quantity of that particular material/waste that would ever be stored on site. Confirm or modify these amounts. Delete any disclosures that are less than 55 gallons (liquid), 500 pounds (solid) or 200 cubic feet

(compressed gas). Disclosure will be reviewed for completeness after

modifications have been performed and re submitted.

Orange County Environmental Health

Eval Division:

HMRRP Eval Program: Eval Source: **CERS**

Eval General Type: Other/Unknown Eval Date: 06-11-2014

Violations Found:

Eval Type: Other, not routine, done by local agency

HMBEP submission package on eSubmit Portal, DENIED. Request for **Eval Notes:**

re-submittal this date. Reviewed re submittal. The chemical disclosures that are listed as mixtures or wastes need to have at least one line in the hazardous components box completely filled out (a chemical name, the CAS # for that chemical and the percent weight

of that chemical in the disclosed mixture/waste). Make these modifications to each of the mixtures/wastes disclosed on this

submittal.Reviewed

Eval Division: Orange County Environmental Health

Eval Program: **HMRRP CERS Eval Source:**

Map ID MAP FINDINGS Direction

Distance **EDR ID Number** Elevation Site **EPA ID Number** Database(s)

HOME DEPOT USA INC HD 1077 (Continued)

1008879890

Eval General Type: Compliance Evaluation Inspection

03-01-2017 Eval Date:

Violations Found: Yes

Eval Type: Routine done by local agency

Eval Notes: On site to conduct hazardous materials chemical inventory and business

> emergency plan inspection this date, consent to enter, inspect and take photographs was given by - Tom Hagman The HMBEP has been submitted through CERS Employee Business Emergency Plan Training was reviewed this date. Safety/cleanup equipment is available. Hazardous materials storage area were reviewed at this time. The facility has the following hazardous materials that exceed the required disclosure quantities: diesel, nonRCRA liquid waste, and lead acid batteries *Please note, you are required to review the submittal yearly and resubmit prior to March 1st each year. You will get communication (probably email) indicating you should go in and review and resubmit around January of each year as a reminder. Emailed copy of inspection

this date

Eval Division: Orange County Environmental Health

Eval Program: **HMRRP** Eval Source: **CERS**

Eval General Type: Compliance Evaluation Inspection

03-04-2014 Eval Date:

Violations Found: No

Eval Type: Routine done by local agency

On site for initial hazardous materials and business emergency plan **Eval Notes:**

inspection. Observed the facility and inspected hazardous materials storage. The following hazardous materials were observed in amounts that exceed the required disclosure quantities: - One 65 gallon diesel AST for the back up generator - Twelve (seven gallon) propane cylinders for the forklifts. The disclosure also listed batteries

(sulfuric acid) and non RCRA hazardous waste. It does not appear the maximum daily amount of sulfuric acid would be 55 gallons or greater. Verify the amount. if it is less than 55 gallons, delete it from the disclosure. If all non RCRA hazardous waste is going to be disclosed together, there probably would be more than 500 pounds stored on site

at one time. If Home Depot choses to continue this method of

disclosure, make sure the hazardous components box is completed with the hazardous contents of this mixture. Propane and diesel storage was

accurate as per the [Truncated]

Eval Division: Orange County Environmental Health

HMRRP Eval Program: Eval Source: **CERS**

Eval General Type: Compliance Evaluation Inspection

03-04-2014 Eval Date:

Violations Found: Nο

Eval Type: Routine done by local agency

Eval Notes: Inspected perimeter of facility including the trash compactor area.

Permission to inspect and take necessary photos granted by Pam Buck. Manifests for hazardous waste pickup reviewed on site. Documentation for universal waste handling kept on site and available for review. Hazardous waste properly stored, labeled and dated. Employee training records reviewed on site. Business emergency plan kept on site and

available for review. No violations noted at this time.

Eval Division: Orange County Environmental Health

Eval Program: HW

Direction Distance

Elevation Site Database(s) EPA ID Number

HOME DEPOT USA INC HD 1077 (Continued)

1008879890

EDR ID Number

Eval Source: CERS

Eval General Type: Other/Unknown Eval Date: 05-21-2016

Violations Found: No

Eval Type: Other, not routine, done by local agency

Eval Notes: Reviewed and declined submittal in e submit. Thank you for the modifications. Please address the following three items: The top line

in the hazardous components box for pressure treated wood (copper compounds) does not have a CAS # listed. Use 7440-50-8 or delete the whole line. Delete the top line in the hazardous components box for sump water with oil. Emptied paint tint containers are listed as solid but reported in gallons. This should be listed in pounds. Most likely a cubic yard box of empty paint tint containers is going to be less than 500 pounds. Either change this disclosure to pounds and convert the maximum daily amount to a value of at least 500 pounds or delete it from the hazardous material inventory. Re submit disclosure after

modifications have been performed.
Orange County Environmental Health

Eval Program: HMRRP Eval Source: CERS

Eval General Type: Other/Unknown
Eval Date: 06-10-2014

Violations Found: No

Eval Division:

Eval Type: Other, not routine, done by local agency

Eval Notes: File review (e submit portal) regarding non RCRA HW disclosure.

Eval Division: Orange County Environmental Health

Eval Program: HMRRP Eval Source: CERS

Eval General Type: Other/Unknown Eval Date: 06-11-2016

Violations Found: No

Eval Type: Other, not routine, done by local agency
Eval Notes: Reviewed and accepted submittal in e submit.
Eval Division: Orange County Environmental Health

Eval Program: HMRRP Eval Source: CERS

Eval General Type: Other/Unknown Eval Date: 11-04-2013

Violations Found: No

Eval Type: Other, not routine, done by local agency

Eval Notes: The following documents were received and ACCEPTED on the eSubmit

Portal: Business Activities Form Business Owner/Operator Form Chemical

Inventory for (# of chemicals) Facility Site Map

Eval Division: Orange County Environmental Health

Eval Program: HMRRP Eval Source: CERS

Eval General Type: Other/Unknown Eval Date: 03-04-2017

Violations Found: No

Eval Type: Other, not routine, done by local agency

Eval Notes: accepted facility information and declined BEP Please change the CUPA

phone number to 714-433-6000 our general number

MAP FINDINGS Map ID

Direction Distance

EDR ID Number Elevation Site Database(s) **EPA ID Number**

HOME DEPOT USA INC HD 1077 (Continued)

1008879890

Eval Division: Orange County Environmental Health

Eval Program: **HMRRP** Eval Source: **CERS**

Coordinates:

Site ID: 403732

THE HOME DEPOT #1077 Facility Name:

Env Int Type Code: **HWG** Program ID: 10140253 Coord Name: Not reported

Ref Point Type Desc: Center of a facility or station.

Latitude: 33.564690 -117.709170 Longitude:

Affiliation:

Affiliation Type Desc: **Document Preparer** Entity Name: ARCADIS U.S. Inc. Entity Title: Not reported Affiliation Address: Not reported Affiliation City: Not reported Affiliation State: Not reported Affiliation Country: Not reported Affiliation Zip: Not reported Not reported Affiliation Phone:

Affiliation Type Desc: **Environmental Contact Entity Name:** Arcadis U.S. Inc. Entity Title: Not reported

Affiliation Address: 160 CHAPEL RD SUITE 201

Affiliation City: MANCHESTER

Affiliation State: CT

Affiliation Country: Not reported Affiliation Zip: 06042 Affiliation Phone: Not reported

Affiliation Type Desc: Facility Mailing Address

Entity Name: Mailing Address Entity Title: Not reported Affiliation Address: 27401 La Paz Rd Affiliation City: Laguna Niguel

Affiliation State: CA

Affiliation Country: Not reported 92677 Affiliation Zip: Affiliation Phone: Not reported

Affiliation Type Desc: Identification Signer

Entity Name: Sarah Elsokkary, Agent for The Home Depot U.S.A, Inc.

Entity Title: Regulatory Compliance Specialist

Affiliation Address: Not reported Affiliation City: Not reported Affiliation State: Not reported Affiliation Country: Not reported Affiliation Zip: Not reported Affiliation Phone: Not reported

Affiliation Type Desc: Legal Owner

Direction Distance

Elevation Site Database(s) EPA ID Number

HOME DEPOT USA INC HD 1077 (Continued)

1008879890

EDR ID Number

Entity Name: THE HOME DEPOT USA INC

Entity Title: Not reported

Affiliation Address: 2455 Paces Ferry Road, C-19

Affiliation City: ATLANTA
Affiliation State: GA

Affiliation Country: United States
Affiliation Zip: 30339

Affiliation Phone: (770) 433-8211

Affiliation Type Desc: Operator

Entity Name: The Home Depot U.S.A., Inc.

Entity Title: Not reported
Affiliation Address: Not reported
Affiliation City: Not reported
Affiliation State: Not reported
Affiliation Country: Not reported
Affiliation Zip: Not reported
Affiliation Phone: (770) 433-8211

Affiliation Type Desc: CUPA District

Entity Name: Orange County Env Health

Entity Title: Not reported

Affiliation Address: 1241 East Dyer RoadSuite 120

(714) 433-6000

Affiliation City: Santa Ana Affiliation State: CA

Affiliation Country: Not reported
Affiliation Zip: 92705-5611

Affiliation Type Desc: Parent Corporation
Entity Name: The Home Depot USA, Inc.

Entity Title:

Affiliation Address:

Affiliation City:

Affiliation State:

Affiliation Country:

Affiliation Country:

Affiliation Zip:

Not reported

Not reported

Not reported

Not reported

Not reported

Not reported

Affiliation Phone:

Not reported

HAZNET:

Affiliation Phone:

Name: HOME DEPOT #1077 Address: 27401 LA PAZ RD

City, State, Zip: LAGUNA NIGUEL, CA 926770000

Year: 2017

GEPAID: CAR000167494 Contact: ASHLEY CAMPBELL

Telephone: 7139855472 Mailing Name: Not reported

Mailing Address: 5151 SAN FELIPE ST Mailing City,St,Zip: HOUSTON, TX 770560000

Gen County: Orange
TSD EPA ID: CAD008364432
TSD County: Los Angeles
Tons: 0.005

CA Waste Code: 213-Hydrocarbon solvents (benzene, hexane, Stoddard, Etc.)
Method: H061-Fuel Blending Prior To Energy Recovery At Another Site

Direction Distance

Elevation Site Database(s) EPA ID Number

HOME DEPOT USA INC HD 1077 (Continued)

1008879890

EDR ID Number

Facility County: Orange

Name: HOME DEPOT #1077 Address: 27401 LA PAZ RD

City, State, Zip: LAGUNA NIGUEL, CA 926770000

Year: 2017

GEPAID: CAR000167494
Contact: ASHLEY CAMPBELL
Telephone: 7139855472

Telephone: 7139855472 Mailing Name: Not reported

Mailing Address: 5151 SAN FELIPE ST Mailing City,St,Zip: HOUSTON, TX 770560000

Gen County: Orange
TSD EPA ID: CAD008364432
TSD County: Los Angeles
Tons: 0.0045

CA Waste Code: 214-Unspecified solvent mixture

Method: H141-Storage, Bulking, And/Or Transfer Off Site--No Treatment/Reovery

(H010-H129) Or (H131-H135)

Facility County: Orange

Name: HOME DEPOT #1077 Address: 27401 LA PAZ RD

City, State, Zip: LAGUNA NIGUEL, CA 926770000

Year: 2017

GEPAID: CAR000167494 Contact: ASHLEY CAMPBELL

Telephone: 7139855472 Mailing Name: Not reported

Mailing Address: 5151 SAN FELIPE ST Mailing City,St,Zip: HOUSTON, TX 770560000

Gen County: Orange
TSD EPA ID: CAD008364432
TSD County: Los Angeles
Tons: 0.0705

CA Waste Code: 791-Liquids with pH <= 2

Method: H141-Storage, Bulking, And/Or Transfer Off Site--No Treatment/Reovery

(H010-H129) Or (H131-H135)

Facility County: Orange

Name: HOME DEPOT #1077 Address: 27401 LA PAZ RD

City, State, Zip: LAGUNA NIGUEL, CA 926770000

Year: 2017

GEPAID: CAR000167494 Contact: ASHLEY CAMPBELL

Telephone: 7139855472
Mailing Name: Not reported
Mailing Address: 5151 SAN EF

Mailing Address: 5151 SAN FELIPE ST
Mailing City, St, Zip: HOUSTON, TX 770560000

Gen County: Orange
TSD EPA ID: CAD008364432
TSD County: Los Angeles
Tons: 3.086

CA Waste Code: 352-Other organic solids

Method: H141-Storage, Bulking, And/Or Transfer Off Site--No Treatment/Reovery

(H010-H129) Or (H131-H135)

Direction Distance

EDR ID Number Elevation Site **EPA ID Number** Database(s)

HOME DEPOT USA INC HD 1077 (Continued)

1008879890

Facility County: Orange

HOME DEPOT #1077 Name: Address: 27401 LA PAZ RD

City, State, Zip: LAGUNA NIGUEL, CA 926770000

Year: 2017

GEPAID: CAR000167494 Contact: **ASHLEY CAMPBELL**

Telephone: 7139855472 Mailing Name: Not reported

Mailing Address: 5151 SAN FELIPE ST Mailing City, St, Zip: HOUSTON, TX 770560000

Orange Gen County: TSD EPA ID: CAD008364432 TSD County: Los Angeles Tons: 0.0125

CA Waste Code: 343-Unspecified organic liquid mixture

Method: H141-Storage, Bulking, And/Or Transfer Off Site--No Treatment/Reovery

(H010-H129) Or (H131-H135)

Facility County: Orange

> Click this hyperlink while viewing on your computer to access 211 additional CA HAZNET: record(s) in the EDR Site Report.

CERS:

Name: THE HOME DEPOT #1077 Address: 27401 LA PAZ RD

City, State, Zip: LAGUNA NIGUEL, CA 92677

Site ID: 403732 CERS ID: 10140253

Chemical Storage Facilities **CERS** Description:

Violations:

Site ID: 403732

THE HOME DEPOT #1077 Site Name:

Violation Date: 03-01-2017

Citation: HSC 6.95 25508(a)(1) - California Health and Safety Code, Chapter

6.95, Section(s) 25508(a)(1)

Violation Description: Failure to complete and electronically submit hazardous material

inventory information for all reportable hazardous materials on site

at or above reportable quantities.

Returned to compliance on 03/17/2017. Make the following changes to Violation Notes:

> the Hazardous Materials listed in CERS; 1. add the fire code hazard class for all disclosed materials 2. add waste codes to all disclosed wastes 3, remove all of the disclosures that are below what is stored onsite at any time. This includes waste flammable liquids (stored below 55 gallon drum), non RCRA sump water oil (the tank for this is stated to be below the 55 gallon disclosure level), pressure treated wood (the container is stated to be below 500 pounds- you can check your waste disposal records, if there has been no recent manifests exceeding 500 pounds, do not disclose it), remove ewaste disclosure unless you have proof that you have stored over 200 pounds in the last couple of years. Please note-this is a program that is written to allow first responders to address and prepare for certain hazardous materials encountered, the addition of materials that are not there

will make response to emergencies more ineffective.

Violation Division: Orange County Environmental Health

Direction Distance

Elevation Site Database(s) EPA ID Number

HOME DEPOT USA INC HD 1077 (Continued)

1008879890

EDR ID Number

Violation Program: HMRRP Violation Source: CERS

Site ID: 403732

Site Name: THE HOME DEPOT #1077

Violation Date: 03-01-2017

Citation: 22 CCR 12 66262.34(f) - California Code of Regulations, Title 22,

Chapter 12, Section(s) 66262.34(f)

Violation Description: Failure to properly label hazardous waste accumulation containers and

portable tanks with the following requirements: "Hazardous Waste", name and address of the generator, physical and chemical

characteristics of the Hazardous Waste, and starting accumulation

date.

Violation Notes: Returned to compliance on 03/01/2017. The tint box, the ewaste and the

nonRCRA toxics were not labeled at the time of inspection. During the inspection, all drums and containers were labeled. Discussed labeling

requirements this date. This violation was abated during the

inspection.

Violation Division: Orange County Environmental Health

Violation Program: HW
Violation Source: CERS

Evaluation:

Eval General Type: Other/Unknown
Eval Date: 03-31-2017
Violations Found: No

Eval Type: Other, not routine, done by local agency

Eval Notes: Review of CERS submittal violation closed as of 3/17/2017

Eval Division: Orange County Environmental Health

Eval Program: HMRRP Eval Source: CERS

Eval General Type: Other/Unknown
Eval Date: 11-26-2014

Violations Found:

Eval Type: Other, not routine, done by local agency
Eval Notes: Disclosure reviewed and accepted in e submit.

Eval Division: Orange County Environmental Health

Eval Program: HMRRP Eval Source: CERS

Eval General Type: Other/Unknown Eval Date: 03-17-2017

Violations Found: No

Eval Type: Other, not routine, done by local agency

Eval Notes: Accepted in CERS for 2017

Eval Division: Orange County Environmental Health

Eval Program: HMRRP Eval Source: CERS

Eval General Type: Other/Unknown
Eval Date: 03-27-2015
Violations Found: No

Eval Type: Other, not routine, done by local agency

Eval Notes: Reviewed and declined disclosure in e submit. Please address the

following: Reviewed disclosure. Please address the following: At least one line in the hazardous components box needs to be completely filled

Map ID MAP FINDINGS
Direction

Distance

Elevation Site Database(s) EPA ID Number

HOME DEPOT USA INC HD 1077 (Continued)

1008879890

EDR ID Number

out. Make sure CAS numbers are included in these boxes for the alkaline battery, electronic waste and latex paint waste disclosures. The extremely hazardous substance box needs to be checked/marked in

the hazardous components box (sulfuric acid)for the battery

disclosure. The toxic liquid disclosure appears to be below disclosure threshold. If the disclosed maximum daily amount is correct for this disclosure, delete it. The second map in the disclosure (site map) is not fully "opening up". All required locations can not be observed. Correct this issue so the entire map can be reviewed. Resubmit after

modifications have been performed.

Orange County Environmental Health

Eval Division: Orange County Environme
Eval Program: HMRRP

Eval Source: CERS

Eval General Type: Other/Unknown
Eval Date: 04-01-2015
Violations Found: No

Eval Type: Other, not routine, done by local agency

Eval Notes: Reviewed and accepted re disclosure on e submit.

Eval Division: Orange County Environmental Health

Eval Program: HMRRP Eval Source: CERS

Eval General Type: Other/Unknown Eval Date: 04-13-2016

Violations Found: No

Eval Type: Other, not routine, done by local agency

Eval Notes:

Reviewed and declined submittal in e submit. Check all the "mixture"
and "waste" disclosures. All lines in the hazardous components box
must be completely filled out. This means a CAS number, chemical name

and the percent weight. Also, if the maximum daily amount is below disclosure threshold (55 gallons of liquid, 500 pounds of solid or 200 cubic feet of compressed gas) the disclosed material may be deleted from the submittal. Re submit after modifications have been performed.

Eval Division: Orange County Environmental Health

Eval Program: HMRRP Eval Source: CERS

Eval General Type: Other/Unknown Eval Date: 09-23-2013

Violations Found: No

Eval Type: Other, not routine, done by local agency

Eval Notes: The following information needs to be corrected/added to the chemical

disclosure and facility map: > Dashes need to be included within the CAS #s. > Loading areas, parking lot and knox box location need to be

included on the facility map.

Eval Division: Orange County Environmental Health

Eval Program: HMRRP Eval Source: CERS

Eval General Type: Other/Unknown Eval Date: 10-23-2013

Violations Found: No

Eval Type: Other, not routine, done by local agency

Eval Notes: Reviewed re submittal. CAS #s were modified. Did not see locations of

loading area, parking lot and knox box on the facility map.

Eval Division: Orange County Environmental Health

Direction Distance Elevation

vation Site Database(s) EPA ID Number

HOME DEPOT USA INC HD 1077 (Continued)

1008879890

EDR ID Number

Eval Program: HMRRP Eval Source: CERS

Eval General Type: Other/Unknown
Eval Date: 11-07-2014
Violations Found: No

Eval Type: Other, not routine, done by local agency

Eval Notes: Reviewed and declined disclosure in e submit. The chemical disclosures

that are listed as mixtures or wastes need to have at least one line in the hazardous components box completely filled out (a chemical name, the CAS # for that chemical and the percent weight of that chemical in the disclosed mixture/waste). Specifically please make the following modifications in the hazardous component boxes for the following: Flammable liquid ---> MEK needs % weight Fluorescent lamp tubes---> Delete phosphor powder entry Non RCRA materials---> list at least the most common component, the CAS number for this component and

the percent weight for this component. Please resubmit after

modifications are completed.

Eval Division: Orange County Environmental Health

Eval Program: HMRRP Eval Source: CERS

Eval General Type: Compliance Evaluation Inspection

Eval Date: 03-01-2017

Violations Found: Yes

Eval Type: Routine done by local agency

Eval Notes: Routine inspection conducted this date in regards to hazardous waste,

consent to enter, inspect and take photographs was given by ? Tom Hagman. Hazardous waste containers on-site this date consisted of: universal waste, waste corrosives, nonRCRA solids and liquids, flammable waste The containers are in compliance with all applicable labeling requirements this date, please note, see abated violation, the containers need to be labeled when the first drop of hazardous waste is added to the container. Per online training, employees

receive Hazardous Waste Management Training on the job. Consolidated waste receipts/ manifests were reviewed this date. Hazardous Waste Emergency Response information and was posted. Inspected municipal trash dumpster and area, no apparent hazardous waste in this area. Perimeter of facility inspected, no water runoff or staining noted at this time. Discussed ? Hazardous Waste Program, Hazardous Materials

Program, and of [Truncated]

Eval Division: Orange County Environmental Health

Eval Program: HW
Eval Source: CERS

Eval General Type: Other/Unknown Eval Date: 03-13-2015

Violations Found: N

Eval Type: Other, not routine, done by local agency

Eval Notes: Reviewed and declined disclosure in e submit. Please address the

following: Refer to the maximum daily amount listed for each chemical disclosed. Maximum daily amount refers to the greatest quantity of that particular material/waste that would ever be stored on site. Confirm or modify these amounts. Delete any disclosures that are less

than 55 gallons (liquid), 500 pounds (solid) or 200 cubic feet (compressed gas). Disclosure will be reviewed for completeness after

modifications have been performed and re submitted.

Direction Distance

Elevation Site Database(s) EPA ID Number

HOME DEPOT USA INC HD 1077 (Continued)

1008879890

EDR ID Number

Eval Division: Orange County Environmental Health

Eval Program: HMRRP Eval Source: CERS

Eval General Type: Other/Unknown
Eval Date: 06-11-2014
Violations Found: No

Eval Type: Other, not routine, done by local agency

Eval Notes: HMBEP submission package on eSubmit Portal, DENIED. Request for

re-submittal this date. Reviewed re submittal. The chemical disclosures that are listed as mixtures or wastes need to have at least one line in the hazardous components box completely filled out (a chemical name, the CAS # for that chemical and the percent weight

of that chemical in the disclosed mixture/waste). Make these modifications to each of the mixtures/wastes disclosed on this

submittal.Reviewed

Eval Division: Orange County Environmental Health

Eval Program: HMRRP Eval Source: CERS

Eval General Type: Compliance Evaluation Inspection

Eval Date: 03-01-2017

Violations Found: Yes

Eval Type: Routine done by local agency

Eval Notes: On site to conduct hazardous materials chemical inventory and business

emergency plan inspection this date, consent to enter, inspect and take photographs was given by - Tom Hagman The HMBEP has been submitted through CERS Employee Business Emergency Plan Training was reviewed this date. Safety/cleanup equipment is available. Hazardous materials storage area were reviewed at this time. The facility has the following hazardous materials that exceed the required disclosure quantities: diesel, nonRCRA liquid waste, and lead acid batteries **Please note, you are required to review the submittal yearly and resubmit prior to March 1st each year. You will get communication (probably email) indicating you should go in and review and resubmit around January of each year as a reminder. Emailed copy of inspection

this date.

Eval Division: Orange County Environmental Health

Eval Program: HMRRP Eval Source: CERS

Eval General Type: Compliance Evaluation Inspection

Eval Date: 03-04-2014 Violations Found: No

Eval Type: Routine done by local agency

Eval Notes: On site for initial hazardous materials and business emergency plan

inspection. Observed the facility and inspected hazardous materials storage. The following hazardous materials were observed in amounts that exceed the required disclosure quantities: - One 65 gallon diesel AST for the back up generator - Twelve (seven gallon) propane cylinders for the forklifts. The disclosure also listed batteries (sulfuric acid) and non RCRA hazardous waste. It does not appear the maximum daily amount of sulfuric acid would be 55 gallons or greater. Verify the amount. if it is less than 55 gallons, delete it from the disclosure. If all non RCRA hazardous waste is going to be disclosed together, there probably would be more than 500 pounds stored on site

at one time. If Home Depot choses to continue this method of

Direction Distance Elevation

vation Site Database(s) EPA ID Number

HOME DEPOT USA INC HD 1077 (Continued)

1008879890

EDR ID Number

disclosure, make sure the hazardous components box is completed with the hazardous contents of this mixture. Propane and diesel storage was

accurate as per the [Truncated]

Orange County Environmental Health

Eval Division: Orange (
Eval Program: HMRRP
Eval Source: CERS

Eval General Type: Compliance Evaluation Inspection

Eval Date: 03-04-2014

Violations Found: No

Eval Type: Routine done by local agency

Eval Notes: Inspected perimeter of facility including the trash compactor area.

Permission to inspect and take necessary photos granted by Pam Buck. Manifests for hazardous waste pickup reviewed on site. Documentation for universal waste handling kept on site and available for review. Hazardous waste properly stored, labeled and dated. Employee training records reviewed on site. Business emergency plan kept on site and

available for review. No violations noted at this time.

Eval Division: Orange County Environmental Health

Eval Program: HW
Eval Source: CERS

Eval General Type: Other/Unknown Eval Date: 05-21-2016

Violations Found: N

Eval Type: Other, not routine, done by local agency

Eval Notes: Reviewed and declined submittal in e submit. Thank you for the

modifications. Please address the following three items: The top line in the hazardous components box for pressure treated wood (copper compounds) does not have a CAS # listed. Use 7440-50-8 or delete the whole line. Delete the top line in the hazardous components box for sump water with oil. Emptied paint tint containers are listed as solid but reported in gallons. This should be listed in pounds. Most likely a cubic yard box of empty paint tint containers is going to be less than 500 pounds. Either change this disclosure to pounds and convert the maximum daily amount to a value of at least 500 pounds or delete it from the hazardous material inventory. Re submit disclosure after

modifications have been performed.

Orange County Environmental Health

Eval Division: Orange County Env Eval Program: HMRRP

Eval Program: HMRRP
Eval Source: CERS

Eval General Type: Other/Unknown Eval Date: 06-10-2014

Violations Found: No

Eval Type: Other, not routine, done by local agency

Eval Notes: File review (e submit portal) regarding non RCRA HW disclosure.

Eval Division: Orange County Environmental Health

Eval Program: HMRRP Eval Source: CERS

Eval General Type: Other/Unknown Eval Date: 06-11-2016

Violations Found: No

Eval Type: Other, not routine, done by local agency
Eval Notes: Reviewed and accepted submittal in e submit.
Eval Division: Orange County Environmental Health

Direction
Distance

Elevation Site Database(s) EPA ID Number

HOME DEPOT USA INC HD 1077 (Continued)

1008879890

EDR ID Number

Eval Program: HMRRP Eval Source: CERS

Eval General Type: Other/Unknown
Eval Date: 11-04-2013

Violations Found: No

Eval Type: Other, not routine, done by local agency

Eval Notes: The following documents were received and ACCEPTED on the eSubmit

Portal: Business Activities Form Business Owner/Operator Form Chemical

Inventory for (# of chemicals) Facility Site Map

Eval Division: Orange County Environmental Health

Eval Program: HMRRP
Eval Source: CERS

Eval General Type: Other/Unknown
Eval Date: 03-04-2017
Violations Found: No

Eval Type: Other, not routine, done by local agency

Eval Notes: accepted facility information and declined BEP Please change the CUPA

phone number to 714-433-6000 our general number

Eval Division: Orange County Environmental Health

Eval Program: HMRRP
Eval Source: CERS

Coordinates:

Site ID: 403732

Facility Name: THE HOME DEPOT #1077

Env Int Type Code: HWG
Program ID: 10140253
Coord Name: Not reported

Ref Point Type Desc: Center of a facility or station.

Latitude: 33.564690 Longitude: -117.709170

Affiliation:

Affiliation Type Desc: **Document Preparer Entity Name:** ARCADIS U.S. Inc. **Entity Title:** Not reported Not reported Affiliation Address: Not reported Affiliation City: Affiliation State: Not reported Affiliation Country: Not reported Not reported Affiliation Zip: Affiliation Phone: Not reported

Affiliation Type Desc: Environmental Contact
Entity Name: Arcadis U.S. Inc.
Entity Title: Not reported

Affiliation Address: 160 CHAPEL RD SUITE 201

Affiliation City: MANCHESTER

Affiliation State: CT

Affiliation Country:
Affiliation Zip:
Affiliation Zip:
Affiliation Phone:
Not reported

Affiliation Type Desc: Facility Mailing Address

MAP FINDINGS Map ID

Direction Distance

EDR ID Number Elevation Site Database(s) **EPA ID Number**

HOME DEPOT USA INC HD 1077 (Continued)

1008879890

Entity Name: Mailing Address Entity Title: Not reported Affiliation Address: 27401 La Paz Rd Affiliation City: Laguna Niguel

Affiliation State: CA

Affiliation Country: Not reported Affiliation Zip: 92677 Affiliation Phone: Not reported

Affiliation Type Desc: Identification Signer

Entity Name: Sarah Elsokkary, Agent for The Home Depot U.S.A, Inc.

Entity Title: Regulatory Compliance Specialist

Affiliation Address: Not reported Affiliation City: Not reported Affiliation State: Not reported Affiliation Country: Not reported Affiliation Zip: Not reported Affiliation Phone: Not reported

Affiliation Type Desc: Legal Owner

THE HOME DEPOT USA INC **Entity Name:**

Entity Title: Not reported

Affiliation Address: 2455 Paces Ferry Road, C-19

Affiliation City: **ATLANTA** Affiliation State: GΑ

United States Affiliation Country: Affiliation Zip: 30339 Affiliation Phone: (770) 433-8211

Affiliation Type Desc: Operator

Entity Name: The Home Depot U.S.A., Inc.

Entity Title: Not reported Affiliation Address: Not reported Affiliation City: Not reported Affiliation State: Not reported Affiliation Country: Not reported Not reported Affiliation Zip: Affiliation Phone: (770) 433-8211

Affiliation Type Desc: **CUPA** District

Entity Name: Orange County Env Health

Entity Title: Not reported

Affiliation Address: 1241 East Dyer RoadSuite 120

Affiliation City: Santa Ana Affiliation State: CA

Affiliation Country: Not reported Affiliation Zip: 92705-5611 Affiliation Phone: (714) 433-6000

Affiliation Type Desc: Parent Corporation Entity Name: The Home Depot USA, Inc.

Entity Title: Not reported Affiliation Address: Not reported Affiliation City: Not reported Affiliation State: Not reported Affiliation Country: Not reported Affiliation Zip: Not reported

Direction Distance

EDR ID Number Elevation Site Database(s) **EPA ID Number**

HOME DEPOT USA INC HD 1077 (Continued)

1008879890

Affiliation Phone: Not reported

H64 **HOME DEPOT USA INC HD 1077 FINDS** 1008914106 NE 27401 LA PAZ RD **ECHO** N/A

< 1/8 **LAGUNA NIGUEL, CA 92677**

0.093 mi.

493 ft. Site 12 of 20 in cluster H

FINDS: Relative:

Lower

Registry ID: 110024247233 Actual: 173 ft.

Environmental Interest/Information System

RCRAInfo is a national information system that supports the Resource Conservation and Recovery Act (RCRA) program through the tracking of events and activities related to facilities that generate, transport, and treat, store, or dispose of hazardous waste. RCRAInfo allows RCRA program staff to track the notification, permit, compliance, and

corrective action activities required under RCRA.

STATE MASTER

Click this hyperlink while viewing on your computer to access additional FINDS: detail in the EDR Site Report.

ECHO:

Envid: 1008914106 Registry ID: 110024247233

DFR URL: http://echo.epa.gov/detailed-facility-report?fid=110024247233

E65 **RALPHS GROCERY #34 FINDS** 1023217615 N/A

SE 27871 LA PAZ ROAD LAGUNA NIGUEL, CA 92677 < 1/8

0.096 mi.

509 ft. Site 5 of 31 in cluster E

Relative: FINDS:

Lower Actual:

Registry ID: 110065035508

155 ft.

Environmental Interest/Information System STATE MASTER

> Click this hyperlink while viewing on your computer to access additional FINDS: detail in the EDR Site Report.

Direction Distance

EDR ID Number Elevation Site **EPA ID Number** Database(s)

E66 PARTY CITY CORP DBA HALLOWEEN CITY #8003-RCRA NonGen / NLR 1024759651 CAC002979499

SE 27871 LA PAZ ROAD LAGUNA NIGUEL, CA 92677 < 1/8

0.096 mi.

509 ft. Site 6 of 31 in cluster E Relative: RCRA NonGen / NLR:

Lower Date form received by agency:09/10/2018

PARTY CITY CORP DBA HALLOWEEN CITY #8003-Facility name: Actual:

Facility address: 27871 LA PAZ ROAD 155 ft.

LAGUNA NIGUEL, CA 92677 CAC002979499

EPA ID: PO BOX 2513 Mailing address:

TRUCKEE, CA 96160 LARRY WUDYKA

Contact: Contact address:

41100 PLYMOUTH RD, STE 101

PLYMOUTH, MI 48170

Contact country: Not reported 734-591-5468 Contact telephone:

Contact email: DLYNCH@HAZARDOUSDISPOSAL.COM

EPA Region: 09

Classification: Non-Generator

Description: Handler: Non-Generators do not presently generate hazardous waste

Owner/Operator Summary:

PARTY CITY CORP. Owner/operator name:

25 GREEN POND RD, STE #1 Owner/operator address:

ROCKAWAY, NJ 07866

Owner/operator country: Not reported Owner/operator telephone: 973-453-8600 Owner/operator email: Not reported Not reported Owner/operator fax: Not reported Owner/operator extension: Legal status: Other Owner/Operator Type: Owner

Owner/Op start date: Not reported Owner/Op end date: Not reported

LARRY WUDYKA Owner/operator name:

41100 PLYMOUTH RD, STE 101 Owner/operator address:

PLYMOUTH, MI 48170

Owner/operator country: Not reported Owner/operator telephone: 734-591-5468 Owner/operator email: Not reported Owner/operator fax: Not reported Owner/operator extension: Not reported Legal status: Other Owner/Operator Type: Operator Owner/Op start date: Not reported Owner/Op end date: Not reported

Handler Activities Summary:

U.S. importer of hazardous waste: Mixed waste (haz. and radioactive): No Recycler of hazardous waste: No Transporter of hazardous waste: No Treater, storer or disposer of HW: No Underground injection activity: No

Direction Distance

Distance Elevation Site EDR ID Number

EDR ID Number

EPA ID Number

PARTY CITY CORP DBA HALLOWEEN CITY #8003- (Continued)

1024759651

1024648175

N/A

FINDS

ECHO

On-site burner exemption: No Furnace exemption: No Used oil fuel burner: Nο Used oil processor: No User oil refiner: No Used oil fuel marketer to burner: No Used oil Specification marketer: No Used oil transfer facility: No Used oil transporter: No

Violation Status: No violations found

E67 PARTY CITY CORP DBA HALLOWEEN CITY #8003-

27871 LA PAZ ROAD LAGUNA NIGUEL, CA 92677

0.096 mi.

SE

< 1/8

509 ft. Site 7 of 31 in cluster E

Relative: FINDS:

Lower

Actual: Registry ID: 110070436562

155 ft.

Environmental Interest/Information System

RCRAInfo is a national information system that supports the Resource Conservation and Recovery Act (RCRA) program through the tracking of events and activities related to facilities that generate, transport, and treat, store, or dispose of hazardous waste. RCRAInfo allows RCRA program staff to track the notification, permit, compliance, and

corrective action activities required under RCRA.

<u>Click this hyperlink</u> while viewing on your computer to access additional FINDS: detail in the EDR Site Report.

ECHO:

Envid: 1024648175 Registry ID: 110070436562

DFR URL: http://echo.epa.gov/detailed-facility-report?fid=110070436562

E68 RALPHS GROCERY #34 HAZNET S113147833
SE 27871 LA PAZ RD N/A

< 1/8 LAGUNA NIGUEL, CA 92677

0.096 mi.

509 ft. Site 8 of 31 in cluster E

Relative: HAZNET:

LowerName:RALPHS GROCERY #34Actual:Address:27871 LA PAZ RD

155 ft. City,State,Zip: LAGUNA NIGUEL, CA 926773920

Year: 2014

GEPAID: CAL000320350
Contact: MELISSA PENA
Telephone: 3108844016
Mailing Name: Not reported
Mailing Address: PO BOX 54143

Mailing City, St, Zip: LOS ANGELES, CA 900540000

Gen County: Orange

Direction Distance

EDR ID Number Elevation Site **EPA ID Number** Database(s)

RALPHS GROCERY #34 (Continued)

S113147833

TSD EPA ID: CAD008364432 TSD County: Los Angeles Tons: 0.1385

CA Waste Code: 331-Off-specification, aged or surplus organics

Method: H061-Fuel Blending Prior To Energy Recovery At Another Site

Facility County:

Name: **RALPHS GROCERY #34** Address: 27871 LA PAZ RD

City, State, Zip: LAGUNA NIGUEL, CA 926773920

Year: 2014

GEPAID: CAL000320350 Contact: **MELISSA PENA** Telephone: 3108844016 Mailing Name: Not reported Mailing Address: PO BOX 54143

Mailing City,St,Zip: LOS ANGELES, CA 900540000

Gen County: Orange TSD EPA ID: CAD008364432 TSD County: Los Angeles 0.0225 Tons:

CA Waste Code: 214-Unspecified solvent mixture

H141-Storage, Bulking, And/Or Transfer Off Site--No Treatment/Reovery Method:

(H010-H129) Or (H131-H135)

Facility County: Orange

Name: **RALPHS GROCERY #34** Address: 27871 LA PAZ RD

City, State, Zip: LAGUNA NIGUEL, CA 926773920

Year: 2014

GEPAID: CAL000320350 Contact: MELISSA PENA Telephone: 3108844016 Mailing Name: Not reported Mailing Address: PO BOX 54143

Mailing City,St,Zip: LOS ANGELES, CA 900540000

Gen County: Orange TSD EPA ID: CAD008364432 TSD County: Los Angeles Tons: 0.003

CA Waste Code: 141-Off-specification, aged or surplus inorganics

H141-Storage, Bulking, And/Or Transfer Off Site--No Treatment/Reovery Method:

(H010-H129) Or (H131-H135)

Facility County: Orange

RALPHS GROCERY #34 Name: 27871 LA PAZ RD Address:

City, State, Zip: LAGUNA NIGUEL, CA 926773920

Year: 2014

GEPAID: CAL000320350 Contact: **MELISSA PENA** Telephone: 3108844016 Mailing Name: Not reported PO BOX 54143 Mailing Address:

Mailing City, St, Zip: LOS ANGELES, CA 900540000

Gen County: Orange TSD EPA ID: CAD008364432

Direction Distance

EDR ID Number Elevation Site **EPA ID Number** Database(s)

RALPHS GROCERY #34 (Continued)

S113147833

TSD County: Los Angeles 0.0155 Tons:

CA Waste Code: 122-Alkaline solution without metals pH >= 12.5

H141-Storage, Bulking, And/Or Transfer Off Site--No Treatment/Reovery Method:

(H010-H129) Or (H131-H135)

Facility County: Orange

RALPHS GROCERY #34 Name: Address: 27871 LA PAZ RD

City, State, Zip: LAGUNA NIGUEL, CA 926773920

Year: 2014

GEPAID: CAL000320350 Contact: **MELISSA PENA** Telephone: 3108844016 Mailing Name: Not reported Mailing Address: PO BOX 54143

Mailing City, St, Zip: LOS ANGELES, CA 900540000

Gen County: Orange TSD EPA ID: CAD008364432 TSD County: Los Angeles

Tons: 0.0155

CA Waste Code: 122-Alkaline solution without metals pH >= 12.5

H141-Storage, Bulking, And/Or Transfer Off Site--No Treatment/Reovery Method:

(H010-H129) Or (H131-H135)

Facility County: Orange

> Click this hyperlink while viewing on your computer to access 47 additional CA HAZNET: record(s) in the EDR Site Report.

F69 **WALMART #2206 FINDS** 1012219541 North 27470 ALICIA PKWY **ECHO** N/A

< 1/8 LAGUNA NIGUEL, CA 92677

0.102 mi.

Site 5 of 12 in cluster F 538 ft FINDS:

Relative:

Higher

110040518197 Registry ID: Actual: 287 ft.

Environmental Interest/Information System

RCRAInfo is a national information system that supports the Resource Conservation and Recovery Act (RCRA) program through the tracking of events and activities related to facilities that generate, transport,

and treat, store, or dispose of hazardous waste. RCRAInfo allows RCRA

program staff to track the notification, permit, compliance, and

corrective action activities required under RCRA.

HAZARDOUS WASTE BIENNIAL REPORTER

STATE MASTER

Click this hyperlink while viewing on your computer to access additional FINDS: detail in the EDR Site Report.

ECHO:

1012219541 Envid:

Direction Distance

EDR ID Number Elevation Site **EPA ID Number** Database(s)

WALMART #2206 (Continued) 1012219541

Registry ID: 110040518197

DFR URL: http://echo.epa.gov/detailed-facility-report?fid=110040518197

F70 UST U003942960 **WAL MART # 2206** North 27470 ALICIA PKWY N/A

< 1/8 **LAGUNA NIGUEL, CA 92677**

0.102 mi.

538 ft. Site 6 of 12 in cluster F

UST: Relative:

Higher WAL MART # 2206 Name: Address: 27470 ALICIA PKWY Actual: 287 ft. City,State,Zip: LAGUNA NIGUEL, CA 92677

> Facility ID: 16576

Permitting Agency: **ORANGE COUNTY** Latitude: 33.5652267 Longitude: -117.7120979

F71 **BP SOLAR EDR Hist Auto** 1020874238 North

27470 ALICIA PKWY N/A

< 1/8 **LAGUNA NIGUEL, CA 92677**

0.102 mi.

538 ft. Site 7 of 12 in cluster F

Relative: Higher

EDR Hist Auto

Year: Name: Type: Actual:

BP SOLAR 2010 Gasoline Service Stations, NEC 287 ft.

2011 **BP SOLAR** Gasoline Service Stations, NEC 2012 **BP SOLAR** Gasoline Service Stations, NEC

F72 **WALMART #2206** RCRA-SQG 1014387118 North 27470 ALICIA PKWY **AST** CAR000205617

< 1/8 LAGUNA NIGUEL, CA 92677 0.102 mi.

CERS TANKS 538 ft. Site 8 of 12 in cluster F **HAZNET CERS**

Relative:

Higher RCRA-SQG:

Date form received by agency:06/20/2016 Actual: Facility name: WALMART #2206 287 ft. 27470 ALICIA PKWY

Facility address: LAGUNA NIGUEL, CA 92677

EPA ID: CAR000205617 Mailing address: PO BOX 8041

BENTONVILLE, AR 72712-8041

ROSE ARNOLD Contact: Contact address: PO BOX 8041

BENTONVILLE, AR 72712-8041

Contact country: US

Contact telephone: 479-277-8972

Contact email: ROSE.ARNOLD@WALMART.COM

EPA Region: 09

Classification: Small Small Quantity Generator

Description: Handler: generates more than 100 and less than 1000 kg of hazardous

CERS HAZ WASTE

Direction Distance Elevation

EDR ID Number
Site Database(s) EPA ID Number

WALMART #2206 (Continued)

1014387118

waste during any calendar month and accumulates less than 6000 kg of hazardous waste at any time; or generates 100 kg or less of hazardous waste during any calendar month, and accumulates more than 1000 kg of hazardous waste at any time

Owner/Operator Summary:

Owner/operator name: WAL-MART STORES, INC

Owner/operator address: PO BOX 8041

BENTONVILLE, AR 72712

Owner/operator country: US

479-277-8972 Owner/operator telephone: Owner/operator email: Not reported Owner/operator fax: Not reported Owner/operator extension: Not reported Private Legal status: Owner/Operator Type: Owner Owner/Op start date: 11/01/1995 Owner/Op end date: Not reported

Owner/operator name: WAL-MART STORES, INC

Owner/operator address: PO BOX 8041

Not reported

Owner/operator country: US

Owner/operator telephone: Not reported Owner/operator email: Not reported Owner/operator fax: Not reported Not reported Owner/operator extension: Legal status: Private Owner/Operator Type: Operator 11/01/1995 Owner/Op start date: Owner/Op end date: Not reported

Handler Activities Summary:

U.S. importer of hazardous waste: Mixed waste (haz. and radioactive): No Recycler of hazardous waste: No Transporter of hazardous waste: No Treater, storer or disposer of HW: No Underground injection activity: No On-site burner exemption: Nο Furnace exemption: No Used oil fuel burner: No Used oil processor: No User oil refiner: No Used oil fuel marketer to burner: No Used oil Specification marketer: No Used oil transfer facility: No Used oil transporter: No

Historical Generators:

Date form received by agency:10/28/2014

Site name: WALMART NO 2206
Classification: Small Quantity Generator

Date form received by agency:06/19/2014
Site name: WALMART #2206

Map ID MAP FINDINGS
Direction

Distance Elevation

on Site Database(s) EPA ID Number

WALMART #2206 (Continued)

1014387118

EDR ID Number

Classification: Small Quantity Generator

Date form received by agency:06/27/2011

Site name: WALMART NO 2206
Classification: Small Quantity Generator

Date form received by agency:03/03/2010

Site name: WALMART NO 2206
Classification: Small Quantity Generator

Hazardous Waste Summary:

. Waste code: 122

. Waste name: A kaline solution without metals (pH > 12.5)

Waste code: 135

. Waste name: Unspecified aqueous solution

Waste code: 141

Waste name: Off-specification, aged, or surplus inorganics

Waste code: 181

Waste name: Other inorganic solid waste

Waste code: 212

. Waste name: Oxygenated solvents (acetone, butanol, ethyl acetate, etc.)

Waste code: 213

. Waste name: Hydrocarbon solvents (benzene, hexane, Stoddard, etc.)

Waste code: 214

. Waste name: Unspecified solvent mixture

Waste code: 221

. Waste name: Waste oil and mixed oil

. Waste code: 223

. Waste name: Unspecified oil-containing waste

Waste code: 232

Waste name: Pesticides and other waste associated with pesticide production

Waste code: 281
Waste name: Adhesives

. Waste code: 291

Waste name: Latex waste

Waste code: 311

Waste name: Pharmaceutical waste

Waste code: 331

Waste name: Off-specification, aged, or surplus organics

Waste code: 343

. Waste name: Unspecified organic liquid mixture

Map ID MAP FINDINGS
Direction

Distance Elevation

Site Database(s) EPA ID Number

WALMART #2206 (Continued)

1014387118

EDR ID Number

. Waste code: 352

. Waste name: Other organic solids

. Waste code: 541

. Waste name: Photochemicals / photo processing waste

Waste code: 561

. Waste name: Detergent and soap

. Waste code: 791

Waste name: Liquids with pH < 2

Waste code: 792

Waste name: Liquids with pH < 2 with metals

. Waste code: D001

Waste name: IGNITABLE WASTE

Waste code: D002

Waste name: CORROSIVE WASTE

. Waste code: D003

. Waste name: REACTIVE WASTE

. Waste code: D004 . Waste name: ARSENIC

. Waste code: D005 . Waste name: BARIUM

Waste code: D006
Waste name: CADMIUM

Waste code: D007

Waste name: CHROMIUM

Waste code: D008
Waste name: LEAD

Waste code: D009
Waste name: MERCURY

Waste code: D010
Waste name: SELENIUM

. Waste code: D011 . Waste name: SILVER

Waste code: D016

. Waste name: 2,4-D (2,4-DICHLOROPHENOXYACETIC ACID)

. Waste code: D018
. Waste name: BENZENE

Waste code: D022

. Waste name: CHLOROFORM

Direction Distance Elevation

EDR ID Number
Site Database(s) EPA ID Number

WALMART #2206 (Continued)

1014387118

. Waste code: D024 . Waste name: M-CRESOL

. Waste code: D026 . Waste name: CRESOL

Waste code: D027

Waste name: 1,4-DICHLOROBENZENE

. Waste code: D035

. Waste name: METHYL ETHYL KETONE

Waste code: D039

Waste name: TETRACHLOROETHYLENE

Waste code: D043

Waste name: VINYL CHLORIDE

Waste code: P001

. Waste name: 2H-1-BENZOPYRAN-2-ONE, 4-HYDROXY-3-(3-OXO-1-PHENYLBUTYL)-, & SALTS,

WHEN PRESENT AT CONCENTRATIONS GREATER THAN 0.3% (OR) WARFARIN, &

SALTS, WHEN PRESENT AT CONCENTRATIONS GREATER THAN 0.3%

Waste code: P046

. Waste name: ALPHA,ALPHA-DIMETHYLPHENETHYLAMINE (OR) BENZENEETHANAMINE, ALPHA,

ALPHA-DIMETHYL-

Waste code: P075

Waste name: NICOTINE, & SALTS (OR) PYRIDINE, 3-(1-METHYL-2-PYRROLIDINYL)-,(S)-, &

SALTS

Waste code: U002

. Waste name: 2-PROPANONE (I) (OR) ACETONE (I)

. Waste code: U034

. Waste name: ACETALDEHYDE, TRICHLORO- (OR) CHLORAL

. Waste code: U035

. Waste name: BENZENEBUTANOIC ACID, 4-[BIS(2-CHLOROETHYL)AMINO]- (OR) CHLORAMBUCIL

Waste code: U058

Waste name: 2H-1,3,2-OXAZAPHOSPHORIN-2-AMINE, N,N-BIS(2-CHLOROETHYL)TETRAHYDRO-,

2-OXIDE (OR) CYCLOPHOSPHAMIDE

Waste code: U072

Waste name: BENZENE, 1,4-DICHLORO- (OR) P-DICHLOROBENZENE

Waste code: U080

. Waste name: METHANE, DICHLORO- (OR) METHYLENE CHLORIDE

Waste code: U089

. Waste name: DIETHYLSTILBESTEROL (OR) PHENOL, 4,4'-(1,2-DIETHYL-1,2-ETHENEDIYL)BIS,

(E)-

. Waste code: U112

. Waste name: ACETIC ACID, ETHYL ESTER (I) (OR) ETHYL ACETATE (I)

Direction Distance Elevation

Site EDR ID Number

EDR ID Number

EPA ID Number

WALMART #2206 (Continued)

1014387118

. Waste code: U122

. Waste name: FORMALDEHYDE

. Waste code: U129

. Waste name: CYCLOHEXANE, 1,2,3,4,5,6-HEXACHLORO-, (1ALPHA, 2ALPHA, 3BETA, 4ALPHA,

5ALPHA, 6BETA)- (OR) LINDANE

. Waste code: U132

. Waste name: HEXACHLOROPHENE (OR) PHENOL, 2,2'-METHYLENEBIS[3,4,6-TRICHLORO-

Waste code: U134

. Waste name: HYDROFLUORIC ACID (C,T) (OR) HYDROGEN FLUORIDE (C,T)

Waste code: U150

. Waste name: L-PHENYLALANINE, 4-[BIS(2-CHLOROETHYL)AMINO]- (OR) MELPHALAN

Waste code: U154

. Waste name: METHANOL (I) (OR) METHYL ALCOHOL (I)

. Waste code: U159

Waste name: 2-BUTANONE (I,T) (OR) METHYL ETHYL KETONE (MEK) (I,T)

Waste code: U165

. Waste name: NAPHTHALENE

. Waste code: U182

. Waste name: 1,3,5-TRIOXANE, 2,4,6-TRIMETHYL- (OR) PARALDEHYDE

. Waste code: U188 . Waste name: PHENOL

Waste code: U200

. Waste name: RESERPINE (OR) YOHIMBAN-16-CARBOXYLIC ACID,

11,17-DIMETHOXY-18-[(3,4,5-TRIMETHOXYBENZOYL)OXY]-, METHYL ESTER,

(3BETA, 16BETA, 17ALPHA, 18BETA, 20ALPHA)-

. Waste code: U205

Waste name: SELENIUM SULFIDE (OR) SELENIUM SULFIDE SES2 (R,T)

Waste code: U210

Waste name: ETHENE, TETRACHLORO- (OR) TETRACHLOROETHYLENE

Waste code: U248

Waste name: 2H-1-BENZOPYRAN-2-ONE, 4-HYDROXY-3-(3-OXO-1-PHENYL-BUTYL)-, & SALTS,

WHEN PRESENT AT CONCENTRATIONS OF 0.3% OR LESS (OR) WARFARIN, & SALTS,

WHEN PRESENT AT CONCENTRATIONS OF 0.3% OR LESS

Waste code: U249

. Waste name: ZINC PHOSPHIDE ZN3P2, WHEN PRESENT AT CONCENTRATIONS OF 10% OR LESS

Waste code: U279

Waste name: CARBARYL (OR) 1-NAPHTHALENOL, METHYLCARBAMATE

Waste code: U409

Waste name: CARBAMIC ACID, [1,2-PHENYLENEBIS (IMINOCARBONOTHIOYL)]BIS-, DIMETHYL

ESTER (OR) THIOPHANATE-METHYL

Direction Distance

Elevation Site Database(s) EPA ID Number

WALMART #2206 (Continued)

1014387118

EDR ID Number

. Waste code: U411

Waste name: PHENOL, 2-(1-METHYLETHOXY)-, METHYLCARBAMATE (OR) PROPOXUR

Violation Status: No violations found

AST:

 Name:
 WALMART #2206

 Address:
 27470 ALICIA PKWY

 City/Zip:
 LAGUNA NIGUEL,92677

Certified Unified Program Agencies: Not reported
Owner: Walmart Stores, Inc
Total Gallons: Not reported
CERSID: 10149055
Facility ID: Not reported
Business Name: Walmart
Phone: (949) 360-0758
Fax: Not reported

Mailing Address: 702 Southwest 8th Street

Mailing Address City: Bentonville

Mailing Address State: AR
Mailing Address Zip Code: Not reported
Operator Name: Walmart State

Operator Name: Walmart Stores, Inc Operator Phone: (479) 204-3911 Owner Phone: (479) 204-3911

Owner Mail Address: 702 Southwest 8th Street

Owner State: AR

Owner Zip Code: Not reported
Owner Country: United States

Property Owner Name: Wal-Mart Real Estate Business Trust

Property Owner Phone: (479) 204-3911
Property Owner Mailing Address: PO Box 8050
Property Owner City: Bentonville
Property Owner Stat: AR
Property Owner Zip Code: 72712
Property Owner Country: United States
EPAID: CAR000205617

CERS HAZ WASTE:

Site ID: 407210 CERS ID: 10149055

CERS Description: Hazardous Waste Generator

Violations:

 Site ID:
 407210

 Site Name:
 Walmart #2206

 Violation Date:
 09-18-2017

Citation: HSC 6.67 25270.4.5 (a) - California Health and Safety Code, Chapter

6.67, Section(s) 25270.4.5 (a)

Violation Description: Failure to complete a review and evaluation of the SPCC Plan at least

once every five years, document the completion of the review, and sign

a statement as to whether the SPCC Plan will be amended.

Violation Notes: Returned to compliance on 09/26/2017. Please review and update(date

and sign) the SPCC plan onsite within 30 days of this inspection date. Contact Howard Mayo at 714 640-7023 once the SPCC for this facility

has been reviewed and updated.

Violation Division: Orange County Environmental Health

Violation Program: APSA Violation Source: CERS

Map ID MAP FINDINGS
Direction

Distance
Elevation Site Database(s)

WALMART #2206 (Continued)

1014387118

EDR ID Number

EPA ID Number

Evaluation:

Eval General Type: Other/Unknown
Eval Date: 03-13-2017
Violations Found: No

Eval Type: Other, not routine, done by local agency

Eval Notes: Review of CERS The submittal was declined this date, please make the

following changes and resubmit within 30 days; 1. remove the waste corrosives and waste environmental hazards as they are below disclosable amounts of 55 gallons for liquids, 500 pounds for solids

and 200 cubic feet for gases

Eval Division: Orange County Environmental Health

Eval Program: HMRRP Eval Source: CERS

Eval General Type: Other/Unknown Eval Date: 03-21-2017

Violations Found: No

Eval Type: Other, not routine, done by local agency
Eval Notes: CERS Submittal accepted for 2017
Eval Division: Orange County Environmental Health

Eval Program: HMRRP Eval Source: CERS

Eval General Type: Other/Unknown
Eval Date: 04-09-2016

Violations Found: No

Eval Type: Other, not routine, done by local agency
Eval Notes: Reviewed and accepted submittal in CERS.
Eval Division: Orange County Environmental Health

Eval Program: APSA Eval Source: CERS

Eval General Type: Other/Unknown Eval Date: 06-11-2015

Violations Found: No

Eval Type: Other, not routine, done by local agency
Eval Notes: Reviewed and accepted submittal in CERS.
Eval Division: Orange County Environmental Health

Eval Program: APSA Eval Source: CERS

Eval General Type: Compliance Evaluation Inspection

Eval Date: 09-09-2014 Violations Found: No

Eval Type: Routine done by local agency

Eval Notes: Inspected perimeter of facility including the dumpster area.

Permission to inspect granted by Verna Bennett. Hazardous waste and universal waste properly stored, labeled and dated. Hazardous waste emergency response/contingency plans posted on site. Manifests for hazardous waste pickup reviewed on site. Employee training records regarding hazardous waste management kept on site and available for

review. No violations noted at this time.

Eval Division: Orange County Environmental Health

Eval Program: HW
Eval Source: CERS

Eval General Type: Other/Unknown

Map ID MAP FINDINGS
Direction

Distance Elevation Site

n Site Database(s) EPA ID Number

WALMART #2206 (Continued)

1014387118

EDR ID Number

Eval Date: 03-19-2016

Violations Found: No

Eval Type: Other, not routine, done by local agency

Eval Notes: File purge

Eval Division: Orange County Environmental Health

Eval Program: HW Eval Source: CERS

Eval General Type: Compliance Evaluation Inspection

Eval Date: 07-23-2013

Violations Found: No

Eval Type: Routine done by local agency

Eval Notes: On site for an APST inspection. SPCC plan kept on site and available

for review. Plan PE stamped 8-29-11. Plan signed and dated by stored manager (Leo Dennis) on 7-4-13. Number of qualifying tanks on site reflective of the SPCC plan. Monthly inspection reports kept on site and available for review. Employee training provided annually. Training records available for review. No violations noted at this

time

Eval Division: Orange County Environmental Health

Eval Program: APSA Eval Source: CERS

Eval General Type: Compliance Evaluation Inspection

Eval Date: 09-18-2017

Violations Found: No

Eval Type: Routine done by local agency

Eval Notes: The purpose of this visit is to conduct a routine Hazardous Materials

Disclosure inspection. Met with John Thorson. During the inspection the following was observed: Reviewed list of chemicals stored onsite and online. Reviewed training records onsite and online. The facility representative onsite stated that staff are trained at least yearly on emergency response procedures and hazardous waste management. The operator is also aware that new staff must be trained on emergency response within six months of employment and then yearly after that. Reviewed Business Emergency Plan / Plot Plan online. Completely reviewed and approved online CUPA form submittal on California Environmental Reporting System (CERS) The details of this report were discussed with John Thorson. A copy of this report will be mailed to

the facility.

Eval Division: Orange County Environmental Health

Eval Program: HMRRP Eval Source: CERS

Eval General Type: Other/Unknown Eval Date: 04-09-2016

Violations Found: No

Eval Type: Other, not routine, done by local agency
Eval Notes: Reviewed and accepted submittal in CERS.
Eval Division: Orange County Environmental Health

Eval Program: HMRRP Eval Source: CERS

Eval General Type: Other/Unknown
Eval Date: 06-11-2015

Violations Found: No

Eval Type: Other, not routine, done by local agency

Direction Distance

Elevation Site Database(s) EPA ID Number

WALMART #2206 (Continued)

1014387118

EDR ID Number

Eval Notes: Reviewed and accepted submittal in CERS. Eval Division: Orange County Environmental Health

Eval Program: HMRRP Eval Source: CERS

Eval General Type: Compliance Evaluation Inspection

Eval Date: 07-23-2013

Violations Found: No

Eval Type: Routine done by local agency

Eval Notes: Inspected perimeter of facility including the dumpster area. Toured

building with Linda Palmer. Permission to inspect and take necessary photos was granted by Linda Palmer. Confirmed listed business owner. Hazardous waste properly stored, labeled and dated. Hazardous waste storage area inspection check lists posted on site Employee training records available for review. Documentation for hazardous waste pickup and universal waste handling reviewed on site. Hazardous waste emergency response plan kept on site and available for review. No

violations noted at this time.

Eval Division: Orange County Environmental Health

Eval Program: HW
Eval Source: CERS

Eval General Type: Other/Unknown Eval Date: 08-08-2017

Violations Found: No

Eval Type: Other, not routine, done by local agency

Eval Notes: Review of CERS facility info. Updated/submitted RUR for change of

billing address.

Eval Division: Orange County Environmental Health

Eval Program: HMRRP Eval Source: CERS

Eval General Type: Other/Unknown
Eval Date: 08-13-2013

Violations Found: No

Eval Type: Other, not routine, done by local agency

Eval Notes: I received call from Vanessa of Shaw Environmental regarding the

annual fee. The "visually monitored basement tank" (VMBT) fee was not included and she wanted to make sure that they do not have to comply with VMBT regulations. I explained that the aboveground tanks are now in the APST program and that the regulation pertaining to APST such as

SPCC plan must be complied with.

Eval Division: Orange County Environmental Health

Eval Program: APSA Eval Source: CERS

Eval General Type: Other/Unknown Eval Date: 09-08-2014

Violations Found: No

Eval Type: Other, not routine, done by local agency

Eval Notes: Declined chemical inventory in CERS. Reviewed disclosure for the

hazardous material inventory and site map. Please address the the following regarding for the hazardous material inventory: Maximum

daily amount listed for helium is 976 cubic feet. Reporting

requirement for helium is 1000 cubic feet. Cooking oil is not required for disclosure. Delete this from the submittal. It also appears that listings for waste flammable liquids & solids, waste oxidizing solids

Map ID MAP FINDINGS
Direction

Distance EDR ID Number Elevation Site EDR ID Number Database(s) EPA ID Number

WALMART #2206 (Continued)

1014387118

and both pharmaceutical wastes are below the maximum daily amounts required for disclosure. If the maximum daily amounts stored on site are less than 55 gallons or 500 pounds, delete them from the disclosure. * Resubmit after modifications have been made.

Eval Division: Orange County Environmental Health

Eval Program: HMRRP Eval Source: CERS

Eval General Type: Other/Unknown Eval Date: 09-08-2014

Violations Found: No

Eval Type: Other, not routine, done by local agency

Eval Notes: Reviewed and accepted APST submittal in CERS. SPCC 5 year review.

Signed and dated on 8-29-11. PE stamped on plan.

Eval Division: Orange County Environmental Health

Eval Program: APSA Eval Source: CERS

Eval General Type: Other/Unknown
Eval Date: 09-15-2014
Violations Found: No

Eval Type: Other, not routine, done by local agency

Eval Notes: Updated waste stream page

Eval Division: Orange County Environmental Health

Eval Program: HW
Eval Source: CERS

Eval General Type: Compliance Evaluation Inspection

Eval Date: 09-18-2017 Violations Found: Yes

Eval Type: Routine done by local agency

Eval Notes: Onsite to conduct a routine aboveground storage tank inspection. Met

with John Thorson. Spill Prevention Control and Countermeasure Plan (SPCC) prepared and implemented onsite. Periodic inspections per the SPCC are being conducted. Appropriate secondary containment or diversionary structures are in place. The details of this report were discussed with John Thorson. A copy of this report will be mailed to

the facility.

Eval Division: Orange County Environmental Health

Eval Program: APSA Eval Source: CERS

Eval General Type: Compliance Evaluation Inspection

Eval Date: 09-09-2014 Violations Found: No

Eval Type: Routine done by local agency

Eval Notes: On site for a routine aboveground storage tank inspection. SPCC plan

was submitted in CERS. Plan was previously reviewed and accepted. The SPCC plan is currently being implemented. Tank inspections are being performed weekly. Inspection logs posted on tanks. Annual SPCC training records for oil handling personnel kept on site and available

for review. No violations noted at this time.

Eval Division: Orange County Environmental Health

Eval Program: APSA Eval Source: CERS

Eval General Type: Compliance Evaluation Inspection

Map ID MAP FINDINGS Direction

Distance **EDR ID Number** Elevation Site **EPA ID Number** Database(s)

WALMART #2206 (Continued)

1014387118

Eval Date: 09-09-2014

Violations Found: No

Eval Type: Routine done by local agency

Eval Notes: On site for a routine hazardous materials inspection. Hazardous

materials disclosure submittal was reviewed in CERS. Emergency plan was reviewed and approved. Employee training records kept on site and available for review. Chemicals listed on the disclosure were located as per the site map. No additional chemicals were noted (on site) that needed to be included on the disclosure. * The helium tank (noted on the site map) in the McDonalds store has been removed. Delete this

from the site map on the next site map submittal.

Eval Division: Orange County Environmental Health

Eval Program: **HMRRP** Eval Source: **CERS**

Eval General Type: Compliance Evaluation Inspection

09-18-2017 Fval Date:

Violations Found: No

Eval Type: Routine done by local agency

Eval Notes: Onsite to conduct a routine hazardous waste inspection. Met with John

Thorson. Inspected used oil, drained used oil/fuel filters, waste antifreeze, product breakages/returns(toxics, reactives, ignitables, corrosives). Drums were provided with a lid, stored in a secure manner

and appear to be in good condition. The operator completes a

maintenance inspection on the drums on a weekly basis. A Hazardous Waste label was noted on all drums with the required identification. Municipal dumpster area does not appear to contain any hazardous waste. Perimeter of facility inspected - did not observe any water runoff or staining at this time. Hazardous Waste Emergency Response plan was available for review. Manifests and bills of lading for all hazardous waste streams were reviewed today. Ensure all hazardous waste manifests/disposal documents are maintained on site for at least three years from the date of transport and are available for review

during normal business [Truncated]

Eval Division: Orange County Environmental Health

HW Eval Program: **CERS** Eval Source:

Eval General Type: Other/Unknown Eval Date: 09-26-2017

Violations Found: No

Eval Type: Other, not routine, done by local agency

Eval Notes: Received an email copy of the Spill Prevention Control and

Countermeasure (SPCC) for Walmart, 2206 in Laguna Niguel. The

violation for no SPCC has been abated. Thank you.

Eval Division: Orange County Environmental Health

Eval Program: **APSA Eval Source: CERS**

Coordinates:

407210 Site ID: Facility Name: Walmart #2206

Env Int Type Code: **APSA** Program ID: 10149055 Coord Name: Not reported

Ref Point Type Desc: Center of a facility or station.

Latitude: 33.564120

MAP FINDINGS Map ID

Direction Distance

EDR ID Number Elevation Site Database(s) **EPA ID Number**

WALMART #2206 (Continued)

1014387118

Longitude: -117.714270

Affiliation:

Affiliation Type Desc: Identification Signer **Entity Name: Brian Mahoney**

Entity Title: Sr. Mgr. Environmental Health & Safety Compliance

Affiliation Address: Not reported Affiliation City: Not reported Affiliation State: Not reported Affiliation Country: Not reported Not reported Affiliation Zip: Affiliation Phone: Not reported

Affiliation Type Desc: **CUPA** District

Entity Name: Orange County Env Health

Entity Title: Not reported

Affiliation Address: 1241 East Dyer RoadSuite 120

Affiliation City: Santa Ana Affiliation State: CA

Not reported Affiliation Country: Affiliation Zip: 92705-5611 Affiliation Phone: (714) 433-6000

Affiliation Type Desc: **Document Preparer**

Entity Name: Aptim Environmental & Infrastructure, Inc.

Entity Title: Not reported Not reported Affiliation Address: Affiliation City: Not reported Not reported Affiliation State: Affiliation Country: Not reported Affiliation Zip: Not reported Affiliation Phone: Not reported

Affiliation Type Desc: **Environmental Contact**

Entity Name: Brian Mahoney, Sr. Mgr. Environmental Health & Safety Compliance

Entity Title: Not reported

702 Southwest 8th Street Affiliation Address:

Affiliation City: Bentonville Affiliation State: AR

Affiliation Country: Not reported 72716-0500 Affiliation Zip: Affiliation Phone: Not reported

Affiliation Type Desc: **Facility Mailing Address** Entity Name: Mailing Address Entity Title: Not reported

702 Southwest 8th Street Affiliation Address:

Affiliation City: Bentonville Affiliation State: AR

Affiliation Country: Not reported Affiliation Zip: 72716-0500 Affiliation Phone: Not reported

Legal Owner Affiliation Type Desc: **Entity Name:** Walmart Inc. Entity Title: Not reported

702 Southwest 8th Street Affiliation Address:

Direction Distance Elevation

ce EDR ID Number on Site Database(s) EPA ID Number

WALMART #2206 (Continued)

1014387118

Affiliation City: Bentonville
Affiliation State: AR

Affiliation Country: United States
Affiliation Zip: 72716-0500
Affiliation Phone: (479) 204-3911

Affiliation Type Desc: Operator **Entity Name:** Walmart Inc. Entity Title: Not reported Affiliation Address: Not reported Affiliation City: Not reported Affiliation State: Not reported Affiliation Country: Not reported Affiliation Zip: Not reported Affiliation Phone: (479) 204-3911

Affiliation Type Desc: Parent Corporation

Entity Name: Walmart Entity Title: Not reported Affiliation Address: Not reported Affiliation City: Not reported Affiliation State: Not reported Affiliation Country: Not reported Affiliation Zip: Not reported Affiliation Phone: Not reported

Affiliation Type Desc: Property Owner

Entity Name: Wal-Mart Real Estate Business Trust

Entity Title: Not reported
Affiliation Address: PO Box 8050
Affiliation City: Bentonville
Affiliation State: AR

Affiliation Country: United States
Affiliation Zip: 72712

Affiliation Phone: (479) 204-3911

CERS TANKS:

Name: WALMART #2206 Address: 27470 ALICIA PKWY

City, State, Zip: LAGUNA NIGUEL, CA 92677

Site ID: 407210 CERS ID: 10149055

CERS Description: Aboveground Petroleum Storage

Violations:

 Site ID:
 407210

 Site Name:
 Walmart #2206

 Violation Date:
 09-18-2017

Citation: HSC 6.67 25270.4.5 (a) - California Health and Safety Code, Chapter

6.67, Section(s) 25270.4.5 (a)

Violation Description: Failure to complete a review and evaluation of the SPCC Plan at least

once every five years, document the completion of the review, and sign

a statement as to whether the SPCC Plan will be amended.

Violation Notes: Returned to compliance on 09/26/2017. Please review and update(date

and sign) the SPCC plan onsite within 30 days of this inspection date. Contact Howard Mayo at 714 640-7023 once the SPCC for this facility

Direction Distance

EDR ID Number Elevation Site **EPA ID Number** Database(s)

WALMART #2206 (Continued)

1014387118

has been reviewed and updated.

Violation Division: Orange County Environmental Health

Violation Program: **APSA** Violation Source: CERS

Evaluation:

Eval General Type: Other/Unknown Eval Date: 03-13-2017

Violations Found: No

Eval Type: Other, not routine, done by local agency

Eval Notes: Review of CERS The submittal was declined this date, please make the

following changes and resubmit within 30 days; 1. remove the waste corrosives and waste environmental hazards as they are below disclosable amounts of 55 gallons for liquids, 500 pounds for solids

and 200 cubic feet for gases

Eval Division: Orange County Environmental Health

Eval Program: HMRRP Eval Source: **CERS**

Eval General Type: Other/Unknown 03-21-2017 Eval Date:

Violations Found: No

Eval Type: Other, not routine, done by local agency **Eval Notes:** CERS Submittal accepted for 2017 Orange County Environmental Health **Eval Division:**

Eval Program: HMRRP CERS Eval Source:

Eval General Type: Other/Unknown 04-09-2016 Eval Date:

Violations Found:

Eval Type: Other, not routine, done by local agency **Eval Notes:** Reviewed and accepted submittal in CERS. **Eval Division:** Orange County Environmental Health

APSA Eval Program: **CERS** Eval Source:

Eval General Type: Other/Unknown Eval Date: 06-11-2015

Violations Found: No

Eval Type: Other, not routine, done by local agency **Eval Notes:** Reviewed and accepted submittal in CERS. **Eval Division:** Orange County Environmental Health

Eval Program: APSA **CERS** Eval Source:

Eval General Type: Compliance Evaluation Inspection

09-09-2014 Eval Date: Violations Found: No

Eval Type: Routine done by local agency

Eval Notes: Inspected perimeter of facility including the dumpster area.

Permission to inspect granted by Verna Bennett. Hazardous waste and universal waste properly stored, labeled and dated. Hazardous waste emergency response/contingency plans posted on site. Manifests for hazardous waste pickup reviewed on site. Employee training records regarding hazardous waste management kept on site and available for

review. No violations noted at this time.

Direction Distance

EDR ID Number Elevation Site **EPA ID Number** Database(s)

WALMART #2206 (Continued)

1014387118

Eval Division: Orange County Environmental Health

HW Eval Program: Eval Source: **CERS**

Eval General Type: Other/Unknown Eval Date: 03-19-2016

Violations Found: No

Eval Type: Other, not routine, done by local agency

Eval Notes: File purge

Eval Division: Orange County Environmental Health

Eval Program: HW Eval Source: **CERS**

Eval General Type: Compliance Evaluation Inspection

Eval Date: 07-23-2013

Violations Found: No

Eval Type: Routine done by local agency

Eval Notes: On site for an APST inspection. SPCC plan kept on site and available

> for review. Plan PE stamped 8-29-11. Plan signed and dated by stored manager (Leo Dennis) on 7-4-13. Number of qualifying tanks on site reflective of the SPCC plan. Monthly inspection reports kept on site and available for review. Employee training provided annually. Training records available for review. No violations noted at this

Eval Division: Orange County Environmental Health

Eval Program: **APSA** Eval Source: **CERS**

Eval General Type: Compliance Evaluation Inspection

09-18-2017 Eval Date: Violations Found: No

Eval Type: Routine done by local agency

Eval Notes: The purpose of this visit is to conduct a routine Hazardous Materials

> Disclosure inspection. Met with John Thorson. During the inspection the following was observed: Reviewed list of chemicals stored onsite and online. Reviewed training records onsite and online. The facility representative onsite stated that staff are trained at least yearly on emergency response procedures and hazardous waste management. The operator is also aware that new staff must be trained on emergency response within six months of employment and then yearly after that. Reviewed Business Emergency Plan / Plot Plan online. Completely reviewed and approved online CUPA form submittal on California Environmental Reporting System (CERS) The details of this report were discussed with John Thorson. A copy of this report will be mailed to

the facility.

Eval Division: Orange County Environmental Health

Eval Program: **HMRRP** Eval Source: **CERS**

Other/Unknown Eval General Type: Eval Date: 04-09-2016

Violations Found:

Eval Type: Other, not routine, done by local agency **Eval Notes:** Reviewed and accepted submittal in CERS. **Eval Division:** Orange County Environmental Health

HMRRP Eval Program: Eval Source: **CERS**

Distance EDR ID Number Elevation Site EDR ID Number Database(s) EPA ID Number

WALMART #2206 (Continued)

1014387118

Eval General Type: Other/Unknown Eval Date: 06-11-2015

Violations Found: No

Eval Type: Other, not routine, done by local agency
Eval Notes: Reviewed and accepted submittal in CERS.
Eval Division: Orange County Environmental Health

Eval Program: HMRRP Eval Source: CERS

Eval General Type: Compliance Evaluation Inspection

Eval Date: 07-23-2013

Violations Found: No

Eval Type: Routine done by local agency

Eval Notes: Inspected perimeter of facility including the dumpster area. Toured

building with Linda Palmer. Permission to inspect and take necessary photos was granted by Linda Palmer. Confirmed listed business owner. Hazardous waste properly stored, labeled and dated. Hazardous waste storage area inspection check lists posted on site Employee training records available for review. Documentation for hazardous waste pickup and universal waste handling reviewed on site. Hazardous waste emergency response plan kept on site and available for review. No

violations noted at this time.

Eval Division: Orange County Environmental Health

Eval Program: HW
Eval Source: CERS

Eval General Type: Other/Unknown Eval Date: 08-08-2017

Violations Found: No

Eval Type: Other, not routine, done by local agency

Eval Notes: Review of CERS facility info. Updated/submitted RUR for change of

billing address.

Eval Division: Orange County Environmental Health

Eval Program: HMRRP Eval Source: CERS

Eval General Type: Other/Unknown
Eval Date: 08-13-2013

Violations Found: No

Eval Type: Other, not routine, done by local agency

Eval Notes: I received call from Vanessa of Shaw Environmental regarding the

annual fee. The "visually monitored basement tank" (VMBT) fee was not included and she wanted to make sure that they do not have to comply with VMBT regulations. I explained that the aboveground tanks are now in the APST program and that the regulation pertaining to APST such as

SPCC plan must be complied with.

Eval Division: Orange County Environmental Health

Eval Program: APSA Eval Source: CERS

Eval General Type: Other/Unknown Eval Date: 09-08-2014

Violations Found: No

Eval Type: Other, not routine, done by local agency

Eval Notes: Declined chemical inventory in CERS. Reviewed disclosure for the

hazardous material inventory and site map. Please address the the following regarding for the hazardous material inventory: Maximum

Distance

EDR ID Number Elevation Site **EPA ID Number** Database(s)

WALMART #2206 (Continued)

1014387118

daily amount listed for helium is 976 cubic feet. Reporting

requirement for helium is 1000 cubic feet. Cooking oil is not required for disclosure. Delete this from the submittal. It also appears that listings for waste flammable liquids & solids, waste oxidizing solids and both pharmaceutical wastes are below the maximum daily amounts required for disclosure. If the maximum daily amounts stored on site are less than 55 gallons or 500 pounds, delete them from the disclosure. * Resubmit after modifications have been made.

Eval Division: Orange County Environmental Health

Eval Program: **HMRRP** Eval Source: **CERS**

Eval General Type: Other/Unknown Eval Date: 09-08-2014

Violations Found:

Eval Type: Other, not routine, done by local agency

Eval Notes: Reviewed and accepted APST submittal in CERS. SPCC 5 year review.

Signed and dated on 8-29-11. PE stamped on plan.

Eval Division: Orange County Environmental Health

Eval Program: **APSA** Eval Source: **CERS**

Eval General Type: Other/Unknown Eval Date: 09-15-2014

Violations Found: No

Eval Type: Other, not routine, done by local agency

Eval Notes: Updated waste stream page **Eval Division:** Orange County Environmental Health

Eval Program: HW Eval Source: **CERS**

Eval General Type: Compliance Evaluation Inspection

Eval Date: 09-18-2017 Violations Found: Yes

Eval Type: Routine done by local agency

Onsite to conduct a routine aboveground storage tank inspection. Met **Eval Notes:**

with John Thorson. Spill Prevention Control and Countermeasure Plan (SPCC) prepared and implemented onsite. Periodic inspections per the SPCC are being conducted. Appropriate secondary containment or diversionary structures are in place. The details of this report were discussed with John Thorson. A copy of this report will be mailed to

the facility.

Eval Division: Orange County Environmental Health

Eval Program: APSA Eval Source: **CERS**

Eval General Type: Compliance Evaluation Inspection

Eval Date: 09-09-2014

Violations Found: No

Eval Type: Routine done by local agency

Eval Notes: On site for a routine aboveground storage tank inspection. SPCC plan

was submitted in CERS. Plan was previously reviewed and accepted. The SPCC plan is currently being implemented. Tank inspections are being performed weekly. Inspection logs posted on tanks. Annual SPCC training records for oil handling personnel kept on site and available

for review. No violations noted at this time.

Eval Division: Orange County Environmental Health

Distance EDR ID Number Elevation Site EDR ID Number Database(s) EPA ID Number

WALMART #2206 (Continued)

1014387118

Eval Program: APSA Eval Source: CERS

Eval General Type: Compliance Evaluation Inspection

Eval Date: 09-09-2014

Violations Found: No

Eval Type: Routine done by local agency

Eval Notes: On site for a routine hazardous materials inspection. Hazardous

materials disclosure submittal was reviewed in CERS. Emergency plan was reviewed and approved. Employee training records kept on site and available for review. Chemicals listed on the disclosure were located as per the site map. No additional chemicals were noted (on site) that needed to be included on the disclosure. * The helium tank (noted on the site map) in the McDonalds store has been removed. Delete this

from the site map on the next site map submittal.

Eval Division: Orange County Environmental Health

Eval Program: HMRRP Eval Source: CERS

Eval General Type: Compliance Evaluation Inspection

Eval Date: 09-18-2017

Violations Found: No

Eval Type: Routine done by local agency

Eval Notes: Onsite to conduct a routine hazardous waste inspection. Met with John

Thorson. Inspected used oil, drained used oil/fuel filters, waste antifreeze, product breakages/returns(toxics, reactives, ignitables, corrosives). Drums were provided with a lid, stored in a secure manner and appear to be in good condition. The operator completes a maintenance inspection on the drums on a weekly basis. A Hazardous Waste label was noted on all drums with the required identification. Municipal dumpster area does not appear to contain any hazardous waste. Perimeter of facility inspected - did not observe any water runoff or staining at this time. Hazardous Waste Emergency Response plan was available for review. Manifests and bills of lading for all hazardous waste streams were reviewed today. Ensure all hazardous waste manifests/disposal documents are maintained on site for at least

three years from the date of transport and are available for review during normal business [Truncated]

Eval Division: Orange County Environmental Health
Eval Program: HW

CERS

Eval Source: CERS

Eval General Type: Other/Unknown Eval Date: 09-26-2017

Violations Found: No

Eval Type: Other, not routine, done by local agency

Eval Notes: Received an email copy of the Spill Prevention Control and

Countermeasure (SPCC) for Walmart, 2206 in Laguna Niguel. The

violation for no SPCC has been abated. Thank you.

Eval Division: Orange County Environmental Health

Eval Program: APSA Eval Source: CERS

Coordinates:

Site ID: 407210 Facility Name: Walmart #2206

Env Int Type Code: APSA

Direction Distance

Elevation Site Database(s) EPA ID Number

WALMART #2206 (Continued)

1014387118

EDR ID Number

Program ID: 10149055 Coord Name: Not reported

Ref Point Type Desc: Center of a facility or station.

Latitude: 33.564120 Longitude: -117.714270

Affiliation:

Affiliation Type Desc: Identification Signer Entity Name: Brian Mahoney

Entity Title: Sr. Mgr. Environmental Health & Safety Compliance

Affiliation Address: Not reported
Affiliation City: Not reported
Affiliation State: Not reported
Affiliation Country: Not reported
Affiliation Zip: Not reported
Affiliation Phone: Not reported

Affiliation Type Desc: CUPA District

Entity Name: Orange County Env Health

Entity Title: Not reported

Affiliation Address: 1241 East Dyer RoadSuite 120

Affiliation City: Santa Ana Affiliation State: CA

Affiliation Country: Not reported
Affiliation Zip: 92705-5611
Affiliation Phone: (714) 433-6000

Affiliation Type Desc: Document Preparer

Entity Name: Aptim Environmental & Infrastructure, Inc.

Entity Title: Not reported
Affiliation Address: Not reported
Affiliation City: Not reported
Affiliation State: Not reported
Affiliation Country: Not reported
Affiliation Zip: Not reported
Affiliation Phone: Not reported

Affiliation Type Desc: Environmental Contact

Entity Name: Brian Mahoney, Sr. Mgr. Environmental Health & Safety Compliance

Entity Title: Not reported

Affiliation Address: 702 Southwest 8th Street

Affiliation City: Bentonville Affiliation State: AR

Affiliation Country: Not reported Affiliation Zip: 72716-0500 Affiliation Phone: Not reported

Affiliation Type Desc: Facility Mailing Address
Entity Name: Mailing Address

Entity Name: Mailing Address
Entity Title: Not reported

Affiliation Address: 702 Southwest 8th Street

Affiliation City: Bentonville
Affiliation State: AR

Affiliation Country: Not reported Affiliation Zip: 72716-0500 Affiliation Phone: Not reported

Direction Distance Elevation

n Site Database(s) EPA ID Number

WALMART #2206 (Continued)

1014387118

EDR ID Number

Affiliation Type Desc:
Entity Name:
Entity Title:
Legal Owner
Walmart Inc.
Not reported

Affiliation Address: 702 Southwest 8th Street

Affiliation City: Bentonville
Affiliation State: AR

Affiliation Country: United States
Affiliation Zip: 72716-0500
Affiliation Phone: (479) 204-3911

Affiliation Type Desc: Operator Entity Name: Walmart Inc. Entity Title: Not reported Affiliation Address: Not reported Affiliation City: Not reported Affiliation State: Not reported Affiliation Country: Not reported Affiliation Zip: Not reported Affiliation Phone: (479) 204-3911

Affiliation Type Desc: Parent Corporation

Entity Name: Walmart Entity Title: Not reported Affiliation Address: Not reported Affiliation City: Not reported Affiliation State: Not reported Affiliation Country: Not reported Affiliation Zip: Not reported Affiliation Phone: Not reported

Affiliation Type Desc: Property Owner

Entity Name: Wal-Mart Real Estate Business Trust

Entity Title: Not reported
Affiliation Address: PO Box 8050
Affiliation City: Bentonville
Affiliation State: AR

Affiliation Country: United States
Affiliation Zip: 72712

Affiliation Phone: (479) 204-3911

HAZNET:

Name: WALMART #2206 Address: 27470 ALICIA PKWY

City, State, Zip: LAGUNA NIGUEL, CA 926770000

Year: 2017

GEPAID: CAR000205617
Contact: ROSE ARNOLD
Telephone: 4792778972
Mailing Name: Not reported
Mailing Address: P.O. BOX 8041

Mailing City, St, Zip: BENTONVILLE, AR 727128041

Gen County: Orange
TSD EPA ID: INR000110197
TSD County: Not reported
Tons: 0.001

CA Waste Code: 311-Pharmaceutical waste

Direction Distance

EDR ID Number Elevation Site **EPA ID Number** Database(s)

WALMART #2206 (Continued)

1014387118

Method: H141-Storage, Bulking, And/Or Transfer Off Site--No Treatment/Reovery

(H010-H129) Or (H131-H135)

Facility County: Orange

Name: WALMART #2206 Address: 27470 ALICIA PKWY

City, State, Zip: LAGUNA NIGUEL, CA 926770000

2017 Year:

GEPAID: CAR000205617 Contact: **ROSE ARNOLD** 4792778972 Telephone: Not reported Mailing Name: P.O. BOX 8041 Mailing Address:

Mailing City, St, Zip: BENTONVILLE, AR 727128041

Gen County: Orange TSD EPA ID: CAD008364432 TSD County: Los Angeles 0.0055 Tons:

CA Waste Code: 311-Pharmaceutical waste

H141-Storage, Bulking, And/Or Transfer Off Site--No Treatment/Reovery Method:

(H010-H129) Or (H131-H135)

Facility County: Orange

Name: WALMART #2206 Address: 27470 ALICIA PKWY

LAGUNA NIGUEL, CA 926770000 City,State,Zip:

Year: 2017

GEPAID: CAR000205617 Contact: **ROSE ARNOLD** 4792778972 Telephone: Mailing Name: Not reported Mailing Address: P.O. BOX 8041

Mailing City, St, Zip: BENTONVILLE, AR 727128041

Gen County: Orange NVD980895338 TSD EPA ID:

TSD County: 99 0.0075 Tons:

CA Waste Code: 232-Pesticides and other waste associated with pesticide production Method: H141-Storage, Bulking, And/Or Transfer Off Site--No Treatment/Reovery

(H010-H129) Or (H131-H135)

Facility County: Orange

Name: WALMART #2206 27470 ALICIA PKWY Address:

City, State, Zip: LAGUNA NIGUEL, CA 926770000

Year: 2017

GEPAID: CAR000205617 Contact: **ROSE ARNOLD** Telephone: 4792778972 Mailing Name: Not reported Mailing Address: P.O. BOX 8041

Mailing City, St, Zip: BENTONVILLE, AR 727128041

Gen County: Orange CAD980884183 TSD EPA ID: TSD County: Sacramento Tons: 0.0005

CA Waste Code: 141-Off-specification, aged or surplus inorganics

Direction Distance

EDR ID Number Elevation Site **EPA ID Number** Database(s)

WALMART #2206 (Continued)

1014387118

Method: H141-Storage, Bulking, And/Or Transfer Off Site--No Treatment/Reovery

(H010-H129) Or (H131-H135)

Facility County: Orange

Name: WALMART #2206 Address: 27470 ALICIA PKWY

City, State, Zip: LAGUNA NIGUEL, CA 926770000

2017 Year.

GEPAID: CAR000205617 Contact: **ROSE ARNOLD** 4792778972 Telephone: Mailing Name: Not reported P.O. BOX 8041 Mailing Address:

Mailing City, St, Zip: BENTONVILLE, AR 727128041

Gen County: Orange CAD008364432 TSD EPA ID: TSD County: Los Angeles 0.5215 Tons:

CA Waste Code: 352-Other organic solids

H141-Storage, Bulking, And/Or Transfer Off Site--No Treatment/Reovery Method:

(H010-H129) Or (H131-H135)

Facility County: Orange

> Click this hyperlink while viewing on your computer to access 221 additional CA_HAZNET: record(s) in the EDR Site Report.

CERS:

Name: WALMART #2206 Address: 27470 ALICIA PKWY LAGUNA NIGUEL, CA 92677 City,State,Zip:

Site ID: 407210 CERS ID: 10149055

CERS Description: Chemical Storage Facilities

Violations:

Site ID: 407210 Site Name: Walmart #2206 Violation Date: 09-18-2017

HSC 6.67 25270.4.5 (a) - California Health and Safety Code, Chapter Citation:

6.67, Section(s) 25270.4.5 (a)

Violation Description: Failure to complete a review and evaluation of the SPCC Plan at least

once every five years, document the completion of the review, and sign

a statement as to whether the SPCC Plan will be amended.

Violation Notes: Returned to compliance on 09/26/2017. Please review and update(date

and sign) the SPCC plan onsite within 30 days of this inspection date. Contact Howard Mayo at 714 640-7023 once the SPCC for this facility

has been reviewed and updated.

Violation Division: Orange County Environmental Health

Violation Program: **APSA** Violation Source: **CERS**

Evaluation:

Other/Unknown Eval General Type: 03-13-2017 Eval Date:

Violations Found: No

Eval Type: Other, not routine, done by local agency

Eval Notes: Review of CERS The submittal was declined this date, please make the

Distance EDR ID Number
Elevation Site EDR ID Number
Database(s) EPA ID Number

WALMART #2206 (Continued)

1014387118

following changes and resubmit within 30 days; 1. remove the waste corrosives and waste environmental hazards as they are below disclosable amounts of 55 gallons for liquids, 500 pounds for solids

and 200 cubic feet for gases

Eval Division: Orange County Environmental Health

Eval Program: HMRRP Eval Source: CERS

Eval General Type: Other/Unknown Eval Date: 03-21-2017

Violations Found: No

Eval Type: Other, not routine, done by local agency
Eval Notes: CERS Submittal accepted for 2017
Eval Division: Orange County Environmental Health

Eval Program: HMRRP Eval Source: CERS

Eval General Type: Other/Unknown Eval Date: 04-09-2016

Violations Found: No

Eval Type: Other, not routine, done by local agency
Eval Notes: Reviewed and accepted submittal in CERS.
Eval Division: Orange County Environmental Health

Eval Program: APSA Eval Source: CERS

Eval General Type: Other/Unknown Eval Date: 06-11-2015

Violations Found: No

Eval Type: Other, not routine, done by local agency
Eval Notes: Reviewed and accepted submittal in CERS.
Eval Division: Orange County Environmental Health

Eval Program: APSA Eval Source: CERS

Eval General Type: Compliance Evaluation Inspection

Eval Date: 09-09-2014 Violations Found: No

Eval Type: Routine done by local agency

Eval Notes: Inspected perimeter of facility including the dumpster area.

Permission to inspect granted by Verna Bennett. Hazardous waste and universal waste properly stored, labeled and dated. Hazardous waste emergency response/contingency plans posted on site. Manifests for hazardous waste pickup reviewed on site. Employee training records regarding hazardous waste management kept on site and available for

review. No violations noted at this time.
Orange County Environmental Health

Eval Program: HW
Eval Source: CERS

Eval Division:

Eval General Type: Other/Unknown Eval Date: 03-19-2016

Violations Found: No

Eval Type: Other, not routine, done by local agency

Eval Notes: File purge

Eval Division: Orange County Environmental Health

Eval Program: HW

Distance EDR ID Number
Elevation Site EPA ID Number

WALMART #2206 (Continued)

1014387118

Eval Source: CERS

Eval General Type: Compliance Evaluation Inspection

Eval Date: 07-23-2013 Violations Found: No

Eval Type: Routine done by local agency

Eval Notes: On site for an APST inspection. SPCC plan kept on site and available

for review. Plan PE stamped 8-29-11. Plan signed and dated by stored manager (Leo Dennis) on 7-4-13. Number of qualifying tanks on site reflective of the SPCC plan. Monthly inspection reports kept on site and available for review. Employee training provided annually. Training records available for review. No violations noted at this

time

Eval Division: Orange County Environmental Health

Eval Program: APSA Eval Source: CERS

Eval General Type: Compliance Evaluation Inspection

Eval Date: 09-18-2017

Violations Found: No

Eval Type: Routine done by local agency

Eval Notes: The purpose of this visit is to conduct a routine Hazardous Materials

Disclosure inspection. Met with John Thorson. During the inspection the following was observed: Reviewed list of chemicals stored onsite and online. Reviewed training records onsite and online. The facility representative onsite stated that staff are trained at least yearly on emergency response procedures and hazardous waste management. The operator is also aware that new staff must be trained on emergency response within six months of employment and then yearly after that. Reviewed Business Emergency Plan / Plot Plan online. Completely

reviewed and approved online CUPA form submittal on California Environmental Reporting System (CERS) The details of this report were discussed with John Thorson. A copy of this report will be mailed to

the facility.

Eval Division: Orange County Environmental Health

Eval Program: HMRRP Eval Source: CERS

Eval General Type: Other/Unknown Eval Date: 04-09-2016

Violations Found: No

Eval Type: Other, not routine, done by local agency
Eval Notes: Reviewed and accepted submittal in CERS.
Eval Division: Orange County Environmental Health

Eval Program: HMRRP Eval Source: CERS

Eval General Type: Other/Unknown
Eval Date: 06-11-2015

Violations Found: No

Eval Type: Other, not routine, done by local agency
Eval Notes: Reviewed and accepted submittal in CERS.
Eval Division: Orange County Environmental Health

Eval Program: HMRRP Eval Source: CERS

Eval General Type: Compliance Evaluation Inspection

Distance EDR ID Number Elevation Site EDR ID Number Database(s) EPA ID Number

WALMART #2206 (Continued)

1014387118

Eval Date: 07-23-2013

Violations Found: No

Eval Type: Routine done by local agency

Eval Notes: Inspected perimeter of facility including the dumpster area. Toured

building with Linda Palmer. Permission to inspect and take necessary photos was granted by Linda Palmer. Confirmed listed business owner. Hazardous waste properly stored, labeled and dated. Hazardous waste storage area inspection check lists posted on site Employee training records available for review. Documentation for hazardous waste pickup and universal waste handling reviewed on site. Hazardous waste emergency response plan kept on site and available for review. No

violations noted at this time.

Eval Division: Orange County Environmental Health

Eval Program: HW
Eval Source: CERS

Eval General Type: Other/Unknown
Eval Date: 08-08-2017
Violations Found: No

Eval Type: Other, not routine, done by local agency

Eval Notes: Review of CERS facility info. Updated/submitted RUR for change of

billing address.

Eval Division: Orange County Environmental Health

Eval Program: HMRRP Eval Source: CERS

Eval General Type: Other/Unknown Eval Date: 08-13-2013

Violations Found: No

Eval Type: Other, not routine, done by local agency

Eval Notes: I received call from Vanessa of Shaw Environmental regarding the

annual fee. The "visually monitored basement tank" (VMBT) fee was not included and she wanted to make sure that they do not have to comply with VMBT regulations. I explained that the aboveground tanks are now in the APST program and that the regulation pertaining to APST such as

SPCC plan must be complied with.

Eval Division: Orange County Environmental Health

Eval Program: APSA Eval Source: CERS

Eval General Type: Other/Unknown
Eval Date: 09-08-2014
Violations Found: No

Eval Type: Other, not routine, done by local agency

Eval Notes: Declined chemical inventory in CERS. Reviewed disclosure for the

hazardous material inventory and site map. Please address the the following regarding for the hazardous material inventory: Maximum

daily amount listed for helium is 976 cubic feet. Reporting

requirement for helium is 1000 cubic feet. Cooking oil is not required for disclosure. Delete this from the submittal. It also appears that listings for waste flammable liquids & solids, waste oxidizing solids and both pharmaceutical wastes are below the maximum daily amounts required for disclosure. If the maximum daily amounts stored on site are less than 55 gallons or 500 pounds, delete them from the disclosure. * Resubmit after modifications have been made.

Eval Division: Orange County Environmental Health

Eval Program: HMRRP

Distance EDR ID Number Elevation Site EDR ID Number Database(s) EPA ID Number

WALMART #2206 (Continued)

1014387118

Eval Source: CERS

Eval General Type: Other/Unknown Eval Date: 09-08-2014

Violations Found: No

Eval Type: Other, not routine, done by local agency

Eval Notes: Reviewed and accepted APST submittal in CERS. SPCC 5 year review.

Signed and dated on 8-29-11. PE stamped on plan.

Eval Division: Orange County Environmental Health

Eval Program: APSA Eval Source: CERS

Eval General Type: Other/Unknown
Eval Date: 09-15-2014
Violations Found: No

Eval Type: Other, not routine, done by local agency

Eval Notes: Updated waste stream page

Eval Division: Orange County Environmental Health

Eval Program: HW Eval Source: CERS

Eval General Type: Compliance Evaluation Inspection

Eval Date: 09-18-2017

Violations Found: Yes

Eval Type: Routine done by local agency

Eval Notes: Onsite to conduct a routine aboveground storage tank inspection. Met

with John Thorson. Spill Prevention Control and Countermeasure Plan (SPCC) prepared and implemented onsite. Periodic inspections per the SPCC are being conducted. Appropriate secondary containment or diversionary structures are in place. The details of this report were discussed with John Thorson. A copy of this report will be mailed to

the facility.

Eval Division: Orange County Environmental Health

Eval Program: APSA Eval Source: CERS

Eval General Type: Compliance Evaluation Inspection

Eval Date: 09-09-2014 Violations Found: No

Eval Type: Routine done by local agency

Eval Notes: On site for a routine aboveground storage tank inspection. SPCC plan

was submitted in CERS. Plan was previously reviewed and accepted. The SPCC plan is currently being implemented. Tank inspections are being performed weekly. Inspection logs posted on tanks. Annual SPCC training records for oil handling personnel kept on site and available

for review. No violations noted at this time. Orange County Environmental Health

Eval Division: Orange
Eval Program: APSA
Eval Source: CERS

Eval General Type: Compliance Evaluation Inspection

Eval Date: 09-09-2014

Violations Found: No

Eval Type: Routine done by local agency

Eval Notes: On site for a routine hazardous materials inspection. Hazardous

materials disclosure submittal was reviewed in CERS. Emergency plan was reviewed and approved. Employee training records kept on site and

Distance Elevation

Site Database(s) EPA ID Number

WALMART #2206 (Continued)

Eval Division:

1014387118

EDR ID Number

available for review. Chemicals listed on the disclosure were located as per the site map. No additional chemicals were noted (on site) that needed to be included on the disclosure. * The helium tank (noted on the site map) in the McDonalds store has been removed. Delete this

from the site map on the next site map submittal.

Orange County Environmental Health

Eval Program: HMRRP
Eval Source: CERS

Eval General Type: Compliance Evaluation Inspection

Eval Date: 09-18-2017 Violations Found: No

Eval Type: Routine done by local agency

Eval Notes: Onsite to conduct a routine hazardous waste inspection. Met with John

Thorson. Inspected used oil, drained used oil/fuel filters, waste antifreeze, product breakages/returns(toxics, reactives, ignitables, corrosives). Drums were provided with a lid, stored in a secure manner

corrosives). Drums were provided with a lid, stored in a secure manner and appear to be in good condition. The operator completes a maintenance inspection on the drums on a weekly basis. A Hazardous Waste label was noted on all drums with the required identification. Municipal dumpster area does not appear to contain any hazardous waste. Perimeter of facility inspected - did not observe any water

waste. Perimeter of facility inspected - did not observe any water runoff or staining at this time. Hazardous Waste Emergency Response plan was available for review. Manifests and bills of lading for all hazardous waste streams were reviewed today. Ensure all hazardous waste manifests/disposal documents are maintained on site for at least three years from the date of transport and are available for review

during normal business [Truncated]

Eval Division: Orange County Environmental Health

Eval Program: HW
Eval Source: CERS

Eval General Type: Other/Unknown Eval Date: 09-26-2017

Violations Found: No

Eval Type: Other, not routine, done by local agency

Eval Notes: Received an email copy of the Spill Prevention Control and

Countermeasure (SPCC) for Walmart, 2206 in Laguna Niguel. The

violation for no SPCC has been abated. Thank you.

Eval Division: Orange County Environmental Health

Eval Program: APSA Eval Source: CERS

Coordinates:

Site ID: 407210
Facility Name: Walmart #2206

Env Int Type Code: APSA
Program ID: 10149055
Coord Name: Not reported

Ref Point Type Desc: Center of a facility or station.

Latitude: 33.564120 Longitude: -117.714270

Affiliation:

Affiliation Type Desc: Identification Signer Entity Name: Brian Mahoney

MAP FINDINGS Map ID

Direction Distance

EDR ID Number Elevation Site Database(s) **EPA ID Number**

WALMART #2206 (Continued)

1014387118

Entity Title: Sr. Mgr. Environmental Health & Safety Compliance

Affiliation Address: Not reported Affiliation City: Not reported Affiliation State: Not reported Affiliation Country: Not reported Affiliation Zip: Not reported Affiliation Phone: Not reported

Affiliation Type Desc: **CUPA** District

Entity Name: Orange County Env Health

Entity Title: Not reported

Affiliation Address: 1241 East Dyer RoadSuite 120

Affiliation City: Santa Ana Affiliation State: CA

Affiliation Country: Not reported Affiliation Zip: 92705-5611 Affiliation Phone: (714) 433-6000

Affiliation Type Desc: **Document Preparer**

Entity Name: Aptim Environmental & Infrastructure, Inc.

Entity Title: Not reported Affiliation Address: Not reported Affiliation City: Not reported Affiliation State: Not reported Affiliation Country: Not reported Affiliation Zip: Not reported Affiliation Phone: Not reported

Affiliation Type Desc: **Environmental Contact**

Entity Name: Brian Mahoney, Sr. Mgr. Environmental Health & Safety Compliance

Entity Title: Not reported

Affiliation Address: 702 Southwest 8th Street

Affiliation City: Bentonville Affiliation State: AR

Affiliation Country: Not reported 72716-0500 Affiliation Zip: Affiliation Phone: Not reported

Facility Mailing Address Affiliation Type Desc:

Entity Name: Mailing Address Entity Title: Not reported

Affiliation Address: 702 Southwest 8th Street

Affiliation City: Bentonville Affiliation State: AR

Affiliation Country: Not reported 72716-0500 Affiliation Zip: Affiliation Phone: Not reported

Affiliation Type Desc: Legal Owner Entity Name: Walmart Inc. Entity Title: Not reported

Affiliation Address: 702 Southwest 8th Street

Affiliation City: Bentonville Affiliation State: AR

Affiliation Country: United States 72716-0500 Affiliation Zip: Affiliation Phone: (479) 204-3911

MAP FINDINGS Map ID

Direction Distance

EDR ID Number Elevation Site Database(s) **EPA ID Number**

WALMART #2206 (Continued)

1014387118

Affiliation Type Desc: Operator Walmart Inc. **Entity Name:** Entity Title: Not reported Affiliation Address: Not reported Affiliation City: Not reported Affiliation State: Not reported Affiliation Country: Not reported Affiliation Zip: Not reported Affiliation Phone: (479) 204-3911

Affiliation Type Desc: Parent Corporation

Entity Name: Walmart Entity Title: Not reported Affiliation Address: Not reported Affiliation City: Not reported Affiliation State: Not reported Affiliation Country: Not reported Affiliation Zip: Not reported Affiliation Phone: Not reported

Affiliation Type Desc: **Property Owner**

Entity Name: Wal-Mart Real Estate Business Trust

Entity Title: Not reported Affiliation Address: PO Box 8050 Affiliation City: Bentonville Affiliation State: AR Affiliation Country: **United States**

Affiliation Zip: 72712

Affiliation Phone: (479) 204-3911

F73 **ROHM BUILDING & DEVELOPMENT, INC.**

27470 ALICIA PKWY. North < 1/8 **LAGUNA NIGUEL, CA 92677**

0.102 mi.

538 ft. Site 9 of 12 in cluster F

FINDS:

Relative:

Higher

110070407073 Registry ID:

Actual: 287 ft.

Environmental Interest/Information System

RCRAInfo is a national information system that supports the Resource Conservation and Recovery Act (RCRA) program through the tracking of events and activities related to facilities that generate, transport,

and treat, store, or dispose of hazardous waste. RCRAInfo allows RCRA

program staff to track the notification, permit, compliance, and

corrective action activities required under RCRA.

Click this hyperlink while viewing on your computer to access additional FINDS: detail in the EDR Site Report.

ECHO:

Envid: 1024618686 Registry ID: 110070407073

DFR URL: http://echo.epa.gov/detailed-facility-report?fid=110070407073

FINDS

ECHO

1024618686

N/A

Direction Distance

Elevation Site **EPA ID Number** Database(s)

F74 **WAL-MART STORE #2206** HAZNET S113083837 North

27470 ALICIA PKWY N/A

LAGUNA NIGUEL, CA 92677 < 1/8

0.102 mi.

287 ft.

538 ft. Site 10 of 12 in cluster F

Relative: HAZNET:

Higher WAL-MART STORE #2206 Name: Address: 27470 ALICIA PKWY Actual:

City,State,Zip: LAGUNA NIGUEL, CA 926773412

Year: 2010

> GEPAID: CAL000157016

Contact: CHRIS STEWART/SENIOR MGR

Telephone: 4792040402 Mailing Name: Not reported Mailing Address: PO BOX 8041

Mailing City, St, Zip: BENTONVILLE, AR 727128041

Gen County: Orange TSD EPA ID: CAD008364432 TSD County: Los Angeles Tons: 0.1045

CA Waste Code: 352-Other organic solids

H061-Fuel Blending Prior To Energy Recovery At Another Site Method:

Facility County:

Name: WAL-MART STORE #2206 Address: 27470 ALICIA PKWY

City,State,Zip: LAGUNA NIGUEL, CA 926773412

Year: 2010

GEPAID: CAL000157016

CHRIS STEWART/SENIOR MGR Contact:

4792040402 Telephone: Not reported Mailing Name: Mailing Address: PO BOX 8041

Mailing City, St, Zip: BENTONVILLE, AR 727128041

Gen County: Orange TSD EPA ID: TXD074196338

TSD County: 99 Tons: 0.017

CA Waste Code: 331-Off-specification, aged or surplus organics

Method:

Facility County: Orange

WAL-MART STORE #2206 Name: Address: 27470 ALICIA PKWY

City,State,Zip: LAGUNA NIGUEL, CA 926773412

Year: 2010

GEPAID: CAL000157016

Contact: CHRIS STEWART/SENIOR MGR

Telephone: 4792040402 Mailing Name: Not reported Mailing Address: PO BOX 8041

Mailing City, St, Zip: BENTONVILLE, AR 727128041

Gen County: Orange OHD083377010 TSD EPA ID: TSD County: Not reported Tons: 0.001

CA Waste Code: 311-Pharmaceutical waste

Method: H061-Fuel Blending Prior To Energy Recovery At Another Site **EDR ID Number**

Direction Distance

EDR ID Number Elevation Site **EPA ID Number** Database(s)

WAL-MART STORE #2206 (Continued)

S113083837

Facility County: Orange

WAL-MART STORE #2206 Name: Address: 27470 ALICIA PKWY

City, State, Zip: LAGUNA NIGUEL, CA 926773412

Year: 2010

GEPAID: CAL000157016

Contact: CHRIS STEWART/SENIOR MGR

4792040402 Telephone: Mailing Name: Not reported Mailing Address: PO BOX 8041

Mailing City, St, Zip: BENTONVILLE, AR 727128041

Gen County: Orange TSD EPA ID: OHD083377010 TSD County: Not reported Tons: 0.001

CA Waste Code: 311-Pharmaceutical waste

H141-Storage, Bulking, And/Or Transfer Off Site--No Treatment/Reovery Method:

(H010-H129) Or (H131-H135)

Facility County: Orange

Name: WAL-MART STORE #2206 Address: 27470 ALICIA PKWY

City, State, Zip: LAGUNA NIGUEL, CA 926773412

Year: 2010

GEPAID: CAL000157016

Contact: CHRIS STEWART/SENIOR MGR

Telephone: 4792040402 Mailing Name: Not reported PO BOX 8041 Mailing Address:

Mailing City,St,Zip: BENTONVILLE, AR 727128041

Gen County: Orange TSD EPA ID: CAD008364432 TSD County: Los Angeles 0.0105 Tons:

CA Waste Code: 214-Unspecified solvent mixture

H141-Storage, Bulking, And/Or Transfer Off Site--No Treatment/Reovery Method:

(H010-H129) Or (H131-H135)

Facility County: Orange

> Click this hyperlink while viewing on your computer to access 159 additional CA HAZNET: record(s) in the EDR Site Report.

ROHM BUILDING & DEVELOPMENT, INC. F75

RCRA NonGen / NLR 1024751288

CAC002971080

North 27470 ALICIA PKWY < 1/8 LAGUNA NIGUEL, CA 92677 0.102 mi.

538 ft.

Site 11 of 12 in cluster F Relative: RCRA NonGen / NLR:

Higher Date form received by agency:07/16/2018

Facility name: ROHM BUILDING & DEVELOPMENT, INC. Actual:

Facility address: 27470 ALICIA PKWY 287 ft.

LAGUNA NIGUEL, CA 92677

EPA ID: CAC002971080

22345 LA PALMA AVENUE, SUITE 105 Mailing address:

YORBA LINDA, CA 92887

Contact: BRITTANY BLISS

Direction Distance

EDR ID Number Elevation Site Database(s) **EPA ID Number**

ROHM BUILDING & DEVELOPMENT, INC. (Continued)

1024751288

Contact address: 22345 LA PALMA AVENUE, SUITE 105

YORBA LINDA, CA 92887

Contact country: Not reported 714-692-8098 Contact telephone:

Contact email: BRITTANY@ROHMBUILDING.NET

EPA Region:

Classification: Non-Generator

Description: Handler: Non-Generators do not presently generate hazardous waste

Owner/Operator Summary:

Owner/operator name: TIMOTHY ROHM

Owner/operator address: 22345 LA PALMA AVENUE, SUITE 105

YORBA LINDA, CA 92887

Owner/operator country: Not reported Owner/operator telephone: 714-692-8098 Owner/operator email: Not reported Owner/operator fax: Not reported Owner/operator extension: Not reported Legal status: Other Owner/Operator Type: Owner Owner/Op start date: Not reported Owner/Op end date: Not reported

BRITTANY BLISS Owner/operator name:

Owner/operator address: 22345 LA PALMA AVENUE, SUITE 105

YORBA LINDA, CA 92887

Owner/operator country: Not reported Owner/operator telephone: 714-692-8098 Owner/operator email: Not reported Not reported Owner/operator fax: Owner/operator extension: Not reported Legal status: Other Owner/Operator Type: Operator Owner/Op start date: Not reported Owner/Op end date: Not reported

Handler Activities Summary:

U.S. importer of hazardous waste: No Mixed waste (haz. and radioactive): No Recycler of hazardous waste: Nο Transporter of hazardous waste: No Treater, storer or disposer of HW: No Underground injection activity: No On-site burner exemption: No Furnace exemption: No Used oil fuel burner: No Used oil processor: No User oil refiner: No Used oil fuel marketer to burner: No Used oil Specification marketer: No Used oil transfer facility: No Used oil transporter: No

Violation Status: No violations found

Direction Distance

Elevation Site **EPA ID Number** Database(s)

F76 **ROHM BUILDING & DEVELOPMENT, INC.** RCRA NonGen / NLR 1024765168 CAC002985036

North 27470 ALICIA PKWY.

< 1/8 **LAGUNA NIGUEL, CA 92677**

0.102 mi.

538 ft. Site 12 of 12 in cluster F Relative: RCRA NonGen / NLR:

Higher Date form received by agency:10/16/2018

ROHM BUILDING & DEVELOPMENT, INC. Facility name: Actual:

Facility address: 27470 ALICIA PKWY. 287 ft.

> LAGUNA NIGUEL, CA 92677 EPA ID: CAC002985036

22345 LA PALMA AVENUE, STE #105 Mailing address:

YORBA LINDA, CA 92887

Contact: BRITTANY BLISS

Contact address: 22345 LA PALMA AVENUE, STE #105

YORBA LINDA, CA 92887

Contact country: Not reported Contact telephone: 714-692-8098

Contact email: BRITTANY@ROHMBUILDING.NET

EPA Region:

Classification: Non-Generator

Description: Handler: Non-Generators do not presently generate hazardous waste

Owner/Operator Summary:

Owner/Op end date:

BRITTANY BLISS Owner/operator name:

Owner/operator address: 22345 LA PALMA AVENUE, STE #105

YORBA LINDA, CA 92887

Owner/operator country: Not reported Owner/operator telephone: 714-692-8098 Owner/operator email: Not reported Owner/operator fax: Not reported Not reported Owner/operator extension: Legal status: Other Owner/Operator Type: Operator Owner/Op start date: Not reported

Owner/operator name: TIMOTHY ROHM

22345 LA PALMA AVENUE, STE #105 Owner/operator address:

Not reported

YORBA LINDA, CA 92887

Not reported Owner/operator country: Owner/operator telephone: 714-692-8098 Owner/operator email: Not reported Owner/operator fax: Not reported Owner/operator extension: Not reported Legal status: Other Owner/Operator Type: Owner Owner/Op start date: Not reported Owner/Op end date: Not reported

Handler Activities Summary:

U.S. importer of hazardous waste: Mixed waste (haz. and radioactive): No Recycler of hazardous waste: No Transporter of hazardous waste: No Treater, storer or disposer of HW: No Underground injection activity: No **EDR ID Number**

Direction Distance

Distance EDR ID Number Elevation Site EDR ID Number Database(s) EPA ID Number

ROHM BUILDING & DEVELOPMENT, INC. (Continued)

1024765168

CERS

On-site burner exemption: No Furnace exemption: No Used oil fuel burner: Nο Used oil processor: No User oil refiner: No Used oil fuel marketer to burner: No Used oil Specification marketer: No Used oil transfer facility: Nο Used oil transporter: No

Violation Status: No violations found

E77 SEA BREEZE CLEANERS CERS HAZ WASTE S113139858
SE 27901 LA PAZ RD STE C HAZNET N/A

< 1/8 LAGUNA NIGUEL, CA 92677

0.102 mi.

541 ft. Site 9 of 31 in cluster E

Relative: CERS HAZ WASTE:

 Lower
 Site ID:
 436393

 Actual:
 CERS ID:
 10555942

157 ft. CERS Description: Hazardous Waste Generator

Violations:

Site ID: 436393

Site Name: SEA BREEZE CLEANERS

Violation Date: 04-03-2018

Citation: HSC 6.95 25508(a)(1) - California Health and Safety Code, Chapter

6.95, Section(s) 25508(a)(1)

Violation Description: Failure to establish and electronically submit an adequate emergency

response plan and procedures for a release or threatened release of a

hazardous material.

Violation Notes: Returned to compliance on 01/10/2019.
Violation Division: Orange County Environmental Health

Violation Program: HMRRP Violation Source: CERS

Site ID: 436393

Site Name: SEA BREEZE CLEANERS

Violation Date: 04-03-2018

Citation: HSC 6.95 25508(a)(1) - California Health and Safety Code, Chapter

6.95, Section(s) 25508(a)(1)

Violation Description: Failure to complete and electronically submit a business plan when

storing/handling a hazardous material at or above reportable

quantities.

Violation Notes: Returned to compliance on 01/10/2019. OBSERVATION: A business plan has

not been received by the CUPA. CORRECTIVE ACTION: Submit the business $\,$

plan electronically in the California Environmental Reporting System

(CERS) within 30 days

Violation Division: Orange County Environmental Health

Violation Program: HMRRP
Violation Source: CERS

Site ID: 436393

Site Name: SEA BREEZE CLEANERS

Violation Date: 04-03-2018

Citation: HSC 6.95 25508(a)(1) - California Health and Safety Code, Chapter

6.95, Section(s) 25508(a)(1)

Violation Description: Failure to complete and electronically submit hazardous material

Distance

Elevation Site Database(s) EPA ID Number

SEA BREEZE CLEANERS (Continued)

S113139858

EDR ID Number

inventory information for all reportable hazardous materials on site

at or above reportable quantities.

Violation Notes: Returned to compliance on 01/10/2019.
Violation Division: Orange County Environmental Health

Violation Program: HMRRP Violation Source: CERS

Site ID: 436393

Site Name: SEA BREEZE CLEANERS

Violation Date: 04-03-2018

Citation: HSC 6.95 25508(a)(1) - California Health and Safety Code, Chapter

6.95, Section(s) 25508(a)(1)

Violation Description: Failure to complete and electronically submit the Business Activities

Page and/or Business Owner Operator Identification Page.

Violation Notes: Returned to compliance on 01/10/2019.
Violation Division: Orange County Environmental Health

Violation Program: HMRRP
Violation Source: CERS

Site ID: 436393

Site Name: SEA BREEZE CLEANERS

Violation Date: 04-03-2018

Citation: HSC 6.95 25508(a)(1) - California Health and Safety Code, Chapter

6.95, Section(s) 25508(a)(1)

Violation Description: Failure to complete and electronically submit a site map with all

required content.

Violation Notes: Returned to compliance on 01/10/2019.
Violation Division: Orange County Environmental Health

Violation Program: HMRRP
Violation Source: CERS

Site ID: 436393

Site Name: SEA BREEZE CLEANERS

Violation Date: 04-03-2018

Citation: HSC 6.95 25505(a)(4) - California Health and Safety Code, Chapter

6.95, Section(s) 25505(a)(4)

Violation Description: Failure to provide initial and annual training to all employees in

safety procedures in the event of a release or threatened release of a hazardous material or failure to document and maintain training

records for a minimum of three years.

Violation Notes: Returned to compliance on 01/10/2019. OBSERVATION: Training

documentation for all applicable employees was not available.

CORRECTIVE ACTION: Submit documentation to the CUPA demonstrating that

employees have received training on safe handling of hazardous materials and the Emergency Response Plan (the 4 page policy you are

completing), in the form of a training log, within 30 days.

Violation Division: Orange County Environmental Health

Violation Program: HMRRP
Violation Source: CERS

Site ID: 436393

Site Name: SEA BREEZE CLEANERS

Violation Date: 04-03-2018

Citation: HSC 6.95 25505.1 - California Health and Safety Code, Chapter 6.95,

Section(s) 25505.1

Violation Description: Failure to provide a copy of the business plan to the owner or the

owner's agent within five working days after receiving a request for a

Distance EDR ID Number Elevation Site EDR ID Number Database(s) EPA ID Number

SEA BREEZE CLEANERS (Continued)

S113139858

copy from the owner or the owner's agent.
Returned to compliance on 01/10/2019.
Orange County Environmental Health

Violation Program: HMRRP
Violation Source: CERS

Evaluation:

Violation Notes:

Violation Division:

Eval General Type: Compliance Evaluation Inspection

Eval Date: 04-02-2018

Violations Found: Yes

Eval Type: Routine done by local agency

Eval Notes: On site to conduct a new hazardous materials chemical inventory and

business emergency plan inspection this date, consent to enter, inspect and take photographs was given by - Andrew Jung, manager Hazardous materials storage area were reviewed at this time. The facility has the following hazardous materials that exceed the required disclosure quantities: - 70 gallons of hydrocarbon The facility is required (and is notified) to electronically submit the following documents within 30 days of this inspection: - Business Activities form - Owner/Operator Identification form - Hazardous Material Chemical Inventory forms - Facility Site Map - Business

Emergency Plan The above documents can be electronically submitted by going to http://cers.calepa.ca.gov/ and requesting a user name and password. User guides and tutorials are located on the home page to help you get started. Site Map directions and template can be located

at: [Truncated]

Eval Division: Orange County Environmental Health

Eval Program: HMRRP Eval Source: CERS

Eval General Type: Other/Unknown Eval Date: 01-09-2019

Violations Found: No

Eval Type: Other, not routine, done by local agency

Eval Notes: Onsite this date, helped owner complete and submit in CERS. Accepted

CERS this date.

Eval Division: Orange County Environmental Health

Eval Program: HMRRP Eval Source: CERS

Eval General Type: Compliance Evaluation Inspection

Eval Date: 02-18-2015

Violations Found: No

Eval Type: Routine done by local agency

Eval Notes: Inspected perimeter of facility including the dumpster area.

Permission to inspect granted by Andrew Jung. Hazardous waste emergency response plan completed and posted on site. Documentation for hazardous waste pickup kept on site and available for review. Hazardous waste properly stored, labeled and dated. Condensate water

evaporated in boiler room. No violations noted at this time.

Eval Division: Orange County Environmental Health

Eval Program: HW
Eval Source: CERS

Eval General Type: Other/Unknown Eval Date: 02-20-2015

Violations Found: No

Direction Distance

Elevation Site Database(s) EPA ID Number

SEA BREEZE CLEANERS (Continued)

S113139858

EDR ID Number

Eval Type: Other, not routine, done by local agency

Eval Notes: Updated waste stream page
Eval Division: Orange County Environmental Health

Eval Program: HW Eval Source: CERS

Eval General Type: Compliance Evaluation Inspection

Eval Date: 04-02-2018

Violations Found: No

Eval Type: Routine done by local agency

Eval Notes: copy of report emailed to Andrew Jung
Eval Division: Orange County Environmental Health

Eval Program: HW
Eval Source: CERS

Affiliation:

Affiliation Type Desc: Facility Mailing Address
Entity Name: Mailing Address
Entity Title: Not reported
Affiliation Address: 27901 La Paz Rd#C

Affiliation City: 2790 La Paz Ro

Affiliation State: CA

Affiliation Country: Not reported
Affiliation Zip: 92677
Affiliation Phone: Not reported

Affiliation Type Desc: Environmental Contact

Entity Name: andrew jung
Entity Title: Not reported
Affiliation Address: 27901 La PAz Rd#C
Affiliation City: Laguna Niguel

Affiliation State: CA

Affiliation Country: Not reported
Affiliation Zip: 92677
Affiliation Phone: Not reported

Affiliation Type Desc:

Entity Name:

Entity Title:

Affiliation Address:

Legal Owner

Kilyul Jung

Not reported

27901 La Paz Rd #C

Affiliation City: Laguna Niguel

Affiliation State: CA

Affiliation Country: United States
Affiliation Zip: 92677

Affiliation Phone: (949) 310-2422

Affiliation Type Desc: Parent Corporation
Entity Name: Sea Breeze Cleaners

Entity Title: Not reported
Affiliation Address: Not reported
Affiliation City: Not reported
Affiliation State: Not reported
Affiliation Country: Not reported
Affiliation Zip: Not reported
Affiliation Phone: Not reported

Affiliation Type Desc: CUPA District

Direction Distance Elevation

 EDR ID Number

 varion
 Site
 Database(s)
 EPA ID Number

SEA BREEZE CLEANERS (Continued)

S113139858

Entity Name: Orange County Env Health

Entity Title: Not reported

Affiliation Address: 1241 East Dyer RoadSuite 120

Affiliation City: Santa Ana
Affiliation State: CA

Affiliation Country: Not reported
Affiliation Zip: 92705-5611
Affiliation Phone: (714) 433-6000

Affiliation Type Desc: Document Preparer

Entity Name: andrew jung Entity Title: Not reported Affiliation Address: Not reported Affiliation City: Not reported Affiliation State: Not reported Affiliation Country: Not reported Affiliation Zip: Not reported Affiliation Phone: Not reported

Affiliation Type Desc: Identification Signer

Entity Name: andrew jung Entity Title: manager Affiliation Address: Not reported Affiliation City: Not reported Affiliation State: Not reported Affiliation Country: Not reported Affiliation Zip: Not reported Affiliation Phone: Not reported

Affiliation Type Desc: Operator Entity Name: andrew jung Entity Title: Not reported Affiliation Address: Not reported Not reported Affiliation City: Not reported Affiliation State: Affiliation Country: Not reported Not reported Affiliation Zip: Affiliation Phone: (949) 310-2622

HAZNET:

Name: SEA BREEZE CLEANERS/CO C LIGHTHOUSE INC

Address: 27901 LA PAZ RD STE C

City, State, Zip: LAGUNA NIGUEL, CA 926773932

Year: 2007

GEPAID: CAL000300474
Contact: ANDREW JUNG
Telephone: 9493102622
Mailing Name: Not reported

Mailing Address: 27901 LA PAZ RD STE C

Mailing City, St, Zip: LAGUNA NIGUEL, CA 926773932

Gen County: Orange
TSD EPA ID: CAD980884183
TSD County: Sacramento
Tons: 0.204

CA Waste Code: 343-Unspecified organic liquid mixture

Method: H141-Storage, Bulking, And/Or Transfer Off Site--No Treatment/Reovery

MAP FINDINGS Map ID

Direction Distance

EDR ID Number Elevation Site **EPA ID Number** Database(s)

SEA BREEZE CLEANERS (Continued)

S113139858

(H010-H129) Or (H131-H135)

Facility County: Orange

SEA BREEZE CLEANERS/CO C LIGHTHOUSE INC Name:

Address: 27901 LA PAZ RD STE C

City, State, Zip: LAGUNA NIGUEL, CA 926773932

Year: 2007

GEPAID: CAL000300474 ANDREW JUNG Contact: Telephone: 9493102622 Mailing Name: Not reported

Mailing Address: 27901 LA PAZ RD STE C Mailing City, St, Zip: LAGUNA NIGUEL, CA 926773932

Gen County: Orange CAD980884183 TSD EPA ID: TSD County: Sacramento Tons: 0.204

CA Waste Code: 343-Unspecified organic liquid mixture

Method: H141-Storage, Bulking, And/Or Transfer Off Site--No Treatment/Reovery

(H010-H129) Or (H131-H135)

Facility County: Orange

SEA BREEZE CLEANERS/CO C LIGHTHOUSE INC Name:

Address: 27901 LA PAZ RD STE C City,State,Zip: LAGUNA NIGUEL, CA 926773932

2006 Year:

GEPAID: CAL000300474 Contact: **ANDREW JUNG** Telephone: 9493102622 Mailing Name: Not reported

Mailing Address: 27901 LA PAZ RD STE C Mailing City, St, Zip: LAGUNA NIGUEL, CA 926773932

Gen County: Orange TSD EPA ID: CAD980884183 TSD County: Sacramento Tons: 0.102

CA Waste Code: 343-Unspecified organic liquid mixture

Method: H01-Transfer Station

Facility County: Orange

Name: SEA BREEZE CLEANERS/CO C LIGHTHOUSE INC

27901 LA PAZ RD STE C Address: City, State, Zip: LAGUNA NIGUEL, CA 926773932

2006 Year:

GEPAID: CAL000300474 ANDREW JUNG Contact: Telephone: 9493102622 Mailing Name: Not reported

27901 LA PAZ RD STE C Mailing Address: LAGUNA NIGUEL, CA 926773932 Mailing City, St, Zip:

Gen County: Orange TSD EPA ID: CAD980884183 TSD County: Sacramento 0.204 Tons:

CA Waste Code: 343-Unspecified organic liquid mixture

H141-Storage, Bulking, And/Or Transfer Off Site--No Treatment/Reovery Method:

(H010-H129) Or (H131-H135)

Direction Distance

Distance EDR ID Number Elevation Site EDR ID Number Database(s) EPA ID Number

SEA BREEZE CLEANERS (Continued)

S113139858

Facility County: Orange

Name: SEA BREEZE CLEANERS/CO C LIGHTHOUSE INC

Address: 27901 LA PAZ RD STE C City, State, Zip: LAGUNA NIGUEL, CA 926773932

Year: 2006

GEPAID: CAL000300474
Contact: ANDREW JUNG
Telephone: 9493102622
Mailing Name: Not reported

Mailing Address: 27901 LA PAZ RD STE C
Mailing City,St,Zip: LAGUNA NIGUEL, CA 926773932

Gen County: Orange
TSD EPA ID: CAD980884183
TSD County: Sacramento
Tons: 0.102

CA Waste Code: 343-Unspecified organic liquid mixture

Method: H01-Transfer Station

Facility County: Orange

Click this hyperlink while viewing on your computer to access 5 additional CA HAZNET: record(s) in the EDR Site Report.

CERS:

Name: SEA BREEZE CLEANERS
Address: 27901 LA PAZ RD STE C
City, State, Zip: LAGUNA NIGUEL, CA 92677

Site ID: 436393 CERS ID: 10555942

CERS Description: Chemical Storage Facilities

Violations:

Site ID: 436393

Site Name: SEA BREEZE CLEANERS

Violation Date: 04-03-2018

Citation: HSC 6.95 25508(a)(1) - California Health and Safety Code, Chapter

6.95, Section(s) 25508(a)(1)

Violation Description: Failure to establish and electronically submit an adequate emergency

response plan and procedures for a release or threatened release of a

hazardous material.

Violation Notes: Returned to compliance on 01/10/2019.
Violation Division: Orange County Environmental Health

Violation Program: HMRRP
Violation Source: CERS

Site ID: 436393

Site Name: SEA BREEZE CLEANERS

Violation Date: 04-03-2018

Citation: HSC 6.95 25508(a)(1) - California Health and Safety Code, Chapter

6.95, Section(s) 25508(a)(1)

Violation Description: Failure to complete and electronically submit a business plan when

storing/handling a hazardous material at or above reportable

quantities.

Violation Notes: Returned to compliance on 01/10/2019. OBSERVATION: A business plan has

not been received by the CUPA. CORRECTIVE ACTION: Submit the business

plan electronically in the California Environmental Reporting System

(CERS) within 30 days

Direction Distance

Elevation Site Database(s) EPA ID Number

SEA BREEZE CLEANERS (Continued)

S113139858

EDR ID Number

Violation Division: Orange County Environmental Health

Violation Program: HMRRP
Violation Source: CERS

Site ID: 436393

Site Name: SEA BREEZE CLEANERS

Violation Date: 04-03-2018

Citation: HSC 6.95 25508(a)(1) - California Health and Safety Code, Chapter

6.95, Section(s) 25508(a)(1)

Violation Description: Failure to complete and electronically submit hazardous material

inventory information for all reportable hazardous materials on site

at or above reportable quantities.

Violation Notes: Returned to compliance on 01/10/2019.
Violation Division: Orange County Environmental Health

Violation Program: HMRRP
Violation Source: CERS

Site ID: 436393

Site Name: SEA BREEZE CLEANERS

Violation Date: 04-03-2018

Citation: HSC 6.95 25508(a)(1) - California Health and Safety Code, Chapter

6.95, Section(s) 25508(a)(1)

Violation Description: Failure to complete and electronically submit the Business Activities

Page and/or Business Owner Operator Identification Page.

Violation Notes: Returned to compliance on 01/10/2019.
Violation Division: Orange County Environmental Health

Violation Program: HMRRP
Violation Source: CERS

Site ID: 436393

Site Name: SEA BREEZE CLEANERS

Violation Date: 04-03-2018

Citation: HSC 6.95 25508(a)(1) - California Health and Safety Code, Chapter

6.95, Section(s) 25508(a)(1)

Violation Description: Failure to complete and electronically submit a site map with all

required content.

Violation Notes: Returned to compliance on 01/10/2019.
Violation Division: Orange County Environmental Health

Violation Program: HMRRP Violation Source: CERS

Site ID: 436393

Site Name: SEA BREEZE CLEANERS

Violation Date: 04-03-2018

Citation: HSC 6.95 25505(a)(4) - California Health and Safety Code, Chapter

6.95, Section(s) 25505(a)(4)

Violation Description: Failure to provide initial and annual training to all employees in

safety procedures in the event of a release or threatened release of a hazardous material or failure to document and maintain training

records for a minimum of three years.

Violation Notes: Returned to compliance on 01/10/2019. OBSERVATION: Training

documentation for all applicable employees was not available.

CORRECTIVE ACTION: Submit documentation to the CUPA demonstrating that

employees have received training on safe handling of hazardous materials and the Emergency Response Plan (the 4 page policy you are

completing), in the form of a training log, within 30 days.

Violation Division: Orange County Environmental Health

Distance

Elevation Site Database(s) EPA ID Number

SEA BREEZE CLEANERS (Continued)

S113139858

EDR ID Number

Violation Program: HMRRP Violation Source: CERS

Site ID: 436393

Site Name: SEA BREEZE CLEANERS

Violation Date: 04-03-2018

Citation: HSC 6.95 25505.1 - California Health and Safety Code, Chapter 6.95,

Section(s) 25505.1

Violation Description: Failure to provide a copy of the business plan to the owner or the

owner's agent within five working days after receiving a request for a

copy from the owner or the owner's agent. Returned to compliance on 01/10/2019.

Violation Division:

Violation Program:

Violation Source:

Orange County Environmental Health
HMRRP

CERS

Evaluation:

Violation Notes:

Eval General Type: Compliance Evaluation Inspection

Eval Date: 04-02-2018 Violations Found: Yes

Eval Type: Routine done by local agency

Eval Notes: On site to conduct a new hazardous materials chemical inventory and

business emergency plan inspection this date, consent to enter, inspect and take photographs was given by - Andrew Jung, manager Hazardous materials storage area were reviewed at this time. The facility has the following hazardous materials that exceed the required disclosure quantities: - 70 gallons of hydrocarbon The facility is required (and is notified) to electronically submit the following documents within 30 days of this inspection: - Business Activities form - Owner/Operator Identification form - Hazardous Material Chemical Inventory forms - Facility Site Map - Business

Emergency Plan The above documents can be electronically submitted by going to http://cers.calepa.ca.gov/ and requesting a user name and password. User guides and tutorials are located on the home page to help you get started. Site Map directions and template can be located

at: [Truncated]

Eval Division: Orange County Environmental Health

Eval Program: HMRRP Eval Source: CERS

Eval General Type: Other/Unknown Eval Date: 01-09-2019

Violations Found: No

Eval Type: Other, not routine, done by local agency

Eval Notes: Onsite this date, helped owner complete and submit in CERS. Accepted

CERS this date.

Eval Division: Orange County Environmental Health

Eval Program: HMRRP Eval Source: CERS

Eval General Type: Compliance Evaluation Inspection

Eval Date: 02-18-2015 Violations Found: No

Eval Type: Routine done by local agency

Eval Notes: Inspected perimeter of facility including the dumpster area.

Permission to inspect granted by Andrew Jung. Hazardous waste emergency response plan completed and posted on site. Documentation

Distance Elevation Si

ation Site Database(s) EPA ID Number

SEA BREEZE CLEANERS (Continued)

S113139858

EDR ID Number

for hazardous waste pickup kept on site and available for review.

Hazardous waste properly stored, labeled and dated. Condensate water

evaporated in boiler room. No violations noted at this time.

Eval Division: Orange County Environmental Health

Eval Program: HW Eval Source: CERS

Eval General Type: Other/Unknown Eval Date: 02-20-2015

Violations Found: No

Eval Type: Other, not routine, done by local agency

Eval Notes: Updated waste stream page

Eval Division: Orange County Environmental Health

Eval Program: HW
Eval Source: CERS

Eval General Type: Compliance Evaluation Inspection

Eval Date: 04-02-2018

Violations Found: No

Eval Type: Routine done by local agency
Eval Notes: copy of report emailed to Andrew Jung
Eval Division: Orange County Environmental Health

Eval Program: HW
Eval Source: CERS

Affiliation:

Affiliation Type Desc: Facility Mailing Address

Entity Name: Mailing Address
Entity Title: Not reported
Affiliation Address: 27901 La Paz Rd#C
Affiliation City: Laguna Niguel

Affiliation State: CA

Affiliation Country: Not reported
Affiliation Zip: 92677
Affiliation Phone: Not reported

Affiliation Type Desc: Environmental Contact

Entity Name: andrew jung
Entity Title: Not reported
Affiliation Address: 27901 La PAz Rd#C

Affiliation City: Laguna Niguel

Affiliation State: CA

Affiliation Country: Not reported Affiliation Zip: 92677
Affiliation Phone: Not reported

Affiliation Type Desc:

Entity Name:

Kilyul Jung

Entity Title:

Not reported

Affiliation Address:

27901 La Paz Rd #C

Affiliation City:

Laguna Niguel

Affiliation State: CA

Affiliation Country: United States
Affiliation Zip: 92677

Affiliation Phone: (949) 310-2422

Affiliation Type Desc: Parent Corporation

Distance Elevation Site

Site Database(s) EPA ID Number

SEA BREEZE CLEANERS (Continued)

S113139858

EDR ID Number

Entity Name: Sea Breeze Cleaners

Entity Title: Not reported
Affiliation Address: Not reported
Affiliation City: Not reported
Affiliation State: Not reported
Affiliation Country: Not reported
Affiliation Zip: Not reported
Affiliation Phone: Not reported

Affiliation Type Desc: CUPA District

Entity Name: Orange County Env Health

Entity Title: Not reported

Affiliation Address: 1241 East Dyer RoadSuite 120

Affiliation City: Santa Ana
Affiliation State: CA

Affiliation Country: Not reported
Affiliation Zip: 92705-5611
Affiliation Phone: (714) 433-6000

Affiliation Type Desc: Document Preparer

Entity Name: andrew jung Entity Title: Not reported Affiliation Address: Not reported Affiliation City: Not reported Not reported Affiliation State: Affiliation Country: Not reported Affiliation Zip: Not reported Affiliation Phone: Not reported

Affiliation Type Desc: Identification Signer

Entity Name: andrew jung Entity Title: manager Affiliation Address: Not reported Affiliation City: Not reported Affiliation State: Not reported Affiliation Country: Not reported Not reported Affiliation Zip: Affiliation Phone: Not reported

Affiliation Type Desc: Operator Entity Name: andrew jung Entity Title: Not reported Affiliation Address: Not reported Affiliation City: Not reported Affiliation State: Not reported Affiliation Country: Not reported Affiliation Zip: Not reported Affiliation Phone: (949) 310-2622

Direction Distance

Distance EDR ID Number Elevation Site EDR ID Number Database(s) EPA ID Number

E78 SEA BREEZE CLEANERS/CO C LIGHTHOUSE INC FINDS 1024681397
SE 27901 LA PAZ RD STE C ECHO N/A

SE 27901 LA PAZ RD STE C < 1/8 LAGUNA NIGUEL, CA 92677

0.102 mi.

541 ft. Site 10 of 31 in cluster E

Relative: FINDS:

Lower

Actual: Registry ID: 110070469791

157 ft.

Environmental Interest/Information System

RCRAInfo is a national information system that supports the Resource Conservation and Recovery Act (RCRA) program through the tracking of events and activities related to facilities that generate, transport, and treat, store, or dispose of hazardous waste. RCRAInfo allows RCRA

program staff to track the notification, permit, compliance, and

corrective action activities required under RCRA.

<u>Click this hyperlink</u> while viewing on your computer to access additional FINDS: detail in the EDR Site Report.

ECHO:

Envid: 1024681397 Registry ID: 110070469791

DFR URL: http://echo.epa.gov/detailed-facility-report?fid=110070469791

 E79
 SEA BREEZE CLEANERS/CO C LIGHTHOUSE INC
 RCRA NonGen / NLR
 1024812584

 SE
 27901 LA PAZ RD STE C
 CAL000300474

SE 27901 LA PAZ RD STE C < 1/8 LAGUNA NIGUEL, CA 92677

0.102 mi.

541 ft. Site 11 of 31 in cluster E

Relative: RCRA NonGen / NLR:

Lower Date form received by agency:11/18/2005

Actual: Facility name: SEA BREEZE CLEANERS/CO C LIGHTHOUSE INC

157 ft. Facility address: 27901 LA PAZ RD STE C

LAGUNA NIGUEL, CA 92677-3932

EPA ID: CAL000300474

Mailing address: 27901 LA PAZ RD #C

LAGUNA NIGUEL, CA 92677-0000

Contact: ANDREW JUNG

Contact address: 480 CAMINO DE ESTRELLA

SAN CLEMENTE, CA 92672

Contact country: Not reported Contact telephone: 949-310-2622

Contact email: SEABREEZECLEANERS@YAHOO.COM

EPA Region: 09

Classification: Non-Generator

Description: Handler: Non-Generators do not presently generate hazardous waste

Owner/Operator Summary:

Owner/operator name: ANDREW JUNG

Owner/operator address: 480 CAMINO DE ESTRELLA

SAN CLEMENTE, CA 92672

Owner/operator country: Not reported
Owner/operator telephone: 949-310-2622
Owner/operator email: Not reported
Owner/operator fax: Not reported

MAP FINDINGS Map ID

Direction Distance

EDR ID Number Elevation Site Database(s) **EPA ID Number**

SEA BREEZE CLEANERS/CO C LIGHTHOUSE INC (Continued)

1024812584

Owner/operator extension: Not reported Legal status: Other Owner/Operator Type: Operator Owner/Op start date: Not reported Owner/Op end date: Not reported

Owner/operator name: KILYUL JUNG

Owner/operator address: 480 CAMINO DE ESTRELLA

SAN CLEMENTE, CA 92672

Owner/operator country: Not reported Owner/operator telephone: 949-310-2622 Owner/operator email: Not reported Owner/operator fax: Not reported Owner/operator extension: Not reported Legal status: Other Owner/Operator Type: Owner Owner/Op start date: Not reported Owner/Op end date: Not reported

Handler Activities Summary:

U.S. importer of hazardous waste: No Mixed waste (haz. and radioactive): No Recycler of hazardous waste: Transporter of hazardous waste: Yes Treater, storer or disposer of HW: No Underground injection activity: No On-site burner exemption: No Furnace exemption: No Used oil fuel burner: No Used oil processor: No User oil refiner: No Used oil fuel marketer to burner: No Used oil Specification marketer: No Used oil transfer facility: No Used oil transporter: No

Violation Status: No violations found

E80 **CELEBRITY II CLEANERS DRYCLEANERS** S121695015 27901 LA PAZ RD SUITE C SE

< 1/8 **LAGUNA NIGUEL, CA 92677** 0.102 mi.

541 ft. Site 12 of 31 in cluster E

DRYCLEAN SOUTH COAST: Relative:

Lower Name: **CELEBRITY II CLEANERS** Address: 27901 LA PAZ RD SUITE C Actual: City, State, Zip: LAGUNA NIGUEL, CA 92677 157 ft.

Facility ID: 132729 Application Number: 401892 Permit Number: F52633 Status:

Representative Name: DONG HYUN JUEN Representative Telephone: 949 8315060 **INACTIVE** Permit Status: **BCAT Number:** 000603

BCAT Description: DRY CLEANING, DRY-TO-DRY NV, W/SIC, PERC

CCAT Number: Not reported N/A

Direction Distance

EDR ID Number Elevation Site **EPA ID Number** Database(s)

CELEBRITY II CLEANERS (Continued)

S121695015

CCAT Description: Not reported 434.43600464 UTM East: 3712.3989258 UTM North:

S113119780 E81 **CELEBRITY II CLEANERS** HAZNET SE

27901 LA PAZ RD STE C N/A

< 1/8 **LAGUNA NIGUEL, CA 92677**

0.102 mi.

Site 13 of 31 in cluster E 541 ft.

Relative: HAZNET:

Lower Name: **CELEBRITY II CLEANERS** Address: 27901 LA PAZ RD STE C Actual: 157 ft. City,State,Zip: LAGUNA NIGUEL, CA 92677

> Year: 2003

GEPAID: CAL000253080 Contact: JOHN JUEN - OWNER

Telephone: 9498315060 Mailing Name: Not reported

27901 LA PAZ RD STE C Mailing Address: Mailing City, St, Zip: LAGUNA NIGUEL, CA 92677

Gen County: Orange CAD980884183 TSD EPA ID: TSD County: Sacramento Tons: 0 1251

CA Waste Code: 211-Halogenated solvents (chloroforms, methyl chloride, perchloroethylene, etc)

Method: D99-Disposal, Other

Facility County: Orange

CELEBRITY II CLEANERS Name: Address: 27901 LA PAZ RD STE C City, State, Zip: LAGUNA NIGUEL, CA 92677

Year: 2003

GEPAID: CAL000253080 Contact: JOHN JUEN - OWNER

Telephone: 9498315060 Mailing Name: Not reported

Mailing Address: 27901 LA PAZ RD STE C Mailing City, St, Zip: LAGUNA NIGUEL, CA 92677

Gen County: Orange TSD EPA ID: CAD980884183 TSD County: Sacramento Tons: 0.1251

211-Halogenated solvents (chloroforms, methyl chloride, perchloroethylene, etc) CA Waste Code:

Method: D99-Disposal, Other

Facility County: Orange

Name: **CELEBRITY II CLEANERS** Address: 27901 LA PAZ RD STE C City,State,Zip: LAGUNA NIGUEL, CA 92677

Year:

GEPAID: CAL000253080 Contact: JOHN JUEN - OWNER

Telephone: 9498315060 Mailing Name: Not reported

Mailing Address: 27901 LA PAZ RD STE C Mailing City, St, Zip: LAGUNA NIGUEL, CA 92677

Gen County: Orange

Direction Distance

Distance Elevation Site EDR ID Number

EDR ID Number

EPA ID Number

CELEBRITY II CLEANERS (Continued)

S113119780

S121694804

N/A

TSD EPA ID: CAD980884183
TSD County: Sacramento
Tons: 0.06672

CA Waste Code: 211-Halogenated solvents (chloroforms, methyl chloride, perchloroethylene, etc)

Method: D99-Disposal, Other

Facility County: Orange

Name: CELEBRITY II CLEANERS
Address: 27901 LA PAZ RD STE C
City,State,Zip: LAGUNA NIGUEL, CA 92677

Year: 2002

GEPAID: CAL000253080 Contact: JOHN JUEN - OWNER

Telephone: 9498315060 Mailing Name: Not reported

Mailing Address: 27901 LA PAZ RD STE C Mailing City,St,Zip: LAGUNA NIGUEL, CA 92677

Gen County: Orange
TSD EPA ID: CAD980884183
TSD County: Sacramento
Tons: 0.06672

CA Waste Code: 211-Halogenated solvents (chloroforms, methyl chloride, perchloroethylene, etc)

Method: D99-Disposal, Other

Facility County: Orange

E82 LIDO CLEANERS, MICHAEL MAMELLI, DBA DRYCLEANERS

SE 27901 LA PAZ RD SUITE C

< 1/8 LAGUNA NIGUEL, CA 92677

0.102 mi.

541 ft. Site 14 of 31 in cluster E

Relative: DRYCLEAN SOUTH COAST:

Lower Name: LIDO CLEANERS, MICHAEL MAMELLI, DBA

Actual:Address:27901 LA PAZ RD SUITE C157 ft.City,State,Zip:LAGUNA NIGUEL, CA 92677

 Facility ID:
 127862

 Application Number:
 385398

 Permit Number:
 F39388

 Status:
 S

Representative Name: LARRY DIAZ
Representative Telephone: 949 2797952
Permit Status: INACTIVE
BCAT Number: 000603

BCAT Description: DRY CLEANING, DRY-TO-DRY NV, W/ SIC, PERC

CCAT Number: 04

CCAT Description: VAPOR RECOVERY UNIT COMPRESS & CONDENSE

UTM East: 434.43600464 UTM North: 3712.3989258

Direction Distance

EDR ID Number Elevation Site **EPA ID Number** Database(s)

E83 LIDO CLEANERS, JSMI JIN INT'L INC **DRYCLEANERS** S121695343 SE

27901 LA PAZ RD SUITE C N/A

< 1/8 LAGUNA NIGUEL, CA 92677

0.102 mi.

541 ft. Site 15 of 31 in cluster E

Relative: DRYCLEAN SOUTH COAST:

Lower LIDO CLEANERS, JSMI JIN INT'L INC Name: 27901 LA PAZ RD SUITE C Address:

Actual: LAGUNA NIGUEL, CA 92677 City,State,Zip: 157 ft.

Facility ID: 138630 **Application Number:** 422272 F65707 Permit Number: Status: S

PAUL PARK Representative Name: Representative Telephone: 949 8315060 Permit Status: **INACTIVE BCAT Number:** 000603

BCAT Description: DRY CLEANING, DRY-TO-DRY NV, W/SIC, PERC

CCAT Number: Not reported **CCAT Description:** Not reported UTM East: 434.43600464 UTM North: 3712.3989258

E84 **LIDO CLEANERS** HAZNET \$113136364 N/A

SE 27901 LA PAZ RD STE C < 1/8 LAGUNA NIGUEL, CA 92677

0.102 mi.

541 ft. Site 16 of 31 in cluster E

Relative: HAZNET:

Lower Name: LIDO CLEANERS Address: 27901 LA PAZ RD STE C Actual: City, State, Zip: LAGUNA NIGUEL, CA 92677 157 ft.

Year: 2005

GEPAID: CAL000292112 Contact: LEONARD LEE Telephone: 9498315060 Mailing Name: Not reported Mailing Address: 39 FLEURANCE ST

Mailing City, St, Zip: LAGUNA NIGUEL, CA 92677

Gen County: Orange TSD EPA ID: AZD009015389

TSD County: Tons:

CA Waste Code: 741-Liquids with halogenated organic compounds >= 1,000 Mg./L

R01-Recycler Method: Facility County: Orange

LIDO CLEANERS Name: Address: 27901 LA PAZ RD STE C City,State,Zip: LAGUNA NIGUEL, CA 92677

Year: 2005

GEPAID: CAL000292112 Contact: LEONARD LEE Telephone: 9498315060 Mailing Name: Not reported Mailing Address: 39 FLEURANCE ST

Mailing City, St, Zip: LAGUNA NIGUEL, CA 92677

Gen County: Orange

Direction Distance

EDR ID Number Elevation Site Database(s) **EPA ID Number**

LIDO CLEANERS (Continued) S113136364

TSD EPA ID: AZD009015389

TSD County: 99 Tons: 0.2502

CA Waste Code: 741-Liquids with halogenated organic compounds >= 1,000 Mg./L

Method: R01-Recycler Facility County: Orange

E85 **PARS CLEANERS EDR Hist Cleaner** 1020059387 SE

27901 LA PAZ RD N/A

< 1/8 LAGUNA NIGUEL, CA 92677

0.102 mi.

541 ft. Site 17 of 31 in cluster E

Relative: Lower

EDR Hist Cleaner

Year: Name: Type: Actual:

1999 PARS CLEANERS 157 ft.

Drycleaning Plants, Except Rugs 2000 PARS CLEANERS Drycleaning Plants, Except Rugs Drycleaning Plants, Except Rugs 2001 PARS CLEANERS 2002 PARS CLEANERS Drycleaning Plants, Except Rugs Drycleaning Plants, Except Rugs 2003 PARS CLEANERS 2004 PARS CLEANERS Drycleaning Plants, Except Rugs Drycleaning Plants, Except Rugs 2005 PARS CLEANERS Drycleaning Plants, Except Rugs 2006 PARS CLEANERS Drycleaning Plants, Except Rugs 2007 PARS CLEANERS Drycleaning Plants, Except Rugs 2010 PARS CLEANERS 2011 PARS CLEANERS Drycleaning Plants, Except Rugs Drycleaning Plants, Except Rugs 2012 PARS CLEANERS

DRYCLEANERS S121695538 E86 LIDO CLEANERS, OAK LEE

SE **27901 LA PAZ RD STE 2C** < 1/8 LAGUNA NIGUEL, CA 92677

0.102 mi.

541 ft. Site 18 of 31 in cluster E

DRYCLEAN SOUTH COAST: Relative:

Lower LIDO CLEANERS, OAK LEE Name: Address: 27901 LA PAZ RD STE 2C Actual:

City,State,Zip: LAGUNA NIGUEL, CA 92677 157 ft. Facility ID: 141961

> Application Number: 434489 Permit Number: F72362 Status:

Representative Name: OAK LEE OR LEONARD LEE

Representative Telephone: 949 8315060 Permit Status: **INACTIVE BCAT Number:** 000603

BCAT Description: DRY CLEANING, DRY-TO-DRY NV, W/SIC, PERC

CCAT Number: Not reported Not reported **CCAT Description: UTM East:** 434.43600464 UTM North: 3712.3989258 N/A

Direction Distance

EDR ID Number Elevation Site **EPA ID Number** Database(s)

E87 LAGUNA NIGUEL DENTAL GROUP AND ORTHODONTICS FINDS 1024634274 SE **ECHO** N/A

27901 LA PAZ RD STE D LAGUNA NIGUEL, CA 92677 < 1/8

0.102 mi.

541 ft. Site 19 of 31 in cluster E

Relative: FINDS:

Lower

Registry ID: 110070422661 Actual:

157 ft.

Environmental Interest/Information System

RCRAInfo is a national information system that supports the Resource Conservation and Recovery Act (RCRA) program through the tracking of events and activities related to facilities that generate, transport, and treat, store, or dispose of hazardous waste. RCRAInfo allows RCRA

program staff to track the notification, permit, compliance, and

corrective action activities required under RCRA.

Click this hyperlink while viewing on your computer to access additional FINDS: detail in the EDR Site Report.

ECHO:

Envid: 1024634274 Registry ID: 110070422661

DFR URL: http://echo.epa.gov/detailed-facility-report?fid=110070422661

E88 LAGUNA NIGUEL DENTAL GROUP AND ORTHODONTICS RCRA NonGen / NLR

SE 27901 LA PAZ RD STE D < 1/8

LAGUNA NIGUEL, CA 92677

0.102 mi.

541 ft. Site 20 of 31 in cluster E Relative: RCRA NonGen / NLR:

Lower Date form received by agency:11/19/2015

LAGUNA NIGUEL DENTAL GROUP AND ORTHODONTICS Facility name: Actual:

Facility address: 27901 LA PAZ RD STE D 157 ft.

LAGUNA NIGUEL, CA 92677

EPA ID: CAL000412458 Mailing address: 1700 RED HILL AVE

IRVINE, CA 92614

Contact: KARLENE BELANI Contact address: 27901 LA PAZ RD STE D LAGUNA NIGUEL, CA 92677

Contact country: Not reported Contact telephone: 949-389-9195 Contact email: RISK@PACDEN.COM

EPA Region:

Classification: Non-Generator

Description: Handler: Non-Generators do not presently generate hazardous waste

Owner/Operator Summary:

Owner/operator name: KARLENE BELANI Owner/operator address: 27901 LA PAZ RD STE D LAGUNA NIGUEL, CA 92677

Owner/operator country: Not reported 949-389-9195 Owner/operator telephone: Owner/operator email: Not reported Owner/operator fax: Not reported

1024853054

CAL000412458

Direction Distance

EDR ID Number Elevation Site Database(s) **EPA ID Number**

LAGUNA NIGUEL DENTAL GROUP AND ORTHODONTICS (Continued)

1024853054

Owner/operator extension: Not reported Legal status: Other Owner/Operator Type: Operator Owner/Op start date: Not reported Owner/Op end date: Not reported

TAHERIAN AND SHARIFIAN DENTAL CORP Owner/operator name:

Owner/operator address: 27901 LA PAZ RD STE D

LAGUNA NIGUEL, CA 92677

Owner/operator country: Not reported Owner/operator telephone: 949-389-9195 Owner/operator email: Not reported Owner/operator fax: Not reported Owner/operator extension: Not reported Legal status: Other Owner/Operator Type: Owner Owner/Op start date: Not reported Owner/Op end date: Not reported

Handler Activities Summary:

U.S. importer of hazardous waste: No Mixed waste (haz. and radioactive): No Recycler of hazardous waste: Transporter of hazardous waste: Yes Treater, storer or disposer of HW: No Underground injection activity: No On-site burner exemption: No Furnace exemption: No Used oil fuel burner: No Used oil processor: No User oil refiner: No Used oil fuel marketer to burner: No Used oil Specification marketer: No Used oil transfer facility: No Used oil transporter: No

Violation Status: No violations found

E89 LAGUNA NIGUEL DENTAL GROUP

27901 LA PAZ RD STE D **LAGUNA NIGUEL, CA 92677**

0.102 mi.

SE

< 1/8

541 ft. Site 21 of 31 in cluster E

HAZNET: Relative:

Lower Name: LAGUNA NIGUEL DENTAL GROUP

Address: 27901 LA PAZ RD STE D Actual:

City, State, Zip: LAGUNA NIGUEL, CA 926770000 157 ft.

> Year: 2007

GEPAID: CAL000223027 Contact: DR ALEX SHARIFAN

9493899195 Telephone: Mailing Name: Not reported

Mailing Address: 2860 MICHELLE STE 200 Mailing City, St, Zip: IRVINE, CA 926061008

Gen County: Orange TSD EPA ID: TXD077603371

99 TSD County:

HAZNET

S113112520

N/A

Direction Distance

EDR ID Number Elevation Site Database(s) **EPA ID Number**

LAGUNA NIGUEL DENTAL GROUP (Continued)

S113112520

Tons: 0.0025

CA Waste Code: 352-Other organic solids

H141-Storage, Bulking, And/Or Transfer Off Site--No Treatment/Reovery Method:

(H010-H129) Or (H131-H135)

Facility County: Orange

LAGUNA NIGUEL DENTAL GROUP Name:

Address: 27901 LA PAZ RD STE D LAGUNA NIGUEL, CA 926770000 City,State,Zip:

Year: 2007

GEPAID: CAL000223027 DR ALEX SHARIFAN Contact:

Telephone: 9493899195 Mailing Name: Not reported

Mailing Address: 2860 MICHELLE STE 200 Mailing City, St, Zip: IRVINE, CA 926061008

Gen County: Orange TXD077603371 TSD EPA ID:

TSD County: 99 Tons: 0.0025

CA Waste Code: 352-Other organic solids

Method: H141-Storage, Bulking, And/Or Transfer Off Site--No Treatment/Reovery

(H010-H129) Or (H131-H135)

Facility County: Orange

Name: LAGUNA NIGUEL DENTAL GROUP

Address: 27901 LA PAZ RD STE D City,State,Zip: LAGUNA NIGUEL, CA 926770000

Year: 2003

CAL000223027 GEPAID: DR ALEX SHARIFAN Contact:

Telephone: 9493899195 Mailing Name: Not reported

Mailing Address: 2860 MICHELLE STE 200 IRVINE, CA 926061008 Mailing City, St, Zip:

Gen County: Orange TSD EPA ID: CAL000175030 TSD County: Santa Clara Tons: 0.02085

CA Waste Code: 181-Other inorganic solid waste

H01-Transfer Station Method:

Facility County: Orange

Name: LAGUNA NIGUEL DENTAL GROUP

27901 LA PAZ RD STE D Address:

City, State, Zip: LAGUNA NIGUEL, CA 926770000

Year: 2003

GEPAID: CAL000223027 Contact: DR ALEX SHARIFAN

9493899195 Telephone: Mailing Name: Not reported

Mailing Address: 2860 MICHELLE STE 200 IRVINE, CA 926061008 Mailing City, St, Zip:

Gen County: Orange CAL000175030 TSD EPA ID: TSD County: Santa Clara Tons: 0.02085

Direction Distance

EDR ID Number Elevation Site **EPA ID Number** Database(s)

LAGUNA NIGUEL DENTAL GROUP (Continued)

CA Waste Code: 181-Other inorganic solid waste

Method: H01-Transfer Station

Facility County: Orange

SEA BREEZE CLEANERS/CO C LIGHTHOUSE INC DRYCLEANERS E90 S113112096

SE 27901 LA PAZ RD STE C **HAZNET** N/A

< 1/8 **LAGUNA NIGUEL, CA 92677**

0.102 mi.

Site 22 of 31 in cluster E 541 ft.

Relative: DRYCLEANERS:

Lower SEA BREEZE CLEANERS/CO C LIGHTHOUSE INC Name:

Address: 27901 LA PAZ RD STE C Actual: LAGUNA NIGUEL, CA 926773932 City,State,Zip: 157 ft.

EPA Id: CAL000300474

NAICS Code: 81232

NAICS Description: Drycleaning and Laundry Services (except Coin-Operated)

SIC Code:

SIC Description: Power Laundries, Family and Commercial

11/18/2005 Create Date: Facility Active: Yes Inactive Date: Not reported

Facility Addr2: Not reported KILYUL JUNG Owner Name:

Owner Address: 480 CAMINO DE ESTRELLA

Owner Address 2: Not reported Owner Telephone: 9493102622 Contact Name: ANDREW JUNG

480 CAMINO DE ESTRELLA Contact Address:

Contact Address 2: Not reported Contact Telephone: 9493102622 Mailing Name: Not reported Mailing Address 1: 27901 LA PAZ RD #C

Mailing Address 2: Not reported Mailing City: LAGUNA NIGUEL

Mailing State: CA 926770000 Mailing Zip: Owner Fax: Not reported

Region Code: 4

HAZNET:

LIDO CLEANERS Name:

27901 LA PAZ RD STE C Address:

City,State,Zip: LAGUNA NIGUEL, CA 926770000

Year:

GEPAID: CAL000222089

Contact: LARRY DIAZ-GENERAL MGR

9498315060 Telephone: Mailing Name: Not reported

Mailing Address: 27901 LA PAZ RD STE C Mailing City, St, Zip: LAGUNA NIGUEL, CA 926770000

Gen County: Orange IND000646943 TSD EPA ID:

TSD County: 99 Tons:

CA Waste Code: 741-Liquids with halogenated organic compounds >= 1,000 Mg./L

Method:

S113112520

Direction Distance

Elevation Site Database(s) EPA ID Number

SEA BREEZE CLEANERS/CO C LIGHTHOUSE INC (Continued)

S113112096

EDR ID Number

Facility County: Orange

Name: LIDO CLEANERS
Address: 27901 LA PAZ RD STE C
City,State,Zip: LAGUNA NIGUEL, CA 926770000

Year: 2004

GEPAID: CAL000222089

Contact: LARRY DIAZ-GENERAL MGR

Telephone: 9498315060 Mailing Name: Not reported

Mailing Address: 27901 LA PAZ RD STE C
Mailing City,St,Zip: LAGUNA NIGUEL, CA 926770000

Gen County: Orange TSD EPA ID: IND000646943

TSD County: 99 Tons: 0.225

CA Waste Code: 751-Solids or sludges with halogenated organic compounds >= 1,000 Mg./L

Method: D80-Disposal, Land Fill

Facility County: Orange

Name: LIDO CLEANERS

Address: 27901 LA PAZ RD STE C

City, State, Zip: LAGUNA NIGUEL, CA 926770000

Year: 2004

GEPAID: CAL000222089

Contact: LARRY DIAZ-GENERAL MGR

Telephone: 9498315060 Mailing Name: Not reported

Mailing Address: 27901 LA PAZ RD STE C
Mailing City,St,Zip: LAGUNA NIGUEL, CA 926770000

Gen County: Orange TSD EPA ID: IND000646943

TSD County: 99 Tons: 0.22935

CA Waste Code: 741-Liquids with halogenated organic compounds >= 1,000 Mg./L

Method: -

Facility County: Orange

Name: LIDO CLEANERS
Address: 27901 LA PAZ RD STE C
City,State,Zip: LAGUNA NIGUEL, CA 926770000

Year: 2004

GEPAID: CAL000222089

Contact: LARRY DIAZ-GENERAL MGR

Telephone: 9498315060 Mailing Name: Not reported

Mailing Address: 27901 LA PAZ RD STE C

Mailing City, St, Zip: LAGUNA NIGUEL, CA 926770000

Gen County: Orange
TSD EPA ID: IND000646943
TSD County: 99
Tons: 0.35445

CA Waste Code: 741-Liquids with halogenated organic compounds >= 1,000 Mg./L

Method: R01-Recycler Facility County: Orange

Name: LIDO CLEANERS

Direction Distance

EDR ID Number Elevation Site Database(s) **EPA ID Number**

SEA BREEZE CLEANERS/CO C LIGHTHOUSE INC (Continued)

S113112096

Address: 27901 LA PAZ RD STE C City,State,Zip: LAGUNA NIGUEL, CA 926770000

Year: 2004

GEPAID: CAL000222089

Contact: LARRY DIAZ-GENERAL MGR

Telephone: 9498315060 Mailing Name: Not reported

Mailing Address: 27901 LA PAZ RD STE C Mailing City,St,Zip: LAGUNA NIGUEL, CA 926770000

Gen County: Orange IND000646943 TSD EPA ID:

99 TSD County: Tons: 0.225

CA Waste Code: 751-Solids or sludges with halogenated organic compounds >= 1,000 Mg./L

Method: D80-Disposal, Land Fill

Facility County: Orange

> Click this hyperlink while viewing on your computer to access 7 additional CA_HAZNET: record(s) in the EDR Site Report.

E91 SEABREEZE CLEANERS DRYCLEANERS \$121695797 N/A

SE **27901 LA PAZ RD STE 2C** < 1/8 LAGUNA NIGUEL, CA 92677

0.102 mi.

541 ft. Site 23 of 31 in cluster E

Relative: DRYCLEAN SOUTH COAST:

Lower Name: SEABREEZE CLEANERS 27901 LA PAZ RD STE 2C Address: Actual: City,State,Zip: LAGUNA NIGUEL, CA 92677 157 ft. Facility ID: 146131

> Application Number: 449498 Permit Number: F78902 Status: Representative Name: KIL JUNG Representative Telephone: 323 7020796 Permit Status: **ACTIVE BCAT Number:** 000233

BCAT Description: DRY CLEANING EQUIP PETROLEUM SOLVENT

CCAT Number: Not reported **CCAT Description:** Not reported **UTM East:** 434.44000244 UTM North: 3712.4099121

SEABREEZE CLEANERS Name: Address: 27901 LA PAZ RD STE 2C City,State,Zip: LAGUNA NIGUEL, CA 92677

146131 Facility ID: Application Number: 449497 Permit Number: F78788 Status: **KIL JUNG** Representative Name: Representative Telephone: 323 7020796 **INACTIVE** Permit Status:

BCAT Number: 000603 **BCAT Description:** DRY CLEANING, DRY-TO-DRY NV, W/SIC, PERC

CCAT Number: Not reported **CCAT Description:** Not reported

Direction Distance

EDR ID Number Elevation Site Database(s) **EPA ID Number**

SEABREEZE CLEANERS (Continued)

S121695797

UTM East: 434.44000244 3712.4099121 UTM North:

LIDO CLEANERS DRYCLEANERS S105807883 E92 27901 LA PAZ RD STE C SF N/A

< 1/8 **LAGUNA NIGUEL, CA 92677**

0.102 mi.

541 ft. Site 24 of 31 in cluster E

Relative: DRYCLEANERS:

Lower **CELEBRITY II CLEANERS** Name: Address: 27901 LA PAZ RD STE C Actual: City, State, Zip: LAGUNA NIGUEL, CA 92677 157 ft.

EPA Id: CAL000253080

NAICS Code: 81232

NAICS Description: Drycleaning and Laundry Services (except Coin-Operated)

SIC Code:

SIC Description: Power Laundries, Family and Commercial

Create Date: 05/31/2002 Facility Active: Nο Inactive Date: 06/30/2003 Facility Addr2: Not reported JOHN JUEN Owner Name:

Owner Address: 27901 LA PAZ RD STE C

Owner Address 2: Not reported 9498315060 Owner Telephone:

Contact Name: JOHN JUEN - OWNER Contact Address: 27901 LA PAZ RD STE C

Contact Address 2: Not reported Contact Telephone: 9498315060 Mailing Name: Not reported

27901 LA PAZ RD STE C Mailing Address 1:

Mailing Address 2: Not reported Mailing City: LAGUNA NIGUEL

Mailing State: CA Mailing Zip: 92677 Owner Fax: Not reported

Region Code:

LIDO CLEANERS Name: Address: 27901 LA PAZ RD STE C City, State, Zip: LAGUNA NIGUEL, CA 92677

EPA Id: CAL000292112

NAICS Code: 81232

NAICS Description: Drycleaning and Laundry Services (except Coin-Operated)

SIC Code:

SIC Description: Power Laundries, Family and Commercial

03/11/2005 Create Date: Facility Active: No Inactive Date: 06/30/2006 Facility Addr2: Not reported Owner Name: OAK LEE

Owner Address: 39 FLEURANCE ST Owner Address 2: Not reported Owner Telephone: 9494959313 Contact Name: LEONARD LEE Contact Address: 39 FLEURANCE ST Contact Address 2: Not reported

Direction Distance

EDR ID Number Elevation Site Database(s) **EPA ID Number**

LIDO CLEANERS (Continued) S105807883

Contact Telephone: 9498315060 Mailing Name: Not reported Mailing Address 1: 39 FLEURANCE ST Mailing Address 2: Not reported Mailing City: LAGUNA NIGUEL

Mailing State: CA Mailing Zip: 92677 Owner Fax: Not reported

Region Code: 4

C93 **BIRTCHER NIGUEL FACILITY** LUST S102425278

ENE 27611 LA PAZ RD **HIST CORTESE** N/A

< 1/8 LAGUNA NIGUEL, CA 92677 **CERS**

0.106 mi.

Site 6 of 15 in cluster C 558 ft.

Relative: LUST: Lower Name: **BIRTCHER NIGUEL CORP**

Address: 27611 LA PAZ Actual:

City,State,Zip: 178 ft.

LAGUNA NIGUEL, CA 92677 Lead Agency: ORANGE COUNTY LOP Case Type: **LUST Cleanup Site**

> Geo Track: http://geotracker.waterboards.ca.gov/profile_report.asp?global_id=T0605902518

Global Id: T0605902518 Latitude: 33.5624824 -117.708205 Longitude:

Status: Completed - Case Closed

Status Date: 07/23/1996 Case Worker: KL RB Case Number: 9UT3160

Local Agency: ORANGE COUNTY LOP

File Location: Local Agency Local Case Number: 96UT017 Potential Media Affect: Soil Potential Contaminants of Concern: Gasoline Site History: Not reported

LUST:

T0605902518 Global Id:

Contact Type: Local Agency Caseworker Contact Name: JAMES STROZIER ORANGE COUNTY LOP Organization Name: 1241 E. DYER ROAD SUITE 120 Address:

City: SANTA ANA Email: jstrozier@ochca.com

Phone Number: 7144336273

Global Id: T0605902518

Contact Type: Local Agency Caseworker Contact Name: **KEVIN LAMBERT** Organization Name: ORANGE COUNTY LOP 1241 E DYER ROAD SUITE 120 Address:

City: SANTA ANA Email: klambert@ochca.com

Phone Number: 7144336261

LUST:

Global Id: T0605902518

Direction Distance

EDR ID Number Elevation Site Database(s) **EPA ID Number**

BIRTCHER NIGUEL FACILITY (Continued)

S102425278

Action Type: Other 05/01/1996 Date: Action: Leak Discovery

T0605902518 Global Id: Action Type: Other 05/01/1996 Date: Action: Leak Reported

Global Id: T0605902518 Action Type: **ENFORCEMENT** 07/23/1996 Date:

Action: Closure/No Further Action Letter

LUST:

Global Id: T0605902518

Status: Completed - Case Closed

Status Date: 07/23/1996

Global Id: T0605902518

Open - Case Begin Date Status:

05/01/1996 Status Date:

LUST REG 9:

Region:

Status: Case Closed 9UT3160 Case Number: 96UT17 Local Case:

Regular Gasoline Substance: Qty Leaked: Not reported

Abate Method: Excavate and Dispose - remove contaminated soil and dispose in

approved site

Local Agency: Orange How Found: Not reported How Stopped: Not reported Source: Not reported Cause: Not reported Lead Agency: Local Agency

Case Type: Other ground water affected

Date Found: 05/01/1996

Date Stopped: / /

05/08/1996 Confirm Date: Submit Workplan: Not reported

Prelim Assess: 11

Desc Pollution: Not reported

Remed Plan:

Not reported Remed Action: Began Monitor: Not reported 05/08/1996 Release Date: Enforce Date: Not reported 7/23/96 Closed Date: Enforce Type: Not reported Pilot Program: LOP Basin Number: 901.13 GW Depth: 20'

Direction Distance

Elevation Site Database(s) EPA ID Number

BIRTCHER NIGUEL FACILITY (Continued)

S102425278

EDR ID Number

Beneficial Use: MUNBU
NPDES Number: Not reported
Priority: Not reported

File Dispn: Administratively opened on database, however no file physically exists

Interim Remedial Actions: Not reported Cleanup and Abatement order Number: Not reported Waste Discharge Requirement Number: Not reported

HIST CORTESE:

edr_fname: BIRTCHER NIGUEL FACILITY
edr_fadd1: 27611 LA PAZ
City,State,Zip: LAGUNA NIGUEL, CA 92705

Region: CORTESE
Facility County Code: 30
Reg By: LTNKA
Reg Id: 9UT3160

CERS:

Name: BIRTCHER NIGUEL CORP

Address: 27611 LA PAZ

City, State, Zip: LAGUNA NIGUEL, CA 92677

Site ID: 225642

CERS ID: T0605902518

CERS Description: Leaking Underground Storage Tank Cleanup Site

Affiliation:

Affiliation Type Desc: Local Agency Caseworker

Entity Name: KEVIN LAMBERT - ORANGE COUNTY LOP

Entity Title: Not reported

Affiliation Address: 1241 E DYER ROAD SUITE 120

Affiliation City: SANTA ANA

Affiliation State: CA

Affiliation Country: Not reported
Affiliation Zip: Not reported
Affiliation Phone: 7144336261

Affiliation Type Desc: Local Agency Caseworker

Entity Name: JAMES STROZIER - ORANGE COUNTY LOP

Entity Title: Not reported

Affiliation Address: 1241 E. DYER ROAD SUITE 120

Affiliation City: SANTA ANA

Affiliation State: CA

Affiliation Country: Not reported Affiliation Zip: Not reported Affiliation Phone: 7144336273

C94 BIRTCHER NIGUEL CORP RGA LUST S114583444

ENE 27611 LA PAZ RD < 1/8 LAGUNA NIGUEL, CA

0.106 mi.

558 ft. Site 7 of 15 in cluster C

Relative: RGA LUST:

Lower Name: BIRTCHER NIGUEL CORP

Actual: Address: 27611 LA PAZ RD 178 ft. City: LAGUNA NIGUEL

N/A

Direction Distance

Distance Elevation Site EDR ID Number

EDR ID Number

EPA ID Number

BIRTCHER NIGUEL CORP (Continued) S114583444

State: LAGUNA NIGUEL

2003 BIRTCHER NIGUEL CORP 27611 LA PAZ RD

C95 INTERTEK TESTING SERVICES INC HAZNET S112916209

ENE 27611 LA PAZ RD STE B < 1/8 LAGUNA NIGUEL, CA 92677

0.106 mi.

558 ft. Site 8 of 15 in cluster C

Relative: HAZNET:

Lower Name: INTERTEK TESTING SERVICES INC

 Actual:
 Address:
 27611 LA PAZ RD STE B

 178 ft.
 City,State,Zip:
 LAGUNA NIGUEL, CA 926770000

Year: 2002

GEPAID: CAC002368351
Contact: OCTAVE VILLAR
Telephone: 9493491684
Mailing Name: Not reported

Mailing Address: 27611 LA PAZ RD STE B
Mailing City,St,Zip: LAGUNA NIGUEL, CA 926770000

Gen County: Orange TSD EPA ID: AZD980892731

TSD County: 99 Tons: 0.108

CA Waste Code: 214-Unspecified solvent mixture

Method: R01-Recycler Facility County: Orange

Name: INTERTEK TESTING SERVICES INC

Address: 27611 LA PAZ RD STE B

City, State, Zip: LAGUNA NIGUEL, CA 926770000

Year: 2002

GEPAID: CAC002368351
Contact: OCTAVE VILLAR
Telephone: 9493491684
Mailing Name: Not reported

Mailing Address: 27611 LA PAZ RD STE B
Mailing City,St,Zip: LAGUNA NIGUEL, CA 926770000

Gen County: Orange
TSD EPA ID: AZD980892731

TSD County: 99 Tons: 0.05838

CA Waste Code: 181-Other inorganic solid waste

Method: R01-Recycler Facility County: Orange

Name: INTERTEK TESTING SERVICES INC

Address: 27611 LA PAZ RD STE B
City,State,Zip: LAGUNA NIGUEL, CA 926770000

Year: 2002

GEPAID: CAC002368351
Contact: OCTAVE VILLAR
Telephone: 9493491684
Mailing Name: Not reported

Mailing Address: 27611 LA PAZ RD STE B

Mailing City, St, Zip: LAGUNA NIGUEL, CA 926770000

Gen County: Orange

TSD EPA ID: AZD980892731

N/A

Direction Distance

EDR ID Number Elevation Site **EPA ID Number** Database(s)

INTERTEK TESTING SERVICES INC (Continued)

S112916209

TSD County: 99 0.108 Tons:

CA Waste Code: 214-Unspecified solvent mixture

Method: R01-Recycler Facility County: Orange

INTERTEK TESTING SERVICES INC Name:

Address: 27611 LA PAZ RD STE B

City,State,Zip: LAGUNA NIGUEL, CA 926770000

Year: 2002

GEPAID: CAC002368351 Contact: OCTAVE VILLAR Telephone: 9493491684 Mailing Name: Not reported

Mailing Address: 27611 LA PAZ RD STE B Mailing City, St, Zip: LAGUNA NIGUEL, CA 926770000

Gen County: Orange TSD EPA ID: AZD980892731

TSD County: 99 Tons: 0.05838

CA Waste Code: 181-Other inorganic solid waste

R01-Recycler Method: Facility County: Orange

Name: INTERTEK TESTING SERVICES INC

27611 LA PAZ RD STE B Address:

City,State,Zip: LAGUNA NIGUEL, CA 926770000

Year: 2001

GEPAID: CAC002368351 Contact: OCTAVE VILLAR Telephone: 9493491684 Mailing Name: Not reported

Mailing Address: 27611 LA PAZ RD STE B Mailing City, St, Zip: LAGUNA NIGUEL, CA 926770000

Gen County: Orange TSD EPA ID: AZD980892731

TSD County: 99 Tons: 0.0625

CA Waste Code: 791-Liquids with pH <= 2

Method:

Facility County: Orange

> Click this hyperlink while viewing on your computer to access 3 additional CA HAZNET: record(s) in the EDR Site Report.

C96 **BIRTCHER NIGUEL CORP ENE 27611 LA PAZ RD**

< 1/8 **LAGUNA NIGUEL, CA 92677**

0.106 mi.

558 ft. Site 9 of 15 in cluster C Relative: ORANGE CO. LUST:

Lower Name: **BIRTCHER NIGUEL CORP**

Address: 27611 LA PAZ RD Actual:

City,State,Zip: LAGUNA NIGUEL, CA 92677 178 ft.

> Region: **ORANGE** 96UT017 Facility Id:

Released Substance: Gasoline-Automotive (motor gasoline and additives), leaded & unleaded

S113473549

N/A

LUST

Direction Distance

Distance Elevation Site EDR ID Number

Database(s) EPA ID Number

BIRTCHER NIGUEL CORP (Continued) S113473549

Date Closed: 07/23/1996
Record ID: RO0001372

C97 BIRTCHER NIGUEL CORP RGA LUST S114583445
ENE 27611 LA PAZ N/A

ENE 27611 LA PAZ < 1/8 LAGUNA NIGUEL, CA

0.106 mi.

558 ft. Site 10 of 15 in cluster C

Relative: RGA LUST:

Lower Name: BIRTCHER NIGUEL CORP

Actual: Address: 27611 LA PAZ
178 ft. City: LAGUNA NIGUEL
State: LAGUNA NIGUEL

2012 BIRTCHER NIGUEL CORP 27611 LA PAZ

Name: BIRTCHER NIGUEL CORP

Address: 27611 LA PAZ
City: LAGUNA NIGUEL
State: LAGUNA NIGUEL

2011 BIRTCHER NIGUEL CORP 27611 LA PAZ

Name: BIRTCHER NIGUEL CORP

Address: 27611 LA PAZ
City: LAGUNA NIGUEL
State: LAGUNA NIGUEL

2010 BIRTCHER NIGUEL CORP 27611 LA PAZ

Name: BIRTCHER NIGUEL CORP

Address: 27611 LA PAZ
City: LAGUNA NIGUEL
State: LAGUNA NIGUEL

2009 BIRTCHER NIGUEL CORP 27611 LA PAZ

Name: BIRTCHER NIGUEL CORP

Address: 27611 LA PAZ
City: LAGUNA NIGUEL
State: LAGUNA NIGUEL

2008 BIRTCHER NIGUEL CORP 27611 LA PAZ

Name: BIRTCHER NIGUEL CORP

Address: 27611 LA PAZ
City: LAGUNA NIGUEL
State: LAGUNA NIGUEL

2007 BIRTCHER NIGUEL CORP 27611 LA PAZ

Name: BIRTCHER NIGUEL CORP

Address: 27611 LA PAZ
City: LAGUNA NIGUEL
State: LAGUNA NIGUEL

2006 BIRTCHER NIGUEL CORP 27611 LA PAZ

Name: BIRTCHER NIGUEL CORP

Address: 27611 LA PAZ
City: LAGUNA NIGUEL
State: LAGUNA NIGUEL

2005 BIRTCHER NIGUEL CORP 27611 LA PAZ

Direction Distance

EDR ID Number Elevation Site **EPA ID Number** Database(s)

C98 INTERTEK TESTING SERVICES INC HAZNET S112954706 **ENE** N/A

27611 LA PAZ RD STE B LAGUNA NIGUEL, CA 92677

0.106 mi.

< 1/8

558 ft. Site 11 of 15 in cluster C

Relative: HAZNET:

Lower INTERTEK TESTING SERVICES INC Name:

Address: 27611 LA PAZ RD STE B Actual:

City,State,Zip: LAGUNA NIGUEL, CA 926770000 178 ft.

> Year: 2006

GEPAID: CAC002605622 Contact: **BILL BOCCHINI** Telephone: 9494484100 Mailing Name: Not reported

Mailing Address: 27611 LA PAZ RD STE B Mailing City, St, Zip: LAGUNA NIGUEL, CA 926770000

Gen County: Orange AZD009015389 TSD EPA ID:

TSD County: 99 Tons: 0.00417

CA Waste Code: 791-Liquids with pH <= 2

Method: R01-Recycler Facility County: Orange

Name: INTERTEK TESTING SERVICES INC

Address: 27611 LA PAZ RD STE B City,State,Zip: LAGUNA NIGUEL, CA 926770000

Year: 2006

GEPAID: CAC002605622 Contact: **BILL BOCCHINI** 9494484100 Telephone: Not reported Mailing Name:

27611 LA PAZ RD STE B Mailing Address: Mailing City, St, Zip: LAGUNA NIGUEL, CA 926770000

Gen County: Orange AZD009015389 TSD EPA ID:

TSD County: 99 0.00417 Tons:

CA Waste Code: 791-Liquids with pH <= 2

Method: R01-Recycler Facility County: Orange

C99 U003778818 **BIRTCHER** UST **ENE** 27611 LA PAZ RD **SWEEPS UST** N/A

< 1/8 LAGUNA NIGUEL, CA 92677

0.106 mi.

558 ft. Site 12 of 15 in cluster C

UST: Relative:

Lower Name: **BIRTCHER** Address: 27611 LA PAZ RD Actual: 178 ft.

City, State, Zip: LAGUNA NIGUEL, CA 92677

Facility ID: 11042

ORANGE COUNTY Permitting Agency: Latitude: 33.5642921 Longitude: -117.7073876

SWEEPS UST:

Direction Distance

Elevation Site Database(s) EPA ID Number

BIRTCHER (Continued) U003778818

Name: BIRTCHER
Address: 27611 LA PAZ RD
City: LAGUNA NIGUEL

Status: Active Comp Number: 11042 Number: 9

Board Of Equalization: Not reported Referral Date: 09-30-92 Action Date: 09-15-92 Created Date: 02-29-88 Owner Tank Id: Not reported

SWRCB Tank Id: 30-000-011042-000001

Tank Status: A
Capacity: 6000
Active Date: Not reported
Tank Use: M.V. FUEL

STG: P
Content: DIESEL
Number Of Tanks: 2

Name: BIRTCHER
Address: 27611 LA PAZ RD
City: LAGUNA NIGUEL

Status: Active Comp Number: 11042 Number: 9

Board Of Equalization: Not reported Referral Date: 09-30-92 Action Date: 09-15-92 Created Date: 02-29-88 Owner Tank Id: Not reported

SWRCB Tank Id: 30-000-011042-000002

Tank Status: A
Capacity: 6000
Active Date: Not reported
Tank Use: M.V. FUEL
STG: P

Content: DIESEL
Number Of Tanks: Not reported

BIRTCHER 27611 LA PAZ RD

< 1/8 LAGUNA NIGUEL, CA 92677

0.106 mi.

C100

ENE

558 ft. Site 13 of 15 in cluster C

Relative: CA FID UST: Lower Facility ID:

Lower Facility ID: 30016564

Actual: Regulated By: UTNKA

178 ft. Regulated ID: Not reported
Cortese Code: Not reported
SIC Code: Not reported

Facility Phone: 7148318031
Mail To: Not reported
Mailing Address: 27611 LA PAZ RD
Mailing Address 2: Not reported

Mailing City, St, Zip: LAGUNA NIGUEL 92677

Contact: Not reported

CA FID UST U002095941

N/A

EDR ID Number

Direction Distance

Elevation Site Database(s) **EPA ID Number**

BIRTCHER (Continued) U002095941

Contact Phone: Not reported Not reported DUNs Number: NPDES Number: Not reported Not reported EPA ID: Comments: Not reported Status: Active

C101 **BIRTCHER NIGUEL FACILITY** RGA LUST S114583447

27611 LA PAZ RD N/A

ENE < 1/8 LAGUNA NIGUEL, CA

0.106 mi.

558 ft. Site 14 of 15 in cluster C

Relative: RGA LUST:

Lower BIRTCHER NIGUEL FACILITY Name:

Address: 27611 LA PAZ RD Actual: City: LAGUNA NIGUEL 178 ft.

State: LAGUNA NIGUEL

> 2002 BIRTCHER NIGUEL FACILITY 27611 LA PAZ RD

BIRTCHER NIGUEL FACILITY Name:

Address: 27611 LA PAZ RD City: LAGUNA NIGUEL State: LAGUNA NIGUEL

> 2001 BIRTCHER NIGUEL FACILITY 27611 LA PAZ RD

Name: BIRTCHER NIGUEL FACILITY

Address: 27611 LA PAZ RD City: LAGUNA NIGUEL State: LAGUNA NIGUEL

2000 BIRTCHER NIGUEL FACILITY 27611 LA PAZ RD

BIRTCHER NIGUEL FACILITY Name:

Address: 27611 LA PAZ RD City: LAGUNA NIGUEL State: LAGUNA NIGUEL

> 1998 BIRTCHER NIGUEL FACILITY 27611 LA PAZ RD

Name: BIRTCHER NIGUEL FACILITY

Address: 27611 LA PAZ RD City: LAGUNA NIGUEL LAGUNA NIGUEL State:

> BIRTCHER NIGUEL FACILITY 27611 LA PAZ RD

C102 **BIRTCHER NIGUEL CORP FINDS** 1023221970 N/A

ENE 27611 LA PAZ

< 1/8 **LAGUNA NIGUEL, CA 92677**

0.106 mi.

Site 15 of 15 in cluster C 558 ft.

FINDS: Relative:

Lower

Registry ID: 110065083867 Actual:

178 ft.

Environmental Interest/Information System

STATE MASTER

Click this hyperlink while viewing on your computer to access additional FINDS: detail in the EDR Site Report.

EDR ID Number

Direction Distance

Elevation Site Database(s) EPA ID Number

E103 CHMIRS S107449529 SE 27932 LA PAZ DR. N/A

SE 27932 LA PAZ DR. < 1/8 SAN CLEMENTE, CA

0.110 mi.

582 ft. Site 25 of 31 in cluster E

 Relative:
 CHMIRS:

 Lower
 Name:
 Not reported

 Actual:
 Address:
 27932 LA PAZ DR.

 155 ft.
 City,State,Zip:
 SAN CLEMENTE.

SAN CLEMENTE, CA **OES Incident Number:** 4-5670 OES notification: 10/31/2004 OES Date: Not reported OES Time: Not reported **Date Completed:** Not reported Property Use: Not reported Agency Id Number: Not reported Agency Incident Number: Not reported Not reported Time Notified: Time Completed: Not reported Surrounding Area: Not reported Estimated Temperature: Not reported **Property Management:** Not reported More Than Two Substances Involved?: Not reported Resp Agncy Personel # Of Decontaminated: Not reported Responding Agency Personel # Of Injuries: Not reported Responding Agency Personel # Of Fatalities: Not reported Others Number Of Decontaminated: Not reported Others Number Of Injuries: Not reported Others Number Of Fatalities: Not reported Vehicle Make/year: Not reported Vehicle License Number: Not reported Vehicle State: Not reported Vehicle Id Number: Not reported CA DOT PUC/ICC Number: Not reported Company Name: Not reported Reporting Officer Name/ID: Not reported Report Date: Not reported Facility Telephone: Not reported Waterway Involved: Not reported Waterway: Not reported Spill Site: Not reported Cleanup By: Reporting Party

Containment: Not reported What Happened: Not reported Type: Not reported Measure: Not reported Other: Not reported Date/Time: Not reported Year: 2004

Agency: San Diego Gas & Electric
Incident Date: 10/31/200412:00:00 AM
Admin Agency: San Clemente Fire Department

Amount:

Contained:

Site Type:

Date:

Not reported

Not reported

Not reported

Substance: Mineral Oil, Non-PCB

Gallons: 95

EDR ID Number

Direction Distance

EDR ID Number Elevation Site Database(s) **EPA ID Number**

(Continued) S107449529

Unknown: 0

Not reported Substance #2: Not reported Substance #3:

Evacuations: 0 Number of Injuries: 0 Number of Fatalities: 0

#1 Pipeline: Not reported #2 Pipeline: Not reported #3 Pipeline: Not reported #1 Vessel >= 300 Tons: Not reported #2 Vessel >= 300 Tons: Not reported Not reported #3 Vessel >= 300 Tons: Evacs: Not reported Injuries: Not reported Fatals: Not reported Comments: Not reported

Description: A vehicle hit a transformer.

H104 MOULTON NIGUEL WATER DISTRICT CS CERS S123501039 NE 27500 LA PAZ N/A

< 1/8

LAGUNA NIGUEL, CA 92677

0.110 mi.

582 ft. Site 13 of 20 in cluster H

CERS: Relative: Lower MOULTON NIGUEL WATER DISTRICT CS Name:

Address: 27500 LA PAZ Actual:

City, State, Zip: LAGUNA NIGUEL, CA 92677 175 ft.

> 136527 Site ID: CERS ID: 631585 **CERS** Description: Sewager Spills

Violations:

136527 Site ID:

Site Name: Moulton Niguel Water District CS

Violation Date: 07-09-2001

Citation: California Water Code Violation Description: Not reported

Violation Notes: 200-gallon sanitary sewer overflow 200-gallons recovered

Violation Division: Water Boards **WDRMUNILRG** Violation Program:

Violation Source: **CIWQS**

Site ID: 136527

Site Name: Moulton Niguel Water District CS

Violation Date: 08-21-1999

Citation: California Water Code

Violation Description: Not reported

Violation Notes: Sanitary sewer overflow. 1800 gallons spilled from an 8 inch gravity

sewer. Cause of stoppage unknown. Some grease was seen as stoppage was

broken-up. Spill entered storm drain and flowed to Salt Creek. Warning

signs were posted. Violation Division: Water Boards **WDRMUNILRG** Violation Program:

Violation Source: **CIWQS**

Site ID: 136527

Site Name: Moulton Niguel Water District CS

Direction Distance

Elevation Site Database(s) EPA ID Number

MOULTON NIGUEL WATER DISTRICT CS (Continued)

S123501039

EDR ID Number

Violation Date: 04-03-2002

Citation: California Water Code

Violation Description: Not reported

Violation Notes: 6,000 gallon sanitary sewer overflow due to blockage. Entered Oso

Creek and San Juan Creek. No overflow recovered.

Violation Division: Water Boards
Violation Program: WDRMUNILRG

Violation Source: CIWQS

Site ID: 136527

Site Name: Moulton Niguel Water District CS

Violation Date: 05-15-2000

Citation: California Water Code
Violation Description: Not reported

Violation Notes: 500 gal total, 100 gal recovered. Reached surface waters. See Region 9

SEWER990 database for further details.

Violation Division: Water Boards
Violation Program: WDRMUNILRG

Violation Source: CIWQS

Site ID: 136527

Site Name: Moulton Niguel Water District CS

Violation Date: 06-15-2001

Citation: California Water Code

Violation Description: Not reported

Violation Notes: 18,500-gallon sanitary sewer overflow

Violation Division: Water Boards
Violation Program: WDRMUNILRG

Violation Source: CIWQS

Site ID: 136527

Site Name: Moulton Niguel Water District CS

Violation Date: 03-22-2000

Citation: California Water Code

Violation Description: Not reported
Violation Notes: Sanitary sewer overflow total volume 25 gallons; 25 gallons recovered.

SSO due to private property, no waters affected.

Violation Division: Water Boards
Violation Program: WDRMUNILRG

Violation Source: CIWQS

Site ID: 136527

Site Name: Moulton Niguel Water District CS

Violation Date: 03-17-2000

Citation: California Water Code

Violation Description: Not reported

Violation Notes: Sanitary sewer overflow. 12,000 gallons spilled resulting in a

discharge to Oso Creek and eventually the Pacific Ocean at Doheny

Beach.

Violation Division: Water Boards
Violation Program: WDRMUNILRG

Violation Source: CIWQS

Site ID: 136527

Site Name: Moulton Niguel Water District CS

Violation Date: 04-09-2001

Citation: California Water Code

Direction Distance

Elevation Site Database(s) EPA ID Number

MOULTON NIGUEL WATER DISTRICT CS (Continued)

S123501039

EDR ID Number

Violation Description: Not reported

Violation Notes: 350-gallon sanitary sewer overflow 350-gallons recovered

Violation Division: Water Boards
Violation Program: WDRMUNILRG
Violation Source: CIWQS

Site ID: 136527

Site Name: Moulton Niguel Water District CS

Violation Date: 05-03-2000

Citation: California Water Code

Violation Description: Not reported

Violation Notes: 300 gal total , 50 gal recovered. See Region 9 SEWER990 database for

further details.

Violation Division: Water Boards
Violation Program: WDRMUNILRG

Violation Source: CIWQS

Site ID: 136527

Site Name: Moulton Niguel Water District CS

Violation Date: 08-16-2004

Citation: California Water Code

Violation Description: Not reported

Violation Notes: 1 SSO reported during the January- March 2004 quarter.

Violation Division: Water Boards
Violation Program: WDRMUNILRG

Violation Source: CIWQS

Site ID: 136527

Site Name: Moulton Niguel Water District CS

Violation Date: 07-05-2005

Citation: California Water Code

Violation Description: Not reported

Violation Notes: A 10-gallon spill occurred from Manhole #1 at the intersection of

Camino Del Avion and Niguel Road (Laguna Niguel, 92677) due to a partial grease blockage in the city?s sewer collection system on April 29, 2005. Of this spill, 5 gallons was recovered and 5 gallons entered

Salt Creek.

Violation Division: Water Boards
Violation Program: WDRMUNILRG

Violation Source: CIWQS

Site ID: 136527

Site Name: Moulton Niguel Water District CS

Violation Date: 08-15-2000

Citation: California Water Code

Violation Description: Not reported

Violation Notes: 700 gallons total overflow; 700 gallons recovered. See Region 9

SEWER001 database for further details.

Violation Division: Water Boards
Violation Program: WDRMUNILRG

Violation Source: CIWQS

Site ID: 136527

Site Name: Moulton Niguel Water District CS

Violation Date: 07-09-2001

Citation: California Water Code

Violation Description: Not reported

Direction Distance

Elevation Site Database(s) EPA ID Number

MOULTON NIGUEL WATER DISTRICT CS (Continued)

S123501039

EDR ID Number

Violation Notes: 200-gallon sanitary sewer overflow

Violation Division: Water Boards
Violation Program: WDRMUNILRG
Violation Source: CIWQS

Site ID: 136527

Site Name: Moulton Niguel Water District CS

Violation Date: 06-15-2001

Citation: California Water Code

Violation Description: Not reported

Violation Notes: 700-gallon sanitary sewer overflow

Violation Division: Water Boards
Violation Program: WDRMUNILRG

Violation Source: CIWQS

Site ID: 136527

Site Name: Moulton Niguel Water District CS

Violation Date: 04-23-2000

Citation: California Water Code

Violation Description: Not reported

Violation Notes: 600 gal total, 400 gal recovered. Reached surface waters. See Region 9

SEWER990 database for further details.

Violation Division: Water Boards
Violation Program: WDRMUNILRG

Violation Program: WDRMUNIER
Violation Source: CIWQS

Site ID: 136527

Site Name: Moulton Niguel Water District CS

Violation Date: 04-13-2000

Citation: California Water Code

Violation Description: Not reported

Violation Notes: 400 gal total, 100 gal recovered. Recreational waters closed. See

Region 9 SEWER990 database for further details.

Violation Division: Water Boards
Violation Program: WDRMUNILRG

Violation Source: CIWQS

Site ID: 136527

Site Name: Moulton Niguel Water District CS

Violation Date: 04-21-2000

Citation: California Water Code

Violation Description: Not reported

Violation Notes: 300 gal total, 50 gal recovered. Reached surface waters. See Region 9

SEWER990 database for further details.

Violation Division: Water Boards
Violation Program: WDRMUNILRG

Violation Source: CIWQS

Site ID: 136527

Site Name: Moulton Niguel Water District CS

Violation Date: 08-10-2000

Citation: California Water Code

Violation Description: Not reported

Violation Notes: 2,000 gallons total overflow; 1,200 gallons recovered. See Region 9

SEWER001 database for further details.

Violation Division: Water Boards
Violation Program: WDRMUNILRG

Direction Distance

Elevation Site Database(s) EPA ID Number

MOULTON NIGUEL WATER DISTRICT CS (Continued)

S123501039

EDR ID Number

Violation Source: CIWQS

Site ID: 136527

Site Name: Moulton Niguel Water District CS

Violation Date: 10-13-2000

Citation: California Water Code

Violation Description: Not reported

Violation Notes: 300 gallons total overflow; 300 gallons recovered. See Region 9

SEWER001 database for further details.

Violation Division: Water Boards
Violation Program: WDRMUNILRG

Violation Source: CIWQS

Site ID: 136527

Site Name: Moulton Niguel Water District CS

Violation Date: 02-08-1999

Citation: California Water Code

Violation Description: Not reported

Violation Notes: Sanitary sewer overflow February 8, 1999 to Oso Creek and Pacific

Ocean.

Violation Division: Water Boards
Violation Program: WDRMUNILRG

Violation Source: CIWQS

Site ID: 136527

Site Name: Moulton Niguel Water District CS

Violation Date: 01-09-2001

Citation: California Water Code

Violation Description: Not reported

Violation Notes: 90 gallons sanitary sewer overflow due to roots. Entered storm drain

and Sulphur Creek Reservoir. 40 gallons recovered.

Violation Division: Water Boards
Violation Program: WDRMUNILRG

Violation Source: CIWQS

Site ID: 136527

Site Name: Moulton Niguel Water District CS

Violation Date: 04-05-2006

Citation: California Water Code

Violation Description: Not reported

Violation Notes: A 400-gallon spill occurred from Manhole #14 on Skygate (Aliso Viejo,

92656) during a station bypass drill on January 24, 2006. Of this spill, 400 gallons was recovered. The spill did not reach a storm

drain or surface waters.

Violation Division: Water Boards
Violation Program: WDRMUNILRG

Violation Source: CIWQS

Site ID: 136527

Site Name: Moulton Niguel Water District CS

Violation Date: 06-15-2001

Citation: California Water Code

Violation Description: Not reported

Violation Notes: 900-gallon sanitary sewer overflow

Violation Division: Water Boards
Violation Program: WDRMUNILRG

Direction Distance

Elevation Site Database(s) EPA ID Number

MOULTON NIGUEL WATER DISTRICT CS (Continued)

S123501039

EDR ID Number

Site ID: 136527

Site Name: Moulton Niguel Water District CS

Violation Date: 02-02-2005

Citation: California Water Code

Violation Description: Not reported

Violation Notes: 12,000-gallon SSO caused by a sewer line break. The overflow reached

Salt Creek, tributary to the Pacific Ocean. Signs posted at Salt Creek

County Beach and Monarch Beach in Dana Point.

Violation Division: Water Boards
Violation Program: WDRMUNILRG

Violation Source: CIWQS

Site ID: 136527

Site Name: Moulton Niguel Water District CS

Violation Date: 07-05-2005

Citation: California Water Code

Violation Description: Not reported

Violation Notes: A 350-gallon spill occurred from Manhole #14 near 28901 La Lita

(Mission Viejo, 92691) due to vandalism on June 8, 2005. Of this spill, 50 gallons was recovered and 300 gallons entered Trabuco Creek.

Violation Division: Water Boards

Violation Program: WDRMUNILRG
Violation Source: CIWQS

Site ID: 136527

Site Name: Moulton Niguel Water District CS

Violation Date: 03-02-2000

Citation: California Water Code

Violation Description: Not reported

Violation Notes: Sanitary sewer overflow total volume 500 gallons; 0 gallons recovered.

Reached storm drain and Oso creek. Warning signs posted.

Violation Division: Water Boards
Violation Program: WDRMUNILRG

Violation Source: CIWQS

Site ID: 136527

Site Name: Moulton Niguel Water District CS

Violation Date: 08-18-2000

Citation: California Water Code

Violation Description: Not reported

Violation Notes: 3,600 gallons total overflow; 3,400 gallons recovered. See Region 9

SEWER001 database for further details.

Violation Division: Water Boards
Violation Program: WDRMUNILRG

Violation Source: CIWQS

Site ID: 136527

Site Name: Moulton Niguel Water District CS

Violation Date: 03-13-2000

Citation: California Water Code

Violation Description: Not reported

Violation Notes: Sanitary sewer overflow. 21,000 gallons spilled resulting in a

discharge to Oso Creek and the Pacific Ocean.

Violation Division: Water Boards
Violation Program: WDRMUNILRG

Direction Distance

Elevation Site Database(s) EPA ID Number

MOULTON NIGUEL WATER DISTRICT CS (Continued)

S123501039

EDR ID Number

Site ID: 136527

Site Name: Moulton Niguel Water District CS

Violation Date: 11-17-2003

Citation: California Water Code

Violation Description: Not reported

Violation Notes: 1,800 gal sanitary sewer overflow. Entered Oso Creek. Creek was pumped

to divert SSO, but initially pump discharged to Upper Oso recycledwater reservoir before being re-directed to the collection

system.

Violation Division: Water Boards
Violation Program: WDRMUNILRG

Violation Source: CIWQS

Site ID: 136527

Site Name: Moulton Niguel Water District CS

Violation Date: 01-18-2000

Citation: California Water Code

Violation Description: Not reported

Violation Notes: Sanitary sewer overflow total volume 75 gallons; 0 gallons recovered.

SSO due to private property. Reached Aliso Creek.

Violation Division: Water Boards
Violation Program: WDRMUNILRG

Violation Source: CIWQS

Site ID: 136527

Site Name: Moulton Niguel Water District CS

Violation Date: 02-01-2000

Citation: California Water Code

Violation Description: Not reported

Violation Notes: Sanitary sewer overflow total volume 2,000 gallons; 200 gallons

recovered. Reached Oso Creek and Oso Trabuco Creek.

Violation Division: Water Boards
Violation Program: WDRMUNILRG

Violation Source: CIWQS

Site ID: 136527

Site Name: Moulton Niguel Water District CS

Violation Date: 02-22-2000

Citation: California Water Code

Violation Description: Not reported

Violation Notes: Sanitary sewer overflow total volume 900 gallons; 400 gallons

recovered. Reached storm drain and Oso creek.

Violation Division: Water Boards
Violation Program: WDRMUNILRG

Violation Source: CIWQS

Site ID: 136527

Site Name: Moulton Niguel Water District CS

Violation Date: 12-23-1999

Citation: California Water Code

Violation Description: Not reported

Violation Notes: Sanitary sewer overflow. 50 gallons spilled due to grease build-up in

privately-owned sewer.

Violation Division: Water Boards
Violation Program: WDRMUNILRG

Direction Distance

Elevation Site Database(s) EPA ID Number

MOULTON NIGUEL WATER DISTRICT CS (Continued)

S123501039

EDR ID Number

Site ID: 136527

Site Name: Moulton Niguel Water District CS

Violation Date: 01-09-2001

Citation: California Water Code

Violation Description: Not reported

Violation Notes: 200 gallons sanitary sewer overflow due to roots. Entered storm drain

at Oso Creek and San Juan Creek. No overflow recovered.

Violation Division: Water Boards
Violation Program: WDRMUNILRG

Violation Source: CIWQS

Site ID: 136527

Site Name: Moulton Niguel Water District CS

Violation Date: 02-14-2000

Citation: California Water Code

Violation Description: Not reported

Violation Notes: Sanitary sewer overflow total volume 100 gallons; 0 gallons recovered.

Reached storm drain and creek.

Violation Division: Water Boards
Violation Program: WDRMUNILRG

Violation Source: CIWQS

Site ID: 136527

Site Name: Moulton Niguel Water District CS

Violation Date: 03-14-2000

Citation: California Water Code

Violation Description: Not reported

Violation Notes: Sanitary sewer overflow total volume 500 gallons; 200 gallons

recovered. Reached Oso creek. Warning signs posted.

Violation Division: Water Boards
Violation Program: WDRMUNILRG

Violation Source: CIWQS

Site ID: 136527

Site Name: Moulton Niguel Water District CS

Violation Date: 09-02-2003

Citation: California Water Code

Violation Description: Not reported

Violation Notes: A 300-gallon spill (all reportedly recovered) occurred on 6/23/03.

Barrier pumps located at Oso Creek and Oso Road captured all creek flow an dpump it to recycled reservoir. This spill was the only spill

during the April-June 2003 quarterly period.

Violation Division: Water Boards
Violation Program: WDRMUNILRG

Violation Source: CIWQS

Site ID: 136527

Site Name: Moulton Niguel Water District CS

Violation Date: 10-30-1999

Citation: California Water Code

Violation Description: Not reported

Violation Notes: Sanitary sewer overflow. 100 gallons spilled due to poss ble tree

roots in easement sewer line.

Violation Division: Water Boards
Violation Program: WDRMUNILRG

Direction Distance

Elevation Site Database(s) EPA ID Number

MOULTON NIGUEL WATER DISTRICT CS (Continued)

S123501039

EDR ID Number

Site ID: 136527

Site Name: Moulton Niguel Water District CS

Violation Date: 06-15-2001

Citation: California Water Code

Violation Description: Not reported

Violation Notes: 880-gallon sanitary sewer overflow

Violation Division: Water Boards
Violation Program: WDRMUNILRG
Violation Source: CIWQS

Evaluation:

Eval General Type: Compliance Evaluation Inspection

Eval Date: 05-16-2001

Violations Found: No

Eval Type: RWQCB Type B compliance inspection

Eval Notes: Not reported
Eval Division: Water Boards
Eval Program: SSOMUNILRG
Eval Source: CIWQS

Eval General Type: Compliance Evaluation Inspection

Eval Date: 05-01-2003

Violations Found: No

Eval Type: RWQCB Type B compliance inspection

Eval Notes: Not reported
Eval Division: Water Boards
Eval Program: SSOMUNILRG

Eval Source: CIWQS

Eval General Type: Compliance Evaluation Inspection

Eval Date: 08-11-1999

Violations Found: No

Eval Type: RWQCB Type B compliance inspection

Eval Notes: Not reported
Eval Division: Water Boards
Eval Program: SSOMUNILRG
Eval Source: CIWQS

Enforcement Action:

Site ID: 136527

Site Name: Moulton Niguel Water District CS

Site Address: 27500 LA PAZ
Site City: LAGUNA NIGUEL

 Site Zip:
 92677

 Enf Action Date:
 02-02-2005

Enf Action Type: Notice of Violation (Water)

Enf Action Description: Notice of Violation Letter (Informal)

Enf Action Notes: Not reported
Enf Action Division: Water Boards
Enf Action Program: SSOMUNILRG
Enf Action Source: CIWQS

Site ID: 136527

Site Name: Moulton Niguel Water District CS

Site Address: 27500 LA PAZ
Site City: LAGUNA NIGUEL

Direction Distance

Elevation Site Database(s) EPA ID Number

MOULTON NIGUEL WATER DISTRICT CS (Continued)

S123501039

EDR ID Number

 Site Zip:
 92677

 Enf Action Date:
 02-22-2011

Enf Action Type: Staff Enforcement Letter (Informal)
Enf Action Description: Staff Enforcement Letter (Informal)

Enf Action Notes: Not reported
Enf Action Division: Water Boards
Enf Action Program: SSOMUNILRG
Enf Action Source: CIWQS

Site ID: 136527

Site Name: Moulton Niguel Water District CS

Site Address: 27500 LA PAZ
Site City: LAGUNA NIGUEL

 Site Zip:
 92677

 Enf Action Date:
 03-15-2012

Enf Action Type: Staff Enforcement Letter (Informal)
Enf Action Description: Staff Enforcement Letter (Informal)

Enf Action Notes: Not reported
Enf Action Division: Water Boards
Enf Action Program: SSOMUNILRG
Enf Action Source: CIWQS

Site ID: 136527

Site Name: Moulton Niguel Water District CS

Site Address: 27500 LA PAZ Site City: LAGUNA NIGUEL

 Site Zip:
 92677

 Enf Action Date:
 03-27-2000

Enf Action Type: Notice of Violation (Water)
Enf Action Description: Notice of Violation Letter (Informal)

Enf Action Notes:

Enf Action Division:

Enf Action Program:

SSOMUNILRG

Enf Action Source: CIWQS

Site ID: 136527

Site Name: Moulton Niguel Water District CS

Site Address: 27500 LA PAZ
Site City: LAGUNA NIGUEL

 Site Zip:
 92677

 Enf Action Date:
 03-28-2000

Enf Action Type: Enforcement Letter (Formal)

Enf Action Description: Enforcement Letter Citing Violations and with Required Actions

(Formal) Not reported

Enf Action Notes:

Enf Action Division:

Enf Action Program:

Enf Action Source:

Not reported

Water Boards

SSOMUNILRG

CIWQS

Site ID: 136527

Site Name: Moulton Niguel Water District CS

Site Address: 27500 LA PAZ
Site City: LAGUNA NIGUEL

 Site Zip:
 92677

 Enf Action Date:
 03-28-2000

Enf Action Type: Notice of Violation (Water)
Enf Action Description: Notice of Violation Letter (Informal)

Direction Distance

Elevation Site Database(s) EPA ID Number

MOULTON NIGUEL WATER DISTRICT CS (Continued)

S123501039

EDR ID Number

Enf Action Notes:

Enf Action Division:

Enf Action Program:

Enf Action Source:

Not reported

Water Boards

SSOMUNILRG

CIWQS

Site ID: 136527

Site Name: Moulton Niguel Water District CS

Site Address: 27500 LA PAZ
Site City: LAGUNA NIGUEL

 Site Zip:
 92677

 Enf Action Date:
 04-07-1998

Enf Action Type: Clean-up and Abatement Order Enf Action Description: Clean-up and Abatement Order

Enf Action Notes: Not reported
Enf Action Division: Water Boards
Enf Action Program: SSOMUNILRG
Enf Action Source: CIWQS

Site ID: 136527

Site Name: Moulton Niguel Water District CS

Site Address: 27500 LA PAZ
Site City: LAGUNA NIGUEL

 Site Zip:
 92677

 Enf Action Date:
 05-04-2000

Enf Action Type: Staff Enforcement Letter (Informal)
Enf Action Description: Staff Enforcement Letter (Informal)

Enf Action Notes:

Enf Action Division:

Enf Action Program:

Enf Action Program:

Enf Action Source:

Not reported

Water Boards

SSOMUNILRG

CIWQS

Site ID: 136527

Site Name: Moulton Niguel Water District CS

Site Address: 27500 LA PAZ
Site City: LAGUNA NIGUEL

Site Zip: 92677 Enf Action Date: 06-03-2011

Enf Action Type: Staff Enforcement Letter (Informal)
Enf Action Description: Staff Enforcement Letter (Informal)

Enf Action Notes:Not reportedEnf Action Division:Water BoardsEnf Action Program:SSOMUNILRG

Enf Action Source: CIWQS

Site ID: 136527

Site Name: Moulton Niguel Water District CS

Site Address: 27500 LA PAZ
Site City: LAGUNA NIGUEL
Site Zip: 92677

Enf Action Date: 06-15-2001

Enf Action Type: Enforcement Letter (Formal)

Enf Action Description: Enforcement Letter Citing Violations and with Required Actions

(Formal)

Enf Action Notes: Not reported
Enf Action Division: Water Boards
Enf Action Program: SSOMUNILRG
Enf Action Source: CIWQS

Direction Distance

Elevation Site Database(s) EPA ID Number

MOULTON NIGUEL WATER DISTRICT CS (Continued)

EDR ID Number

S123501039

Site ID: 136527

Site Name: Moulton Niguel Water District CS

Site Address: 27500 LA PAZ
Site City: LAGUNA NIGUEL

 Site Zip:
 92677

 Enf Action Date:
 06-15-2001

Enf Action Type: Notice of Violation (Water)
Enf Action Description: Notice of Violation Letter (Informal)

Enf Action Notes:

Enf Action Division:

Enf Action Program:

Enf Action Source:

Not reported
Water Boards
SSOMUNILRG
CIWQS

Site ID: 136527

Site Name: Moulton Niguel Water District CS

Site Address: 27500 LA PAZ
Site City: LAGUNA NIGUEL

 Site Zip:
 92677

 Enf Action Date:
 06-19-2006

Enf Action Type: Staff Enforcement Letter (Informal)
Enf Action Description: Staff Enforcement Letter (Informal)

Enf Action Notes: Not reported
Enf Action Division: Water Boards
Enf Action Program: SSOMUNILRG
Enf Action Source: CIWQS

Site ID: 136527

Site Name: Moulton Niguel Water District CS

Site Address: 27500 LA PAZ
Site City: LAGUNA NIGUEL

 Site Zip:
 92677

 Enf Action Date:
 06-22-2001

Enf Action Type: Staff Enforcement Letter (Informal)
Enf Action Description: Staff Enforcement Letter (Informal)

Enf Action Notes: Not reported
Enf Action Division: Water Boards
Enf Action Program: SSOMUNILRG
Enf Action Source: CIWQS

Site ID: 136527

Site Name: Moulton Niguel Water District CS

Site Address: 27500 LA PAZ
Site City: LAGUNA NIGUEL

 Site Zip:
 92677

 Enf Action Date:
 07-02-1998

Enf Action Type: Clean-up and Abatement Order Enf Action Description: Clean-up and Abatement Order

Enf Action Notes: Not reported
Enf Action Division: Water Boards
Enf Action Program: SSOMUNILRG
Enf Action Source: CIWQS

Site ID: 136527

Site Name: Moulton Niguel Water District CS

Site Address: 27500 LA PAZ
Site City: LAGUNA NIGUEL

Site Zip: 92677

Direction Distance

EDR ID Number Elevation Site Database(s) **EPA ID Number**

MOULTON NIGUEL WATER DISTRICT CS (Continued)

S123501039

Enf Action Date: 07-23-2012

Staff Enforcement Letter (Informal) Enf Action Type: Enf Action Description: Staff Enforcement Letter (Informal)

Enf Action Notes: Not reported Enf Action Division: Water Boards **SSOMUNILRG** Enf Action Program: Enf Action Source: **CIWQS**

Site ID: 136527

Site Name: Moulton Niguel Water District CS

Site Address: 27500 LA PAZ LAGUNA NIGUEL Site City:

Site Zip: 92677 Enf Action Date: 07-25-2001

Enf Action Type: Staff Enforcement Letter (Informal) Enf Action Description: Staff Enforcement Letter (Informal)

Enf Action Notes: Not reported Water Boards Enf Action Division: Enf Action Program: SSOMUNILRG **CIWQS** Enf Action Source:

Site ID: 136527

Site Name: Moulton Niquel Water District CS

Site Address: 27500 LA PAZ LAGUNA NIGUEL Site City:

Site Zip: 92677 Enf Action Date: 08-07-2000

Enf Action Type: Administrative Enforcement with Penality

Enf Action Description: Administrative Enforcement with Civil Liability (Penality)

Enf Action Notes: Not reported Water Boards Enf Action Division: Enf Action Program: SSOMUNILRG Enf Action Source: **CIWQS**

Site ID: 136527

Moulton Niguel Water District CS Site Name:

Site Address: 27500 LA PAZ Site City: LAGUNA NIGUEL

Site Zip: 92677 Enf Action Date: 08-18-2000

Enf Action Type: Staff Enforcement Letter (Informal) Enf Action Description: Staff Enforcement Letter (Informal)

Enf Action Notes: Not reported Enf Action Division: Water Boards Enf Action Program: **SSOMUNILRG CIWQS** Enf Action Source:

Site ID:

Site Name: Moulton Niguel Water District CS

136527

Site Address: 27500 LA PAZ Site City: LAGUNA NIGUEL

92677 Site Zip: 09-02-2003 Enf Action Date:

Enf Action Type: Staff Enforcement Letter (Informal) Enf Action Description: Staff Enforcement Letter (Informal)

Not reported Enf Action Notes: Enf Action Division: Water Boards

Direction Distance

EDR ID Number Elevation Site Database(s) **EPA ID Number**

MOULTON NIGUEL WATER DISTRICT CS (Continued)

S123501039

Enf Action Program: **SSOMUNILRG** Enf Action Source: **CIWQS**

Site ID: 136527

Site Name: Moulton Niguel Water District CS

27500 LA PAZ Site Address: Site City: LAGUNA NIGUEL

Site Zip: 92677 Enf Action Date: 09-02-2004

Enf Action Type: Staff Enforcement Letter (Informal) Enf Action Description: Staff Enforcement Letter (Informal)

Enf Action Notes: Not reported Enf Action Division: Water Boards Enf Action Program: **SSOMUNILRG** Enf Action Source: **CIWQS**

136527 Site ID:

Moulton Niguel Water District CS Site Name:

Site Address: 27500 LA PAZ LAGUNA NIGUEL Site City:

Site Zip: 92677 Enf Action Date: 09-13-2000

Enf Action Type: Administrative Enforcement with Penality

Enf Action Description: Administrative Enforcement with Civil Liability (Penality)

Enf Action Notes: Not reported Water Boards Enf Action Division: SSOMUNILRG Enf Action Program: Enf Action Source: **CIWQS**

Site ID: 136527

Site Name: Moulton Niguel Water District CS

Site Address: 27500 LA PAZ Site City: LAGUNA NIGUEL

Site Zip: 92677 11-13-2006 Enf Action Date:

Enf Action Type: Staff Enforcement Letter (Informal) Enf Action Description: Staff Enforcement Letter (Informal)

Enf Action Notes: Not reported Water Boards Enf Action Division: SSOMUNILRG Enf Action Program:

Enf Action Source: **CIWQS**

Site ID: 136527

Moulton Niguel Water District CS Site Name:

27500 LA PAZ Site Address: Site City: LAGUNA NIGUEL

Site Zip: 92677 Enf Action Date: 11-20-2000

Enf Action Type: Enforcement Letter (Formal)

Enf Action Description: Enforcement Letter Citing Violations and with Required Actions

> (Formal) Not reported Water Boards **SSOMUNILRG**

Enf Action Source: **CIWQS**

Enf Action Notes:

Enf Action Division: Enf Action Program:

Site ID: 136527

Direction Distance

EDR ID Number Elevation Site Database(s) **EPA ID Number**

MOULTON NIGUEL WATER DISTRICT CS (Continued)

S123501039

Moulton Niguel Water District CS Site Name:

27500 LA PAZ Site Address: Site City: LAGUNA NIGUEL

Site Zip: 92677 11-20-2000 Enf Action Date:

Enf Action Type: Notice of Violation (Water) Enf Action Description: Notice of Violation Letter (Informal)

Enf Action Notes: Not reported Enf Action Division: Water Boards Enf Action Program: SSOMUNILRG Enf Action Source: **CIWQS**

Site ID: 136527

Site Name: Moulton Niguel Water District CS

Site Address: 27500 LA PAZ Site City: LAGUNA NIGUEL

Site Zip: 92677 Enf Action Date: 11-28-2000

Enf Action Type: Staff Enforcement Letter (Informal) Enf Action Description: Staff Enforcement Letter (Informal)

Enf Action Notes: Not reported Enf Action Division: Water Boards Enf Action Program: **SSOMUNILRG** Enf Action Source: **CIWQS**

Site ID: 136527

Site Name: Moulton Niguel Water District CS

Site Address: 27500 LA PAZ LAGUNA NIGUEL Site City:

Site Zip: 92677 Enf Action Date: 12-11-2003

Enf Action Type: Notice of Violation (Water) Enf Action Description: Notice of Violation Letter (Informal)

Enf Action Notes: Not reported Water Boards Enf Action Division: SSOMUNILRG

Enf Action Program: Enf Action Source: **CIWQS**

Site ID: 136527

Moulton Niguel Water District CS Site Name:

Site Address: 27500 LA PAZ Site City: LAGUNA NIGUEL

Site Zip: 92677 12-14-2009 Enf Action Date:

Enf Action Type: Staff Enforcement Letter (Informal) Enf Action Description: Staff Enforcement Letter (Informal)

Enf Action Notes: Not reported Enf Action Division: Water Boards Enf Action Program: SSOMUNILRG Enf Action Source: **CIWQS**

Direction Distance

EDR ID Number Elevation Site Database(s) **EPA ID Number**

H105 MOULTON NIGUEL WD DRINKING WATER SYSTEM DISCHARGES **FINDS** 1024025959 **ECHO** N/A

NE 27500 LA PAZ

LAGUNA NIGUEL, CA 92677 < 1/8

0.110 mi.

582 ft. Site 14 of 20 in cluster H

Relative: FINDS:

Lower

Registry ID: 110070145138 Actual:

175 ft.

Environmental Interest/Information System

US National Pollutant Discharge Elimination System (NPDES) module of the Compliance Information System (ICIS) tracks surface water permits issued under the Clean Water Act. Under NPDES, all facilities that discharge pollutants from any point source into waters of the United States are required to obtain a permit. The permit will likely contain limits on what can be discharged, impose monitoring and reporting requirements, and include other provisions to ensure that the

discharge does not adversely affect water quality.

Click this hyperlink while viewing on your computer to access additional FINDS: detail in the EDR Site Report.

ECHO:

1024025959 Envid: Registry ID: 110070145138

DFR URL: http://echo.epa.gov/detailed-facility-report?fid=110070145138

H106 MOULTON NIGUEL WD DRINKING WATER SYSTEM DISCHARGES CERS S123511500 N/A

NE 27500 LA PAZ < 1/8 LAGUNA NIGUEL, CA 92677

0.110 mi.

Site 15 of 20 in cluster H 582 ft.

CERS: Relative:

Lower Name: MOULTON NIGUEL WD DRINKING WATER SYSTEM DISCHARGES

Address: 27500 LA PAZ Actual:

City, State, Zip: LAGUNA NIGUEL, CA 92677 175 ft.

Site ID: 352004 CERS ID: 241541

CERS Description: NPDES Wastewater and Stormwater

H107 MOULTON NIGUEL WATER DISTRICT CS **FINDS** 1023215440

ΝE 27500 LA PAZ N/A

< 1/8 LAGUNA NIGUEL, CA 92677

0.110 mi.

582 ft. Site 16 of 20 in cluster H

Relative: FINDS:

Lower

Registry ID: 110065011917 Actual:

175 ft.

Environmental Interest/Information System

STATE MASTER

Direction Distance

Elevation Site Database(s) **EPA ID Number**

MOULTON NIGUEL WATER DISTRICT CS (Continued)

1023215440

EDR ID Number

Click this hyperlink while viewing on your computer to access additional FINDS: detail in the EDR Site Report.

H108 MOULTON NIGUEL WATER DISTRICT CS **ENF** S105255899

WDS NE 27500 LA PAZ ROAD N/A

< 1/8 **LAGUNA NIGUEL, CA 92677 CIWQS**

0.110 mi.

582 ft. Site 17 of 20 in cluster H

Relative: ENF: Lower MOULTON NIGUEL WATER DISTRICT CS Name:

Address: 27500 LA PAZ ROAD Actual: 175 ft.

City,State,Zip: LAGUNA NIGUEL, CA 92677

Region: Facility Id: 631585

Agency Name: Moulton Niguel Water District

Place Type: Utility

Place Subtype: Collection_System Facility Type: Municipal/Domestic Special District Agency Type:

Of Agencies:

Place Latitude: Not reported Place Longitude: Not reported SIC Code 1: 4952

SIC Desc 1: Sewerage Systems SIC Code 2: Not reported SIC Desc 2: Not reported SIC Code 3: Not reported SIC Desc 3: Not reported NAICS Code 1: Not reported NAICS Desc 1: Not reported NAICS Code 2: Not reported NAICS Desc 2: Not reported NAICS Code 3: Not reported NAICS Desc 3: Not reported # Of Places: Source Of Facility: Reg Meas Design Flow: Not reported

Threat To Water Quality: Complexity: С

Pretreatment: Not reported Facility Waste Type: Not reported Facility Waste Type 2: Not reported Facility Waste Type 3: Not reported Facility Waste Type 4: Not reported **SSOMUNILRG** Program:

Program Category1: SSO Program Category2: SSO # Of Programs:

9SSO10678 Reg Measure Id: 300574 Reg Measure Type: Enrollee Region:

Order #: 2006-0003-DWQ Npdes# CA#: Not reported Major-Minor: Not reported Npdes Type: Not reported

Map ID MAP FINDINGS
Direction

Distance

Elevation Site Database(s) EPA ID Number

MOULTON NIGUEL WATER DISTRICT CS (Continued)

S105255899

EDR ID Number

Reclamation: Not reported Dredge Fill Fee: Not reported 301H: Not reported Application Fee Amt Received: 4676 Status: Active Status Date: 03/17/2008 08/15/2006 Effective Date: Expiration/Review Date: Not reported Termination Date: Not reported WDR Review - Amend: Not reported WDR Review - Revise/Renew: Not reported Not reported WDR Review - Rescind: Not reported WDR Review - No Action Required: WDR Review - Pending: Not reported WDR Review - Planned: Not reported

Status Enrollee: Y
Individual/General: I

Fee Code: 58 - Non15 Based on (TTWQ)/CPLX)

Direction/Voice: Passive
Enforcement Id(EID): 397932
Region: 9

Order / Resolution Number: Not reported

Enforcement Action Type: Staff Enforcement Letter

Effective Date:
Adoption/Issuance Date:
Achieve Date:
Not reported
Achieve Date:
Not reported
O9/30/2014
ACL Issuance Date:
Not reported
Not reported
PL Issuance Date:
Not reported
Not reported
EPL Issuance Date:
Historical

Title: SEL for Moulton Niguel Water District

Description:
Program:
SSOMUNILRG
Latest Milestone Completion Date:
Not reported

Of Programs1: 1
Total Assessment Amount: 0
Initial Assessed Amount: 0
Liability \$ Amount: 0
Project \$ Amount: 0
Liability \$ Paid: 0
Project \$ Completed: 0
Total \$ Paid/Completed Amount: 0

Name: MOULTON NIGUEL WATER DISTRICT CS

Address: 27500 LA PAZ ROAD
City,State,Zip: LAGUNA NIGUEL, CA 92677

Region:

Facility Id: 631585

Agency Name: Moulton Niguel Water District

Place Type: Utility

Place Subtype: Collection_System
Facility Type: Municipal/Domestic
Agency Type: Special District

Of Agencies:

Place Latitude: Not reported Place Longitude: Not reported SIC Code 1: 4952

Direction Distance Elevation

EDR ID Number Site Database(s) **EPA ID Number**

MOULTON NIGUEL WATER DISTRICT CS (Continued)

S105255899

SIC Desc 1: Sewerage Systems SIC Code 2: Not reported SIC Desc 2: Not reported SIC Code 3: Not reported SIC Desc 3: Not reported NAICS Code 1: Not reported NAICS Desc 1: Not reported NAICS Code 2: Not reported NAICS Desc 2: Not reported NAICS Code 3: Not reported NAICS Desc 3: Not reported

Of Places:

Reg Meas Source Of Facility: Design Flow: Not reported

Threat To Water Quality: С Complexity:

Pretreatment: Not reported Facility Waste Type: Not reported Facility Waste Type 2: Not reported Facility Waste Type 3: Not reported Facility Waste Type 4: Not reported SSOMUNILRG Program:

Program Category1: SSO Program Category2: SSO # Of Programs:

WDID: 9SSO10678 Reg Measure Id: 300574 Reg Measure Type: Enrollee Region:

2006-0003-DWQ Order #: Npdes# CA#: Not reported Major-Minor: Not reported Npdes Type: Not reported Reclamation: Not reported Not reported Dredge Fill Fee:

301H: Not reported Application Fee Amt Received: 4676 Status: Active 03/17/2008 Status Date: Effective Date: 08/15/2006 Expiration/Review Date: Not reported Not reported **Termination Date:** WDR Review - Amend: Not reported WDR Review - Revise/Renew: Not reported Not reported WDR Review - Rescind: WDR Review - No Action Required: Not reported

WDR Review - Pending: Not reported WDR Review - Planned: Not reported Status Enrollee: Υ

Individual/General:

58 - Non15 Based on (TTWQ)/CPLX) Fee Code:

Direction/Voice: 386359 Enforcement Id(EID): Region: Order / Resolution Number: Not reported

Enforcement Action Type: Staff Enforcement Letter

Effective Date: 07/23/2012

Direction Distance

EDR ID Number Elevation Site Database(s) **EPA ID Number**

MOULTON NIGUEL WATER DISTRICT CS (Continued)

S105255899

Adoption/Issuance Date: 07/23/2012 Achieve Date: Not reported **Termination Date:** 07/23/2012 ACL Issuance Date: Not reported **EPL Issuance Date:** Not reported Historical Status:

SEL for Moulton Niguel Water District Title:

Category 1, April-June 2012 Description:

SSOMUNILRG Program: Latest Milestone Completion Date: Not reported

Of Programs1: Total Assessment Amount: 0 Initial Assessed Amount: 0 Liability \$ Amount: 0 Project \$ Amount: 0 Liability \$ Paid: 0 Project \$ Completed: 0 Total \$ Paid/Completed Amount: 0

MOULTON NIGUEL WATER DISTRICT CS Name:

Address: 27500 LA PAZ ROAD City, State, Zip: LAGUNA NIGUEL, CA 92677

Region:

Facility Id: 631585

Agency Name: Moulton Niguel Water District

Place Type: Utility

Place Subtype: Collection_System Facility Type: Municipal/Domestic Special District Agency Type:

Of Agencies:

Place Latitude: Not reported Place Longitude: Not reported SIC Code 1: 4952

SIC Desc 1: Sewerage Systems SIC Code 2: Not reported SIC Desc 2: Not reported SIC Code 3: Not reported SIC Desc 3: Not reported NAICS Code 1: Not reported NAICS Desc 1: Not reported NAICS Code 2: Not reported NAICS Desc 2: Not reported NAICS Code 3: Not reported NAICS Desc 3: Not reported

Of Places:

Source Of Facility: Reg Meas Design Flow: Not reported

Threat To Water Quality: С Complexity:

Pretreatment: Not reported Not reported Facility Waste Type: Facility Waste Type 2: Not reported Facility Waste Type 3: Not reported Facility Waste Type 4: Not reported SSOMUNILRG Program:

Program Category1: SSO Program Category2: SSO

Direction Distance

EDR ID Number Elevation Site Database(s) **EPA ID Number**

MOULTON NIGUEL WATER DISTRICT CS (Continued)

Of Programs:

9SSO10678 WDID: 300574 Reg Measure Id: Reg Measure Type: Enrollee Region:

Order #: 2006-0003-DWQ Npdes# CA#: Not reported Major-Minor: Not reported Npdes Type: Not reported Reclamation: Not reported Dredge Fill Fee: Not reported 301H: Not reported Application Fee Amt Received: 4676 Status: Active 03/17/2008 Status Date: Effective Date: 08/15/2006 Expiration/Review Date: Not reported **Termination Date:** Not reported WDR Review - Amend: Not reported WDR Review - Revise/Renew: Not reported WDR Review - Rescind: Not reported Not reported

WDR Review - No Action Required: WDR Review - Pending: Not reported WDR Review - Planned: Not reported Status Enrollee:

Individual/General:

Fee Code: 58 - Non15 Based on (TTWQ)/CPLX)

Direction/Voice: Passive 383692 Enforcement Id(EID): Region: 9

Order / Resolution Number: Not reported

Enforcement Action Type: Staff Enforcement Letter

Effective Date: 03/15/2012 Adoption/Issuance Date: 03/15/2012 Not reported Achieve Date: 03/15/2012 **Termination Date:** Not reported ACL Issuance Date: EPL Issuance Date: Not reported Status: Historical

SEL for Moulton Niguel Water District Title:

Description: Not reported Program: SSOMUNILRG Latest Milestone Completion Date: Not reported

Of Programs1: Total Assessment Amount: 0 Initial Assessed Amount: 0 Liability \$ Amount: 0 Project \$ Amount: 0 Liability \$ Paid: 0 Project \$ Completed: 0 Total \$ Paid/Completed Amount: 0

MOULTON NIGUEL WATER DISTRICT CS Name:

Address: 27500 LA PAZ ROAD LAGUNA NIGUEL, CA 92677 City, State, Zip:

Region: Facility Id: 631585 S105255899

Direction Distance Elevation

Site Database(s) **EPA ID Number**

MOULTON NIGUEL WATER DISTRICT CS (Continued)

S105255899

EDR ID Number

Agency Name: Moulton Niguel Water District

Place Type: Utility

Place Subtype: Collection_System Facility Type: Municipal/Domestic Agency Type: Special District

Of Agencies:

Place Latitude: Not reported Not reported Place Longitude: SIC Code 1: 4952

SIC Desc 1: Sewerage Systems Not reported SIC Code 2: SIC Desc 2: Not reported SIC Code 3: Not reported SIC Desc 3: Not reported NAICS Code 1: Not reported NAICS Desc 1: Not reported NAICS Code 2: Not reported NAICS Desc 2: Not reported NAICS Code 3: Not reported NAICS Desc 3: Not reported # Of Places:

Reg Meas Source Of Facility: Design Flow: Not reported

Threat To Water Quality: С Complexity:

Pretreatment: Not reported Facility Waste Type: Not reported Facility Waste Type 2: Not reported Facility Waste Type 3: Not reported Facility Waste Type 4: Not reported SSOMUNILRG Program:

Program Category1: SSO Program Category2: SSO # Of Programs:

9SSO10678 WDID: Reg Measure Id: 300574 Reg Measure Type: Enrollee Region:

2006-0003-DWQ Order #: Npdes# CA#: Not reported Major-Minor: Not reported Npdes Type: Not reported Reclamation: Not reported Dredge Fill Fee: Not reported Not reported 301H: 4676 Application Fee Amt Received: Status: Active Status Date: 03/17/2008 Effective Date: 08/15/2006 Expiration/Review Date: Not reported Not reported **Termination Date:** WDR Review - Amend: Not reported Not reported WDR Review - Revise/Renew: WDR Review - Rescind: Not reported WDR Review - No Action Required: Not reported WDR Review - Pending: Not reported WDR Review - Planned: Not reported

Direction Distance

EDR ID Number Elevation Site Database(s) **EPA ID Number**

MOULTON NIGUEL WATER DISTRICT CS (Continued)

Status Enrollee: Individual/General:

Fee Code: 58 - Non15 Based on (TTWQ)/CPLX)

Direction/Voice: Passive 379368 Enforcement Id(EID): Region:

Order / Resolution Number: Not reported

Staff Enforcement Letter Enforcement Action Type:

Effective Date: 06/03/2011 Adoption/Issuance Date: 06/03/2011 Achieve Date: Not reported Termination Date: 06/03/2011 Not reported ACL Issuance Date: EPL Issuance Date: Not reported Status: Historical

Title: SEL for Moulton Niguel Water District Description: Category 1, SSO Jan- Mar 2011

SSOMUNILRG Program: Latest Milestone Completion Date: Not reported

Of Programs1: 0 **Total Assessment Amount:** 0 Initial Assessed Amount: Liability \$ Amount: 0 0

Project \$ Amount: Liability \$ Paid: 0 Project \$ Completed: 0 Total \$ Paid/Completed Amount:

MOULTON NIGUEL WATER DISTRICT CS Name:

Address: 27500 LA PAZ ROAD City,State,Zip: LAGUNA NIGUEL, CA 92677

Region: Facility Id: 631585

Agency Name: Moulton Niguel Water District

Place Type: Utility

Place Subtype: Collection_System Facility Type: Municipal/Domestic Special District Agency Type:

Of Agencies:

Place Latitude: Not reported Place Longitude: Not reported SIC Code 1: 4952

SIC Desc 1: Sewerage Systems SIC Code 2: Not reported SIC Desc 2: Not reported SIC Code 3: Not reported SIC Desc 3: Not reported NAICS Code 1: Not reported NAICS Desc 1: Not reported NAICS Code 2: Not reported NAICS Desc 2: Not reported NAICS Code 3: Not reported NAICS Desc 3: Not reported

Of Places:

Reg Meas Source Of Facility: Design Flow: Not reported

Threat To Water Quality:

S105255899

Direction Distance

EDR ID Number Elevation Site Database(s) **EPA ID Number**

MOULTON NIGUEL WATER DISTRICT CS (Continued)

S105255899

С Complexity:

Not reported Pretreatment: Facility Waste Type: Not reported Facility Waste Type 2: Not reported Facility Waste Type 3: Not reported Facility Waste Type 4: Not reported Program: SSOMUNILRG

Program Category1: SSO Program Category2: SSO # Of Programs:

WDID: 9SSO10678 Reg Measure Id: 300574 Reg Measure Type: Enrollee Region:

2006-0003-DWQ Order #: Npdes# CA#: Not reported Major-Minor: Not reported Npdes Type: Not reported Reclamation: Not reported Dredge Fill Fee: Not reported 301H: Not reported Application Fee Amt Received: 4676 Status: Active Status Date: 03/17/2008 08/15/2006 Effective Date: Expiration/Review Date: Not reported **Termination Date:** Not reported WDR Review - Amend: Not reported WDR Review - Revise/Renew: Not reported WDR Review - Rescind: Not reported WDR Review - No Action Required: Not reported

Status Enrollee: Individual/General:

WDR Review - Pending:

WDR Review - Planned:

58 - Non15 Based on (TTWQ)/CPLX) Fee Code:

Not reported

Not reported

Direction/Voice: Passive Enforcement Id(EID): 377601 Region: 9

Order / Resolution Number: Not reported

Enforcement Action Type: Staff Enforcement Letter

Effective Date: 02/22/2011 Adoption/Issuance Date: 02/22/2011 Achieve Date: Not reported 02/22/2011 **Termination Date:** ACL Issuance Date: Not reported EPL Issuance Date: Not reported Status: Historical

Title: SEL for Moulton Niguel Water District CAT I SSOs

Description: CAT I SSOs Jul-Dec 2010

SSOMUNILRG Program: Latest Milestone Completion Date: Not reported

Of Programs1: 0 **Total Assessment Amount:** Initial Assessed Amount: 0 Liability \$ Amount: 0 Project \$ Amount: 0

Direction Distance Elevation

Site Database(s) **EPA ID Number**

MOULTON NIGUEL WATER DISTRICT CS (Continued)

S105255899

EDR ID Number

0 Liability \$ Paid: 0 Project \$ Completed: Total \$ Paid/Completed Amount: 0

Name: MOULTON NIGUEL WATER DISTRICT CS

27500 LA PAZ ROAD Address:

LAGUNA NIGUEL, CA 92677 City, State, Zip:

Region: Facility Id: 631585

Agency Name: Moulton Niguel Water District

Place Type: Utility

Collection_System Place Subtype: Municipal/Domestic Facility Type: Agency Type: Special District

Of Agencies:

Not reported Place Latitude: Place Longitude: Not reported 4952 SIC Code 1:

SIC Desc 1: Sewerage Systems Not reported SIC Code 2: SIC Desc 2: Not reported SIC Code 3: Not reported SIC Desc 3: Not reported NAICS Code 1: Not reported NAICS Desc 1: Not reported NAICS Code 2: Not reported NAICS Desc 2: Not reported NAICS Code 3: Not reported NAICS Desc 3: Not reported

Of Places:

Source Of Facility: Reg Meas Design Flow: Not reported

Threat To Water Quality: С Complexity:

Pretreatment: Not reported Facility Waste Type: Not reported Facility Waste Type 2: Not reported Facility Waste Type 3: Not reported Facility Waste Type 4: Not reported SSOMUNILRG Program:

Program Category1: SSO Program Category2: SSO # Of Programs:

WDID: 9SSO10678 Reg Measure Id: 300574 Reg Measure Type: Enrollee

Region:

2006-0003-DWQ Order #: Npdes# CA#: Not reported Major-Minor: Not reported Not reported Npdes Type: Reclamation: Not reported Not reported Dredge Fill Fee: 301H: Not reported Application Fee Amt Received: 4676 Status:

Active Status Date: 03/17/2008

Direction Distance

EDR ID Number Elevation Site Database(s) **EPA ID Number**

MOULTON NIGUEL WATER DISTRICT CS (Continued)

S105255899

Effective Date: 08/15/2006 Expiration/Review Date: Not reported Termination Date: Not reported WDR Review - Amend: Not reported WDR Review - Revise/Renew: Not reported Not reported WDR Review - Rescind: Not reported WDR Review - No Action Required: WDR Review - Pending: Not reported WDR Review - Planned: Not reported

Status Enrollee: Individual/General:

Fee Code: 58 - Non15 Based on (TTWQ)/CPLX)

Direction/Voice: Passive Enforcement Id(EID): 372204 Region:

Order / Resolution Number: Not reported

Enforcement Action Type: Staff Enforcement Letter

12/14/2009 Effective Date: Adoption/Issuance Date: 12/14/2009 Not reported Achieve Date: Termination Date: 12/14/2009 ACL Issuance Date: Not reported EPL Issuance Date: Not reported Status: Historical

Title: SEL for Moulton Niguel Water District

Description: Not reported Program: **SSOMUNILRG** Latest Milestone Completion Date: Not reported

Of Programs1: **Total Assessment Amount:** 0 Initial Assessed Amount: 0 Liability \$ Amount: 0 Project \$ Amount: 0 Liability \$ Paid: 0 Project \$ Completed: 0 Total \$ Paid/Completed Amount: 0

Name: MOULTON NIGUEL WATER DISTRICT CS

Address: 27500 LA PAZ ROAD City, State, Zip: LAGUNA NIGUEL, CA 92677

Region: 9 Facility Id: 631585

Agency Name: Moulton Niguel Water District

Place Type: Utility Place Subtype:

Collection_System Municipal/Domestic Facility Type: Agency Type: Special District # Of Agencies:

Place Latitude: Not reported Place Longitude: Not reported SIC Code 1: 4952

SIC Desc 1: Sewerage Systems SIC Code 2: Not reported SIC Desc 2: Not reported SIC Code 3: Not reported SIC Desc 3: Not reported NAICS Code 1: Not reported

Direction Distance

EDR ID Number Elevation Site Database(s) **EPA ID Number**

MOULTON NIGUEL WATER DISTRICT CS (Continued)

S105255899

NAICS Desc 1: Not reported NAICS Code 2: Not reported NAICS Desc 2: Not reported NAICS Code 3: Not reported NAICS Desc 3: Not reported

Of Places:

Source Of Facility: Reg Meas Design Flow: 15.6 Threat To Water Quality: 2 Complexity: С

Pretreatment: X - Facility is not a POTW Facility Waste Type: Domestic wastewater

Facility Waste Type 2: Not reported Facility Waste Type 3: Not reported Facility Waste Type 4: Not reported Program: **SSOMUNILRG**

SSO Program Category1: Program Category2: **WDR** # Of Programs:

WDID: 9 000000775 Reg Measure Id: 213957 Reg Measure Type: Enrollee

Region:

Order #: R9-2007-0005 Npdes# CA#: Not reported Major-Minor: Not reported Npdes Type: Not reported Reclamation: N - No Dredge Fill Fee: Not reported 301H: Not reported Not reported Application Fee Amt Received: Status: Active Status Date: 11/29/2017 Effective Date: 05/09/1996 Expiration/Review Date: Not reported Not reported **Termination Date:** WDR Review - Amend: Not reported WDR Review - Revise/Renew: Not reported WDR Review - Rescind: Not reported WDR Review - No Action Required: Not reported WDR Review - Pending: Not reported

Status Enrollee: Individual/General:

WDR Review - Planned:

Fee Code: 19 - Non Billable by Administrative Determination

Not reported

Direction/Voice: Passive Enforcement Id(EID): 314893

UNKNOWN Order / Resolution Number:

Staff Enforcement Letter Enforcement Action Type:

11/13/2006 Effective Date: Adoption/Issuance Date: Not reported Not reported Achieve Date: **Termination Date:** 11/13/2006 ACL Issuance Date: Not reported EPL Issuance Date: Not reported Status: Historical

MAP FINDINGS Map ID Direction

Distance

EDR ID Number Elevation Site Database(s) **EPA ID Number**

MOULTON NIGUEL WATER DISTRICT CS (Continued)

S105255899

Title: SEL, Order 96-04, Moulton Niguel WD, Jul-Sep 06

one violation within July-September 2006 Description:

Program: **WDRMUNILRG** Latest Milestone Completion Date: Not reported

Of Programs1: **Total Assessment Amount:** 0 Initial Assessed Amount: 0 Liability \$ Amount: 0 Project \$ Amount: 0 Liability \$ Paid: 0 0 Project \$ Completed: Total \$ Paid/Completed Amount: 0

MOULTON NIGUEL WATER DISTRICT CS Name:

Address: 27500 LA PAZ ROAD City, State, Zip: LAGUNA NIGUEL, CA 92677

Region:

Facility Id: 631585

Agency Name: Moulton Niguel Water District

Place Type: Utility

Place Subtype: Collection_System Municipal/Domestic Facility Type: Agency Type: Special District # Of Agencies: Not reported

Place Latitude: Place Longitude: Not reported SIC Code 1: 4952

SIC Desc 1: Sewerage Systems SIC Code 2: Not reported SIC Desc 2: Not reported SIC Code 3: Not reported SIC Desc 3: Not reported NAICS Code 1: Not reported NAICS Desc 1: Not reported NAICS Code 2: Not reported NAICS Desc 2: Not reported NAICS Code 3: Not reported NAICS Desc 3: Not reported

Of Places: Source Of Facility: Reg Meas Design Flow: 15.6

Threat To Water Quality: 2 Complexity: С

X - Facility is not a POTW Pretreatment: Facility Waste Type: Domestic wastewater

Facility Waste Type 2: Not reported Facility Waste Type 3: Not reported Facility Waste Type 4: Not reported SSOMUNILRG Program:

Program Category1: SSO Program Category2: WDR # Of Programs:

9 000000775 WDID: Reg Measure Id: 213957 Reg Measure Type: Enrollee Region:

Order #: R9-2007-0005

Direction Distance

Elevation Site Database(s) EPA ID Number

MOULTON NIGUEL WATER DISTRICT CS (Continued)

S105255899

EDR ID Number

Npdes# CA#: Not reported Major-Minor: Not reported Npdes Type: Not reported Reclamation: N - No Dredge Fill Fee: Not reported 301H: Not reported Application Fee Amt Received: Not reported Status: Active Status Date: 11/29/2017 Effective Date: 05/09/1996 Expiration/Review Date: Not reported Termination Date: Not reported WDR Review - Amend: Not reported WDR Review - Revise/Renew: Not reported WDR Review - Rescind: Not reported WDR Review - No Action Required: Not reported WDR Review - Pending: Not reported WDR Review - Planned: Not reported

Status Enrollee: Y
Individual/General: I

Fee Code: 19 - Non Billable by Administrative Determination

Direction/Voice: Passive
Enforcement Id(EID): 305082
Region: 9

Order / Resolution Number: Not reported

Enforcement Action Type: Staff Enforcement Letter

Effective Date: 06/19/2006
Adoption/Issuance Date: 06/19/2006
Achieve Date: Not reported
Termination Date: 06/19/2006
ACL Issuance Date: Not reported
EPL Issuance Date: Not reported
Status: Historical

Title: SEL, Order 96-04, Moulton Niguel Water District (MNWD), Apr05-Mar06

Description: Quarterly Sanitary Sewer Overlow Reports, April 2005-March

2006, three overflows

Program: WDRMUNILRG
Latest Milestone Completion Date: Not reported

Of Programs1: 1
Total Assessment Amount: 0
Initial Assessed Amount: 0
Liability \$ Amount: 0
Project \$ Amount: 0
Liability \$ Paid: 0
Project \$ Completed: 0
Total \$ Paid/Completed Amount: 0

Name: MOULTON NIGUEL WATER DISTRICT CS

Address: 27500 LA PAZ ROAD

City, State, Zip: LAGUNA NIGUEL, CA 92677

Region: 9 Facility Id: 9

Agency Name: Moulton Niguel Water District

Place Type: Utility

Place Subtype: Collection_System
Facility Type: Municipal/Domestic
Agency Type: Special District

Direction Distance Elevation

on Site Database(s) EPA ID Number

MOULTON NIGUEL WATER DISTRICT CS (Continued)

S105255899

EDR ID Number

Of Agencies:

Place Latitude: Not reported Place Longitude: Not reported SIC Code 1: 4952

SIC Desc 1: Sewerage Systems SIC Code 2: Not reported SIC Desc 2: Not reported SIC Code 3: Not reported SIC Desc 3: Not reported NAICS Code 1: Not reported NAICS Desc 1: Not reported Not reported NAICS Code 2: NAICS Desc 2: Not reported NAICS Code 3: Not reported NAICS Desc 3: Not reported # Of Places: Source Of Facility: Reg Meas

Design Flow: 15.6
Threat To Water Quality: 2
Complexity: C

Pretreatment: X - Facility is not a POTW Facility Waste Type: Domestic wastewater Facility Waste Type 2: Not reported

Facility Waste Type 3: Not reported
Facility Waste Type 4: Not reported
Program: SSOMUNILRG
Program Category1: SSO

Program Category1: SSO
Program Category2: WDR
Of Programs: 1

 WDID:
 9 000000775

 Reg Measure Id:
 213957

 Reg Measure Type:
 Enrollee

 Region:
 9

Order #: R9-2007-0005 Npdes# CA#: Not reported Not reported Major-Minor: Npdes Type: Not reported Reclamation: N - No Dredge Fill Fee: Not reported 301H: Not reported Application Fee Amt Received: Not reported Status: Active Status Date: 11/29/2017 05/09/1996 Effective Date: Not reported Expiration/Review Date: **Termination Date:** Not reported WDR Review - Amend: Not reported WDR Review - Revise/Renew: Not reported WDR Review - Rescind: Not reported WDR Review - No Action Required: Not reported WDR Review - Pending: Not reported WDR Review - Planned: Not reported

Status Enrollee: Y
Individual/General: I

Fee Code: 19 - Non Billable by Administrative Determination

Direction/Voice: Passive Enforcement Id(EID): 254774

Direction Distance

EDR ID Number Elevation Site Database(s) **EPA ID Number**

MOULTON NIGUEL WATER DISTRICT CS (Continued)

S105255899

Region: 9

Order / Resolution Number: R9-2005-0053 Enforcement Action Type: Notice of Violation Effective Date: 02/02/2005 Adoption/Issuance Date: Not reported Achieve Date: Not reported **Termination Date:** 02/02/2005 ACL Issuance Date: Not reported EPL Issuance Date: Not reported Status: Historical

Enforcement - 9 000000775 Title:

NOV for 12,000-gallon SSO at the intersection of Clubhouse Description:

Drive & Niguel Road in Laguna Niguel caused by a sewer line break. Salt Creek and Monarch Beach in Dana Point posted to

prevent public contact.

WDRMUNILRG Program:

Latest Milestone Completion Date: Not reported # Of Programs1: **Total Assessment Amount:** 0

0 Initial Assessed Amount: 0 Liability \$ Amount: Project \$ Amount: 0 Liability \$ Paid: 0 Project \$ Completed: 0 Total \$ Paid/Completed Amount:

Name: MOULTON NIGUEL WATER DISTRICT CS

Address: 27500 LA PAZ ROAD City, State, Zip: LAGUNA NIGUEL, CA 92677

Region: Facility Id: 631585

Agency Name: Moulton Niguel Water District

Place Type: Utility

Place Subtype: Collection System Municipal/Domestic Facility Type: Agency Type: Special District

Of Agencies:

Place Latitude: Not reported Place Longitude: Not reported SIC Code 1: 4952

SIC Desc 1: Sewerage Systems SIC Code 2: Not reported SIC Desc 2: Not reported SIC Code 3: Not reported SIC Desc 3: Not reported NAICS Code 1: Not reported NAICS Desc 1: Not reported NAICS Code 2: Not reported NAICS Desc 2: Not reported NAICS Code 3: Not reported NAICS Desc 3: Not reported

Of Places:

Source Of Facility: Reg Meas Design Flow: 15.6 Threat To Water Quality: 2 Complexity: С

Pretreatment: X - Facility is not a POTW

Direction Distance

EDR ID Number Elevation Site Database(s) **EPA ID Number**

MOULTON NIGUEL WATER DISTRICT CS (Continued)

S105255899

Facility Waste Type: Domestic wastewater

Facility Waste Type 2: Not reported Facility Waste Type 3: Not reported Facility Waste Type 4: Not reported Program: **SSOMUNILRG**

Program Category1: SSO Program Category2: WDR # Of Programs:

WDID: 9 000000775 Reg Measure Id: 213957 Reg Measure Type: Enrollee Region:

R9-2007-0005 Order #: Npdes# CA#: Not reported Major-Minor: Not reported Npdes Type: Not reported Reclamation: N - No Dredge Fill Fee: Not reported 301H: Not reported Application Fee Amt Received: Not reported Status: Active Status Date: 11/29/2017 Effective Date: 05/09/1996 Expiration/Review Date: Not reported **Termination Date:** Not reported Not reported WDR Review - Amend: WDR Review - Revise/Renew: Not reported WDR Review - Rescind: Not reported WDR Review - No Action Required: Not reported WDR Review - Pending: Not reported WDR Review - Planned: Not reported

Status Enrollee: Individual/General:

Fee Code: 19 - Non Billable by Administrative Determination

Direction/Voice: Passive 252621 Enforcement Id(EID): Region:

UNKNOWN Order / Resolution Number:

Staff Enforcement Letter **Enforcement Action Type:**

Effective Date: 09/02/2004 Adoption/Issuance Date: Not reported Achieve Date: Not reported **Termination Date:** 09/02/2004 ACL Issuance Date: Not reported **EPL Issuance Date:** Not reported Status: Historical

Title: Enforcement - 9 000000775

Description: One SSO during the January- March 2004 reporting period. No SSOs reported during the April- June 2004 reporting period

WDRMUNILRG Program: Latest Milestone Completion Date: Not reported

Of Programs1: 0 **Total Assessment Amount:** Initial Assessed Amount: 0 Liability \$ Amount: 0 Project \$ Amount: 0 Liability \$ Paid: 0

Direction Distance Elevation

Site Database(s) EPA ID Number

MOULTON NIGUEL WATER DISTRICT CS (Continued)

Project \$ Completed: 0
Total \$ Paid/Completed Amount: 0

Name: MOULTON NIGUEL WATER DISTRICT CS

Address: 27500 LA PAZ ROAD
City,State,Zip: LAGUNA NIGUEL, CA 92677

Region: 9 Facility Id: 631585

Agency Name: Moulton Niguel Water District

Place Type: Utility

Place Subtype: Collection_System
Facility Type: Municipal/Domestic
Agency Type: Special District

Of Agencies: 1

Place Latitude: Not reported Place Longitude: Not reported SIC Code 1: 4952

SIC Desc 1: Sewerage Systems SIC Code 2: Not reported Not reported SIC Desc 2: SIC Code 3: Not reported SIC Desc 3: Not reported NAICS Code 1: Not reported NAICS Desc 1: Not reported Not reported NAICS Code 2: NAICS Desc 2: Not reported NAICS Code 3: Not reported NAICS Desc 3: Not reported

Of Places:

Source Of Facility: Reg Meas
Design Flow: 15.6
Threat To Water Quality: 2
Complexity: C

Pretreatment: X - Facility is not a POTW Facility Waste Type: Domestic wastewater

Facility Waste Type 2: Not reported
Facility Waste Type 3: Not reported
Facility Waste Type 4: Not reported
Program: SSOMUNILRG

Program Category1: SSO
Program Category2: WDR
Of Programs: 1

 WDID:
 9 000000775

 Reg Measure Id:
 213957

 Reg Measure Type:
 Enrollee

 Region:
 9

Order #: R9-2007-0005
Npdes# CA#: Not reported
Major-Minor: Not reported
Npdes Type: Not reported
Reclamation: N - No

Dredge Fill Fee:

301H:

Application Fee Amt Received:
Status:

Status Date:

Dredge Fill Fee:

Not reported
Not reported
Active

11/29/2017

Effective Date:

05/09/1996

EDR ID Number

S105255899

Direction Distance

Elevation Site Database(s) EPA ID Number

MOULTON NIGUEL WATER DISTRICT CS (Continued)

S105255899

EDR ID Number

Expiration/Review Date: Not reported **Termination Date:** Not reported WDR Review - Amend: Not reported WDR Review - Revise/Renew: Not reported WDR Review - Rescind: Not reported WDR Review - No Action Required: Not reported WDR Review - Pending: Not reported WDR Review - Planned: Not reported

Status Enrollee: Y
Individual/General: I

Fee Code: 19 - Non Billable by Administrative Determination

Direction/Voice: Passive
Enforcement Id(EID): 250086
Region: 9

UNKNOWN Order / Resolution Number: Notice of Violation **Enforcement Action Type:** 12/11/2003 Effective Date: Adoption/Issuance Date: Not reported Achieve Date: Not reported **Termination Date:** Not reported ACL Issuance Date: Not reported **EPL Issuance Date:** Not reported Status: Withdrawn

Title: Enforcement - 9 000000775

Description: NOV for 1,800 gal sanitary sewer overflow on 11/14/03.

Program: WDRMUNILRG
Latest Milestone Completion Date: Not reported

Of Programs1: 1
Total Assessment Amount: 0
Initial Assessed Amount: 0
Liability \$ Amount: 0
Project \$ Amount: 0
Liability \$ Paid: 0
Project \$ Completed: 0
Total \$ Paid/Completed Amount: 0

Name: MOULTON NIGUEL WATER DISTRICT CS

Address: 27500 LA PAZ ROAD
City,State,Zip: LAGUNA NIGUEL, CA 92677

 Region:
 9

 Facility Id:
 631585

Agency Name: Moulton Niguel Water District

Place Type: Utility

Place Subtype: Collection_System
Facility Type: Municipal/Domestic
Agency Type: Special District
Of Agencies: 1

Place Latitude: Not reported
Place Longitude: Not reported
SIC Code 1: 4952

SIC Desc 1: Sewerage Systems
SIC Code 2: Not reported
SIC Desc 2: Not reported
SIC Code 3: Not reported
SIC Desc 3: Not reported
NAICS Code 1: Not reported
NAICS Desc 1: Not reported

Direction Distance

EDR ID Number Elevation Site Database(s) **EPA ID Number**

MOULTON NIGUEL WATER DISTRICT CS (Continued)

S105255899

NAICS Code 2: Not reported NAICS Desc 2: Not reported NAICS Code 3: Not reported NAICS Desc 3: Not reported

Of Places:

Source Of Facility: Reg Meas Design Flow: 15.6 Threat To Water Quality: 2 Complexity: С

Pretreatment: X - Facility is not a POTW Facility Waste Type: Domestic wastewater

Facility Waste Type 2: Not reported Facility Waste Type 3: Not reported Facility Waste Type 4: Not reported SSOMUNILRG Program:

Program Category1: SSO Program Category2: **WDR** # Of Programs:

9 000000775 WDID: Reg Measure Id: 213957 Reg Measure Type: Enrollee

Region: 9 Order #: R9-2007-0005 Npdes# CA#: Not reported Major-Minor: Not reported Not reported Npdes Type: Reclamation: N - No Dredge Fill Fee: Not reported 301H: Not reported Application Fee Amt Received: Not reported Active Status: Status Date: 11/29/2017 Effective Date: 05/09/1996 Expiration/Review Date: Not reported Not reported **Termination Date:** Not reported WDR Review - Amend:

WDR Review - Revise/Renew: Not reported WDR Review - Rescind: Not reported WDR Review - No Action Required: Not reported WDR Review - Pending: Not reported WDR Review - Planned: Not reported

Status Enrollee: Individual/General:

19 - Non Billable by Administrative Determination Fee Code:

Direction/Voice: Passive 242493 Enforcement Id(EID): 9 Region:

UNKNOWN Order / Resolution Number:

Enforcement Action Type: Staff Enforcement Letter

Effective Date: 09/02/2003 Not reported Adoption/Issuance Date: Achieve Date: Not reported 09/02/2003 **Termination Date:** ACL Issuance Date: Not reported EPL Issuance Date: Not reported Status: Historical

Title: Enforcement - 9 000000775

Direction Distance

EDR ID Number Elevation Site Database(s) **EPA ID Number**

MOULTON NIGUEL WATER DISTRICT CS (Continued)

S105255899

Description: There was one spill during the April-June 2003 quarterly

period. WDRMUNILRG Program: Latest Milestone Completion Date: Not reported

Of Programs1: **Total Assessment Amount:** 0 Initial Assessed Amount: 0 Liability \$ Amount: 0 Project \$ Amount: 0 Liability \$ Paid: 0 0 Project \$ Completed: Total \$ Paid/Completed Amount: 0

MOULTON NIGUEL WATER DISTRICT CS Name:

Address: 27500 LA PAZ ROAD City, State, Zip: LAGUNA NIGUEL, CA 92677

Region: Facility Id: 631585

Agency Name: Moulton Niguel Water District

Utility Place Type:

Collection_System Place Subtype: Municipal/Domestic Facility Type: Agency Type: Special District # Of Agencies: 1 Place Latitude: Not reported

Place Longitude: Not reported SIC Code 1: 4952 SIC Desc 1: Sewerage Systems SIC Code 2: Not reported SIC Desc 2: Not reported

SIC Code 3: Not reported SIC Desc 3: Not reported NAICS Code 1: Not reported NAICS Desc 1: Not reported NAICS Code 2: Not reported NAICS Desc 2: Not reported NAICS Code 3: Not reported NAICS Desc 3: Not reported # Of Places:

Reg Meas Source Of Facility: Design Flow: 15.6 Threat To Water Quality: 2 Complexity: С

X - Facility is not a POTW Pretreatment: Facility Waste Type: Domestic wastewater

Facility Waste Type 2: Not reported Facility Waste Type 3: Not reported Facility Waste Type 4: Not reported SSOMUNILRG Program:

Program Category1: SSO Program Category2: WDR # Of Programs:

WDID: 9 000000775 Reg Measure Id: 213957 Reg Measure Type: Enrollee Region:

Order #: R9-2007-0005

Direction Distance

Elevation Site Database(s) EPA ID Number

MOULTON NIGUEL WATER DISTRICT CS (Continued)

S105255899

EDR ID Number

Npdes# CA#: Not reported Major-Minor: Not reported Npdes Type: Not reported Reclamation: N - No Dredge Fill Fee: Not reported 301H: Not reported Application Fee Amt Received: Not reported Status: Active Status Date: 11/29/2017 Effective Date: 05/09/1996 Expiration/Review Date: Not reported Termination Date: Not reported WDR Review - Amend: Not reported WDR Review - Revise/Renew: Not reported WDR Review - Rescind: Not reported WDR Review - No Action Required: Not reported WDR Review - Pending: Not reported WDR Review - Planned: Not reported

Status Enrollee: Y
Individual/General: I

Fee Code: 19 - Non Billable by Administrative Determination

Direction/Voice: Passive
Enforcement Id(EID): 236864
Region: 9

Order / Resolution Number: UNKNOWN

Enforcement Action Type: Staff Enforcement Letter

Effective Date: 07/25/2001
Adoption/Issuance Date: Not reported
Achieve Date: Not reported
Termination Date: 07/25/2001
ACL Issuance Date: Not reported
EPL Issuance Date: Not reported
Status: Historical

Title: Enforcement - 9 000000775

Description: April-June 2001 Quarterly Sanitary Sewer Overflow Report SEL

Not reported WDRMUNILRG

Program: WDRMUNILR Latest Milestone Completion Date: WDRMUNILR Not reported

Of Programs1: 1
Total Assessment Amount: 0
Initial Assessed Amount: 0
Liability \$ Amount: 0
Project \$ Amount: 0
Liability \$ Paid: 0
Project \$ Completed: 0
Total \$ Paid/Completed Amount: 0

Name: MOULTON NIGUEL WATER DISTRICT CS

Address: 27500 LA PAZ ROAD

City, State, Zip: LAGUNA NIGUEL, CA 92677

Region: 9 Facility Id: 9

Agency Name: Moulton Niguel Water District

Place Type: Utility

Place Subtype: Collection_System
Facility Type: Municipal/Domestic
Agency Type: Special District

Direction Distance Elevation

vation Site Database(s) EPA ID Number

MOULTON NIGUEL WATER DISTRICT CS (Continued)

S105255899

EDR ID Number

Of Agencies: 1

Place Latitude: Not reported Place Longitude: Not reported SIC Code 1: 4952

SIC Desc 1: Sewerage Systems SIC Code 2: Not reported SIC Desc 2: Not reported SIC Code 3: Not reported SIC Desc 3: Not reported NAICS Code 1: Not reported NAICS Desc 1: Not reported NAICS Code 2: Not reported NAICS Desc 2: Not reported NAICS Code 3: Not reported NAICS Desc 3: Not reported # Of Places:

Source Of Facility: Reg Meas
Design Flow: 15.6
Threat To Water Quality: 2
Complexity: C

Pretreatment: X - Facility is not a POTW Facility Waste Type: Domestic wastewater

Facility Waste Type 2: Not reported
Facility Waste Type 3: Not reported
Facility Waste Type 4: Not reported
Program: SSOMUNILRG

Program Category1: SSO
Program Category2: WDR
Of Programs: 1

 WDID:
 9 000000775

 Reg Measure Id:
 213957

 Reg Measure Type:
 Enrollee

 Region:
 9

Order #: R9-2007-0005 Npdes# CA#: Not reported Not reported Major-Minor: Not reported Npdes Type: Reclamation: N - No Dredge Fill Fee: Not reported 301H: Not reported Application Fee Amt Received: Not reported Status: Active Status Date: 11/29/2017 05/09/1996 Effective Date: Not reported Expiration/Review Date: **Termination Date:** Not reported WDR Review - Amend: Not reported WDR Review - Revise/Renew: Not reported WDR Review - Rescind: Not reported WDR Review - No Action Required: Not reported WDR Review - Pending: Not reported WDR Review - Planned: Not reported

Status Enrollee: Y
Individual/General: I

Fee Code: 19 - Non Billable by Administrative Determination

Direction/Voice: Passive Enforcement Id(EID): 235932

Direction Distance

Elevation Site Database(s) EPA ID Number

MOULTON NIGUEL WATER DISTRICT CS (Continued)

S105255899

EDR ID Number

Region: 9

Order / Resolution Number: UNKNOWN

Enforcement Action Type: Staff Enforcement Letter

Effective Date: 06/22/2001
Adoption/Issuance Date: Not reported
Achieve Date: Not reported
Termination Date: 06/22/2001
ACL Issuance Date: Not reported
EPL Issuance Date: Not reported
Status: Historical

Title: Enforcement - 9 000000775

Description: Quarterly Sanitary Sewer Overflow Report response letter

Program: WDRMUNILRG
Latest Milestone Completion Date: Not reported

Of Programs1: 1
Total Assessment Amount: 0
Initial Assessed Amount: 0
Liability \$ Amount: 0
Project \$ Amount: 0
Liability \$ Paid: 0
Project \$ Completed: 0
Total \$ Paid/Completed Amount: 0

Name: MOULTON NIGUEL WATER DISTRICT CS

Address: 27500 LA PAZ ROAD

City, State, Zip: LAGUNA NIGUEL, CA 92677

Region: 9 Facility Id: 631585

Agency Name: Moulton Niguel Water District

Place Type: Utility

Place Subtype: Collection_System
Facility Type: Municipal/Domestic
Agency Type: Special District

Of Agencies: 1

Place Latitude: Not reported
Place Longitude: Not reported
SIC Code 1: 4952

SIC Desc 1: Sewerage Systems Not reported SIC Code 2: SIC Desc 2: Not reported SIC Code 3: Not reported SIC Desc 3: Not reported NAICS Code 1: Not reported NAICS Desc 1: Not reported NAICS Code 2: Not reported NAICS Desc 2: Not reported NAICS Code 3: Not reported NAICS Desc 3: Not reported # Of Places: Source Of Facility: Reg Meas

Design Flow: 15.6
Threat To Water Quality: 2
Complexity: C

Pretreatment: X - Facility is not a POTW Facility Waste Type: Domestic wastewater

Facility Waste Type 2: Not reported Facility Waste Type 3: Not reported

Map ID MAP FINDINGS
Direction

Direction Distance Elevation

ion Site Database(s) EPA ID Number

MOULTON NIGUEL WATER DISTRICT CS (Continued)

S105255899

EDR ID Number

Facility Waste Type 4: Not reported Program: SSOMUNILRG

Program Category1: SSO
Program Category2: WDR
Of Programs: 1

 WDID:
 9 000000775

 Reg Measure Id:
 213957

 Reg Measure Type:
 Enrollee

 Region:
 9

Order #: R9-2007-0005 Npdes# CA#: Not reported Not reported Major-Minor: Not reported Npdes Type: Reclamation: N - No Dredge Fill Fee: Not reported 301H: Not reported Application Fee Amt Received: Not reported Status: Active Status Date: 11/29/2017 05/09/1996 Effective Date: Expiration/Review Date: Not reported **Termination Date:** Not reported WDR Review - Amend: Not reported WDR Review - Revise/Renew: Not reported Not reported WDR Review - Rescind: Not reported WDR Review - No Action Required: WDR Review - Pending: Not reported WDR Review - Planned: Not reported

Status Enrollee: \\Individual/General: \| \I

Fee Code: 19 - Non Billable by Administrative Determination

Direction/Voice: Passive
Enforcement Id(EID): 235931
Region: 9

R9-2001-0169 Order / Resolution Number: Enforcement Action Type: 13267 Letter 06/15/2001 Effective Date: Adoption/Issuance Date: Not reported Achieve Date: Not reported Termination Date: Not reported ACL Issuance Date: Not reported EPL Issuance Date: Not reported Status: Historical

Title: Enforcement - 9 000000775

Description: 13267 letter
Program: WDRMUNILRG
Latest Milestone Completion Date: Not reported

Of Programs1: 1
Total Assessment Amount: 0
Initial Assessed Amount: 0
Liability \$ Amount: 0
Project \$ Amount: 0
Liability \$ Paid: 0
Project \$ Completed: 0
Total \$ Paid/Completed Amount: 0

Name: MOULTON NIGUEL WATER DISTRICT CS

Direction Distance Elevation

vation Site Database(s) EPA ID Number

MOULTON NIGUEL WATER DISTRICT CS (Continued)

S105255899

EDR ID Number

Address: 27500 LA PAZ ROAD

City, State, Zip: LAGUNA NIGUEL, CA 92677

Region: 9 Facility Id: 9

Agency Name: Moulton Niguel Water District

Place Type: Utility

Place Subtype: Collection_System
Facility Type: Municipal/Domestic
Agency Type: Special District

Of Agencies:

Place Latitude: Not reported
Place Longitude: Not reported
SIC Code 1: 4952

SIC Desc 1: Sewerage Systems SIC Code 2: Not reported Not reported SIC Desc 2: SIC Code 3: Not reported SIC Desc 3: Not reported NAICS Code 1: Not reported NAICS Desc 1: Not reported NAICS Code 2: Not reported NAICS Desc 2: Not reported NAICS Code 3: Not reported NAICS Desc 3: Not reported # Of Places: Source Of Facility: Reg Meas Design Flow: 15.6

Design Flow: 15.1
Threat To Water Quality: 2
Complexity: C

Pretreatment: X - Facility is not a POTW Facility Waste Type: Domestic wastewater

Facility Waste Type 2: Not reported
Facility Waste Type 3: Not reported
Facility Waste Type 4: Not reported
Program: SSOMUNILRG

Program Category1: SSO
Program Category2: WDR
Of Programs: 1

 WDID:
 9 000000775

 Reg Measure Id:
 213957

 Reg Measure Type:
 Enrollee

 Region:
 9

Order #: R9-2007-0005 Npdes# CA#: Not reported Major-Minor: Not reported Npdes Type: Not reported Reclamation: N - No Dredge Fill Fee: Not reported 301H: Not reported Application Fee Amt Received: Not reported Status: Active Status Date: 11/29/2017 05/09/1996 Effective Date: Expiration/Review Date: Not reported Termination Date: Not reported WDR Review - Amend: Not reported WDR Review - Revise/Renew: Not reported

Map ID MAP FINDINGS
Direction

Distance

Elevation Site Database(s) EPA ID Number

MOULTON NIGUEL WATER DISTRICT CS (Continued)

S105255899

EDR ID Number

WDR Review - Rescind:
WDR Review - No Action Required:
WDR Review - Pending:
WDR Review - Planned:
Not reported
Not reported
Not reported

Status Enrollee: Y
Individual/General: I

Fee Code: 19 - Non Billable by Administrative Determination

Direction/Voice: Passive
Enforcement Id(EID): 235445
Region: 9

UNKNOWN Order / Resolution Number: Enforcement Action Type: Notice of Violation 06/15/2001 Effective Date: Adoption/Issuance Date: Not reported Achieve Date: Not reported Termination Date: 06/15/2001 ACL Issuance Date: Not reported **EPL Issuance Date:** Not reported Status: Historical

Title: Enforcement - 9 000000775

Description: NOV 2001-169
Program: WDRMUNILRG
Latest Milestone Completion Date: Not reported

Of Programs1: 1
Total Assessment Amount: 0
Initial Assessed Amount: 0
Liability \$ Amount: 0
Project \$ Amount: 0
Liability \$ Paid: 0
Project \$ Completed: 0
Total \$ Paid/Completed Amount: 0

Name: MOULTON NIGUEL WATER DISTRICT CS

Address: 27500 LA PAZ ROAD
City,State,Zip: LAGUNA NIGUEL, CA 92677

Region: 9 Facility Id: 9

Agency Name: Moulton Niguel Water District

Place Type: Utility

Place Subtype: Collection_System
Facility Type: Municipal/Domestic
Agency Type: Special District

Of Agencies: 1

Place Latitude: Not reported
Place Longitude: Not reported
SIC Code 1: 4952

SIC Desc 1: Sewerage Systems SIC Code 2: Not reported SIC Desc 2: Not reported SIC Code 3: Not reported Not reported SIC Desc 3: NAICS Code 1: Not reported NAICS Desc 1: Not reported NAICS Code 2: Not reported NAICS Desc 2: Not reported NAICS Code 3: Not reported NAICS Desc 3: Not reported

Direction Distance

EDR ID Number Elevation Site Database(s) **EPA ID Number**

MOULTON NIGUEL WATER DISTRICT CS (Continued)

S105255899

Of Places:

Reg Meas Source Of Facility: Design Flow: 15.6 Threat To Water Quality: 2 С Complexity:

Pretreatment: X - Facility is not a POTW Facility Waste Type: Domestic wastewater

Facility Waste Type 2: Not reported Facility Waste Type 3: Not reported Facility Waste Type 4: Not reported **SSOMUNILRG** Program:

Program Category1: SSO Program Category2: WDR # Of Programs:

9 000000775 WDID: Reg Measure Id: 213957 Reg Measure Type: Enrollee Region:

R9-2007-0005 Order #: Npdes# CA#: Not reported Major-Minor: Not reported Npdes Type: Not reported Reclamation: N - No Dredge Fill Fee: Not reported 301H: Not reported Application Fee Amt Received: Not reported Status: Active Status Date: 11/29/2017 05/09/1996 Effective Date: Expiration/Review Date: Not reported Not reported **Termination Date:** WDR Review - Amend: Not reported WDR Review - Revise/Renew: Not reported WDR Review - Rescind: Not reported WDR Review - No Action Required: Not reported WDR Review - Pending: Not reported

Status Enrollee: Individual/General:

WDR Review - Planned:

Fee Code: 19 - Non Billable by Administrative Determination

Not reported

Direction/Voice: Passive Enforcement Id(EID): 235277 Region:

UNKNOWN Order / Resolution Number:

Staff Enforcement Letter Enforcement Action Type:

Effective Date: 11/28/2000 Adoption/Issuance Date: Not reported Achieve Date: Not reported **Termination Date:** 11/28/2000 ACL Issuance Date: Not reported **EPL Issuance Date:** Not reported Status: Historical

Enforcement - 9 000000775 Title:

Description: See Region 9 SEWER001 database for further details.

Program: **WDRMUNILRG** Latest Milestone Completion Date: Not reported

Of Programs1:

Direction Distance

EDR ID Number Elevation Site Database(s) **EPA ID Number**

MOULTON NIGUEL WATER DISTRICT CS (Continued)

S105255899

0 Total Assessment Amount: 0 Initial Assessed Amount: Liability \$ Amount: 0 Project \$ Amount: 0 Liability \$ Paid: 0 Project \$ Completed: 0 Total \$ Paid/Completed Amount: 0

Name: MOULTON NIGUEL WATER DISTRICT CS

Address: 27500 LA PAZ ROAD LAGUNA NIGUEL, CA 92677 City,State,Zip:

Region: Facility Id: 631585

Agency Name: Moulton Niguel Water District

Place Type: Utility

Place Subtype: Collection_System Facility Type: Municipal/Domestic Agency Type: Special District

Of Agencies:

Not reported Place Latitude: Place Longitude: Not reported

SIC Code 1: 4952

SIC Desc 1: Sewerage Systems SIC Code 2: Not reported Not reported SIC Desc 2: SIC Code 3: Not reported SIC Desc 3: Not reported NAICS Code 1: Not reported NAICS Desc 1: Not reported NAICS Code 2: Not reported NAICS Desc 2: Not reported NAICS Code 3: Not reported NAICS Desc 3: Not reported

Of Places:

Source Of Facility: Reg Meas Design Flow: 15.6 Threat To Water Quality: 2 Complexity:

X - Facility is not a POTW Pretreatment: Domestic wastewater Facility Waste Type:

Facility Waste Type 2: Not reported Facility Waste Type 3: Not reported Facility Waste Type 4: Not reported **SSOMUNILRG** Program:

Program Category1: SSO Program Category2: WDR # Of Programs:

9 000000775 WDID: Reg Measure Id: 213957 Reg Measure Type: Enrollee Region:

R9-2007-0005 Order #: Npdes# CA#: Not reported Major-Minor: Not reported Npdes Type: Not reported Reclamation: N - No Dredge Fill Fee: Not reported

MAP FINDINGS Map ID Direction

Distance

EDR ID Number Elevation Site Database(s) **EPA ID Number**

MOULTON NIGUEL WATER DISTRICT CS (Continued)

S105255899

301H: Not reported Application Fee Amt Received: Not reported Status: Active Status Date: 11/29/2017 Effective Date: 05/09/1996 Expiration/Review Date: Not reported Not reported Termination Date: WDR Review - Amend: Not reported WDR Review - Revise/Renew: Not reported WDR Review - Rescind: Not reported WDR Review - No Action Required: Not reported WDR Review - Pending: Not reported WDR Review - Planned: Not reported

Status Enrollee: Individual/General:

Fee Code: 19 - Non Billable by Administrative Determination

Direction/Voice: Passive 234993 Enforcement Id(EID): Region:

Order / Resolution Number: UNKNOWN

Enforcement Action Type: Staff Enforcement Letter

Effective Date: 08/18/2000 Adoption/Issuance Date: Not reported Achieve Date: Not reported 08/18/2000 Termination Date: ACL Issuance Date: Not reported **EPL Issuance Date:** Not reported Status: Historical

Enforcement - 9 000000775 Title:

Description: linked to 5 violations of 96-04 SSO. SEL dated 8/18/00.

WDRMUNILRG Program: Latest Milestone Completion Date: Not reported

Of Programs1: **Total Assessment Amount:** 0 Initial Assessed Amount: 0 Liability \$ Amount: 0 Project \$ Amount: 0 Liability \$ Paid: 0 Project \$ Completed: 0 Total \$ Paid/Completed Amount:

MOULTON NIGUEL WATER DISTRICT CS Name:

Address: 27500 LA PAZ ROAD City,State,Zip: LAGUNA NIGUEL, CA 92677

Region:

Facility Id: 631585

Agency Name: Moulton Niguel Water District

Place Type: Utility

Place Subtype: Collection_System Facility Type: Municipal/Domestic Agency Type: Special District

Of Agencies:

Place Latitude: Not reported Place Longitude: Not reported SIC Code 1: 4952

SIC Desc 1: Sewerage Systems SIC Code 2: Not reported

Direction
Distance

Elevation Site Database(s) EPA ID Number

MOULTON NIGUEL WATER DISTRICT CS (Continued)

S105255899

EDR ID Number

SIC Desc 2: Not reported SIC Code 3: Not reported SIC Desc 3: Not reported NAICS Code 1: Not reported NAICS Desc 1: Not reported NAICS Code 2: Not reported NAICS Desc 2: Not reported NAICS Code 3: Not reported NAICS Desc 3: Not reported

Of Places:

Source Of Facility: Reg Meas
Design Flow: 15.6
Threat To Water Quality: 2
Complexity: C

Pretreatment: X - Facility is not a POTW Facility Waste Type: Domestic wastewater

Facility Waste Type 2: Not reported
Facility Waste Type 3: Not reported
Facility Waste Type 4: Not reported
Program: SSOMUNILRG

Program Category1: SSO
Program Category2: WDR
Of Programs: 1

 WDID:
 9 000000775

 Reg Measure Id:
 213957

 Reg Measure Type:
 Enrollee

Region:

Order #: R9-2007-0005 Npdes# CA#: Not reported Major-Minor: Not reported Not reported Npdes Type: N - No Reclamation: Dredge Fill Fee: Not reported 301H: Not reported Application Fee Amt Received: Not reported Active Status: Status Date: 11/29/2017 Effective Date: 05/09/1996 Expiration/Review Date: Not reported Termination Date: Not reported WDR Review - Amend: Not reported WDR Review - Revise/Renew: Not reported WDR Review - Rescind: Not reported WDR Review - No Action Required: Not reported WDR Review - Pending: Not reported WDR Review - Planned: Not reported

Status Enrollee: Y
Individual/General: I

Fee Code: 19 - Non Billable by Administrative Determination

Direction/Voice: Passive
Enforcement Id(EID): 234900
Region: 9
Order / Resolution Number: UNKNOWN
Enforcement Action Type: 13267 Letter
Effective Date: 11/20/2000

Adoption/Issuance Date: Not reported Achieve Date: 2000-12-07

Direction Distance

EDR ID Number Elevation Site Database(s) **EPA ID Number**

MOULTON NIGUEL WATER DISTRICT CS (Continued)

S105255899

Termination Date: Not reported ACL Issuance Date: Not reported EPL Issuance Date: Not reported Status: Historical

Enforcement - 9 000000775 Title:

Description: 3,600 gallons total overflow; 3,400 gallons recovered. 700

gallons total overflow; 700 gallons recovered. 2,000 gallons total overflow; 1,200 gallons recovered. 300 gallons total overflow; 300 gallons recovered.

Program: **WDRMUNILRG**

2000-12-07 Latest Milestone Completion Date:

Of Programs1: 0 **Total Assessment Amount:** Initial Assessed Amount: 0 Liability \$ Amount: 0 Project \$ Amount: 0 Liability \$ Paid: 0 Project \$ Completed: 0 Total \$ Paid/Completed Amount:

Name: MOULTON NIGUEL WATER DISTRICT CS

Address: 27500 LA PAZ ROAD City, State, Zip: LAGUNA NIGUEL. CA 92677

Region:

Facility Id: 631585

Agency Name: Moulton Niguel Water District

Place Type: Utility

Place Subtype: Collection System Municipal/Domestic Facility Type: Special District Agency Type:

Of Agencies:

Place Latitude: Not reported Place Longitude: Not reported SIC Code 1: 4952

SIC Desc 1: Sewerage Systems SIC Code 2: Not reported SIC Desc 2: Not reported SIC Code 3: Not reported SIC Desc 3: Not reported NAICS Code 1: Not reported NAICS Desc 1: Not reported NAICS Code 2: Not reported NAICS Desc 2: Not reported NAICS Code 3: Not reported NAICS Desc 3: Not reported # Of Places:

Source Of Facility: Reg Meas Design Flow: 15.6 Threat To Water Quality: 2 С Complexity:

X - Facility is not a POTW Pretreatment: Facility Waste Type: Domestic wastewater

Facility Waste Type 2: Not reported Facility Waste Type 3: Not reported Facility Waste Type 4: Not reported Program: **SSOMUNILRG**

Program Category1: SSO Map ID MAP FINDINGS
Direction

Distance

Elevation Site Database(s) EPA ID Number

MOULTON NIGUEL WATER DISTRICT CS (Continued)

S105255899

EDR ID Number

Program Category2: WDR # Of Programs: 1

 WDID:
 9 000000775

 Reg Measure Id:
 213957

 Reg Measure Type:
 Enrollee

 Region:
 9

Order #: R9-2007-0005 Npdes# CA#: Not reported Major-Minor: Not reported Npdes Type: Not reported N - No Reclamation: Not reported Dredge Fill Fee: 301H: Not reported Application Fee Amt Received: Not reported Status: Active Status Date: 11/29/2017 Effective Date: 05/09/1996 Expiration/Review Date: Not reported Termination Date: Not reported WDR Review - Amend: Not reported WDR Review - Revise/Renew: Not reported WDR Review - Rescind: Not reported WDR Review - No Action Required: Not reported WDR Review - Pending: Not reported WDR Review - Planned: Not reported Status Enrollee: Υ

Individual/General:

Fee Code: 19 - Non Billable by Administrative Determination

Direction/Voice: Passive
Enforcement Id(EID): 234850
Region: 9

Order / Resolution Number: **UNKNOWN Enforcement Action Type:** Notice of Violation Effective Date: 11/20/2000 Not reported Adoption/Issuance Date: Achieve Date: Not reported **Termination Date:** 11/20/2000 ACL Issuance Date: Not reported **EPL Issuance Date:** Not reported Status: Historical

Title: Enforcement - 9 000000775

Description: 3,600 gallons total overflow; 3,400 gallons recovered. 700

gallons total overflow; 700 gallons recovered. 2,000 gallons total overflow; 1,200 gallons recovered. 300 gallons total overflow; 300 gallons recovered.

Program: WDRMUNILRG

Latest Milestone Completion Date: Not reported

Of Programs1: 1
Total Assessment Amount: 0
Initial Assessed Amount: 0
Liability \$ Amount: 0
Project \$ Amount: 0
Liability \$ Paid: 0
Project \$ Completed: 0
Total \$ Paid/Completed Amount: 0

Name: MOULTON NIGUEL WATER DISTRICT CS

Direction Distance Elevation

vation Site Database(s) EPA ID Number

MOULTON NIGUEL WATER DISTRICT CS (Continued)

S105255899

EDR ID Number

Address: 27500 LA PAZ ROAD

City, State, Zip: LAGUNA NIGUEL, CA 92677

Region: 9 Facility Id: 9

Agency Name: Moulton Niguel Water District

Place Type: Utility

Place Subtype: Collection_System
Facility Type: Municipal/Domestic
Agency Type: Special District

Of Agencies:

Place Latitude: Not reported
Place Longitude: Not reported
SIC Code 1: 4952

SIC Desc 1: Sewerage Systems SIC Code 2: Not reported Not reported SIC Desc 2: SIC Code 3: Not reported SIC Desc 3: Not reported NAICS Code 1: Not reported NAICS Desc 1: Not reported NAICS Code 2: Not reported NAICS Desc 2: Not reported NAICS Code 3: Not reported NAICS Desc 3: Not reported # Of Places: Source Of Facility: Reg Meas Design Flow: 15.6

Design Flow: 15.4
Threat To Water Quality: 2
Complexity: C

Pretreatment: X - Facility is not a POTW Facility Waste Type: Domestic wastewater

R9-2007-0005

Facility Waste Type 2: Not reported
Facility Waste Type 3: Not reported
Facility Waste Type 4: Not reported
Program: SSOMUNILRG

Program Category1: SSO
Program Category2: WDR
Of Programs: 1

Order #:

 WDID:
 9 000000775

 Reg Measure Id:
 213957

 Reg Measure Type:
 Enrollee

 Region:
 9

Npdes# CA#: Not reported Major-Minor: Not reported Npdes Type: Not reported Reclamation: N - No Dredge Fill Fee: Not reported 301H: Not reported Application Fee Amt Received: Not reported Status: Active Status Date: 11/29/2017 05/09/1996 Effective Date: Expiration/Review Date: Not reported Termination Date: Not reported WDR Review - Amend: Not reported WDR Review - Revise/Renew: Not reported

Direction Distance

Elevation Site Database(s) EPA ID Number

MOULTON NIGUEL WATER DISTRICT CS (Continued)

S105255899

EDR ID Number

WDR Review - Rescind:
WDR Review - No Action Required:
WDR Review - Pending:
WDR Review - Planned:
Not reported
Not reported
Not reported

Status Enrollee: \text{\text{N}} Individual/General: \text{\text{\text{I}}}

Fee Code: 19 - Non Billable by Administrative Determination

Direction/Voice: Passive
Enforcement Id(EID): 234550
Region: 9

Order / Resolution Number: R9-2000-0160
Enforcement Action Type: Admin Civil Liability

Effective Date: 09/13/2000
Adoption/Issuance Date: Not reported
Achieve Date: 2000-09-29
Termination Date: Not reported
ACL Issuance Date: Not reported
EPL Issuance Date: Not reported
Status: Historical

Title: Enforcement - 9 000000775

Description: ACL for 8 sanitary sewer overflows that closed recreational

use of area beaches for 47 days between January 1, 1999 and

June 30, 2000.

Program: WDR Latest Milestone Completion Date: 2003-01-21

Of Programs1:

 Total Assessment Amount:
 83360

 Initial Assessed Amount:
 0

 Liability \$ Amount:
 83360

 Project \$ Amount:
 0

 Liability \$ Paid:
 83360

 Project \$ Completed:
 0

 Total \$ Paid/Completed Amount:
 83360

Name: MOULTON NIGUEL WATER DISTRICT CS

Address: 27500 LA PAZ ROAD
City, State, Zip: LAGUNA NIGUEL, CA 92677

 Region:
 9

 Facility Id:
 631585

Agency Name: Moulton Niguel Water District

Place Type: Utility

Place Subtype: Collection_System
Facility Type: Municipal/Domestic
Agency Type: Special District

Of Agencies: 1

Place Latitude: Not reported Place Longitude: Not reported

SIC Code 1: 4952

SIC Desc 1: Sewerage Systems SIC Code 2: Not reported SIC Desc 2: Not reported SIC Code 3: Not reported SIC Desc 3: Not reported NAICS Code 1: Not reported NAICS Desc 1: Not reported NAICS Code 2: Not reported NAICS Desc 2: Not reported

Direction Distance

EDR ID Number Elevation Site Database(s) **EPA ID Number**

MOULTON NIGUEL WATER DISTRICT CS (Continued)

S105255899

NAICS Code 3: Not reported NAICS Desc 3: Not reported # Of Places:

Reg Meas Source Of Facility: Design Flow: 15.6 Threat To Water Quality: С Complexity:

Pretreatment: X - Facility is not a POTW Facility Waste Type: Domestic wastewater

Facility Waste Type 2: Not reported Facility Waste Type 3: Not reported Facility Waste Type 4: Not reported SSOMUNILRG Program:

Program Category1: **WDR** Program Category2: # Of Programs:

WDID: 9 000000775 Reg Measure Id: 213957 Reg Measure Type: Enrollee

Region: 9 Order #: R9-2007-0005 Npdes# CA#: Not reported Major-Minor: Not reported Npdes Type: Not reported Reclamation: N - No Dredge Fill Fee: Not reported 301H: Not reported Application Fee Amt Received: Not reported

Status: Active Status Date: 11/29/2017 05/09/1996 Effective Date: Expiration/Review Date: Not reported **Termination Date:** Not reported WDR Review - Amend: Not reported WDR Review - Revise/Renew: Not reported Not reported WDR Review - Rescind: WDR Review - No Action Required: Not reported WDR Review - Pending: Not reported WDR Review - Planned: Not reported

Status Enrollee: Individual/General:

Fee Code: 19 - Non Billable by Administrative Determination

Direction/Voice: Passive 234532 Enforcement Id(EID): Region:

R9-2000-159 Order / Resolution Number: Enforcement Action Type: Admin Civil Liability

Effective Date: 08/07/2000 Adoption/Issuance Date: Not reported Achieve Date: Not reported **Termination Date:** Not reported ACL Issuance Date: Not reported Not reported **EPL Issuance Date:** Status: Withdrawn

Title: Enforcement - 9 000000775

Complaint issued for 8 sanitary sewer overflows between Description: January 1, 1999 and June 30, 2000 that resulted in the

Direction Distance Elevation

ce EDR ID Number ion Site Database(s) EPA ID Number

MOULTON NIGUEL WATER DISTRICT CS (Continued)

S105255899

posting of the Pacific Ocean.

Program: WDRMUNILRG Latest Milestone Completion Date: Not reported

Of Programs1: 1
Total Assessment Amount: 0
Initial Assessed Amount: 0
Liability \$ Amount: 0
Project \$ Amount: 0
Liability \$ Paid: 0
Project \$ Completed: 0

Total \$ Paid/Completed Amount: 0

Name: MOULTON NIGUEL WATER DISTRICT CS

Address: 27500 LA PAZ ROAD

City, State, Zip: LAGUNA NIGUEL, CA 92677

Region: 9 Facility Id: 9

Agency Name: Moulton Niguel Water District

Place Type: Utility

Place Subtype: Collection_System
Facility Type: Municipal/Domestic
Agency Type: Special District
Of Agencies: 1
Place Latitude: Not reported
Place Longitude: Not reported

SIC Code 1: 4952 SIC Desc 1: Sewerage Systems SIC Code 2: Not reported SIC Desc 2: Not reported SIC Code 3: Not reported SIC Desc 3: Not reported NAICS Code 1: Not reported NAICS Desc 1: Not reported NAICS Code 2: Not reported NAICS Desc 2: Not reported NAICS Code 3: Not reported NAICS Desc 3: Not reported

Of Places:

Source Of Facility: Reg Meas
Design Flow: 15.6
Threat To Water Quality: 2
Complexity: C

Pretreatment: X - Facility is not a POTW Facility Waste Type: Domestic wastewater

Facility Waste Type 2: Not reported
Facility Waste Type 3: Not reported
Facility Waste Type 4: Not reported
Program: SSOMUNILRG

Program Category1: SSO
Program Category2: WDR
Of Programs: 1

 WDID:
 9 000000775

 Reg Measure Id:
 213957

 Reg Measure Type:
 Enrollee

 Region:
 9

Order #: R9-2007-0005 Npdes# CA#: Not reported

Direction Distance

EDR ID Number Elevation Site Database(s) **EPA ID Number**

MOULTON NIGUEL WATER DISTRICT CS (Continued)

S105255899

Major-Minor: Not reported Npdes Type: Not reported Reclamation: N - No Dredge Fill Fee: Not reported 301H: Not reported Application Fee Amt Received: Not reported Status: Active Status Date: 11/29/2017 Effective Date: 05/09/1996 Expiration/Review Date: Not reported **Termination Date:** Not reported WDR Review - Amend: Not reported WDR Review - Revise/Renew: Not reported WDR Review - Rescind: Not reported WDR Review - No Action Required: Not reported WDR Review - Pending: Not reported WDR Review - Planned: Not reported

Status Enrollee: Individual/General:

19 - Non Billable by Administrative Determination Fee Code:

Direction/Voice: Passive Enforcement Id(EID): 234429 Region:

UNKNOWN Order / Resolution Number:

Staff Enforcement Letter **Enforcement Action Type:**

Effective Date: 05/04/2000 Adoption/Issuance Date: Not reported Achieve Date: Not reported 05/04/2000 **Termination Date:** Not reported ACL Issuance Date: EPL Issuance Date: Not reported Status: Historical

Title: Enforcement - 9 000000775

Description: Letter sent to City acknowledging nine SSO violations,

including three over 1,000 gallons, reported in their

Jan-Mar 2000 quarterly SSO report.

Program: WDRMUNILRG Latest Milestone Completion Date: Not reported

Of Programs1: 0 **Total Assessment Amount:** Initial Assessed Amount: 0 Liability \$ Amount: 0 Project \$ Amount: 0 Liability \$ Paid: 0 Project \$ Completed: 0 Total \$ Paid/Completed Amount:

MOULTON NIGUEL WATER DISTRICT CS Name:

Address: 27500 LA PAZ ROAD LAGUNA NIGUEL, CA 92677

City,State,Zip:

Region: Facility Id: 631585

Agency Name: Moulton Niguel Water District

Place Type: Utility

Collection_System Place Subtype: Facility Type: Municipal/Domestic Agency Type: Special District

Direction Distance Elevation

e EDR ID Number on Site Database(s) EPA ID Number

MOULTON NIGUEL WATER DISTRICT CS (Continued)

S105255899

Of Agencies: 1

Place Latitude: Not reported Place Longitude: Not reported SIC Code 1: 4952

SIC Desc 1: Sewerage Systems SIC Code 2: Not reported SIC Desc 2: Not reported SIC Code 3: Not reported SIC Desc 3: Not reported NAICS Code 1: Not reported NAICS Desc 1: Not reported Not reported NAICS Code 2: NAICS Desc 2: Not reported NAICS Code 3: Not reported NAICS Desc 3: Not reported # Of Places:

Source Of Facility: Reg Meas
Design Flow: 15.6
Threat To Water Quality: 2
Complexity: C

Pretreatment: X - Facility is not a POTW Facility Waste Type: Domestic wastewater Facility Waste Type 2: Not reported

Facility Waste Type 3: Not reported
Facility Waste Type 4: Not reported
Program: SSOMUNILRG
Program Category1: SSO

Program Category1: SSO
Program Category2: WDR
Of Programs: 1

 WDID:
 9 000000775

 Reg Measure Id:
 213957

 Reg Measure Type:
 Enrollee

 Region:
 9

Order #: R9-2007-0005 Npdes# CA#: Not reported Not reported Major-Minor: Npdes Type: Not reported Reclamation: N - No Dredge Fill Fee: Not reported 301H: Not reported Application Fee Amt Received: Not reported Status: Active Status Date: 11/29/2017 05/09/1996 Effective Date: Not reported Expiration/Review Date: **Termination Date:** Not reported WDR Review - Amend: Not reported WDR Review - Revise/Renew: Not reported WDR Review - Rescind: Not reported WDR Review - No Action Required: Not reported WDR Review - Pending: Not reported WDR Review - Planned: Not reported

Status Enrollee: Y
Individual/General: I

Fee Code: 19 - Non Billable by Administrative Determination

Direction/Voice: Passive Enforcement Id(EID): 234284

MAP FINDINGS Map ID Direction

Distance

EDR ID Number Elevation Site Database(s) **EPA ID Number**

MOULTON NIGUEL WATER DISTRICT CS (Continued)

S105255899

Region: 9 Order / Resolution Number:

UNKNOWN Enforcement Action Type: Notice of Violation Effective Date: 03/28/2000 Adoption/Issuance Date: Not reported Achieve Date: 2000-04-13 **Termination Date:** 03/28/2000 ACL Issuance Date: Not reported EPL Issuance Date: Not reported Status: Historical

Enforcement - 9 000000775 Title:

Sanitary sewer overflow. 12,000 gallons spilled resulting Description:

in a discharge to Oso Creek and ultimately the Pacific

WDRMUNILRG Program: Latest Milestone Completion Date: 2000-04-13

Of Programs1: Total Assessment Amount: 0 Initial Assessed Amount: 0 0 Liability \$ Amount: Project \$ Amount: 0 Liability \$ Paid: 0 Project \$ Completed: 0 Total \$ Paid/Completed Amount:

Name: MOULTON NIGUEL WATER DISTRICT CS

Address: 27500 LA PAZ ROAD City, State, Zip: LAGUNA NIGUEL, CA 92677

Region: Facility Id: 631585

Agency Name: Moulton Niguel Water District

Place Type: Utility

Place Subtype: Collection System Facility Type: Municipal/Domestic Agency Type: Special District

Of Agencies:

Place Latitude: Not reported Place Longitude: Not reported SIC Code 1: 4952

SIC Desc 1: Sewerage Systems SIC Code 2: Not reported SIC Desc 2: Not reported SIC Code 3: Not reported SIC Desc 3: Not reported NAICS Code 1: Not reported NAICS Desc 1: Not reported NAICS Code 2: Not reported NAICS Desc 2: Not reported NAICS Code 3: Not reported NAICS Desc 3: Not reported # Of Places:

Source Of Facility: Reg Meas Design Flow: 15.6 Threat To Water Quality: Complexity:

Pretreatment: X - Facility is not a POTW Facility Waste Type: Domestic wastewater

Direction Distance

EDR ID Number Elevation Site Database(s) **EPA ID Number**

MOULTON NIGUEL WATER DISTRICT CS (Continued)

S105255899

Facility Waste Type 2: Not reported Facility Waste Type 3: Not reported Facility Waste Type 4: Not reported Program: SSOMUNILRG

Program Category1: SSO Program Category2: **WDR** # Of Programs:

WDID: 9 000000775 Reg Measure Id: 213957 Reg Measure Type: Enrollee Region:

Order #: R9-2007-0005 Npdes# CA#: Not reported Major-Minor: Not reported Npdes Type: Not reported Reclamation: N - No Dredge Fill Fee: Not reported 301H: Not reported Application Fee Amt Received: Not reported Status: Active Status Date: 11/29/2017 Effective Date: 05/09/1996 Expiration/Review Date: Not reported Termination Date: Not reported WDR Review - Amend: Not reported Not reported WDR Review - Revise/Renew: WDR Review - Rescind: Not reported WDR Review - No Action Required: Not reported WDR Review - Pending: Not reported WDR Review - Planned: Not reported

Status Enrollee: Individual/General:

Fee Code: 19 - Non Billable by Administrative Determination

Direction/Voice: Passive 234255 Enforcement Id(EID): Region:

Order / Resolution Number: UNKNOWN Enforcement Action Type: Notice of Violation Effective Date: 03/27/2000 Adoption/Issuance Date: Not reported 2000-04-13 Achieve Date: Termination Date: 03/27/2000 ACL Issuance Date: Not reported EPL Issuance Date: Not reported

Status: Historical Enforcement - 9 000000775 Title:

Description: Sanitary sewer overflow. 21,000 gallons spilled resulting in a discharge to Oso Creek and the Pacific Ocean.

WDRMUNILRG

Program: Latest Milestone Completion Date: 2000-04-13

Of Programs1: 1 **Total Assessment Amount:** 0 0 Initial Assessed Amount: Liability \$ Amount: 0 Project \$ Amount: 0 Liability \$ Paid: 0 Project \$ Completed: 0 Map ID MAP FINDINGS
Direction

Distance

Elevation Site Database(s) EPA ID Number

MOULTON NIGUEL WATER DISTRICT CS (Continued)

S105255899

EDR ID Number

Total \$ Paid/Completed Amount:

Name: MOULTON NIGUEL WATER DISTRICT CS

0

Address: 27500 LA PAZ ROAD
City,State,Zip: LAGUNA NIGUEL, CA 92677

 Region:
 9

 Facility Id:
 631585

Agency Name: Moulton Niguel Water District

Place Type: Utility

Place Subtype: Collection_System
Facility Type: Municipal/Domestic
Agency Type: Special District

Of Agencies:

Place Latitude: Not reported
Place Longitude: Not reported
SIC Code 1: 4952

SIC Desc 1: Sewerage Systems SIC Code 2: Not reported SIC Desc 2: Not reported Not reported SIC Code 3: SIC Desc 3: Not reported NAICS Code 1: Not reported NAICS Desc 1: Not reported NAICS Code 2: Not reported NAICS Desc 2: Not reported NAICS Code 3: Not reported NAICS Desc 3:

NAICS Desc 3: Not reported # Of Places: 1
Source Of Facility: Reg Meas Design Flow: 15.6
Threat To Water Quality: 2

Complexity:

Pretreatment: X - Facility is not a POTW Facility Waste Type: Domestic wastewater

С

Facility Waste Type 2: Not reported
Facility Waste Type 3: Not reported
Facility Waste Type 4: Not reported
Program: SSOMUNILRG

Program Category1: SSO
Program Category2: WDR
Of Programs: 1

 WDID:
 9 000000775

 Reg Measure Id:
 213957

 Reg Measure Type:
 Enrollee

 Region:
 9

 Order #:
 R9-2007-0005

 Npdes# CA#:
 Not reported

 Major-Minor:
 Not reported

 Npdes Type:
 Not reported

 Reclamation:
 N - No

 Dredge Fill Fee:
 Not reported

 301H:
 Not reported

301H: Not reported
Application Fee Amt Received: Not reported
Status: Active
Status Date: 11/29/2017
Effective Date: 05/09/1996
Expiration/Review Date: Not reported

Direction Distance

Elevation Site Database(s) EPA ID Number

MOULTON NIGUEL WATER DISTRICT CS (Continued)

S105255899

EDR ID Number

Termination Date:

WDR Review - Amend:

WDR Review - Revise/Renew:

WDR Review - Rescind:

WDR Review - Rescind:

WDR Review - No Action Required:

WDR Review - Pending:

WDR Review - Planned:

Not reported

Not reported

Status Enrollee: \\Individual/General: \I

Fee Code: 19 - Non Billable by Administrative Determination

Direction/Voice: Passive
Enforcement Id(EID): 234217
Region: 9

Order / Resolution Number: UNKNOWN **Enforcement Action Type:** 13267 Letter Effective Date: 03/28/2000 Adoption/Issuance Date: Not reported 2000-04-13 Achieve Date: Termination Date: Not reported ACL Issuance Date: Not reported EPL Issuance Date: Not reported Status: Historical

Title: Enforcement - 9 000000775

Description: 13267 letter issed in response to 21,000 gallon sewage

spill to Oso Creek and Pacific Ocean.

Program: WDRMUNILRG Latest Milestone Completion Date: 2000-04-13

Of Programs1: 1
Total Assessment Amount: 0
Initial Assessed Amount: 0
Liability \$ Amount: 0
Project \$ Amount: 0
Liability \$ Paid: 0
Project \$ Completed: 0
Total \$ Paid/Completed Amount: 0

Name: MOULTON NIGUEL WATER DISTRICT CS

Address: 27500 LA PAZ ROAD
City,State,Zip: LAGUNA NIGUEL, CA 92677

 Region:
 9

 Facility Id:
 631585

Agency Name: Moulton Niguel Water District

Place Type: Utility

Place Subtype: Collection_System
Facility Type: Municipal/Domestic
Agency Type: Special District
Of Agencies: 1

Place Latitude: Not reported
Place Longitude: Not reported
SIC Code 1: 4952

SIC Desc 1: Sewerage Systems
SIC Code 2: Not reported
SIC Desc 2: Not reported
SIC Code 3: Not reported
SIC Desc 3: Not reported
NAICS Code 1: Not reported
NAICS Desc 1: Not reported

Direction Distance

EDR ID Number Elevation Site Database(s) **EPA ID Number**

MOULTON NIGUEL WATER DISTRICT CS (Continued)

S105255899

NAICS Code 2: Not reported NAICS Desc 2: Not reported NAICS Code 3: Not reported NAICS Desc 3: Not reported

Of Places:

Source Of Facility: Reg Meas Design Flow: 15.6 Threat To Water Quality: 2 Complexity: С

Pretreatment: X - Facility is not a POTW Facility Waste Type: Domestic wastewater

Facility Waste Type 2: Not reported Facility Waste Type 3: Not reported Facility Waste Type 4: Not reported SSOMUNILRG Program:

Program Category1: SSO Program Category2: **WDR** # Of Programs:

9 000000775 WDID: Reg Measure Id: 213957 Reg Measure Type: Enrollee

Region: 9 Order #: R9-2007-0005 Npdes# CA#: Not reported Major-Minor: Not reported Not reported Npdes Type: Reclamation: N - No Dredge Fill Fee: Not reported 301H: Not reported

Application Fee Amt Received: Not reported Active Status: Status Date: 11/29/2017 Effective Date: 05/09/1996 Expiration/Review Date: Not reported Not reported **Termination Date:** Not reported WDR Review - Amend: WDR Review - Revise/Renew: Not reported WDR Review - Rescind: Not reported WDR Review - No Action Required: Not reported WDR Review - Pending: Not reported WDR Review - Planned: Not reported

Status Enrollee: Individual/General:

Fee Code: 19 - Non Billable by Administrative Determination

Direction/Voice: Passive 234179 Enforcement Id(EID): Region:

UNKNOWN Order / Resolution Number: Enforcement Action Type: 13267 Letter Effective Date: 03/28/2000 Adoption/Issuance Date: Not reported Achieve Date: 2000-04-13 Not reported **Termination Date:** ACL Issuance Date: Not reported EPL Issuance Date: Not reported Status: Historical

Title: Enforcement - 9 000000775 Map ID MAP FINDINGS
Direction

Distance EDR ID Number
Elevation Site EDR ID Number
Database(s) EPA ID Number

MOULTON NIGUEL WATER DISTRICT CS (Continued)

S105255899

Description: Sewer overflow of 12,000 gallons spilled resulting in a

discharge to Oso creek and ultimately the Pacific Ocean at

Doheny Beach. WDRMUNILRG

Program: WDRMUNILR Latest Milestone Completion Date: 2000-04-13

Of Programs1: 1
Total Assessment Amount: 0
Initial Assessed Amount: 0
Liability \$ Amount: 0
Project \$ Amount: 0
Liability \$ Paid: 0
Project \$ Completed: 0

Total \$ Paid/Completed Amount: 0

Name: MOULTON NIGUEL WATER DISTRICT CS

Address: 27500 LA PAZ ROAD
City, State, Zip: LAGUNA NIGUEL, CA 92677

Region: 9 Facility Id: 9

Agency Name: Moulton Niguel Water District

Place Type: Utility

Place Subtype: Collection_System
Facility Type: Municipal/Domestic
Agency Type: Special District
Of Agencies: 1

Place Latitude:

Place Longitude:

Not reported

Not reported

Not reported

SIC Code 1:

4952

SIC Desc 1: Sewerage Systems Not reported SIC Code 2: SIC Desc 2: Not reported SIC Code 3: Not reported SIC Desc 3: Not reported NAICS Code 1: Not reported NAICS Desc 1: Not reported NAICS Code 2: Not reported NAICS Desc 2: Not reported NAICS Code 3: Not reported NAICS Desc 3: Not reported

Of Places:

Source Of Facility: Reg Meas
Design Flow: 15.6
Threat To Water Quality: 2
Complexity: C

Pretreatment: X - Facility is not a POTW Facility Waste Type: Domestic wastewater

Facility Waste Type 2: Not reported
Facility Waste Type 3: Not reported
Facility Waste Type 4: Not reported
Program: SSOMUNILRG

Program Category1: SSO
Program Category2: WDR
Of Programs: 1

 WDID:
 9 000000775

 Reg Measure Id:
 213957

 Reg Measure Type:
 Enrollee

 Region:
 9

Direction Distance

EDR ID Number Elevation Site Database(s) **EPA ID Number**

MOULTON NIGUEL WATER DISTRICT CS (Continued)

S105255899

Order #: R9-2007-0005 Npdes# CA#: Not reported Major-Minor: Not reported Npdes Type: Not reported Reclamation: N - No Dredge Fill Fee: Not reported Not reported 301H: Application Fee Amt Received: Not reported Status: Active Status Date: 11/29/2017 05/09/1996 Effective Date: Not reported Expiration/Review Date: **Termination Date:** Not reported WDR Review - Amend: Not reported WDR Review - Revise/Renew: Not reported WDR Review - Rescind: Not reported WDR Review - No Action Required: Not reported WDR Review - Pending: Not reported WDR Review - Planned: Not reported

Status Enrollee: Individual/General:

Fee Code: 19 - Non Billable by Administrative Determination

Direction/Voice: Passive Enforcement Id(EID): 220140 Region:

R9-1998-0045 Order / Resolution Number:

Enforcement Action Type: Clean-up and Abatement Order

Effective Date: 04/07/1998 Adoption/Issuance Date: Not reported 1998-07-02 Achieve Date: **Termination Date:** Not reported ACL Issuance Date: Not reported **EPL Issuance Date:** Not reported Status: Historical

Enforcement - 9 000000775 Title:

Description: UNKNOWN **WDRMUNILRG** Program: Latest Milestone Completion Date: 1998-07-02

Of Programs1: 0 **Total Assessment Amount:** 0 Initial Assessed Amount: Liability \$ Amount: 0 Project \$ Amount: 0 Liability \$ Paid: 0 Project \$ Completed: 0 Total \$ Paid/Completed Amount:

MOULTON NIGUEL WATER DISTRICT CS Name:

Address: 27500 LA PAZ ROAD

City,State,Zip: LAGUNA NIGUEL, CA 92677

Region: Facility Id: 631585

Agency Name: Moulton Niguel Water District

Place Type: Utility

Collection_System Place Subtype: Facility Type: Municipal/Domestic Agency Type: Special District

Direction Distance Elevation

ation Site Database(s) EPA ID Number

MOULTON NIGUEL WATER DISTRICT CS (Continued)

S105255899

EDR ID Number

Of Agencies:

Place Latitude: Not reported Place Longitude: Not reported SIC Code 1: 4952

SIC Desc 1: Sewerage Systems SIC Code 2: Not reported SIC Desc 2: Not reported SIC Code 3: Not reported SIC Desc 3: Not reported NAICS Code 1: Not reported NAICS Desc 1: Not reported NAICS Code 2: Not reported NAICS Desc 2: Not reported NAICS Code 3: Not reported NAICS Desc 3: Not reported # Of Places:

Source Of Facility: Reg Meas
Design Flow: 15.6
Threat To Water Quality: 2
Complexity: C

Pretreatment: X - Facility is not a POTW Facility Waste Type: Domestic wastewater

Facility Waste Type 2: Not reported
Facility Waste Type 3: Not reported
Facility Waste Type 4: Not reported
Program: SSOMUNILRG

Program Category1: SSO
Program Category2: WDR
Of Programs: 1

 WDID:
 9 000000775

 Reg Measure Id:
 213957

 Reg Measure Type:
 Enrollee

 Region:
 9

Order #: R9-2007-0005 Npdes# CA#: Not reported Not reported Major-Minor: Not reported Npdes Type: Reclamation: N - No Dredge Fill Fee: Not reported 301H: Not reported Application Fee Amt Received: Not reported Status: Active Status Date: 11/29/2017 05/09/1996 Effective Date: Not reported Expiration/Review Date: **Termination Date:** Not reported WDR Review - Amend: Not reported WDR Review - Revise/Renew: Not reported WDR Review - Rescind: Not reported WDR Review - No Action Required: Not reported WDR Review - Pending: Not reported WDR Review - Planned: Not reported

Status Enrollee: Y
Individual/General: I

Fee Code: 19 - Non Billable by Administrative Determination

Direction/Voice: Passive Enforcement Id(EID): 220048

Direction Distance

Elevation Site Database(s) EPA ID Number

MOULTON NIGUEL WATER DISTRICT CS (Continued)

S105255899

EDR ID Number

Region: 9

Order / Resolution Number: R9-1998-0077

Enforcement Action Type: Clean-up and Abatement Order

Effective Date: 07/02/1998
Adoption/Issuance Date: Not reported
Achieve Date: 1998-07-02
Termination Date: Not reported
ACL Issuance Date: Not reported
EPL Issuance Date: Not reported
Status: Historical

Title: Enforcement - 9 000000775

Description: UNKNOWN
Program: WDRMUNILRG
Latest Milestone Completion Date: Not reported

Of Programs1: 1
Total Assessment Amount: 0
Initial Assessed Amount: 0
Liability \$ Amount: 0
Project \$ Amount: 0
Liability \$ Paid: 0
Project \$ Completed: 0
Total \$ Paid/Completed Amount: 0

WDS:

Name: SEWAGE COLLECTION SYSTEM

 Address:
 27500 LA PAZ RD

 City:
 LAGUNA NIGUEL

 Facility ID:
 San Diego 000000775

Facility Type: Municipal/Domestic - Facility that treats sewage or a mixture of

predominantly sewage and other waste from districts, municipalities, communities, hospitals, schools, and publicly or privately owned systems (excluding individual subsurface leaching systems disposing of

less than 1,000 gallons per day).

Facility Status: Active - Any facility with a continuous or seasonal discharge that is

under Waste Discharge Requirements.

NPDES Number: Not reported Subregion: 9

Facility Telephone: 9494253596 Facility Contact: LARRY DEES

Agency Name: MOULTON NIGUEL WD
Agency Address: 27500 LA PAZ RD
Agency City,St,Zip: LAGUNA NIGUEL 92677
Agency Contact: COLONEL JOHN FOLEY

Agency Telephone: Not reported

Agency Type: Special District (Includes districts established under general acts,

sanitary districts, water districts irrigation districts, etc.)

SIC Code: 4952

SIC Code 2: Not reported

Primary Waste Type: Designated/Influent or Solid Wastes that pose a significant threat to

water quality because of their high concentrations (E.G., BOD, Hardness, TRF, Chloride). 'Manageable' hazardous wastes (E.G., inorganic salts and heavy metals) are included in this category.

Primary Waste: DOMIND Waste Type2: Not reported

Waste2: Domestic Sewage combined with Industrial Waste

Primary Waste Type: Designated/Influent or Solid Wastes that pose a significant threat to

water quality because of their high concentrations (E.G., BOD,

Direction Distance

Elevation Site Database(s) EPA ID Number

MOULTON NIGUEL WATER DISTRICT CS (Continued)

S105255899

EDR ID Number

Hardness, TRF, Chloride). 'Manageable' hazardous wastes (E.G., inorganic salts and heavy metals) are included in this category.

Secondary Waste: Not reported Secondary Waste Type: Not reported

Design Flow: 16
Baseline Flow: 0

Reclamation: No reclamation requirements associated with this facility.

POTW: The facility is not a POTW.

Treat To Water: Moderate Threat to Water Quality. A violation could have a major

adverse impact on receiving biota, can cause aesthetic impairment to a significant human population, or render unusable a potential domestic or municipal water supply. Awsthetic impairment would include nuisance

from a waste treatment facility.

Complexity: Category C - Facilities having no waste treatment systems, such as

cooling water dischargers or thosewho must comply through best management practices, facilities with passive waste treatment and disposal systems, such as septic systems with subsurface disposal, or dischargers having waste storage systems with land disposal such as

dairy waste ponds.

CIWQS:

Name: MOULTON NIGUEL WATER DISTRICT CS

Address: 27500 LA PAZ ROAD
City,State,Zip: LAGUNA NIGUEL, CA 92677
Agency: Moulton Niguel Water District

Agency Address: 27500 La Paz Road, Laguna Niguel, CA 92677-3498

Place/Project Type: Collection System

SIC/NAICS: 4952 Region: 9

Program: SSOMUNILRG

Regulatory Measure Status: Active
Regulatory Measure Type: Enrollee

2006-0003-DWQ Order Number: WDID: 9SSO10678 NPDES Number: Not reported Adoption Date: Not reported Effective Date: 08/15/2006 **Termination Date:** Not reported Expiration/Review Date: Not reported Design Flow: Not reported Not reported Major/Minor:

Complexity: C
TTWQ: 2
Enforcement Actions within 5 years: 0
Violations within 5 years: 9

Latitude: Not reported Longitude: Not reported

Direction Distance

Elevation Site Database(s) EPA ID Number

H109 MOULTON NIGUEL WD DRINKING WATER SYSTEM DISCHARGES NPDES S121657186
NE 27500 LA PAZ ROAD CIWQS N/A

< 1/8 LAGUNA NIGUEL, CA 92677

0.110 mi.

582 ft. Site 18 of 20 in cluster H

Relative: NPDES:

Lower Name: MOULTON NIGUEL WD DRINKING WATER SYSTEM DISCHARGES

Actual:Address:27500 LA PAZ ROAD175 ft.City,State,Zip:LAGUNA NIGUEL, CA 92677

Facility Status: Historical
NPDES Number: Not reported

 Region:
 9

 Agency Number:
 29353

 Regulatory Measure ID:
 214108

 Place ID:
 241541

 Order Number:
 Not reported

 WDID:
 Not reported

 Regulatory Measure Type:
 Enrollee - NPDES

 Program Type:
 NPDNONMUNIPRCS

Adoption Date Of Regulatory Measure: Not reported
Effective Date Of Regulatory Measure: 10/17/2002
Termination Date Of Regulatory Measure: 06/30/2017
Expiration Date Of Regulatory Measure: 10/31/2015
Discharge Address: Multiple Addresses

Discharge Name: Moulton Niguel Water District

Multiple Addresses Discharge City: Discharge State: Multiple Addresses Discharge Zip: Multiple Addresses Status: Not reported Status Date: Not reported Operator Name: Not reported Operator Address: Not reported Operator City: Not reported Operator State: Not reported Not reported Operator Zip:

Name: MOULTON NIGUEL WD DRINKING WATER SYSTEM DISCHARGES

Address: 27500 LA PAZ ROAD
City,State,Zip: LAGUNA NIGUEL, CA 92677

Facility Status: Active
NPDES Number: CAG140001
Region: 9

 Region:
 9

 Agency Number:
 29353

 Regulatory Measure ID:
 416821

 Place ID:
 241541

Order Number: 2014-0194-DWQ WDID: 4DW0220 Regulatory Measure Type: Enrollee - NPDES

Program Type:
Adoption Date Of Regulatory Measure:
Effective Date Of Regulatory Measure:
O7/01/2017
Termination Date Of Regulatory Measure:
Not reported

Expiration Date Of Regulatory Measure: 02/25/2020
Discharge Address: Multiple Addresses

Discharge Name: Moulton Niguel Water District

Discharge City: Multiple Addresses
Discharge State: Multiple Addresses
Discharge Zip: Multiple Addresses

EDR ID Number

Direction Distance

EDR ID Number Elevation Site Database(s) **EPA ID Number**

MOULTON NIGUEL WD DRINKING WATER SYSTEM DISCHARGES (Continued)

S121657186

Status: Not reported Status Date: Not reported Operator Name: Not reported Operator Address: Not reported Operator City: Not reported Operator State: Not reported Operator Zip: Not reported

CIWQS:

Name: MOULTON NIGUEL WD DRINKING WATER SYSTEM DISCHARGES

Address: 27500 LA PAZ ROAD City, State, Zip: LAGUNA NIGUEL, CA 92677 Moulton Niguel Water District Agency:

Agency Address: 27500 La Paz Road, Laguna Niguel, CA 92677-3498

Place/Project Type: **Utility Structure** SIC/NAICS: Not reported

Region:

Program: NPDMUNIOTH, NPDNONMUNIPRCS

Regulatory Measure Status: Active

Enrollee - NPDES Regulatory Measure Type: Order Number: 2014-0194-DWQ WDID: 4DW0220 NPDES Number: CAG140001 Not reported Adoption Date: Effective Date: 07/01/2017 **Termination Date:** Not reported Expiration/Review Date: 02/25/2020 Design Flow: Not reported Major/Minor: Minor Not reported Complexity: TTWQ: Not reported

Enforcement Actions within 5 years: 0 Violations within 5 years: 0

Latitude: 33.562188 -117.708076 Longitude:

H110 MOULTON NIGUEL WD-HYDRO WDS S106571540 N/A

27500 LA PAZ RD NE

LAGUNA NIGUEL, CA 92677 < 1/8

0.110 mi.

582 ft. Site 19 of 20 in cluster H

WDS: Relative:

Lower MOULTON NIGUEL WD-HYDRO Name:

Address: 27500 LA PAZ RD Actual: LAGUNA NIGUEL City: 175 ft. Facility ID: San Diego 000001038

> Facility Type: Other - Does not fall into the category of Municipal/Domestic,

Industrial, Agricultural or Solid Waste (Class I, II or III)

Facility Status: Active - Any facility with a continuous or seasonal discharge that is

under Waste Discharge Requirements.

NPDES Number: CAG679001 The 1st 2 characters designate the state. The remaining 7

are assigned by the Regional Board

Subregion:

Facility Telephone: 9494253537 Facility Contact: LARRY DEES

Agency Name: MOULTON NIGUEL WD

Direction Distance

EDR ID Number Elevation Site **EPA ID Number** Database(s)

MOULTON NIGUEL WD-HYDRO (Continued)

S106571540

Agency Address: 27500 LA PAZ RD

LAGUNA NIGUEL 926563498 Agency City, St, Zip: Agency Contact: **COLONEL JOHN FOLEY**

Agency Telephone: 9498312500

Agency Type: City SIC Code: 0

SIC Code 2: Not reported Primary Waste Type: Not reported Primary Waste: Not reported Waste Type2: Not reported Waste2: Not reported Primary Waste Type: Not reported Secondary Waste: Not reported Secondary Waste Type: Not reported

Design Flow: Baseline Flow: 0

Reclamation: No reclamation requirements associated with this facility.

POTW: The facility is not a POTW.

Treat To Water: Minor Threat to Water Quality. A violation of a regional board order

> should cause a relatively minor impairment of beneficial uses compared to a major or minor threat. Not: All nurds without a TTWQ will be considered a minor threat to water quality unless coded at a higher Level. A Zero (0) may be used to code those NURDS that are found to

represent no threat to water quality.

Complexity: Category C - Facilities having no waste treatment systems, such as

cooling water dischargers or thosewho must comply through best management practices, facilities with passive waste treatment and disposal systems, such as septic systems with subsurface disposal, or dischargers having waste storage systems with land disposal such as

dairy waste ponds.

1111 LAGUNA NIGUEL DENTISTRY

23876 ALISO CREEK South < 1/8 **LAGUNA NIGUEL, CA 92677**

0.110 mi.

583 ft. Site 1 of 15 in cluster I

HAZNET: Relative:

Lower LAGUNA NIGUEL DENTISTRY Name: Address: 23876 ALISO CREEK Actual:

City, State, Zip: LAGUNA NIGUEL, CA 926770000 150 ft.

Year: 1995

GEPAID: CAL000100745 Contact: JENNIFER A BARONE

Telephone: 2136287000 Mailing Name: Not reported

23876 ALISO CREEK RD Mailing Address: Mailing City, St, Zip: LAGUNA NIGUEL, CA 926773907

Gen County: Orange TSD EPA ID: CAD981402522

TSD County: Kern Tons: 0.0417

CA Waste Code: 541-Photochemicals/photoprocessing waste

Method: R01-Recycler Facility County: Orange

LAGUNA NIGUEL DENTISTRY Name:

Address: 23876 ALISO CREEK HAZNET

S113060206

N/A

Direction Distance

Elevation Site Database(s) EPA ID Number

LAGUNA NIGUEL DENTISTRY (Continued)

City, State, Zip: LAGUNA NIGUEL, CA 926770000

Year: 1995

GEPAID: CAL000100745 Contact: JENNIFER A BARONE

Telephone: 2136287000 Mailing Name: Not reported

Mailing Address: 23876 ALISO CREEK RD
Mailing City,St,Zip: LAGUNA NIGUEL, CA 926773907

Gen County: Orange TSD EPA ID: CAD981402522

TSD County: Kern Tons: 0.0083

CA Waste Code: 541-Photochemicals/photoprocessing waste

Method: -

Facility County: Orange

Name: LAGUNA NIGUEL DENTISTRY

Address: 23876 ALISO CREEK

City, State, Zip: LAGUNA NIGUEL, CA 926770000

Year: 1995

GEPAID: CAL000100745

Contact: JENNIFER A BARONE

Telephone: 2136287000 Mailing Name: Not reported

Mailing Address: 23876 ALISO CREEK RD
Mailing City, St, Zip: LAGUNA NIGUEL, CA 926773907

Gen County: Orange
TSD EPA ID: CAD981402522

TSD County: Kern
Tons: 0.0417

CA Waste Code: 541-Photochemicals/photoprocessing waste

Method: R01-Recycler Facility County: Orange

Name: LAGUNA NIGUEL DENTISTRY

Address: 23876 ALISO CREEK

City,State,Zip: LAGUNA NIGUEL, CA 926770000

Year: 1995

GEPAID: CAL000100745 Contact: JENNIFER A BARONE

Telephone: 2136287000 Mailing Name: Not reported

Mailing Address: 23876 ALISO CREEK RD
Mailing City,St,Zip: LAGUNA NIGUEL, CA 926773907

Gen County: Orange
TSD EPA ID: CAD981402522

TSD County: Kern Tons: 0.0083

CA Waste Code: 541-Photochemicals/photoprocessing waste

Method: -

Facility County: Orange

TC5739100.2s Page 385

EDR ID Number

S113060206

Direction Distance

Elevation Site **EPA ID Number** Database(s)

1112 ALISO CREEK PRINTING INC HAZNET S113053557 SSW

23862 ALISO CREEK RD N/A

< 1/8 **LAGUNA NIGUEL, CA 92677** 0.110 mi.

583 ft. Site 2 of 15 in cluster I

Relative: HAZNET:

Lower ALISO CREEK PRINTING INC Name: Address: 23862 ALISO CREEK RD Actual: City,State,Zip: LAGUNA NIGUEL, CA 926773907 152 ft.

> Year: 2010

GEPAID: CAL000082411

Contact: MICHAEL MCCUTCHAN

Telephone: 9498318211 Mailing Name: Not reported

Mailing Address: 23862 ALISO CREEK RD Mailing City, St, Zip: LAGUNA NIGUEL, CA 926773907

Gen County: Orange TSD EPA ID: NVT330010000

TSD County: 99 Tons: 0.25

CA Waste Code: 541-Photochemicals/photoprocessing waste

H132-Landfill Or Surface Impoundment That Will Be Closed As Landfill(Method:

To Include On-Site Treatment And/Or Stabilization)

Facility County: Orange

Name: ALISO CREEK PRINTING INC 23862 ALISO CREEK RD Address: City, State, Zip: LAGUNA NIGUEL, CA 926773907

Year: 2010

GEPAID: CAL000082411

MICHAEL MCCUTCHAN Contact:

Telephone: 9498318211 Mailing Name: Not reported

Mailing Address: 23862 ALISO CREEK RD Mailing City, St, Zip: LAGUNA NIGUEL, CA 926773907

Gen County: Orange TSD EPA ID: NVT330010000

TSD County: 99 Tons:

CA Waste Code: 541-Photochemicals/photoprocessing waste

Method: H132-Landfill Or Surface Impoundment That Will Be Closed As Landfill(

To Include On-Site Treatment And/Or Stabilization)

Facility County: Orange

ALISO CREEK PRINTING INC Name: 23862 ALISO CREEK RD Address:

City, State, Zip: LAGUNA NIGUEL, CA 926773907

2009 Year:

GEPAID: CAL000082411

Contact: MICHAEL MCCUTCHAN

9498318211 Telephone: Mailing Name: Not reported

Mailing Address: 23862 ALISO CREEK RD Mailing City, St, Zip: LAGUNA NIGUEL, CA 926773907

Gen County: Orange CAT000613893 TSD EPA ID: Los Angeles TSD County: 0.22935 Tons:

EDR ID Number

Direction Distance

EDR ID Number Elevation Site **EPA ID Number** Database(s)

ALISO CREEK PRINTING INC (Continued)

S113053557

CA Waste Code:

Method: H141-Storage, Bulking, And/Or Transfer Off Site--No Treatment/Reovery

(H010-H129) Or (H131-H135)

Facility County: Orange

ALISO CREEK PRINTING INC Name: 23862 ALISO CREEK RD Address: City,State,Zip: LAGUNA NIGUEL, CA 926773907

Year: 2009

GEPAID: CAL000082411

MICHAEL MCCUTCHAN Contact:

9498318211 Telephone: Mailing Name: Not reported

Mailing Address: 23862 ALISO CREEK RD Mailing City, St, Zip: LAGUNA NIGUEL, CA 926773907

Gen County: Orange TSD EPA ID: CAT000613893 TSD County: Los Angeles Tons: 0.22935

CA Waste Code: 541-Photochemicals/photoprocessing waste

H141-Storage, Bulking, And/Or Transfer Off Site--No Treatment/Reovery Method:

(H010-H129) Or (H131-H135)

Facility County: Orange

Name: ALISO CREEK PRINTING INC 23862 ALISO CREEK RD Address:

City, State, Zip: LAGUNA NIGUEL, CA 926773907

Year: 2009

GEPAID: CAL000082411

MICHAEL MCCUTCHAN Contact:

Telephone: 9498318211 Mailing Name: Not reported

Mailing Address: 23862 ALISO CREEK RD Mailing City, St, Zip: LAGUNA NIGUEL, CA 926773907

Gen County: Orange TSD EPA ID: CAT000613893 Los Angeles TSD County: Tons: 0.22935

CA Waste Code: 541-Photochemicals/photoprocessing waste

H141-Storage, Bulking, And/Or Transfer Off Site--No Treatment/Reovery Method:

(H010-H129) Or (H131-H135)

Facility County: Orange

> Click this hyperlink while viewing on your computer to access 21 additional CA HAZNET: record(s) in the EDR Site Report.

I113 WHOLE FOODS MARKET #64 **FINDS** 1023240430 23932 ALISO CREEK ROAD South **ECHO** N/A < 1/8 LAGUNA NIGUEL, CA 92677

0.111 mi.

Site 3 of 15 in cluster I 585 ft.

FINDS: Relative:

Lower

Registry ID: 110065282839 Actual:

150 ft.

Environmental Interest/Information System

RCRAInfo is a national information system that supports the Resource

Direction Distance

EDR ID Number Elevation Site **EPA ID Number** Database(s)

WHOLE FOODS MARKET #64 (Continued)

1023240430

Conservation and Recovery Act (RCRA) program through the tracking of events and activities related to facilities that generate, transport, and treat, store, or dispose of hazardous waste. RCRAInfo allows RCRA program staff to track the notification, permit, compliance, and corrective action activities required under RCRA.

STATE MASTER

Click this hyperlink while viewing on your computer to access additional FINDS: detail in the EDR Site Report.

ECHO:

Envid: 1023240430 Registry ID: 110065282839

DFR URL: http://echo.epa.gov/detailed-facility-report?fid=110065282839

MRS GOOCH'S NATURAL FOODS MARKET INC DBA WHOLE FOO **I114** CERS HAZ WASTE \$118937905

23932 ALISO CREEK RD South **HAZNET** N/A **CERS**

< 1/8 LAGUNA NIGUEL, CA 92677

0.111 mi.

Site 4 of 15 in cluster I 585 ft. Relative: CERS HAZ WASTE:

Lower Site ID: 85950 CERS ID: 10587409 Actual:

CERS Description: Hazardous Waste Generator 150 ft.

Violations:

Site ID: 85950

Site Name: Whole Foods Market #64

Violation Date: 05-08-2018

HSC 6.95 25508(a)(1) - California Health and Safety Code, Chapter Citation:

6.95, Section(s) 25508(a)(1)

Violation Description: Failure to complete and electronically submit a site map with all

required content.

Violation Notes: Returned to compliance on 06/06/2018. OBSERVATION: The annotated site

map submitted to the CUPA does not include; add propane storage and usage areas as well as storage area for buffer. Also add nitrogen disclosure if you have 100 or more cubic feet stored onsite.

CORRECTIVE ACTION: Revise the annotated Site Map to include all

required content and submit electronically in the California

Environmental Reporting System (CERS). See comments on CERS website

and update within 30 days.

Violation Division: Orange County Environmental Health

Violation Program: **HMRRP** Violation Source: **CERS**

Evaluation:

Eval General Type: Other/Unknown Eval Date: 03-13-2017

Violations Found: No

Eval Type: Other, not routine, done by local agency Review in CERS accepted for 2017 **Eval Notes: Eval Division:** Orange County Environmental Health

Eval Program: HMRRP Eval Source: **CERS**

Direction Distance

EDR ID Number Elevation Site **EPA ID Number** Database(s)

MRS GOOCH'S NATURAL FOODS MARKET INC DBA WHOLE FOODS MARKET (Continued)

S118937905

Eval General Type: Compliance Evaluation Inspection

05-08-2018 Eval Date:

Violations Found: No

Routine done by local agency Eval Type: **Eval Notes:** copy emailed to Norm Shaughnessy **Eval Division:** Orange County Environmental Health

Eval Program: HW Eval Source: **CERS**

Eval General Type: Other/Unknown 06-08-2018 Eval Date:

Violations Found: No

Eval Type: Other, not routine, done by local agency

Eval Notes: Received and reviewed Letter in response to inspection, all violations

were abated during the last review of CERS. No further action

required.

Eval Division: Orange County Environmental Health

Eval Program: HMRRP Eval Source: **CERS**

Eval General Type: Other/Unknown Eval Date: 11-16-2016

Violations Found:

Eval Type: Other, not routine, done by local agency

Review of CERS submittal accepted facility info and materials sections **Eval Notes:**

Eval Division: Orange County Environmental Health

Eval Program: HMRRP Eval Source: **CERS**

Compliance Evaluation Inspection Eval General Type:

Eval Date: 05-08-2018 Violations Found: Yes

Eval Type: Routine done by local agency **Eval Notes:** copy emailed to Norm Shaughnessy Orange County Environmental Health **Eval Division:**

HMRRP Eval Program: CERS Eval Source:

Eval General Type: Other/Unknown Eval Date: 06-06-2017

Violations Found: No

Other, not routine, done by local agency Eval Type: **Eval Notes:** Review of CERS submittal accepted **Eval Division:** Orange County Environmental Health

HMRRP Eval Program: **CERS** Eval Source:

Eval General Type: Other/Unknown Eval Date: 10-15-2016

Violations Found: Nο

Eval Type: Other, not routine, done by local agency

Eval Notes: Declined in CERS The submittal was declined this date, please make the

following changes and resubmit within 30 days. 1. on the LPG disclosure, make the physical state liquid, not gas. If this is storage of propane for retail sale, remove the disclosure. If it is not propane for retail sale, change the disclosure AND add the storage of propane to the map. 2. for the "cleaner" disclosure; -if you have

Direction Distance

EDR ID Number Elevation Site Database(s) **EPA ID Number**

MRS GOOCH'S NATURAL FOODS MARKET INC DBA WHOLE FOODS MARKET (Continued)

S118937905

multiple types of "cleaners" then you do not disclose it unless you have one that is stored in excess of 55 gallons. If you do need to disclose due to 55 gallons or over, then you need to completely fill out the information on the mixture including CAS numbers and % by weight information. 3. In regards to the map, include the map of the

second floor, and add propane if it is a disclosable item.

Orange County Environmental Health **Eval Division:**

HMRRP Eval Program: Eval Source: **CERS**

Affiliation:

Affiliation Type Desc: **Parent Corporation**

Entity Name: Ms. Gooch's Natural Food Markets Inc., DBA Whole Foods Market

Entity Title: Not reported Affiliation Address: Not reported Affiliation City: Not reported Affiliation State: Not reported Affiliation Country: Not reported Affiliation Zip: Not reported Affiliation Phone: Not reported

CUPA District Affiliation Type Desc:

Entity Name: Orange County Env Health

Entity Title: Not reported

Affiliation Address: 1241 East Dyer RoadSuite 120

Affiliation City: Santa Ana Affiliation State: CA

Affiliation Country: Not reported

Affiliation Zip: 92705-5611 Affiliation Phone: (714) 433-6000

Affiliation Type Desc: Operator

Entity Name: Mrs. Gooch's Natural Food Markets, Inc. DBA Whole Foods Market

Entity Title: Not reported Affiliation Address: Not reported Affiliation City: Not reported Affiliation State: Not reported Affiliation Country: Not reported Affiliation Zip: Not reported Affiliation Phone: (949) 900-5830

Affiliation Type Desc: **Environmental Contact** Entity Name: **Debora Sanches** Entity Title: Not reported

Affiliation Address: 207 Goode Ave 7th Floor

Affiliation City: Glendale Affiliation State: CA Affiliation Country: Not reported

Affiliation Zip: 91203 Affiliation Phone: Not reported

Affiliation Type Desc: Facility Mailing Address Mailing Address Entity Name:

Entity Title: Not reported Affiliation Address: P.O. Box 684786

Affiliation City: Austin Affiliation State: TX

Direction Distance

EDR ID Number Elevation Site Database(s) **EPA ID Number**

MRS GOOCH'S NATURAL FOODS MARKET INC DBA WHOLE FOODS MARKET (Continued)

S118937905

Affiliation Country: Not reported Affiliation Zip: 78768 Affiliation Phone: Not reported

Affiliation Type Desc: Identification Signer **Debora Sanches Entity Name: Environmental Specialist** Entity Title:

Affiliation Address: Not reported Affiliation City: Not reported Affiliation State: Not reported Affiliation Country: Not reported Affiliation Zip: Not reported Affiliation Phone: Not reported

Affiliation Type Desc: Legal Owner

Entity Name: Mrs. Gooch's Natural Food Market, Inc. DBA Whole Foods Market

Entity Title: Not reported

Affiliation Address: 207 Goode Ave. 7th Floor

Affiliation City: Glendale Affiliation State: CA

Affiliation Country: **United States** 91203 Affiliation Zip:

Affiliation Phone: (818) 501-8484

Affiliation Type Desc: **Document Preparer** Entity Name: Hartman King PC Entity Title: Not reported Affiliation Address: Not reported Affiliation City: Not reported Affiliation State: Not reported Affiliation Country: Not reported Affiliation Zip: Not reported Affiliation Phone: Not reported

HAZNET:

Name: MRS GOOCH'S NATURAL FOODS MARKET INC DBA WHOLE FOODS MARKET LGN 64

Address: 23932 ALISO CREEK RD City, State, Zip: LAGUNA NIGUEL, CA 92677

Year: 2017

GEPAID: CAL000400003

Contact: SP MAINTENANCE ATTN: PAULA CHAVEZ

Telephone: 8185018484 Mailing Name: Not reported Mailing Address: 207 GOODE AVE

Mailing City,St,Zip: GLENDALE, CA 912031364

Gen County: Orange CAD008364432 TSD EPA ID: Los Angeles TSD County: Tons: 0.112

CA Waste Code: 122-Alkaline solution without metals pH >= 12.5

Method: H141-Storage, Bulking, And/Or Transfer Off Site--No Treatment/Reovery

(H010-H129) Or (H131-H135)

Facility County: Orange

MRS GOOCH'S NATURAL FOODS MARKET INC DBA WHOLE FOODS MARKET LGN 64 Name:

23932 ALISO CREEK RD Address:

Direction Distance

EDR ID Number Elevation Site **EPA ID Number** Database(s)

MRS GOOCH'S NATURAL FOODS MARKET INC DBA WHOLE FOODS MARKET (Continued) S118937905

City, State, Zip: LAGUNA NIGUEL, CA 92677

2017 Year:

GEPAID: CAL000400003

Contact: SP MAINTENANCE ATTN: PAULA CHAVEZ

Telephone: 8185018484 Mailing Name: Not reported Mailing Address: 207 GOODE AVE

Mailing City, St, Zip: GLENDALE, CA 912031364

Gen County: Orange TSD EPA ID: CAD008364432 TSD County: Los Angeles 0.0005 Tons:

CA Waste Code: 141-Off-specification, aged or surplus inorganics

Method: H141-Storage, Bulking, And/Or Transfer Off Site--No Treatment/Reovery

(H010-H129) Or (H131-H135)

Facility County: Orange

MRS GOOCH'S NATURAL FOODS MARKET INC DBA WHOLE FOODS MARKET LGN 64 Name:

Address: 23932 ALISO CREEK RD LAGUNA NIGUEL, CA 92677 City,State,Zip:

2017 Year:

GEPAID: CAL000400003

Contact: SP MAINTENANCE ATTN: PAULA CHAVEZ

Telephone: 8185018484 Mailing Name: Not reported Mailing Address: 207 GOODE AVE

Mailing City, St, Zip: GLENDALE, CA 912031364

Gen County: Orange TSD EPA ID: CAD008364432 TSD County: Los Angeles Tons: 0.0115

CA Waste Code: 181-Other inorganic solid waste

H141-Storage, Bulking, And/Or Transfer Off Site--No Treatment/Reovery Method:

(H010-H129) Or (H131-H135)

Facility County: Orange

MRS GOOCH'S NATURAL FOODS MARKET INC DBA WHOLE FOODS MARKET LGN 64 Name:

Address: 23932 ALISO CREEK RD City, State, Zip: LAGUNA NIGUEL, CA 92677

Year: 2017

GEPAID: CAL000400003

Contact: SP MAINTENANCE ATTN: PAULA CHAVEZ

Telephone: 8185018484 Mailing Name: Not reported Mailing Address: 207 GOODE AVE

Mailing City,St,Zip: GLENDALE, CA 912031364

Gen County: Orange TSD EPA ID: CAD008364432 TSD County: Los Angeles

0.368 Tons:

CA Waste Code: 331-Off-specification, aged or surplus organics

Method: H141-Storage, Bulking, And/Or Transfer Off Site--No Treatment/Reovery

(H010-H129) Or (H131-H135)

Facility County: Orange

MRS GOOCH'S NATURAL FOODS MARKET INC DBA WHOLE FOODS MARKET LGN 64 Name:

Address: 23932 ALISO CREEK RD

Direction Distance

Elevation Site Database(s) EPA ID Number

MRS GOOCH'S NATURAL FOODS MARKET INC DBA WHOLE FOODS MARKET (Continued)

S118937905

EDR ID Number

City, State, Zip: LAGUNA NIGUEL, CA 92677

Year: 2017

GEPAID: CAL000400003

Contact: SP MAINTENANCE ATTN: PAULA CHAVEZ

Telephone: 8185018484
Mailing Name: Not reported
Mailing Address: 207 GOODE AVE

Mailing City, St, Zip: GLENDALE, CA 912031364

Gen County: Orange
TSD EPA ID: CAD008364432
TSD County: Los Angeles
Tons: 0.07

CA Waste Code: 352-Other organic solids

Method: H141-Storage, Bulking, And/Or Transfer Off Site--No Treatment/Reovery

(H010-H129) Or (H131-H135)

Facility County: Orange

Click this hyperlink while viewing on your computer to access 31 additional CA_HAZNET: record(s) in the EDR Site Report.

CERS:

Name: WHOLE FOODS MARKET #64
Address: 23932 ALISO CREEK ROAD
City, State, Zip: LAGUNA NIGUEL, CA 92677

Site ID: 85950 CERS ID: 10587409

CERS Description: Chemical Storage Facilities

Violations:

Site ID: 85950

Site Name: Whole Foods Market #64

Violation Date: 05-08-2018

Citation: HSC 6.95 25508(a)(1) - California Health and Safety Code, Chapter

6.95, Section(s) 25508(a)(1)

Violation Description: Failure to complete and electronically submit a site map with all

required content.

Violation Notes: Returned to compliance on 06/06/2018. OBSERVATION: The annotated site

map submitted to the CUPA does not include; add propane storage and usage areas as well as storage area for buffer. Also add nitrogen disclosure if you have 100 or more cubic feet stored onsite.

CORRECTIVE ACTION: Revise the annotated Site Map to include all

required content and submit electronically in the California

Environmental Reporting System (CERS). See comments on CERS website

and update within 30 days.

Violation Division: Orange County Environmental Health

Violation Program: HMRRP
Violation Source: CERS

Evaluation:

Eval General Type: Other/Unknown
Eval Date: 03-13-2017
Violations Found: No

Eval Type: Other, not routine, done by local agency
Eval Notes: Review in CERS accepted for 2017
Eval Division: Orange County Environmental Health

Eval Program: HMRRP Eval Source: CERS

Direction Distance

Elevation Site Database(s) EPA ID Number

MRS GOOCH'S NATURAL FOODS MARKET INC DBA WHOLE FOODS MARKET (Continued)

S118937905

EDR ID Number

Eval General Type: Compliance Evaluation Inspection

Eval Date: 05-08-2018

Violations Found: No

Eval Type: Routine done by local agency
Eval Notes: copy emailed to Norm Shaughnessy
Eval Division: Orange County Environmental Health

Eval Program: HW
Eval Source: CERS

Eval General Type: Other/Unknown Eval Date: 06-08-2018

Violations Found: No

Eval Type: Other, not routine, done by local agency

Eval Notes: Received and reviewed Letter in response to inspection, all violations

were abated during the last review of CERS. No further action

required.

Eval Division: Orange County Environmental Health

Eval Program: HMRRP Eval Source: CERS

Eval General Type: Other/Unknown Eval Date: 11-16-2016

Violations Found:

Eval Type: Other, not routine, done by local agency

Eval Notes: Review of CERS submittal accepted facility info and materials sections

Eval Division: Orange County Environmental Health

Eval Program: HMRRP Eval Source: CERS

Eval General Type: Compliance Evaluation Inspection

Eval Date: 05-08-2018 Violations Found: Yes

Eval Type: Routine done by local agency
Eval Notes: copy emailed to Norm Shaughnessy
Eval Division: Orange County Environmental Health

Eval Program: HMRRP Eval Source: CERS

Eval General Type: Other/Unknown Eval Date: 06-06-2017

Violations Found: No

Eval Type: Other, not routine, done by local agency
Eval Notes: Review of CERS submittal accepted
Eval Division: Orange County Environmental Health

Eval Program: HMRRP Eval Source: CERS

Eval General Type: Other/Unknown Eval Date: 01-15-2016

Violations Found: No

Eval Type: Other, not routine, done by local agency

Eval Notes: Declined in CERS The submittal was declined this date, please make the

following changes and resubmit within 30 days. 1. on the LPG disclosure, make the physical state liquid, not gas. If this is storage of propane for retail sale, remove the disclosure. If it is not propane for retail sale, change the disclosure AND add the storage of propane to the map. 2. for the "cleaner" disclosure; -if you have

Direction Distance

Elevation Site Database(s) **EPA ID Number**

MRS GOOCH'S NATURAL FOODS MARKET INC DBA WHOLE FOODS MARKET (Continued)

S118937905

EDR ID Number

multiple types of "cleaners" then you do not disclose it unless you have one that is stored in excess of 55 gallons. If you do need to disclose due to 55 gallons or over, then you need to completely fill out the information on the mixture including CAS numbers and % by weight information. 3. In regards to the map, include the map of the

second floor, and add propane if it is a disclosable item.

Orange County Environmental Health **Eval Division:**

HMRRP Eval Program: Eval Source: **CERS**

Affiliation:

Affiliation Type Desc: **Parent Corporation**

Entity Name: Ms. Gooch's Natural Food Markets Inc., DBA Whole Foods Market

Entity Title: Not reported Affiliation Address: Not reported Affiliation City: Not reported Affiliation State: Not reported Affiliation Country: Not reported Affiliation Zip: Not reported Affiliation Phone: Not reported

CUPA District Affiliation Type Desc:

Entity Name: Orange County Env Health

Entity Title: Not reported

Affiliation Address: 1241 East Dyer RoadSuite 120

Affiliation City: Santa Ana Affiliation State:

CA

Affiliation Country: Not reported Affiliation Zip: 92705-5611 Affiliation Phone: (714) 433-6000

Affiliation Type Desc: Operator

Entity Name: Mrs. Gooch's Natural Food Markets, Inc. DBA Whole Foods Market

Entity Title: Not reported Affiliation Address: Not reported Affiliation City: Not reported Affiliation State: Not reported Affiliation Country: Not reported Affiliation Zip: Not reported Affiliation Phone: (949) 900-5830

Affiliation Type Desc: **Environmental Contact** Entity Name: **Debora Sanches** Entity Title: Not reported

Affiliation Address: 207 Goode Ave 7th Floor

Affiliation City: Glendale Affiliation State: CA Affiliation Country: Not reported

Affiliation Zip: 91203 Affiliation Phone: Not reported

Affiliation Type Desc: Facility Mailing Address Mailing Address Entity Name:

Entity Title: Not reported Affiliation Address: P.O. Box 684786

Affiliation City: Austin Affiliation State: TX

Direction Distance

EDR ID Number Elevation Site **EPA ID Number** Database(s)

MRS GOOCH'S NATURAL FOODS MARKET INC DBA WHOLE FOODS MARKET (Continued)

S118937905

Affiliation Country: Not reported Affiliation Zip: 78768 Affiliation Phone: Not reported

Affiliation Type Desc: Identification Signer **Debora Sanches Entity Name:** Entity Title: **Environmental Specialist**

Affiliation Address: Not reported Affiliation City: Not reported Affiliation State: Not reported Affiliation Country: Not reported Affiliation Zip: Not reported Affiliation Phone: Not reported

Affiliation Type Desc: Legal Owner

Entity Name: Mrs. Gooch's Natural Food Market, Inc. DBA Whole Foods Market

Entity Title: Not reported

Affiliation Address: 207 Goode Ave. 7th Floor

Affiliation City: Glendale Affiliation State: CA

Affiliation Country: **United States** Affiliation Zip: 91203

Affiliation Phone: (818) 501-8484

Affiliation Type Desc: **Document Preparer** Entity Name: Hartman King PC Entity Title: Not reported Affiliation Address: Not reported Affiliation City: Not reported Affiliation State: Not reported Affiliation Country: Not reported Affiliation Zip: Not reported Affiliation Phone: Not reported

I115 MRS GOOCH'S NATURAL FOODS MARKET INC DBA WHOLE FOO

RCRA NonGen / NLR 1024846184

CAL000400003

< 1/8 LAGUNA NIGUEL, CA 92677

23932 ALISO CREEK RD

0.111 mi.

South

585 ft. Site 5 of 15 in cluster I Relative: RCRA NonGen / NLR:

Lower Date form received by agency:08/22/2014

Facility name: MRS GOOCH'S NATURAL FOODS MARKET INC DBA WHOLE FOODS MARKET LGN 64 Actual: 150 ft.

Facility address: 23932 ALISO CREEK RD

LAGUNA NIGUEL, CA 92677

EPA ID: CAL000400003 207 GOODE AVE Mailing address: 7TH FLOOR

GLENDALE, CA 91203-1364

Contact: SP MAINTENANCE ATTN: PAULA CHAVEZ

207 GOODE AVE, 7TH FLOOR Contact address:

GLENDALE, CA 91423

Contact country: Not reported Contact telephone: 818-501-8484

SPALLMAINTENANCE@WHOLEFOODS.COM Contact email:

EPA Region: 09

Classification: Non-Generator Map ID MAP FINDINGS
Direction

Direction Distance Elevation

Site Database(s) EPA ID Number

MRS GOOCH'S NATURAL FOODS MARKET INC DBA WHOLE FOODS MARKET (Continued)

1024846184

EDR ID Number

Description: Handler: Non-Generators do not presently generate hazardous waste

Owner/Operator Summary:

Owner/operator name: SP MAINTENANCE ATTN: PAULA CHAVEZ

Owner/operator address: 207 GOODE AVE, 7TH FLOOR

GLENDALE, CA 91423

Owner/operator country: Not reported 818-501-8484 Owner/operator telephone: Owner/operator email: Not reported Owner/operator fax: Not reported Owner/operator extension: Not reported Other Legal status: Owner/Operator Type: Operator Owner/Op start date: Not reported Owner/Op end date: Not reported

Owner/operator name: MRS GOOCH'S NATURAL FOOD MARKET INC

Owner/operator address: 207 GOODE AVE 7TH FLOOR

GLENDALE, CA 91203

Owner/operator country: Not reported Owner/operator telephone: 818-501-8484 Owner/operator email: Not reported Owner/operator fax: Not reported Owner/operator extension: Not reported Legal status: Other Owner/Operator Type: Owner Not reported Owner/Op start date: Owner/Op end date: Not reported

Handler Activities Summary:

U.S. importer of hazardous waste: No Mixed waste (haz. and radioactive): No Recycler of hazardous waste: No Transporter of hazardous waste: Yes Treater, storer or disposer of HW: No Underground injection activity: No On-site burner exemption: No Furnace exemption: No Used oil fuel burner: No Used oil processor: Nο User oil refiner: No Used oil fuel marketer to burner: No Used oil Specification marketer: No Used oil transfer facility: No Used oil transporter: No

Violation Status: No violations found

Direction Distance

Elevation Site Database(s) EPA ID Number

I116 TAKE SIXTY ONE HOUR PHOTO HAZNET S113053480
South 23952 ALISO CREEK RD N/A

South 23952 ALISO CREEK RD < 1/8 LAGUNA MIGUEL, CA 92677

0.111 mi.

585 ft. Site 6 of 15 in cluster I

Relative: HAZNET:

LowerName:TAKE SIXTY ONE HOUR PHOTOActual:Address:23952 ALISO CREEK RD150 ft.City,State,Zip:LAGUNA MIGUEL, CA 926770000

Year: 1995

GEPAID: CAL000082271

Contact: UNDELIVERABLE PER VF97 AH

Telephone: 7148317060 Mailing Name: Not reported

Mailing Address: 23952 ALISO CREEK RD
Mailing City,St,Zip: LAGUNA NIGUEL, CA 926773908

Gen County: Orange TSD EPA ID: CAD981402522

TSD County: Kern Tons: 0.8756

CA Waste Code: 541-Photochemicals/photoprocessing waste

Method: R01-Recycler Facility County: Orange

Name: TAKE SIXTY ONE HOUR PHOTO Address: 23952 ALISO CREEK RD

City, State, Zip: LAGUNA MIGUEL, CA 926770000

Year: 1995

GEPAID: CAL000082271

Contact: UNDELIVERABLE PER VF97 AH

Telephone: 7148317060 Mailing Name: Not reported

Mailing Address: 23952 ALISO CREEK RD
Mailing City,St,Zip: LAGUNA NIGUEL, CA 926773908

Gen County: Orange TSD EPA ID: CAD981402522

TSD County: Kern Tons: 0.8756

CA Waste Code: 541-Photochemicals/photoprocessing waste

Method: R01-Recycler Facility County: Orange

Name: TAKE SIXTY ONE HOUR PHOTO Address: 23952 ALISO CREEK RD

City, State, Zip: LAGUNA MIGUEL, CA 926770000

Year: 1994

GEPAID: CAL000082271

Contact: UNDELIVERABLE PER VF97 AH

Telephone: 7148317060
Mailing Name: Not reported

Mailing Address: 23952 ALISO CREEK RD
Mailing City,St,Zip: LAGUNA NIGUEL, CA 926773908

Gen County: Orange
TSD EPA ID: CAD982524613
TSD County: Orange
Tons: 0.4378

CA Waste Code: 541-Photochemicals/photoprocessing waste

Method: R01-Recycler

EDR ID Number

Direction Distance

EDR ID Number Elevation Site **EPA ID Number** Database(s)

TAKE SIXTY ONE HOUR PHOTO (Continued)

S113053480

Facility County: Orange

TAKE SIXTY ONE HOUR PHOTO Name: 23952 ALISO CREEK RD Address:

City, State, Zip: LAGUNA MIGUEL, CA 926770000

Year: 1994

GEPAID: CAL000082271

Contact: UNDELIVERABLE PER VF97 AH

Telephone: 7148317060 Mailing Name: Not reported

23952 ALISO CREEK RD Mailing Address: Mailing City, St, Zip: LAGUNA NIGUEL, CA 926773908

Gen County: Orange TSD EPA ID: CAD982524613 TSD County: Orange Tons: 0.4378

CA Waste Code: 541-Photochemicals/photoprocessing waste

Method: R01-Recycler Facility County: Orange

TAKE SIXTY ONE HOUR PHOTO Name:

Address: 23952 ALISO CREEK RD

City, State, Zip: LAGUNA MIGUEL. CA 926770000

Year: 1993

GEPAID: CAL000082271

Contact: UNDELIVERABLE PER VF97 AH

Telephone: 7148317060 Mailing Name: Not reported

Mailing Address: 23952 ALISO CREEK RD

Mailing City, St, Zip: LAGUNA NIGUEL, CA 926773908

Gen County: Orange TSD EPA ID: CAD982524613 TSD County: Orange

Tons: 0.838

CA Waste Code: 541-Photochemicals/photoprocessing waste

Method: R01-Recycler Facility County: Orange

Click this hyperlink while viewing on your computer to access

1 additional CA_HAZNET: record(s) in the EDR Site Report.

TAKE SIXTY ONE HOUR PHOTO 1117 23952 ALISO CREEK RD South LAGUNA NIGUEL, CA 92677

< 1/8 0.111 mi.

585 ft. Site 7 of 15 in cluster I

RCRA-SQG: Relative:

Lower Date form received by agency:09/01/1996

Facility name: TAKE SIXTY ONE HOUR PHOTO Actual: Facility address: 23952 ALISO CREEK RD 150 ft.

LAGUNA NIGUEL, CA 92677

EPA ID: CAD981628837 Contact: Not reported Contact address: Not reported

Not reported

Contact country: US

Contact telephone: Not reported RCRA-SQG 1000198603

CAD981628837

FINDS

ECHO

Direction Distance Elevation

on Site Database(s) EPA ID Number

TAKE SIXTY ONE HOUR PHOTO (Continued)

1000198603

EDR ID Number

Contact email: Not reported

EPA Region: 09

Land type: Facility is not located on Indian land. Additional information is not known.

Classification: Small Small Quantity Generator

Description: Handler: generates more than 100 and less than 1000 kg of hazardous

waste during any calendar month and accumulates less than 6000 kg of hazardous waste at any time; or generates 100 kg or less of hazardous waste during any calendar month, and accumulates more than 1000 kg of

hazardous waste at any time

Owner/Operator Summary:

Owner/operator name: DALE ROSIN
Owner/operator address: NOT REQUIRED

NOT REQUIRED, ME 99999

Owner/operator country: Not reported Owner/operator telephone: 415-555-1212 Owner/operator email: Not reported Owner/operator fax: Not reported Owner/operator extension: Not reported Legal status: Private Owner Owner/Operator Type: Owner/Op start date: Not reported Owner/Op end date: Not reported

Owner/operator name: NOT REQUIRED Owner/operator address: NOT REQUIRED

NOT REQUIRED, ME 99999

Owner/operator country: Not reported Owner/operator telephone: 415-555-1212 Owner/operator email: Not reported Not reported Owner/operator fax: Owner/operator extension: Not reported Legal status: Private Owner/Operator Type: Operator Owner/Op start date: Not reported Owner/Op end date: Not reported

Handler Activities Summary:

U.S. importer of hazardous waste: No Mixed waste (haz. and radioactive): No Recycler of hazardous waste: No Transporter of hazardous waste: No Treater, storer or disposer of HW: No Underground injection activity: No On-site burner exemption: No Furnace exemption: No Used oil fuel burner: No Used oil processor: No User oil refiner: No Used oil fuel marketer to burner: No Used oil Specification marketer: No Used oil transfer facility: No Used oil transporter: No

Historical Generators:

Date form received by agency:01/23/1987

Direction Distance

Elevation Site **EPA ID Number** Database(s)

TAKE SIXTY ONE HOUR PHOTO (Continued)

1000198603

EDR ID Number

Site name: TAKE SIXTY ONE HOUR PHOTO

Classification: Large Quantity Generator

Violation Status: No violations found

Evaluation Action Summary:

Evaluation date: 08/03/1994

COMPLIANCE EVALUATION INSPECTION ON-SITE Evaluation:

Area of violation: Not reported Date achieved compliance: Not reported

Evaluation lead agency: State Contractor/Grantee

FINDS:

Registry ID: 110006472370

Environmental Interest/Information System

RCRAInfo is a national information system that supports the Resource Conservation and Recovery Act (RCRA) program through the tracking of events and activities related to facilities that generate, transport, and treat, store, or dispose of hazardous waste. RCRAInfo allows RCRA program staff to track the notification, permit, compliance, and corrective action activities required under RCRA.

Click this hyperlink while viewing on your computer to access additional FINDS: detail in the EDR Site Report.

ECHO:

1000198603 Envid: Registry ID: 110006472370

DFR URL: http://echo.epa.gov/detailed-facility-report?fid=110006472370

I118 VILLAGE ONE HOUR CLEANERS RCRA-SQG 1000276298 CAD982505166 South 23984 ALISO CREEK RD **FINDS** < 1/8 LAGUNA NIGUEL, CA 92677 **ECHO**

0.111 mi.

586 ft. Site 8 of 15 in cluster I **DRYCLEANERS HAZNET**

Relative: RCRA-SQG:

Lower Date form received by agency:09/01/1996

Facility name: VILLAGE ONE HOUR CLEANERS Actual: 23984 ALISO CREEK RD Facility address: 150 ft.

LAGUNA NIGUEL, CA 92677

EPA ID: CAD982505166 Contact: Not reported Contact address: Not reported Not reported Contact country: US

Contact telephone: Not reported Contact email: Not reported

EPA Region: 09

Land type: Facility is not located on Indian land. Additional information is not known.

Classification: Small Small Quantity Generator

Description: Handler: generates more than 100 and less than 1000 kg of hazardous

> waste during any calendar month and accumulates less than 6000 kg of hazardous waste at any time; or generates 100 kg or less of hazardous

Direction Distance Elevation

on Site Database(s) EPA ID Number

VILLAGE ONE HOUR CLEANERS (Continued)

1000276298

EDR ID Number

waste during any calendar month, and accumulates more than 1000 kg of hazardous waste at any time

Owner/Operator Summary:

Owner/operator name: HO S YANG
Owner/operator address: NOT REQUIRED

NOT REQUIRED, ME 99999

Owner/operator country: Not reported Owner/operator telephone: 415-555-1212 Owner/operator email: Not reported Owner/operator fax: Not reported Owner/operator extension: Not reported Private Legal status: Owner/Operator Type: Owner Owner/Op start date: Not reported Owner/Op end date: Not reported

Owner/operator name: NOT REQUIRED Owner/operator address: NOT REQUIRED

NOT REQUIRED, ME 99999

Owner/operator country: Not reported Owner/operator telephone: 415-555-1212 Owner/operator email: Not reported Owner/operator fax: Not reported Owner/operator extension: Not reported Legal status: Private Owner/Operator Type: Operator Owner/Op start date: Not reported Owner/Op end date: Not reported

Handler Activities Summary:

U.S. importer of hazardous waste: No Mixed waste (haz. and radioactive): No Recycler of hazardous waste: No Transporter of hazardous waste: No Treater, storer or disposer of HW: No Underground injection activity: No On-site burner exemption: No Furnace exemption: No Used oil fuel burner: No Used oil processor: No User oil refiner: No Used oil fuel marketer to burner: No Used oil Specification marketer: No Used oil transfer facility: No Used oil transporter: No

Historical Generators:

Date form received by agency:05/01/1989

Site name: VILLAGE ONE HOUR CLEANERS

Classification: Large Quantity Generator

Violation Status: No violations found

Evaluation Action Summary:

Direction Distance

Elevation Site Database(s) EPA ID Number

VILLAGE ONE HOUR CLEANERS (Continued)

1000276298

EDR ID Number

Evaluation date: 11/07/1994

Evaluation: COMPLIANCE EVALUATION INSPECTION ON-SITE

Area of violation: Not reported Date achieved compliance: Not reported

Evaluation lead agency: State Contractor/Grantee

FINDS:

Registry ID: 110002835567

Environmental Interest/Information System

RCRAInfo is a national information system that supports the Resource Conservation and Recovery Act (RCRA) program through the tracking of events and activities related to facilities that generate, transport, and treat, store, or dispose of hazardous waste. RCRAInfo allows RCRA program staff to track the notification, permit, compliance, and corrective action activities required under RCRA.

<u>Click this hyperlink</u> while viewing on your computer to access additional FINDS: detail in the EDR Site Report.

ECHO:

Envid: 1000276298 Registry ID: 110002835567

DFR URL: http://echo.epa.gov/detailed-facility-report?fid=110002835567

DRYCLEANERS:

Name: VILLAGE ONE HOUR CLEANERS

Address: 23984 ALISO CREEK RD

City, State, Zip: LAGUNA NIGUEL, CA 926773908

EPA Id: CAL000285316

NAICS Code: 81232

NAICS Description: Drycleaning and Laundry Services (except Coin-Operated)

SIC Code: 7211

SIC Description: Power Laundries, Family and Commercial

Create Date: 08/04/2004
Facility Active: No
Inactive Date: 06/30/2013

Facility Addr2: Not reported
Owner Name: YOUNG SIL AN

Owner Address: 23984 ALISO CREEK RD

Owner Address 2: Not reported
Owner Telephone: 9496431791
Contact Name: JEFF AN

Contact Address: 23984 ALISO CREEK RD

Contact Address 2: Not reported Contact Telephone: 9496431791 Mailing Name: JEFF AN

Mailing Address 1: 23984 ALISO CREEK RD

Mailing Address 2: Not reported
Mailing City: LAGUNA NIGUEL

 Mailing State:
 CA

 Mailing Zip:
 926773908

 Owner Fax:
 0000000000

Region Code: 4

Direction Distance

Elevation Site Database(s) EPA ID Number

VILLAGE ONE HOUR CLEANERS (Continued)

1000276298

EDR ID Number

Name: VILLAGE ONE HOUR CLEANERS

Address: 23984 ALISO CREEK RD

City,State,Zip: LAGUNA NIGUEL, CA 926770000

EPA ld: CAD982505166

NAICS Code: 81232

NAICS Description: Drycleaning and Laundry Services (except Coin-Operated)

SIC Code: 7211

SIC Description: Power Laundries, Family and Commercial

Create Date: 06/15/1989
Facility Active: No
Inactive Date: 06/30/2002
Facility Addr2: Not reported
Owner Name: Sun Hee Lim

Owner Address: 23984 ALISO CREEK RD

Owner Address 2: Not reported Owner Telephone: 9496431791 Contact Name: Sun Hee Lim

Contact Address: 23984 ALISO CREEK RD

Contact Address 2: Not reported Contact Telephone: 7146431791 Mailing Name: Not reported

Mailing Address 1: 23984 ALISO CREEK RD

Mailing Address 2: Not reported
Mailing City: LAGUNA NIGUEL

Mailing State: CA
Mailing Zip: 926773908
Owner Fax: Not reported

Region Code: 4

HAZNET:

Name: VILLAGE ONE HOUR CLEANERS

Address: 23984 ALISO CREEK RD

City, State, Zip: LAGUNA NIGUEL, CA 926770000

Year: 2002

GEPAID: CAD982505166
Contact: Sun Hee Lim
Telephone: 7146431791
Mailing Name: Not reported

Mailing Address: 23984 ALISO CREEK RD

Mailing City, St, Zip: LAGUNA NIGUEL, CA 926773908

Gen County: Orange
TSD EPA ID: CAD981375983
TSD County: Alameda
Tons: 0.23352

CA Waste Code: 751-Solids or sludges with halogenated organic compounds >= 1,000 Mg./L

Method: R01-Recycler Facility County: Orange

Name: VILLAGE ONE HOUR CLEANERS

Address: 23984 ALISO CREEK RD

City,State,Zip: LAGUNA NIGUEL, CA 926770000

Year: 2002

GEPAID: CAD982505166
Contact: Sun Hee Lim
Telephone: 7146431791
Mailing Name: Not reported

Mailing Address: 23984 ALISO CREEK RD